VLR- 2	2/18/86 NHL	-10/3/85 NI	RHP-10/3/85	
PS Form 10-800		in in Space Theme St ederal Agency Nomina		
Inited Stat	es Department of	the Interior		··· · · · · · · · · · · · · · · · · ·
lational Par			For	NPS use only
	l Register o		laces reco	sived
	ry-Nomina		date	e entered
ee instruction: ype all entries	s in How to Complete N 	ational Register Forms lections		
. Nam	e			
storic Luna	ar Landing Research	Facility		
nd/or common	Impact Dynamics Re	esearch Facility		
2. Loca	ation			
treet & number	Langley Research	Center		not for publication
ty, town Ham	pton	vicinity of	congressional district	
ate Virginia	a cod	51 county	Hampton	<b>code</b> 650
. Clas	sification			
ategory	Ownership	Status	Present Use	
district building(s)	<u> </u>	occupied unoccupied	agriculture commercial	museum park
structure site	both Public Acquisition	work in progress Accessible	educational entertainment	private residence religious
object	in process	_X_yes: restricted	government	scientific
	being considered	yes: unrestricted	industriai military	<u> </u>
. Own	er of Prope			Keséarch
ame Natio				
reet å number	onal <u>Aeronautics</u> and	1 Space Addingstrati	on (NASA)	
<b>ty, town</b> Was	shington	vicinity of	state	D.C. 20546
5. Loca	ation of Leg	al Descripti	on	
			d Space Administrat	
reet & number		agement Office Code		
	shington		state	D.C. 20546
	resentation	in Existing		
			operty been determined ef	
None				
ate			federai sta	te county local
epository for su	Irvey records			

- 14- C - - -

.

# 7. Description

Condition		Check one	Chec
<u>X</u> excellent	deteriorated	_X_ unaitered	<u>X</u> 0
good	ruins	altered	п
fair	unexposed		

Check one X original site moved date

#### Describe the present and original (if known) physical appearance

The Lunar Landing Research Facility is in the West Area of the Langley Research Center. This facility was constructed in 1965 at a cost of \$3.5 million and was used by the Apollo astronauts as a training simulator to study and practice piloting problems in the final phase of the lunar landing mission. A list of the Apollo astronauts that trained on the Lunar Landing Research Facility can be found in Appendix A at the rear of this nomination.

The Lunar Landing Research Facility is an A-frame steel structure 400 feet long and 230 feet high. Associated with this facility is a full-scale Apollo Lunar Excursion Module or LEM. Simulation of lunar gravity is achieved by employing an overhead partial-suspension system which provides a lifting force by means of cables acting through the vehicle's center of gravity so as to effectively cancel all but one-sixth of earth's gravitational force. The lifting force and vertical alignment of the cables are controlled automatically through the action of servo-controlled hydraulic drive systems which power the overhead traveling bridge crane and dolly unit mounted on the large gantry structure. The bridge follows in the down-range motion of the vehicle, and the under-slung dolly follows in the cross-range direction.<sup>1</sup>

The cables are attached to the vehicle by means of a gimbal system which provides freedom of motion in pitch, roll, and yaw. This system consists of a swiveledtruss assembly directly over the cab and two vertical struts attached to the vehicle on its pitch axis. Load cells are carried in the vertical struts to sense cable force for the lift servo system, and cable angle sensors are mounted on the bottom of the dolly to provide error feedback signals for the bridge and dolly servo drive systems. Automatic braking equipment built into the servo drive units provide an extra safety feature. The LEM can fly in a space of about 180 feet high, by 360 feet long, and 42 feet wide.<sup>2</sup>

The LEM was constructed using many pieces of off the shelf equipment such as the H-34 helicopter cabin and landing gear shock struts. Nitrogen gas was used to pressurize the fuel system which provided 90 percent hydrogen peroxide to the main lifting body rocket assembly and to the 20 attitude rocket motors located around the periphery of the vehicle frame. The cab of the LEM can accommodate two persons at the same time. A common instrument panel is mounted between the two pilots. Attitude controls at the right hand seat consist of a set of standard foot pedals for yaw control and a two-axis side-arm controller used for pitch and roll control. The left hand seat is provided with a threeaxis side arm controller. Thrust of the main engines is controlled by either pilot with his left hand using the collective pitch levers. Weight of the vehicle is 12,000 pounds, of which 3300 pounds was hydrogen peroxide fuel, giving a flight duration of slightly less than three minutes.<sup>3</sup>

# 8. Significance

Period prehistoric 1400–1499 1500–1599 1600–1699 1700–1799 1800–1899 1900–	Areas of Significance—C archeology-prehistoric archeology-historic ägriculture architecture art commerce communications		<ul> <li>iandscape architecture</li> <li>law</li> <li>literature</li> <li>military</li> <li>music</li> <li>philosophy</li> <li>politics/government</li> </ul>	
Specific dates	1965-1972	Builder/Architect NASA		

#### Statement of Significance (in one paragraph)

The Lunar Landing Research Facility permitted NASA to train the Apollo astronauts to fly in a simulated lunar environment that produced LEM vehicle dynamics. This training gave Neil Armstrong and others the opportunity to safely experience the dynamics of lunar flight while in a controlled research environment. Experience gained at the Lunar Landing Research Facility enabled Neil Armstrong and others to train with a greater degree of confidence on the Lunar Research Training vehicle at Houston and Edwards Air Force Base and eventually to journey to the moon in July 1969.

The decision by President John F. Kennedy to land a man on the Moon by 1969 meant that NASA had to quickly determine the method of accomplishing the journey. NASA engineers evaluated three means to do this by 1962: direct ascent, Earthorbit rendezvous (EOR), or lunar-orbit rendezvous (LOR).

Direct ascent to the moon was ruled out because of the size of the launch vehicle required to accomplish the mission. The EOR concept was ruled out because two launch vehicles were required to meet mission requirements. NASA chose the LOR concept which called for a single rocket to launch two spacecraft into lunar orbit where one would remain in orbit while the other would decend to the Moon. The vehicle on the Moon would then boost itself back into lunar orbit, rendezvous and dock with the mother ship, which would then return to the Earth.

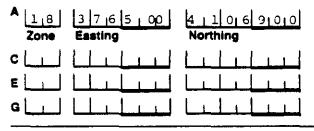
While this was a bold plan that held out the promise of achieving a lunar landing by 1969 it presented many technical difficulties. The LOR plan was based on the premise that NASA trained astronauts could master the techniques of landing the LEM on the lunar surface and returning to orbit and docking with the mother ship. The Lunar Landing Research Facility was designed to solve one part of this problem, that is, how to land men on the surface of the Moon. The need for such a facility arose from the fact that there was no direct parallel between the unique piloting problems of the LEM and normal aircraft operating in Earth's atmosphere. Conditions encountered by the LEM were different due to the Moon's lack of an atmosphere and low gravitational force. For example, a vehicle operating in the vicinity of the Moon requires the use of control rockets which are operated in an on-off manner, thereby producing abrupt changes in control torques rather than the smoothly modulated controlled torques of a helicopter. Furthermore, inasmuch as the LEM hovers with a thrust equal to its weight, the lunar vehicle hovers with only one-sixth of the thrust required to hover the same vehicle in Earth's gravity. As a result, the control system characteristics in translation are markedly different from those of an Earth vehicle, thus precluding the extrapolation of results in Earth conditions to lunar conditions.5

# 9. Major Bibliographical References

See continuation sheets

# **10. Geographical Data**

Acreage of nominated property Less than 1 acre Quadrangle name <u>Newport News</u> North UMT References



B Zone	Easting	Northing
FLL		
H		

Quadrangle scale 1:24,000

#### Verbai boundary description and justification

The boundary of the Lunar Landing Research Facility is shown as the black circle on the accompanying map entitled "NASA, Langley Research Center, Figure 1-4, West Area."

#### List all states and counties for properties overlapping state or county boundaries

state code	county	code
state code	county	code
<b>11. Form Prepared By</b>	y	
name/title Harry A. Butowsky		
organization National Park Service	dat	May 15, 1984
street & number Division of History	tele	phone (202) 343-8168
city or town Washington, D.C. 20240	stat	
<b>12. State Historic Pre</b>	eservation C	<b>Officer Certification</b>
The evaluated significance of this property within	the state is:	
national state	local	

As the designated State Historic Preservation Officer for the National Historic Preservation Act of 1966 (Public Law 89– 665), I hereby nominate this property for inclusion in the National Register and certify that it has been evaluated according to the criteria and procedures set forth by the National Park Service.

#### State Historic Preservation Officer signature


	<u> </u>	
title	date	
For NPS use only I hereby certify that this property is included in the National Register		
	date	
Keeper of the National Register		

date

NPS Form 10-900-a (7-83)

## United States Department of the Interior National Park Service

## National Register of Historic Places Inventory—Nomination Form



Continuation sheet

Item number

7

Page 2

The Lunar Landing Research Facility was also used as a lunar-walking simulator for the Apollo astronauts. This was done by suspending the subject on his side so that he was free to generate walking movements on a plane inclined to about 80.5 degrees relative to the vertical direction of earth's gravity. Suspension for the test subject was supplied by a series of slings and cables attached to a lightweight trolly which traveled freely along an overhead track. By varying the angle of the inclined plane it was possible to simulate other gravitational fields. For example, to simulate the condition of weightlessness, the walkway would be moved directly under the track so that the cables were vertical and the test subject horizontal.<sup>4</sup>

The base of the Lunar Landing Facility was modeled with fill dirt to resemble the surface of the Moon. Pock-marked holes, pits and craters resemble the lunar landscape encountered by Apollo 11 when it landed on the Moon in July 1969.

The Lunar Landing Facility is intact and retains almost all of its design integrity. The facility is now known as the Impact Dynamics Research Facility and is used by NASA Langley for aircraft impact studies. The base of the facility has been modified so that the simulated lunar landscape is gone and has been replaced by an impact runway that can be modified to simulate various types of crash environments. The complex cable system that once carried the LEM now supports various test aircraft in crash studies. The lunar walkway has been removed. The LEM is on the site but the main engine and some of the controls have been removed. The original electronics associated with the site are in the process of being upgraded to meet modern requirements of the crash testing program.

An institutional rehabilitation of the office portion of the facility is now underway and will be completed by October 1, 1984.

NPS Form 10-900-a (7-81)

### United States Department of the Interior National Park Service

# National Register of Historic Places Inventory—Nomination Form




Continuation sheet	Item number 7	<b>Page</b> 2
		. = 94

Experiences gained by the Apollo astronauts on the Lunar Landing Research Facility indicated that it was possible to successfully master the complicated skills that were required to land the LEM on the Moon. Both Neil Armstrong and Edwin Aldrin trained there for many hours. Only when they successfully mastered skills necessary to fly the LEM would NASA approve plans for their historic first landing on the Moon in July 1969.

Because of this, the Lunar Landing Research Facility was an indispensable tool that enabled NASA to land a man on the Moon by July 1969.

## **United States Department of the Interior** National Park Service

# National Register of Historic Places Inventory—Nomination Form



Continuation sheet

Item number 7, 8

Footnotes

- Donald E. Hewes, <u>Reduced Gravity Simulator For Studies of Man's Mobility</u> <u>In Space And On The Moon</u>. Report Presented at the Human Factors Meeting, Dayton, Ohio, October 18-21, 1965 (Hampton, Va.: Langley Research Center, 1965), p 3.
- 2. Ibid.
- 3. Ibid., 4.
- 4. Ibid., 1-2.
- 5. No Author Given, Lunar Landing Research Facility (Hampton, Va.: Langley Research Center, 1969), p. 1-2.

NPS Form 10-900-a (7-81)

### United States Department of the Interior National Park Service

## National Register of Historic Places Inventory—Nomination Form

Continuation sheet

Item number

9

Page

1

Bibliography

Benson, Charles D., and Faherty, William Barnaby. <u>Moonport: A History of</u> <u>Apollo Launch Facilities and Operations</u>. Washington D.C.: National Aeronautics and Space Administration, 1979.

Brooks, Courtney G.; Grimwood, James.; and Swenson, Jr., Loyd S. <u>Chariots</u> for <u>Apollo: A History of Manned Lunar Spacecraft</u>. Washington, D.C.: National Aeronautics and Space Administration, 1979.

Hewes, Donald E. <u>Reduced Gravity Simulator For Studies of Man's Mobility</u> <u>In Space And On The Moon</u>. Report Presented at the Human Factors Meeting Dayton, Ohio, October 18-21, 1965. Hampton, Va.: Langley Research Center 1965.

Levine, Arnold S. <u>Managing NASA in the Apollo Era</u>. Washington, D.C.: National Aeronautics and Space Administration, 1982.

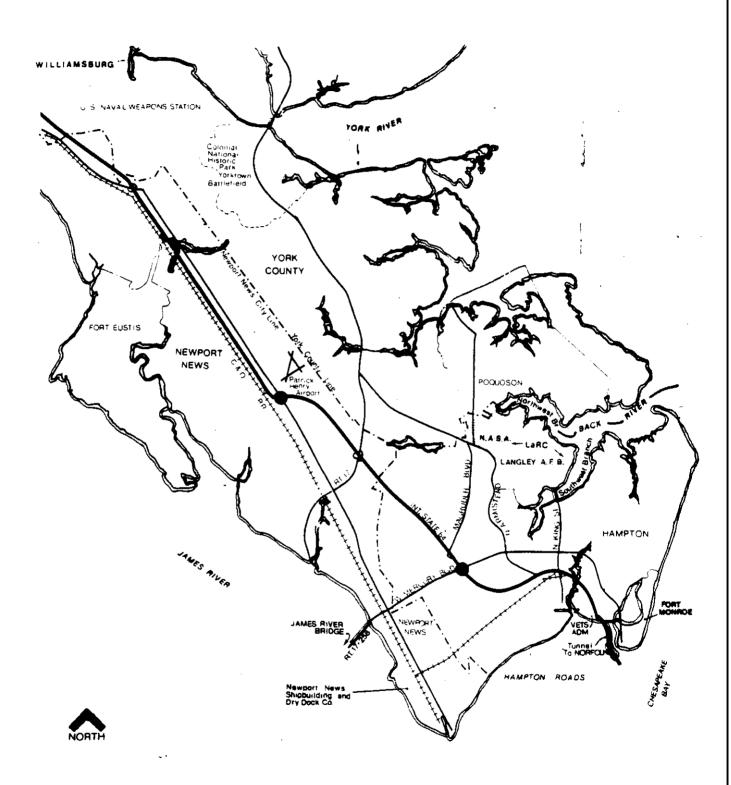
Lunar Landing Research Facility. No Author Given. Hampton, Va.: Langley Research Center, 1969.

Morse, Mary Louise, and Bays, Jean Kernahan. <u>The Apollo Spacecraft: A</u> <u>Chronology</u>. Washington, D.C.: National Aeronautics and Space Administration, 1973.

Technical Facilities Catalog Vol.1. Washington, D.C.: National Aeronautics and Space Administration, 1974.

U.S. Congress. House, United States Civilian Space Programs A Report prepared for the Subcommittee on Space Science and Applications. Serial D, Vol. 1, January 1981. Appendix A

-- ----ASTRONAUTS TRAINED AT LUNAR LANDING RESEARCH FACILITY Armstrong, Neil A. Aldrin, Edwin E., Jr. Anders, William A. Bean, Alan L. Borman, Frank Carr, Gerald P. Cernan, Eugene A. Chaffee, Roger Cooper, L. Gordon, Jr. Conrad, Charles Duke, Charles M. Engle, Joe N. Haise, Fred W., Jr. Irwin, James R. Lovell, James A., Jr. McDivitt, James A. Mitchell, Edgar D. Schmitt, Harrison H. Schweickart, Russell L. Scott, David R. Shepard, Allen B., Jr. Stafford, Thomas P. Williams, C. C. Young, John W.

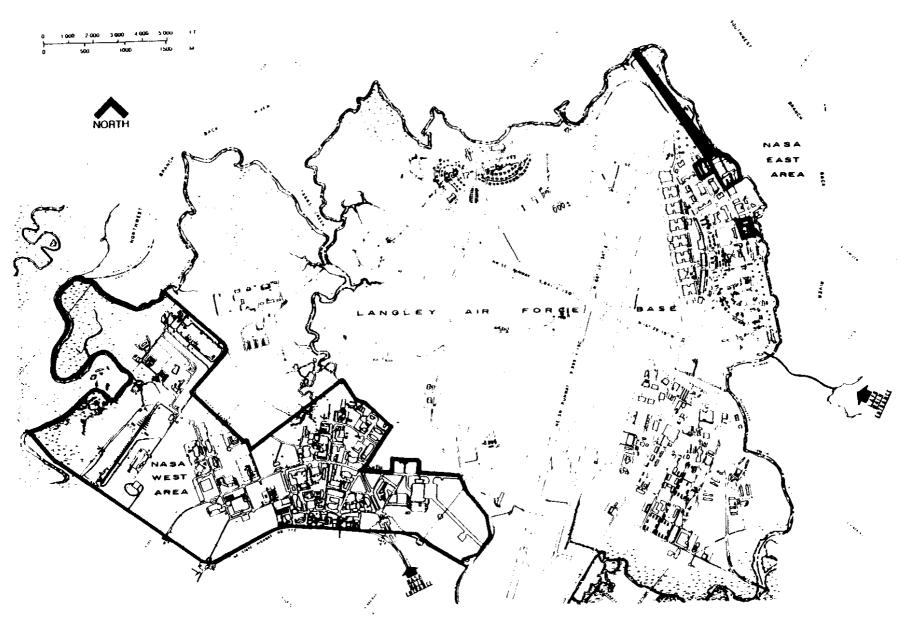




•

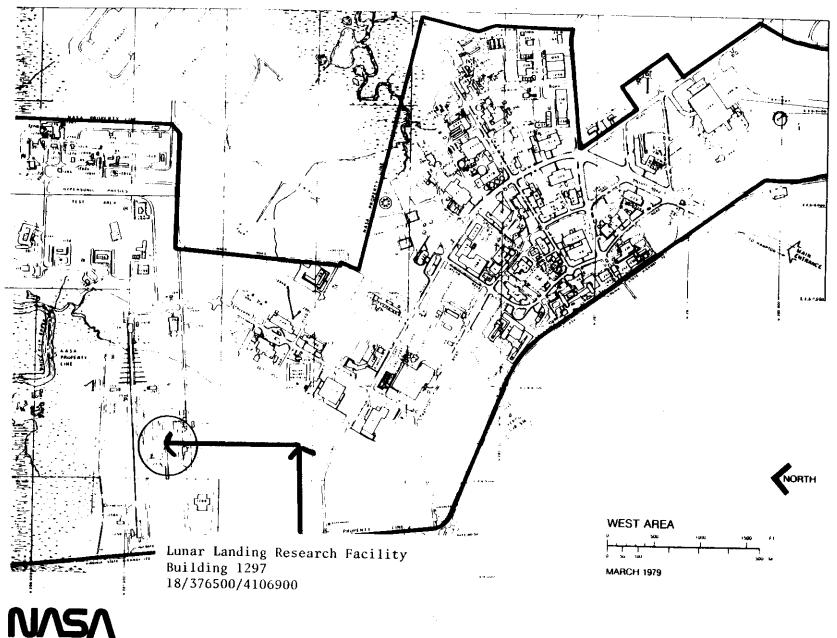
Langley Research Center Hampton, Virginia 23665

FIGURE 1-1 Regional Map





Langley Research Center Hampton, Virginia FIGURE 1-2 Combined East & West Area



National Aeronautics and Space Administration

٠

Langley Research Center Hampton, Virginia 23665

FIGURE 1-4 West Area

