VLR- 1/17/84 NIMHP- 2/14/85

FHR-8-300 (11-78)

### United States Department of the Interior Heritage Conservation and Recreation Service

# National Register of Historic Places Inventory—Nomination Form



See instructions in How to Complete National Register Forms Type all entries—complete applicable sections

# 1. Name

historic	GOSPEL HILL	HISTORIC DISTRI	tct (v	HLC FILE NO.	<u>132–35)</u>		
and/or common	N/A						
2. Loca	ation						
street & number	N/A				N <u>/A</u>	not for publica	ition
city, town	Staunton	<u>N/A_vic</u>	inity of	-tengreterional-di	etviet		
state	Virginia	code 51	county	(in city)		code 7	90
3. Clas	sification						
Category _X_ district building(s) structure site object	Ownership public private _X_ both Public Acquisitic N/A_ in process being conside	yes: re	upied n progress e stricted	Present Use agriculture _Xcommercia educationa entertainm governmen industrial military	al . al . pent .	museum park Xprivate res X_ religious scientific transporta other:	
4. Own	er of Pro	perty					
name	Multiple Owner	ship (see	continuat	ion sheets # 5	-30)		
street & number	N/A						
city, town	N/A	N <u>/A_</u> vio	inity of	<u>.</u>	state N	/A	
5. Loca	ation of L	egal Des	cripti	on			
courthouse, regi	stry of deeds, e(c.	City Hall; O	ffice of	the Clerk of t	the Circ	uit Court	
street & number		109-113 East	Beverley	/ Street			
city, town		Staunton			state	Virginia	
6. Rep	resentati	on in Exis	sting	Surveys			
	c Staunton Foun ctural Inventor		has this pro	operty been determ	ined elegil	ole?yes	<u>X_ no</u>
date April 1	.976			federal	state	county	<u>X</u> local
depository for su	urvey records Hi	storic Staunton	Foundat	ion Office		··	
city, town St	taunton				state	Virginia	

# 7. Description

Condition deteriorated	Check one unaltered	<b>Check one</b> _X original si	te	_	
good <sub>n/a</sub> ruins	altered	moved	date	n/a	
fair (various) unexposed	n/a (variou	ls)			

Describe the present and original (if known) physical appearance

SUMMARY DESCRIPTION

The Gospel Hill Historic District is a residential neighborhood comprising approximately 68.1 acres<sup>1</sup>located directly to the east-northeast of the city's historic downtown core.<sup>2</sup> Some of Staunton's most attractive and desirable older residences line the hilly, tree-shaded streets of this medium-density area. The abundance of fine homes, ranging in size from cottages to mansions and dating from 1840 to 1930, mirrors the prosperity of Staunton's "boom years." Gospel Hill offers distinguished examples of a century of architectural styles from Greek Revival to Bungalow and it contains seven properties individually listed in the National Register of Historic Places.<sup>3</sup> The architectural richness of this district provides a strong sense of historical continuity and illustrates Staunton's growth during the 19th century from a frontier village into a leading mercantile center of Western Virginia. Of the two hundred structures recorded in the district, only nine are considered non-contributing.

#### ARCHITECTURAL ANALYSIS

The Gospel Hill Historic District in Staunton, Virginia is located directly to the east of the Central Business District and adjoins, but does not include, the campus of Mary Baldwin College on the northeast and the grounds of Virginia School for the Deaf and the Blind (VSDB) on the southeast. All the streets are asphalt-paved, although there are some areas where the old granite curbstones and brick sidewalks still remain. Those streets closest to the downtown conform to the grid pattern first laid out in the 18th century (see Maps #1 & 2), but the remainder of the district reflects the pattern of growth along two main roads: Coalter Street, formerly the "Old Winchester Road," and East Beverley Street, which was known as "The Institution Road" when it terminated at VSDB (see Map #3).

Like all of Staunton's older neighborhoods, Gospel Hill's topography is hilly in nature. Some of the hills are quite steep, making retaining walls necessary throughout the district. Most of these handsome walls are of coursed limestone and are often topped with decorative iron fences and gates in a variety of patterns.

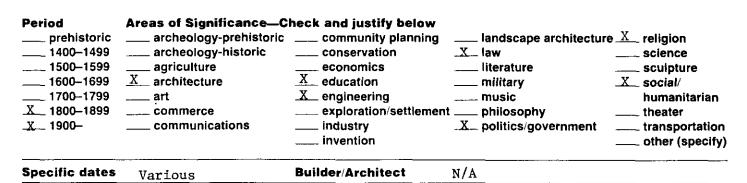
The district is almost entirely residential. Although there are a few commercial and professional establishments, most are located in older houses, thus maintaining the area's strong sense of neighborhood. The historic integrity of the district is also very strong and there are virtually no "weak" streetscapes. With a handful of exceptions, all the buildings are very well maintained and in remarkably original condition.

This is largely a medium density area composed of detached residences, each with its own yard or garden. There is little vacant land and no large, open spaces. The few existing parking areas are generally shielded from view of the public roadway.

Private yards vary greatly in size and landscaping from patches of lawn with simple shrubbery to elaborate formal gardens. East Beverley Street is characterized by larger houses, more spacious lots and an abundance of fine shade trees lining the street. Setback from the street also varies throughout the district - some buildings are directly on the sidewalk while others are almost completely hidden from view.

The bulk of the buildings are detached, two- or three-story dwellings, originally built to accomodate one family and ranging in size from modest cottages to imposing mansions of

# 8. Significance



Statement of Significance (in one paragraph)

#### STATEMENT OF SIGNIFICANCE

The Gospel Hill Historic District in Staunton, Virginia, is a residential area with great historical and architectural significance as well as associative merit on local, state, and national levels. Within the district's boundaries are located the site where Staunton was founded by Sir William Beverley, the birthplace of President Woodrow Wilson, and the homes of many prominent Virginians whose contributions ranged from brilliant military cartography to education for the handicapped. Architecturally, the district's richness lies in the great number of sophisticated and elaborate late 19th-century residences that were built with the conspicuous wealth of Staunton's "boom" years. The district not only represents a great diversity of building styles, but is also remarkably free of contemporary structures and nonconforming intrusions.

#### HISTORICAL BACKGROUND

The name "Gospel Hill" came into conmon use during the late 18th and early 19th centuries, when a blacksmith by the name of Samson Eagan resided and kept his shop at the southwest corner of Beverley and Coalter Streets. According to John Lewis Peyton's <u>History of Augusta County</u>, <u>Virginia</u>, "...East Main Street and the surrounding district is styled Gospel Hill from the eminent piety of the late Samson Eagan...Mr. Eagan was a pillar in the Methodist Episcopal Church."<sup>1</sup> Said church was established in Staunton in 1797, largely through Eagan's efforts.

In 1736, Sir William Beverley was issued a patent for 118,491 acres of land on Virginia's western frontier. This land comprised much of present-day Augusta County and Beverley set up his manor house and/or "mill place" almost directly in the center of his holdings, The settlement that grew up around this frontier outpost became the city of Staunton.<sup>3</sup> The site of "Beverley's Manor House" is located in the Gospel Hill Historic District, thus giving the district great historical importance. Whether the present building on this site retains any part of the original structure is not clear. However, it is known that it was built sometime prior to 1810 and has been altered over the years to accommodate a girls school, a hotel, and today, the city library. According to tradition, it was named "Kalorama" (Greek for "beautiful view") by the family of the Hon. Daniel Sheffey, M.C., who had purchased the house in the early 19th century. After Sheffey's death in 1830, his widow Maria and her two daughters began a girls boarding school in "Kalorama." During the late Victorian era, the house was used as a hotel by owner Edmonia Bayly whose daughter, Fannie Bayly King, donated it to the City of Staunton in 1940 on the condition that it be used for a public library. In 1968, the City modernized it and built a large addition onto the rear. While the recent work done to the house is not sympathetic with its historic character, the importance of the site and the connections with Beverley, the founder of Staunton, secure for "Kalorama" a major place in the town's history.

# 9. Major Bibliographical References (See Continuation sheet # 4)

Chace, Jacob, Topographical Engineer. <u>Gray's New Map of Staunton</u>. Philadelphia: O. W. Gray & Son, 1877.

Frazier, William T. "T. J. Collins: A Local Virginia Architect and his Practice at the Turn of the Century." M. A. Thesis. Univ. of VA. 1976.


# 10. Geographical Data

Acreage of nominated property08 . 1	· · · · · · · · · · · · · · · · · · ·			
Quadrangle name <u>Staunton</u>		Quad	rangle scale <u>1:2</u>	4,000
UMT References	(9	ee Continuation	n Sheet #36)	
A 117 6695140 41221461710 Zone Easting Northing		17 6 6 9 6 0 Dire Easting	0 4122146 Northing	0181
c 117 6 6 9 6 5 0 4 2 2 4 6 4 0		17 6 6 9 7 8	0 4 2 2 4 5	110
E 1,7 6 6 9 7 6 0 4 2 2 4 4 3 0	ר <u>י</u> דן	7 6 6 9 6 9	0 4 2 2 4 3	40
G 117 66931010 412213 71910	ој н [з	17 66908	0 4 2 2 3 7	610
Verbal boundary description and justificati The Gospel Hill Historic Distric Market and E. Frederick streets, S along the rear property lines of a	t is bounded a along Market	St. to its ter	inning at the minus at Kalor	ama St. the
List all states and counties for properties of	overlapping state	or county bounda	ries	
state N/A code	N/A county	N/A	code	N/A
state N/A code	N/A county	N/A	code	N/A
organization Historic Staunton Fou				
street & number P. O. Box 2534	erren an			
street & number P. O. Box 2534		state V	irginia	ation
street & number P. O. Box 2534	<b>ESERVATIO</b> the state is: local ficer for the Nationa n in the National Re	state V <b>n Officer</b> Historic Preservation gister and certify that	irginia Certification on Act of 1966 (Public tit has been evaluation	ic Law 89-
street & number P. O. Box 2534 city or town Staunton <b>12. State Historic Pre</b> The evaluated significance of this property within national	eservation the state is: local ficer for the National Rep the Heritage Co	state V <b>n Officer</b> Historic Preservation gister and certify than nservation and Recre	irginia Certification on Act of 1966 (Public tit has been evaluation	ic Law 89-
street & number       P. 0. Box 2534         city or town       Staunton <b>12.</b> State       Historic Preservation         The evaluated significance of this property within	eservation the state is: local ficer for the National Rep the Heritage Co	state V <b>ON OFFICER</b> Historic Preservation gister and certify than hservation and Recru- Mtcluble	irginia Certification on Act of 1966 (Public tit has been evaluation	lic Law 89– ted
street & number P. O. Box 2534 city or town Staunton <b>12. State Historic Pre</b> The evaluated significance of this property within national Xstate As the designated State Historic Preservation Off 665), I hereby nominate this property for inclusion according to the criteria and procedures set forth State Historic Preservation Officer signature H. Bryan Mitchell title Executive Director	eservation the state is: local ficer for the National n in the National Rep by the Heritage Co A. Mya	state V <b>on Officer</b> Historic Preservation gister and certify than historic and Recru- <i>Mutchull</i> data	irginia <b>Certific</b> on Act of 1966 (Publ t it has been evalua eation Service.	lic Law 89– ted
street & number P. O. Box 2534 city or town Staunton <b>12. State Historic Pre</b> The evaluated significance of this property within 	eservation the state is: local ficer for the National n in the National Rep by the Heritage Co A. Mya	state V <b>on Officer</b> Historic Preservation gister and certify than historic and Recru- <i>Mutchull</i> data	irginia Certification on Act of 1966 (Public t it has been evaluation eation Service.	lic Law 89– ted
street & number P. O. Box 2534 city or town Staunton <b>12. State Historic Pre</b> The evaluated significance of this property within national Xstate As the designated State Historic Preservation Off 665), I hereby nominate this property for inclusion according to the criteria and procedures set forth State Historic Preservation Officer signature H. Bryan Mitchell title Executive Director For HCRS use only	eservation the state is: local ficer for the National n in the National Rep by the Heritage Co A. Mya	state V <b>In Officer</b> Historic Preservation gister and certify than the servation and Recru- <i>Mytelull</i> da gister da	irginia Certification on Act of 1966 (Public t it has been evaluation eation Service.	lic Law 89– ted

**United States Department of the Interior** National Park Service

## National Register of Historic Places Inventory—Nomination Form

GOSPEL HILL HISTORIC DISTRICT, Staunton, Virginia Continuation sheet 1 ltem number



Page 1

7

7. <u>DESCRIPTION</u> - - Architectural Analysis

fifteen or twenty rooms. Although many have now been converted into apartments, exterior alterations have usually been kept to a minimum. Only nine structures in the district were originally built as duplexes or multi-family units.

Brick and frame houses predominate in the district. The frame buildings display a variety of sidings, such as German or beaded, while others have wooden shingles in "fishscale" or other decorative patterns. In addition, there are a number of stucco houses dating from the early part of this century as well as a few frame houses where the original siding has been covered with asbestos shingles, aluminum siding or similar detracting material. Fortunately, however, the exterior detailing on porches and around openings has, in the great majority of cases, been retained.

The oldest building in the district is thought to be "Kalorama," originally built by the family of Sir William Beverley, founder of Staunton, Although tradition dates parts of the building as early as 1738, its relatively sophisticated style and brick construction make it unlikely to have been constructed much earlier than 1790-1800.

The eastern side of town was not subject to much development prior to 1839, when Beverley (or Main) Street was extended beyond Coalter Street to gain access to the newly-established school for the deaf and blind. During the 1840's several brick dwellings in a simple Greek Revival style were built in the area, and were soon followed by a succession of homes in all styles of the Victorian era. Although many structures are vernacular or exhibit Italianate influences, the district includes excellent local examples of the following: Greek Revival, Gothic Revival, Queen Anne, Richardsonian, Romanesque, Shingle Style, Chateauesque, Stick Style, Tudor Revival, Colonial and Georgian Revival, and Bungalow.

Buildings of particular architectural interest include: the Woodrow Wilson Birthplace, 24 North Coalter Street (Greek Revival, 1846); Thomas Michie House, 324 East Beverley Street (Greek Revival, ca. 1847); J. C. M. Merrillat House, 521 East Beverley Street (Gothic Revival, 1851); "The Oaks," 437 East Beverley Street (Queen Anne, 1888); Arista Hoge House, 215 Kalorama Street (Richardsonian Romanesque, 1891); "Oakdene," 605 East Beverley Street (Queen Anne, 1893); Catlett House, 303 Berkeley Place (Queen Anne/Shingle Style, 1897); "Capote," 649 East Beverley Street (Tudor Revival, ca. 1905); and "Shannon Hill," 172 North Coalter Street (Colonial Revival 1913).

Acreage figure was obtained from the City of Staunton Engineering Department and is based on boundary lines drawn on Assessor's Maps.


<sup>2</sup>Staunton's downtown area is listed in the National Register of Historic Places as the Beverley Historic District.

<sup>3</sup>The seven properties within the Gospel Hill Historic District listed in the National Register of Historic Places are: Woodrow Wilson Birthplace, 24 North Coalter Street; "The Oaks," 437 East Beverley Street; Thomas Michie House, 324 East Beverley Street; J. C. M. Merrillat House, 521 East Beverley Street; "Oakdene," 605 East Beverley Street; Catlett House, 303 Berkeley Place; and Arista Hoge House, 215 Kalorama Street.

United States Department of the Interior National Park Service

### National Register of Historic Places Inventory—Nomination Form

GOSPEL HILL HISTORIC DISTRICT, Staunton, Virginia Continuation sheet 2 Item number



OMB No. 1024-0018

Exp 10-31-84

#### 8. <u>SIGNIFICANCE</u> -- Historical Background

As Staunton grew during the 19th century, many educational institutions opened in the area. One of the earliest, which contributed greatly to the growth of the Gospel Hill area, was a special school for the handicapped - the first institution in the United States to provide schooling for both deaf and blind students. Staunton had been selected as the site for the Virginia Institute for the Education of the Deaf and Dumb and the Blind because it was "...central and accessible to all parts of the state...and in the midst of cheap and abundant country."<sup>4</sup> Work on the main building of the school, designed by Baltimore architect Robert Cary Long, was begun in 1839. The erection of this handsome Greek Revival-structure and the subsequent growth of the institution had a direct effect on the development of the Gospel Hill neighborhood. East Beverley Street was extended past the Winchester Road (now Coalter Street) primarily to provide access to the new school, and for many years thereafter it was known as the "Institution Road." The dwellings that were constructed in this newly-opened neighborhood were substantial, reflecting the wealth and solid social standing of their owners.


8

Indeed, a great many prominent Virginians have called the Gospel Hill area home. The most famous, of course, was Thomas Woodrow Wilson, 28th President of the United States, who was born in the Presbyterian Manse at 24 North Coalter Street in 1856. Today, his birthplace is maintained as a house museum and is considered one of Staunton's most historic buildings. However, other well-known persons lived in this district far longer than did Wilson and made their own unique contributions to the growth of the town. Major Jed Hotchkiss was a New Yorker who came to Virginia in the late 1850s. When the Civil War broke out, he became topographical engineer to Generals Lee and Jackson. After the war, he settled in Staunton, at 437 East Beverley Street, in the house he called "The Oaks." Arista Hoge, who served as City Treasurer for thirty-eight years and made many improvements to Thornrose Cemetery during his years as President of the Cemetery Company, lived at 215 Kalorama Street. Staunton had the first City Manager in the country, its citizens having invented this now-common form of local government; Charles Ashburner came from Richmond to fill the position and resided at 340 East Beverley Street. Virginia Supreme Court Chief Justice Henry Winston Holt and Alan Caperton Braxton, who was instrumental in establishing the State Corporation Commission, both lived at 324 East Beverley Street. One of the original administrators of the Virginia School for the Deaf and Blind, Dr. J. C. M. Merrillat, resided at 521 East Beverley Street. The Hon. Edward Echols, Lieutenant Governor of Virginia from 1898 until 1902, built his home at 605 East Beverley Street. In addition to these individuals, many well-respected families had their homes within this district. The Erskines, Blackleys, Catletts, Braxtons, Holts, among others, were and still are familiar names in the Staunton area.

Architecturally the Gospel Hill Historic District is significant for its collection of some of Staunton's most sophisticated and elaborate residences. Its importance is best seen when viewed in context with the physical growth of the town. Staunton's original town plan of 1747-48 (see Map #1) was expanded over many years as landowners deeded over large parcels of their land to the city or adjacent county acreage was annexed. In 1786, the area west of the courthouse, comprising some twenty-five acres and originally given by Beverley for use as a county common, was sub-divided into streets and lots. Market and Coalter Streets were laid out in that survey, which was known as the "Beverley Addition" (see Map #2). The rest of the district is contained in the large 1860 annexation that surrounded the entire existing

### National Register of Historic Places Inventory—Nomination Form

GOSPEL HILL HISTORIC DISTRICT, Staunton, Virginia Continuation sheet 3 Item number



OMB No. 1024-0018

Exp. 10-31-84

8. SIGNIFICANCE --- Historical Background

town at the time (see Map #3).

The district developed largely along two main residential streets. The first, Coalter Street, known in the early days as the "Winchester Road," lead to the great Valley Pike that went to Winchester. The other street is East Beverley. Until the 1840s, Beverley stopped at Coalter, at that corner known as "Gospel Hill," but with the establishment of the Institute for the Deaf and Dumb and the Blind in 1839, Beverley was extended to give access to that institution. As homes began to be built along it, East Beverley Street became a prestigious address, a fact easily borne out by the large and well-kept residences that line the street.

8

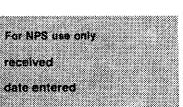
Most of Staunton's growth took place in the half-century immediately following the Civil War. The population tripled and great fortunes were made and lost in land sales, agriculture, and mineral speculation in nearby West Virginia. It was during these boom years that much of Gospel Hill was developed. Although there are several examples of early architecture, such as Greek Revival, the great majority (over sixty-five percent) of the two hundred structure in the district date from between 1870 and 1920. The styles of that period -- from the Italianate to the Bungalow -- are all represented, giving the district great visual diversity.

After 1920, few new structures were built in the district as growth occurred further and further out from the city's center. What remains today is a unique collection of late Victorian and early 20th-century housing with few non-conforming structures--all immediately adjacent to the town's core.

There are many buildings of particular architectural and/or historical merit in the Gospel Hill Historic District. By far the best known is the Woodrow Wilson Birthplace at 24 North Coalter Street (Greek Revival, 1846, a National Historic Landmark, HABS), which underwent an academic restoration in 1979. In addition, there are a number of other significant properties, six of which have recently been added to the National Register of Historic Places. "The Oaks" (1888, National Register), the home of Major Jed Hotchkiss, is a true showcase of Victorian splendor. Staunton's finest Queen Anne structure, also on East Beverley Street, is Edward Echols' home, "Oakdeng," (1893, National Register). The Arista Hoge House (1891, National Register) on Kalorama Street is Staunton's only residence executed in the Richardsonian Romanesque style. "Kalorama" (ca. 1800), today the public library, is on the site of Beverley's original manor house on Market Street. J. C. M. Merrillat, an early administrator at VSDB, built his Gothic Revival cottage near the school (1851, National Register). The prominent Catlett family built their sophisticated Queen Anne-style residence at 303 Berkeley Place (ca. 1896, National Register). The Thomas Michie House (ca. 1847, National Register), one of the early Greek Revival houses along this road, has been owned by many illustrious Stauntonians. "Capote" (1905), 649 East Beverley Street, is a fine local interpretation of the Tudor Revival style. The 1913 Colonial Revival at 172 North Coalter and the 1912 Georgian Revival at 305 East Beverley Street are two of architect Sam Collins' finest early residences.

## National Register of Historic Places Inventory—Nomination Form

GOSPEL HILL HISTORIC DISTRICT, Staunton, Virginia Continuation sheet 4 Item number



**Page** 3, 1

OMB No. 1024-0018

Exp. 10-31-84

8. SIGNIFICANCE --- Historical Background

Although the bulk of the district's structures are builder-designed, there are many designed by one architect and his firm. T. J. Collins, who re-located in Staunton about 1890, designed or remodeled nearly two hundred buildings in Staunton, many of which are located within the Gospel Hill Historic District. When Collins retired in 1911, his son Sam Collins took over the firm, which is still in existence today and still has in storage most of the Collins' architectural drawings. Some of T. J. and Sam Collins' finest works are to be found in the Gospel Hill area. among them: the Arista Hoge House at 215 Kalorama Street (Richardsonian Romanesoue, 1891); 227 Kalorama Street (Jacobethan Revival, 1898); Effinger House at 18 North Coalter Street (Chateauesque, ca. 1898); 305 East Beverley Street (Georgian Revival, 1912) 172 North Coalter Street (Colonial Revival, 1913); Temple House of Israel at 15 North Market Street (Near Eastern motifs, 1925); and 203 North Coalter Street (Spanish Colonial Revival, 1926).

8, 9

<sup>1</sup>J. Lewis Peyton, <u>History of Augusta County</u>, <u>Virginia</u> (Harrisonburg, Virginia: C. J. Carrier Company), p.257. (Note that the names "Beverley" and "Main" have often been used interchangeably over the years for the same street.)

<sup>2</sup>Sources are not agreed as to whether this site was actually occupied by a "manor house" (i.e. a residence) or by Beverley's "mill place" (presumably a grist mill or something similar); it is referred to as both in histories. All agree, however, that Sir William Beverley never resided for any length of time on his Augusta land grant, probably preferring his home in Essex County.

<sup>3</sup>For a more complete history of the city of Staunton, refer to the National Register nomination form for the Beverley Historic District.

<sup>4</sup>"VSDB and Dejarnette Both Notable," Area Bicentennial Edition, <u>Staunton Leader</u>, July 2, 1976, p.77.

- 9. MAJOR BIBLIOGRAPHICAL REFERENCES
- Gordon, Armistead C. Staunton, Virginia: Its Past, Present and Future. New York: The South Publishing Company, n.d. (ca. 1893).
- Hotchkiss, Jedediah. <u>Map of Staunton in Augusta County, Virginia</u>. Philadelphia: Worley and Bracher, 1870.
- Hotchkiss, Jedediah and Waddell, Joseph A. <u>Historical Atlas of Augusta County</u>, <u>Virginia</u>. Chicago: Waterman, Watkins and Company, 1885.
- Peyton, J. Lewis. <u>History of Augusta County</u>, <u>Virginia</u>. 2nd ed. Bridgewater, Virginia: C. J. Carrier Company, 1953; reprint ed. 1972.

### United States Department of the Interior National Park Service

### National Register of Historic Places Inventory-Nomination Form

GOSPEL HILL HISTORIC DISTRICT, Staunton, Virginia Continuation sheet 5 Item number 9, 4

#### 9. MAJOR BIBLIOGRAPHICAL REFERENCES

Sanborn Insurance Maps. New York: Sanborn Map Company, 1886-1929.

Staunton Daily News Illustrated Edition, July, 1896.

- Staunton Deed and Tax Records. City Hall: Office of the Clerk of the Circuit Court, Staunton, Virginia,
- Staunton in 1901. Chicago: The Levytype Company, 1901.

Staunton Leader Area Bicentennial Edition, July, 1976.

- Staunton The Queen City, 1761-1906. The Dispatch and News (Historical and Industrial Number). Staunton: Augusta Printing Corporation, 1906.
- Waddell, Joseph A. Annals of Augusta County. 2nd ed. C. Russell Caldwell, 1901; reprint edition, Harrisonburg, Virginia: C. J. Carrier Company, 1979.

Wayland, John W. Historic Homes of Northern Virginia. Staunton: The McClure Company, 1937.

4. OWNER OF PROPERTY

FOLLOWING IS A LISTING OF ALL PROPERTY OWNERS IN THE GOSPEL HILL HISTORIC DISTRICT:

#### BERKELEY PLACE


North Side:

303:	Ida A. Showker	
	303 Berkeley Place	
	Staunton, Virginia 24401	1

Mary Pancake 311: c/o UVB Trust Dept. P. O. Box 1269 Staunton, Virginia 24401 Thomas G., Jr. and Clair Bell 315 Berkeley Place

Staunton, Virginia 24401

Martha Ann King Kendall 317 Berkeley Place Staunton, Virginia 24401



OMB No. 1024-0018

Exp. 10-31-84

**United States Department of the Interior National Park Service** 

### **National Register of Historic Places Inventory**—Nomination Form

GOSPEL HILL HISTORIC DISTRICT, Staunton, Virginia Item number 4 Continuation sheet 6

4.	OWNER	$\mathbf{OF}$	PROPERTY

BERKELEY PLACE (con't.)

North Side: (con't.)

321:	Frederick C. Hamer, Jr. 2202 N. Berkshire Road
	Charlottesville, Virginia 22901
325:	Lenwood Shiflet
	1411 West Beverley Street
	Staunton, Virginia 24401
South Side:	
304:	Emylee M. Bennett 304 Berkeley Place
	Staunton, Virginia 24401
310:	Wilson T. and Elizabeth P. Crandall
	310 Berkeley Place


- Staunton, Virginia 24401 Herbert W. and M. S. Chew 312: 312 Berkeley Place
- Staunton, Virginia 24401 William O. and I. B. Kivlighan 314: 314 Berekley Place

Staunton, Virginia	24401
Ollie B. Raymond Route 2, Box 391-A	24401

#### EAST BEVERLEY STREET

#### North Side:

Parking Lot:	City of Staunton
-	c/o Mr. R. Gene McCombs
	P. O. Box 58
	Staunton, Virginia 24401



OMB No. 1024-0018 Exp. 10-31-84

## National Register of Historic Places Inventory—Nomination Form

GOSPEL HILL HISTORIC DISTRICT, Staunton, Virginia Continuation sheet 7 Item number OMB No. 1024-0018 Exp. 10-31-84

For NPS use only received date entered Page 3

4

#### 4. OWNER OF PROPERTY

EAST BEVERLEY STREET (con't.)

North Side: (con't.)

213-215:	Stanley M. and Martha S. Sokolowski 440 Mt. View Drive Staunton, Virginia 24401
217:	Kenneth T. Urquhart 217 E. Beverley Street Staunton, Virginia 24401
221:	Alvah S. Mattox, Jr. 12723 Brewster Circle Woodbridge, Virginia 22192
225:	Felix B. and Pauline C. Kivlighan 225 E. Beverley Street Staunton, Virginia 24401
229:	Anne and Edward Woodward, Jr. 229 E. Beverley Street Staunton, Virginia 24401
235:	Mrs. Frank R. Pancake 235 E. Beverley Street Staunton, Virginia 24401
301:	Walter G. and Elva M. Gander 301 E. Beverley Street Staunton, Virginia 24401
305:	Frank R. and Grace George Pancake 305 E. Beverley Street Staunton, Virginia 24401
Lot Gospel Hill/3 (portion) (map 376)	Frank R. and Grace George Pancake 305 E. Beverley Street Staunton, Virginia 24401
Lot Gospel Hill/3 (portion) (map 376)	W. Jackson and Grace M. Galbraith 313 E. Beverley Street Staunton, Virginia 24401

(See Continuation Sheet # 8)

United States Department of the Interior National Park Service

# National Register of Historic Places Inventory—Nomination Form

GOSPEL HILL HISTORIC DISTRICT, Staunton, Virginia Continuation sheet 8 Item number 4

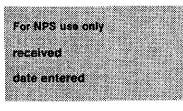
4. OWNER OF PROPERTY

EAST BEVERLEY STREET (con't.)

North Side: (con't.)

313:	W. Jackson and Grace M. Galbraith 313 E. Beverley Street Staunton, Virginia 24401
317:	Richard and Beatrice M. Wills 317 E. Beverley Street Staunton, Virginia 24401
Lot B/3: (map 376)	Richard and Beatrice M. Wills 317 E. Beverley Street Staunton, Virginia 24401
331:	Mary Jane Armentrout 331 E. Beverley Street Staunton, Virginia 24401
337:	Angel, Jr. and Beth Negron P. O. Box 2312 Staunton, Virginia 24401
405:	Robert R. and Nora J. Lloyd 405 E. Beverley Street Staunton, Virginia 24401
411:	Wilson F., Jr. and Elizabeth Vellines 411 E. Beverley Street Staunton, Virginia 24401
Lot B/7: (map 376)	Wilson F., Jr. and Elizabeth Vellines 411 E. Beverley Street Staunton, Virginia 24401
425:	Carie D. III & Debbie Buckley 425 E. Beverley Street Staunton, Virginia 24401
437:	Fletcher and Margaret Collins 437 E. Beverley Street Staunton, Virginia 24401

(See Continuation Sheet #9)



**United States Department of the Interior** National Park Service

### National Register of Historic Places Inventory—Nomination Form

GOSPEL HILL HISTORIC DISTRICT, Staunton, Virginia Continuation sheet 9 Item number OMB No. 1024-0018 Exp. 10-31-84

4 Page 5

For NPS use only

4. OWNER OF PROPERTY

EAST BEVERLEY STREET (Con't.)

North Side: (con't.)

501:	Jack H. and Katherine L. Presbury 501 E. Beverley Street Staunton, Virginia 24401
509:	George A. Allen (Estate) c/o First & Merchants Bank P. O. Box 26903 Richmond, Virginia 23261
521	Stanley G. and Jean M. Cline 521 E. Beverley Street Staunton, Virginia 24401
605	Harriet E. Hanger 605 E. Beverley Street Staunton, Virginia 24401
605 <sup>1</sup> 2:	Harriet E. Hanger 605 E. Beverley Street Staunton, Virginia 24401
611:	Allen L., Sr. and Katherine Persinger 611 E. Beverley Street Staunton, Virginia 24401
615:	Anne D. Belz 615 E. Beverley Street Staunton, Virginia 24401
Lot F/10: (map 343)	Ann D. Belz 615 E. Beverley Street Staunton, Virginia 24401
Lot F/11: (map 343)	J. P. and Palmer L. Jones 621 E. Beverley Street Staunton, Virginia 24401
621:	J. P. and Palmer L. Jones 621 E. Beverley Street Staunton, Virginia 24401

**United States Department of the Interior** National Park Service

### National Register of Historic Places Inventory—Nomination Form

GOSPEL HILL HISTORIC DISTRICT, Staunton, Virginia Continuation sheet 10 Item number 4

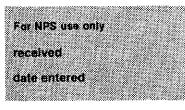
4. OWNER OF PROPERTY

EAST BEVERLEY STREET (con't.)

North Side: (con't.)

649:	Mary McAuliffe Erskine, et. al. 329 Sherwood Avenue Staunton, Virginia 24401
Lots G/3 & G/4: (map 343)	Mary McAuliffe Erskine, et. al. 329 Sherwood Avenue Staunton, Virginia 24401
675:	Joseph F. and Rosemary R. Hackett 675 E. Beverley Street Staunton, Virginia 24401
683 <b>:</b>	Mary Braxton Armistead Sherwood Lane Staunton, Virginia 24401
687:	Lorna Beers Chambers 687 E. Beverley Street Staunton, Virginia 24401
South Side:	
204:	R. T. Dalton, et. al. P. O. Box 219 Waynesboro, Virginia 22980
208:	Victor M. Santos, et. al. P. O. Box 2516 Staunton, Virginia 24401
214:	Mary Beirne Nutt %Robert N. Nutt 506 E. Beverley Street Staunton, Virginia 24401
220:	Edward G. and Elizabeth S. Brant 220 E. Beverley Street Staunton, Virginia 24401

(See Continuation Sheet # 11)



OMB No. 1024-0018 Exp. 10-31-84

**United States Department of the Interior** National Park Service

### National Register of Historic Places Inventory—Nomination Form

GOSPEL HILL HISTORIC DISTRICT, Staunton, Virginia Continuation sheet 11 Item number 4

4. OWNER OF PROPERTY

EAST BEVERLEY STREET (con't.)

South Side: (con't.)

222:	Joseph and Lillian Morse 909 Clemmer Lane Staunton, Virginia 24401
230:	Page M. Kable (Mrs.) 230 E. Beverley Street Staunton, Virginia 24401
232:	Dorothy Gaines Payne 232 E. Beverley Street Staunton, Virginia 24401
238:	Helen H. Holt 238 E. Beverley Street Staunton, Virginia 24401
302-304:	Archibald A. and Margaret P. Sproul P. O. Box 2006 Staunton, Virginia 24401
310:	Archibald A. and Margaret P. Sproul P. O. Box 2006 Staunton, Virginia 24401
316:	P. Donald and Susan H. Moses 316 E. Beverley Street Staunton, Virginia 24401
324:	Sarah E. Nutt 324 E. Beverley Street Staunton, Virginia 24401
332:	Mary Caperton Rosenberger 332 E. Beverley Street Staunton, Virginia 24401
340:	Chesley and Elizabeth Elroy 340 E. Beverley Street Staunton, Virginia 24401
402:	David and Peggy Klein 402 East Beverley Street Staunton, Virginia 24401

(See Continuation Sheet # 12)

Faye

OMB No. 1024-0018 Exp. 10-31-84

For NPS use only received date entered

- 7

### **United States Department of the Interior National Park Service**

### **National Register of Historic Places Inventory**—Nomination Form


GOSPEL HILL HISTORIC DISTRICT, Staunton, Virginia Item number Continuation sheet 12

#### 4. OWNER OF PROPERTY

EAST BEVERLEY STREET (con't.)

South Side (con't.)

414:	Marion Lee Cobbs Stuart 414 E. Beverley Street Staunton, Virginia 24401
Lot F/5A: (map 376)	Ellen W. Chinn 422 E. Beverley Street Staunton, Virginia 24401
Lot F/6: (map 376)	Ellen W. Chinn 422 E. Beverley Street Staunton, Virginia 24401
422:	Ellen W. Chinn 422 E. Beverley Street Staunton, Virginia 24401
Lot F/8: (map 376)	Ellen W. Chinn 422 E. Beverley Street Staunton, Virginia 24401
434:	Philip A. and C. M. Miller P. O. Box 2366 Staunton, Virginia 24401
440:	William J. and Peggy M. Barbour 440 East Beverley Street Staunton, Virginia 24401
506:	Mary Beirne Kerr Nutt c/o Robert N. Nutt 506 East Beverley Street Staunton, Virginia 24401
512:	William B. and Ruth E. Tanner 512 East Beverley Street Staunton, Virginia 24401
654:	Emma C. Smith 654 East Beverley Street Staunton, Virginia 24401
	(See Continuation Sheet # 13)



Page

4

OMB No. 1024-0018 Exp. 10-31-84

United States Department of the Interior National Park Service

### National Register of Historic Places Inventory—Nomination Form

GOSPEL HILL HISTORIC DISTRICT, Staunton, Virginia Continuation sheet 13 Item number 4

4. OWNER OF PROPERTY

EAST BEVERLEY STREET (con't.)

South Side (con't.)

660:	Emma C. Smith 654 East Beverley Street Staunton, Virginia 24401
Lot J/6: (map 343)	Jennie E. Smith c/o Emma C. Smith 654 East Beverley Street Staunton, Virginia 24401
674:	Annie W. Smith 7015 Louise Road Philadelphia, PA 19138


NOTE: Virginia School for Deaf & Blind owns several parcels of land along south side of East Beverley, located between #512 and #674. These lots are considered part of the VSDB property and are not included in the Gospel Hill Historic District. VSDB owns the following lots: F/12A (map 376); J/10, J/9, J/5, J/4, J/2 & J/1 (map 343).

COALTER STREET ( South to North)

East Side:

31 South:	James W. and Iva H. Chambers 9701 Lawn Dale Drive Silver Spring, MD 20901
29 South:	Donna O. Bailey 1120 Walnut Street Staunton, Virginia 24401
23South:	Annabelle Lambert 23 S. Coalter Street Staunton, Virginia 24401
19 South:	Percy H. Willson II 328 Rainbow Drive Staunton, Virginia 24401
15 South:	Emylee Bennett 304 Berkeley Place Staunton, Virginia 24401

(See Continuation Sheet # 14)



**United States Department of the Interior** National Park Service

# **National Register of Historic Places** Inventory-Nomination Form

GOSPEL HILL HISTORIC DISTRICT, Staunton, Virginia **Continuation sheet** Item number 14


#### OWNER OF PROPERTY 4.

COALTER STREET (South to North) (con't.)

(con't.) East Side:

107 North:	Wendell C. Weeks 107 North Coalter Street Staunton, Virginia 24401
129-133 North:	John H., Jr. and M. L. Thomas Greenville, Virginia 24440
135 North:	Wayne C. and Vicky W. Chapman 135 N. Coalter Street Staunton, Virginia 24401
141 North:	Virginia Ellen Tyree 649 Gypsy Avenue Staunton, Virginia 24401
145 North:	Roy H. Linger 145 N. Coalter Street Staunton, Virginia 24401
147 North:	Myron D. and Carol V. Prescott 147 N. Coalter Street Staunton, Virginia 24401
151 North:	Catherine Marie Kennedy 151 N. Coalter Street Staunton, Virginia 24401
155 North:	John T. Beck 155 North Coalter Street Staunton, Virginia 24401
161 North:	Marion P. Samuels 161 N. Coalter Street Staunton, Virginia 24401
165 North:	Lee E. Hersch 165 North Coalter Street





(See Continuation Sheet # 15)

Staunton, Virginia 24401

**United States Department of the Interior National Park Service** 

### **National Register of Historic Places** Inventory-Nomination Form

GOSPEL HILL HISTORIC DISTRICT, Staunton, Virginia Continuation sheet 15 Item number 4

#### 4. OWNER OF PROPERTY

COALTER STREET (South to North) (con't.)

East Side (con't.)

Lot D/15: (map 343)	Mrs. E. W. Opie 203 N. Coalter Street Staunton, Virginia 24401
203 North:	Mrs. E. W. Opie 203 N. Coalter Street Staunton, Virginia 24401
Lot D/14A: (map 343)	Mrs. E. W. Opie 203 N. Coalter Street Staunton, Virginia 24401
215 North:	Don S. and Gloria F. Reid 215 N. Coalter Street Staunton, Virginia 24401
301 North:	Mabel H. Kivlighan 301 N. Coalter Street Staunton, Virginia 24401
311 North:	Elizabeth A. Dobbins 311 N. Coalter Street Staunton, Virginia 24401
315 North:	Elizabeth S. Grey 315 N. Coalter Street Staunton, Virginia 24401
317 North:	William C. and Donna H. Love 317 North Coalter Street Staunton, Virginia 24401
327 North:	L. M. and Betty M. Barkley % Virginia Federal S & L Assn. P. O. Box 98 Waynesboro, Virginia 22980
331 North:	Calvin J. and Clara H. Botkin 331 N. Coalter Street Staunton, Virginia 24401

OMB No. 1024-0018 Exp. 10-31-84

For NPS use only received date entered

> 11 Page

(See Continuation Sheet # 16)

**United States Department of the Interior** National Park Service

## **National Register of Historic Places Inventory**—Nomination Form

GOSPEL HILL HISTORIC DISTRICT, Staunton, Virginia Continuation sheet 16 Item number


#### OWNER OF PROPERTY 4.

COALTER STREET (South to North (con't.)

East Side (con't.)

333 North:	Melvin O. and Ruth E. Wiggins 342 Sherwood Avenue Staunton, Virginia 24401
349 North:	Lewis C., Jr. and Judy W. Dewitt 312 Baldwin Drive Staunton, Virginia 24401
Lot VA Land Co./19½ portion: (map 343)	Lewis C., Jr. and Judy W. Dewitt 312 Baldwin Drive Staunton, Virginia 24401
Lot VA Land Co./19½ portion: (map 343)	William L. and Dainty R. Jarrett Route 1, Box 468 Fishersville, Virginia 22939
351 North:	William L. Dainty R. Jarrett Route l, Box 468 Fishersville, Virginia 22939
353 North:	Kenneth L. and C. R. Frye 353 N. Coalter Street Staunton, Virginia 24441
365 North:	Stuart J. Dunnings, Jr. %Dunning and Gibson Duncan Building 530 S. Pine Street Lansing, MI 48933
369 North:	Kenneth Lee Jones 815 N. Augusta Street Staunton, Virginia 24401
379 North:	Lewis V. & Brenda C. Bolen 379 N. Coalter Street Staunton, Virginia 24401

(See Continuation Sheet # 17)



OMB No. 1024-0018 Exp. 10~31-84

4

United States Department of the Interior National Park Service

# National Register of Historic Places Inventory—Nomination Form

GOSPEL HILL HISTORIC DISTRICT, Staunton, Virginia Continuation sheet 17 Item number 4


#### 4. <u>OWNER OF PROPERTY</u>

COALTER STREET (South to North (con't.)

West Side:

28 South:	Lucille J. Hurowitz 28 S. Coalter Street Staunton, Virginia 24401
22 South:	Charlotte Spotts DeBaun Coffman 22 South Coalter Street Staunton, Virginia 24401
18 South:	Herbert H. Henley 18 South Coalter Street Staunton, Virginia 24401
I4 South:	Philip W. & Beverley Moran 14 S. Coalter Street Staunton, Virginia 24401
10 South:	Ressie D. Coiner 10 S. Coalter Street Staunton, Virginia 24401
18 North:	Woodrow Wilson Birthplace Foundation c/o Waller C. Lescure P. O. Box 24 Staunton, Virginia 24401
20 North:	Woodrow Wilson Birthplace Foundation % Waller C. Lescure P. O. Box 24 Staunton, Virginia 24401
24 North:	Woodrow Wilson Birthplace Foundation % Waller C. Lescure P. O. Box 24 Staunton, Virginia 24401
138-140 North:	Mark D. Finch P. O. Box 2382 Staunton, Virginia 24401

(See Continuation Sheet # 18)



United States Department of the Interior National Park Service

### National Register of Historic Places Inventory—Nomination Form

GOSPEL HILL HISTORIC DISTRICT, Staunton, Virginia Continuation sheet 18 Item number 4

#### 4. OWNER OF PROPERTY

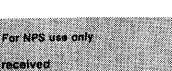
COALTER STREET (South to North) (con't.)

West Side (con't.)

146 North:	Emmett T. Hawpe, et. al. 146 N. Coalter Street Staunton, Virginia 24401
150 North:	Floyd A. & Ada Mae Campbell 150 N. Coalter Street Staunton, Virginia 24401
Lot B/7: (map 343)	Theresa K. Southerington 156 N. Coalter Street Staunton, Virginia 24401
156 North:	Theresa K. Southerington 156 N. Coalter Street Staunton, Virginia 24401
164 North:	First and Merchants National Bank P. O. Box 391 Staunton, Virginia 24401
172 North:	Mary Baldwin College Staunton, Virginia 24401
204 North: (this property includes #219 Kable Street)	Mary Baldwin College Staunton, Virginia 24401
212 North:	John Moorehead Moore 212 N. Coalter Street Staunton, Virginia 24401
216 North:	Samuel G. & Terri E. Scott 216 N. Coalter Street Staunton, Virginia 24401

EAST FREDERICK STREET (All North Side is owned by Mary Baldwin College and is not part of district)

(See Continuation Sheet # 19)



OMB No. 1024--0018

Exp. 10-31-84

date entered

United States Department of the Interior National Park Service

## National Register of Historic Places Inventory—Nomination Form

GOSPEL HILL HISTORIC DISTRICT, Staunton, VirginiaContinuation sheet19Item number4


#### 4. OWNER OF PROPERTY

EAST FREDERICK STREET

South	Side:

204:	The Trace Co. P. O. Box 2703 Staunton, Virginia 24401
212:	Woodrown Wilson Birthplace Foundation % Waller C. Lescure P. O. Box 24 Staunton, Virginia 24401
214-216:	Woodrow Wilson Birthplace Foundation % Waller C. Lescure P. O. Box 24 Staunton, Virginia 24401
218:	Woodrow Wilson Birthplace Foundation % Waller C. Lescure P. O. Box 24 Staunton, Virginia 24401
Lot C/3: (map 343)	Woodrow Wilson Birthplace Foundation % Waller C. Lescure P. O. Box 24 Staunton, Virginia 24401
226:	Woodrow Wilson Birthplace Foundation % Waller C. Lescure P. O. Box 24 Staunton, Virginia 24401
228:	Woodrow Wilson Birthplace Foundation % Waller C. Lescure P. O. Box 24 Staunton, Virginia 24401
230-232:	Woodrow Wilson Birthplace Foundation % Waller C. Lescure P. O. Box 24 Staunton, Virginia 24401

(See Continuation Sheet # 20)



Page 15

**United States Department of the Interior** National Park Service

## National Register of Historic Places Inventory—Nomination Form

GOSPEL HILL HISTORIC DISTRICT, Staunton, Virginia Continuation sheet 20 Item number

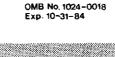
#### 4. OWNER OF PROPERTY

KALORAMA STREET

#### North Side

215:	R. B. and D. E. Johnson et. al. 1861 Newton Street, N.W. Washington, D. C. 20010
217:	Frank K. Southerington 156 North Coalter Street Staunton, Virginia 24401
221:	R. John and Clayton Griffin Route 1, Box 374 Churchville, Virginia 24421
227:	Edward Miska 227 Kalorama Street Staunton, Virginia 24401
229:	William H. & Bertie P. Parsons 229 Kalorama Street Staunton, Virginia 24401
235:	Betty B. Duval 18 Country Club Drive Houma, LA 70360
239:	R. Toms Dalton, et. al. P. O. Box 219 Waynesboro, Virginia 22980
303;	Jessie R. Brown 303 Kalorama Street Staunton, Virginia 24401
305:	James W. & Iva H. Chambers 9701 Lawn Dale Drive Silver Spring, MD 20901
309:	James W. & Iva H. Chambers 9701 Lawn Dale Drive Silver Spring, MD 20901

(See Continuation Sheet # 21)



16

For NPS use only received date entered

Page

4

United States Department of the Interior National Park Service

### **National Register of Historic Places** Inventory---Nomination Form

GOSPEL HILL HISTORIC DISTRICT, Staunton, Virginia Continuation sheet Item number 21 4

4. OWNER OF PROPERTY

KALORAMA STREET (con't.)

(con't.)


313: Victor M. Santos, et. al. Route 6, Box 594 Staunton, Virginia 24401

South Side:

North Side

- 204: Virginia M. Lawson 204 Kalorama Street Staunton, Virginia 24401
- 208: R. Bruce Johnson, et. al. 1861 Newton Street N. W. Washington, D. C. 20010
- 212: Lena McDaniel Hirtriter 212 Kalorama Street Staunton, Virginia 24401
- 218: George F. and Patricia A. Hartsook % Fidelity Bond & Mortgage Co. P. O. Box K-117 Richmond, Virginia 23288
- 222: John D. Crowle, Jr. % Planters Bank & Trust Co. 24 S. Augusta Street Staunton, Virginia 24401
- 226: James W. Chandler 226 Kalorama Street Staunton, Virginia 24401
- Fred C., Jr. and Lynn Hamer 228: 203 Devon Road Charlottesville, Virginia 22901
- 232: Jean A. Tuning 615 Pine Street Staunton, Virginia 24401

(See Continuation Sheet # 22)



OMB No. 1024-0018 Exp. 10-31-84

United States Department of the Interior National Park Service

## National Register of Historic Places Inventory—Nomination Form

GOSPEL HILL HISTORIC DISTRICT, Staunton, Virginia Continuation sheet 22 Item number

#### 4. OWNER OF PROPERTY


South Side (con't.)

KALORAMA STREET (con't.)

236:	R. T. Dalton, et. al. P. O. Box 219 Waynesboro, Virginia 22980
240-242:	Paul P. and Martha A. Vames P. O. Box 2442 Staunton, Virginia 24401
304:	James L. Blackwell P. O. Box 2133 Staunton, Virginia 24401
310:	James L. Blackwell P. O. Box 2133 Staunton, Virginia 24401
314:	Nellie Troxell Dull 314 Kalorma Street Staunton, Virginia 24401
MARKET STREET	
East Side	
33 South:	Helen J. Vames c/o Mrs. David Hicks RD # 2, Middleline Road Ballston Spa, N.Y. 12020
27 South:	Emory Lenwood Shiflet 1411 W. Beverley Street Staunton, Virginia 24401
19 South:	City of Staunton P. O. Box 58 Staunton, Virginia 24401
11 South	Howard M and Mary Hanna

11 South: Howard M. and Mary Hanna 6 N. Augusta Street Staunton, Virginia 24401

(See Continuation Sheet # 23)



OMB No. 1024-0018 Exp. 10-31-84

18

received date entered

Page

4

### **National Register of Historic Places** Inventory-Nomination Form

GOSPEL HILL HISTORIC DISTRICT, Staunton, Virginia Continuation sheet 23 Item number For NPS use only received date entered

Page

19

4. OWNER OF PROPERTY

MARKET STREET (con't.)

East Side (con't.)

15 North:	Jewish Temple
	15 North Market Street
	Staunton, Virginia 24401

21-23 North: The Trace Co. P. O. Box 2703 Staunton, Virginia 24401

#### PLEASANT TERRACE

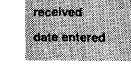
#### North Side:

307:	David and Rebecca McCaskey 307 Pleasant Terrace Staunton, Virginia 24401
Lot D/17: (map 343)	David and Rebecca McCaskey 307 Pleasant Terrace Staunton, Virginia 24401
311:	Maureen K. Coleman 311 Pleasant Terrace Staunton, Virginia 24401
Lot D/19: (map 343)	Maureen K. Coleman 311 Pleasant Terrace Staunton, Virginia 24401
South Side:	
306-308:	Don A. Reid P. O. Box 2703 Staunton, Virginia 24401
310:	Stephen W. and Nancy W. Hedberg

310 Pleasant Terrace Staunton, Virginia 24401

(See Continuation Sheet # 24)

#### OMB No. 1024-0018 Exp. 10-31-84



4

# National Register of Historic Places Inventory—Nomination Form


GOSPEL HILL HISTORIC DISTRICT, Staunton, Virginia Continuation sheet 24 Item number 4

#### 4. OWNER OF PROPERTY

SHERWOOD AVENUE

#### East Side:

301:	Michael K. and Sandra B. Somers 301 Sherwood Avenue Staunton, Virginia 24401
305:	Sue V. Rosser 305 Sherwood Avenue Staunton, Virginia 24401
309:	Albert W. III and Jane S. Morriss 309 Sherwood Avenue Staunton, Virginia 24401
311:	H. Michael, Jr. and Annette S. Hanna 18 Taylor Street Staunton, Virginia 24401
315:	Edward L. and Douglas G. Dodge 315 Sherwood Avenue Staunton, Virginia 24401
321:	Gloria Jones Atkinson 321 Sherwood Avenue Staunton, Virginia 24401
325 <b>:</b>	Ethel M. Smeak 325 Sherwood Avenue Staunton, Virginia 24401
Lot G/5: (map 343)	B. Wayne and Elizabeth Erskine 635 Sherwood Avenue Staunton, Virginia 24401
635: (this # is correct, see note in inventory for explanation)	
Lot G/7: (map 343)	B. Wayne and Elizabeth Erskine 635 Sherwood Avenue Staunton, Virginia 24401



OMB No. 1024-0018 Exp. 10-31-84

# **National Register of Historic Places Inventory**—Nomination Form

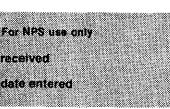
GOSPEL HILL HISTORIC DISTRICT, Staunton, Virginia Continuation sheet 25 Item number

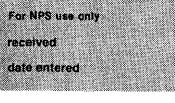
#### 4. OWNER OF PROPERTY

SHERWOOD AVENUE (con't.)

East Side: (con't.)

Lot VA Land Co./7: (map 343)	Thomas C. and Carolyn S. Erskine 353 Sherwood Avenue Staunton, Virginia 24401
353:	Thomas C. and Carolyn S. Erskine 353 Sherwood Avenue Staunton, Virginia 24401
355:	Nancy B. Kiracofe 355 Sherwood Avenue Staunton, Virginia 24401
359:	H. C. Stuart and Emily C. Cochran 359 Sherwood Avenue Staunton, Virginia 24401
Lot VA Land Co./3½ Portion: (map 343)	H. C. Stuart and Emily C. Cochran 359 Sherwood Avenue Staunton, Virginia 24401
Lot VA Land Co./3½ portion: (map 343)	Catherine B. Wright 365 Sherwood Avenue Staunton, Virginia 24401
365:	Catherine B. Wright 365 Sherwood Avenue Staunton, Virginia 24401
Lot VA Land Co./1: (map 343)	Catherine B. Wright 365 Sherwood Avenue Staunton, Virginia 24401
West Side:	
306:	James and Pamela L. Lott 306 Sherwood Avenue Staunton, Virginia 24401
Lot E/15: (map 343)	Mary B. Griffith 314 Sherwood Avenue Staunton, Virginia 24401
	(See Continuation Sheet # 26)





Page 21

4

### National Register of Historic Places Inventory—Nomination Form

GOSPEL HILL HISTORIC DISTRICT, Staunton, Virginia Continuation sheet 26 Item number 4 For NPS use only received

Exp 10-31-84

OMB No. 1024-0018

date entered

Page

22

#### 4. OWNER OF PROPERTY

SHERWOOD AVENUE (con't.)

West Side: (con't.)	
314:	Mary B. Griffith 314 Sherwood Avenue Staunton, Virginia 24401
316:	Michael F. Charlotte M. Kivlighan 800 Fairway Drive Waynesboro, Virginia 22980
320:	Robert L. and Mary B. O'Connell 320 Sherwood Avenue Staunton, Virginia 24401
324:	Blake S. and Susan M. Clark 324 Sherwood Avenue Staunton, Virginia 24401
330:	Ernest C. Echols 330 Sherwood Avenue Staunton, Virginia 24401
334:	William E. And Elizabeth Y. Burrows 334 Sherwood Avenue Staunton, Virginia 24401
342:	Melvin O. and Ruth E. Wiggins 342 Sherwood Avenue Staunton, Virginia 24401
348:	John D. IV and Henrietta H. Hutchinson 348 Sherwood Avenue Staunton, Virginia 24401
Lot VA Land Co./13 <sup>1</sup> 2 portion: (map 343)	John D., IV and Henrietta H. Hutchinson 348 Sherwood Avenue Staunton, Virginia 24401
Lot VA Land Co./13 <sup>1</sup> 2 portion: (map 343)	James R. and Joan W. Kivlighan 354 Sherwood Avenue Staunton, Virginia 24401

(See Continuation Sheet # 27)

# **National Register of Historic Places Inventory**—Nomination Form

GOSPEL HILL HISTORIC DISTRICT, Staunton, Virginia Continuation sheet 27 Item number

4

#### 4. OWNER OF PROPERTY

#### SHERWOOD AVENUE (con't.)


West Side: (con't.)	
354:	James R. and Joan W. Kivlighan 354 Sherwood Avenue Staunton, Virginia 24401
Lot VA Land Co./11: (map 343)	James R. and Joan W. Kivlighan 354 Sherwood Avenue Staunton, Virginia 24401
Lot VA Land Co./10:	Don A. Reid 215 N. Coalter Street Staunton, Virginia 24401
362 <b>:</b>	Don A. Reid 215 N. Coalter Street Staunton, Virginia 24401
Lot VA Land Co./8:	Don A. Reid 215 N. Coalter Street Staunton, Virginia 24401
372:	Ben H. and Lilly S. Smith 380 Sherwood Avenue Staunton, Virginia 24401
380:	Ben H. and Lilly S. Smith 380 Sherwood Avenue Staunton, Virginia 24401
	oranicon, Atternte 74401

#### SYCAMORE STREET

#### North Side:

Lot B/5: (map 343)	Emmett T. Hawpe, et. al. 146 N. Coalter Street Staunton, Virginia 24401
231:	Irene Gertrude Bennett 231 Sycamore Street Staunton, Virginia 24401

(See Continuation Sheet # 28)



Page 23

date entered

## National Register of Historic Places Inventory—Nomination Form

GOSPEL HILL HISTORIC DISTRICT, Staunton, Virginia Continuation sheet 28 Item number 4

4. OWNER OF PROPERTY

SYCAMORE STREET (con't.)

North Side: (con't.)

233:	Margaret W. White 418 Hendren Avenue Staunton, Virginia 24401
235:	John & Rita Whitfield 235 Sycamore Street Staunton, Virginia 24401
237:	Emmett T. Hawpe, et. al. 146 N. Coalter Street Staunton, Virginia 24401
239:	James L. and Barbara M. Rice Scotchtown Farm Route 1, Box 65A Millboro, Virginia 24460
243:	James L. and Barbara M. Rice Scotchtown Farm Route 1, Box 65A Millboro, Virginia 24460
Lots Grand View Add./9 & 10: (map 343)	James L. and Barbara M. Rice Scotchtown Farm Route 1, Box 65A Millboro, VA 24460
245:	Richard H. and Pauline V. Crone %Mary Baldwin College Staunton, Virginia 24401
Lot Grand View Add./12: (map 343)	R. T., III & E. W. Richmond 249 Sycamore Street Staunton, Virginia 24401
249:	R. T., III and E. W. Richmond 249 Sycamore Street Staunton, Virginia 24401
	(See Continuation Sheet # 29)

For NPS use only received date entered

## National Register of Historic Places Inventory—Nomination Form

GOSPEL HILL HISTORIC DISTRICT, Staunton, Virginia Continuation sheet 29 Item number OMB No. 1024-0018 Exp. 10-31-84

# For NPS use only received date entered Page 25

4

#### 4. OWNER OF PROPERTY

SYCAMORE STREET (con't.)

- South Side: (con't.)
  - Lot Grant View Add./1, Mark D. Finch 2,22 P. O. Box 2382 Staunton, Virginia 24401

#### VINE STREET

#### North Side:

Lot C/11: (map 343)	Mrs. Fulton Kegley 309 Vine Street Staunton, Virginia 24401
309:	Mrs. Fulton Kegley 309 Vine Street Staunton, Virginia 24401
313-315:	John H. Thomas, Jr. Greenville, Virginia 24440
319:	Elizabeth P. Howie 319 Vine Street Staunton, Virginia 24401
321:	Helen G. & Mildred M. Ramsey 321 Vine Street Staunton, Virginia 24401
325:	Perry and Demetra Geros 325 Vine Street Staunton, Virginia 24401
335-337:	Ruth T. Jones Route 1, Box 471A Waynesboro, Virginia 22980
South Side:	
308:	H. B. and Elizabeth Hoge 308 Vine Street

308 Vine Street Staunton, Virginia 24401

(See Continuation Sheet # 30)

# National Register of Historic Places Inventory—Nomination Form

GOSPEL HILL HISTORIC DISTRICT, Staunton, Virginia Continuation sheet 30 Item number

Page 26

4

4.	OWNER	OF	PROPERTY
•••	OUTITIE	<u> </u>	T TOT DAGE T

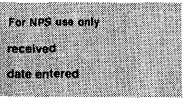
VINE	STREET	(con't.)	
------	--------	----------	--

South Side: (con't.)

330:

- 310: Odile M. Cleveland 310 Vine Street Staunton, Virginia 24401
  - 314-316: P. O. Box 749 Staunton, Virginia 24401
- Lot Gospel Hill/19-12Lewis Mensh, et. al.portion:P. O. Box 749(map 343)Staunton, Virginia 24401
- Lot Gospel Hill/19- $\frac{1}{2}$  E. B. & J. S. Morse portion: 320 Vine Street Staunton, Virginia 24401
- 320: E. B. and J. S. Morse 320 Vine Street Staunton, Virginia 24401
- 326: Lida and Wayne Small 326 Vine Street Staunton, Virginia 24401
  - W. T. and Naomi Salatin Route 1, Box 281 Swoope, Virginia 24479
- 336: William K. & Mary M. McAllister 336 Vine Street Staunton, Virginia 24401
- 340: Thomas Thompson & Mary Murray 340 Vine Street Staunton, Virginia 24401
- Lots D/2,3,4 & 5: (map 343) Fletcher and Margaret Collins 437 E. Beverley Street Staunton, Virginia 24401

OMB No. 1024-0018 Exp. 10-31-84



### National Register of Historic Places Inventory—Nomination Form

GOSPEL HILL HISTORIC DISTRICT, Staunton, Virginia Continuation sheet 31 Item number 7

# For NPS use only received date entered Page 2

#### 7. DESCRIPTION -- Inventory

Following is an itemized inventory of all the properties in the Gospel Hill Historic District. All structures contribute to the historic character of the district unless otherwise specified by the phrase: Structure does not contribute to historic character of district.

#### BERKELEY PLACE

Berkeley Place appears for the first time on a Sanborn Insurance Map of 1891. Prior to this, the area was an estate with a large house which was demolished when the new road was cut through. Precise origin of the name is unknown.

#### North side:

303 (Catlett House): stone and shingles; 3 stories; complex hip and gable roof with projecting gable facing front, bell-shaped turret, swept window and belvedere; 3 bays; -story front and side porch supported by Tuscan columns. Shingle Style residence. Ca. 1896. Finely proportioned design with Palladian window in gable end, strong classical frieze with garlands and swags. Entrance in central bay has elaborate leaded-glass sidelights. Fenestration is varied; many windows with stained or leaded glass. Built for local attorney, R. H. Catlett. Listed in the National Register of Historic Places (7-15-82).

311: yellow brick; 2 stories; hip roof with pedimented dormer; 3 bays; 2-story porch with fluted columns in central bay. Colonial Revival influences. Ca. 1895; porch remodeled mid-20th century. Full entablature with modillion blocks under roof. Entrance in central bay has leaded-glass transom and sidelights; entrance to second-story porch flanked by two narrow openings. Original porch was full across front, with second-story central bay; side portions of porch removed mid-20th century.

315: frame (clapboard and shingles); 2 stories, hip roof, 2 bays; single-story full front porch with dentils. Shingle style influences. Ca. 1892. Modillion blocks in cornice; unusual arch and railing in front of recessed opening in left bay of second story; second story is covered with shingles set in an inbricated pattern. Entrance with transom in west bay. 1/1 lights. Corbelled interior chimney.

317: frame (clapboard); 2 stories, hip roof with projecting gable end facing front; 3 bays; single-story full front porch with brackets and sawn millwork balustrade has projecting gable end section on left which is topped by a small second-story covered balcony. Queen Anne and Stick Style influences. Ca. 1890. Patterned slate shingled roof; shingles and decorative bargeboard in gable ends; architrave trim with corner blocks surround openings. Entrance with transom, and sidelights in west bay. 2/2 lights. Corbelled chimneys.

 $\frac{1}{2}$  321: frame (German siding); 2 stories; intersecting gable roof with gable end facing front; 3 bays; single story,  $\frac{1}{2}$  front porch topped by second-story porch in middle bay

### National Register of Historic Places Inventory—Nomination Form

Ces received date entered 7 Page 3

For NPS use only

#### GOSPEL HILL HISTORIC DISTRICT, Staunton, Virginia Continuation sheet 32 item number

#### 7. BERKELEY PLACE - North side (con't.)

with Stick Style decorated balustrades. Queen Anne and Stick Style influences. Ca. 1890. Shingles in gable end; bow front on first-story right bay. Central bay double entrance; Second-story porch entrance with transom. 2/2 lights. Central chimney.

325: frame (clapboard and shingles); 2½ stories with raised basement; intersecting gable roof with gable end facing front; 3 bays; corner front porch inset under secondstory overhang. Stick Style influences in porch detailing and gable ends. Ca. 1895. Gable ends also decorated with fishscale shingles and bargeboards; west bay entrance with transom has oculus on its left. 2/2 lights.

#### South side:

304: frame (aluminum siding added); 2½ stories; complex hip and gable metal shingle
 is roof with projecting gable facing front and a gable roof dormer; 2 bays; one-story ½
 front porch supported by Tuscan columns. Vernacular dwelling with Stick Style influences.
 Ca. 1890. Gable ends decorated with millwork and stick elements; entrance with transom in west bay. 1/1 lights. Central chimney.

310: frame (shingles added); 2 stories; complex hip roof with gable end facing front; 2 bays; single-story entrance porch with deocrative sawn millwork topped by a gable end. Queen Anne and Stick Style influences. Ca. 1895. Small oculus in front gable end, 3-sided, 2-story projecting bay on left with round headed openings and hoodmolds. West bay entrance with transom. 1/1 lights. Corbelled chimney.

312: frame (German siding); 2 stories; complex hip and gable roof with gable facing front; 3 bays; single-story entrance porch supported by Tuscan columns and topped by a balcony with Chippendale influenced balustrade. Queen Anne influences. Ca. 1980. Patterned slate shingles on roof; architrave trim surround openings. West bay entrance with transom and sidelights. 2/2 lights. Interior end chimney.

314: brick and shingle; 2 stories; hip roof with central two-part dormer; 2 bays; single-story full front porch with projecting central pediment supported by Tuscan columns. Shingle style and Colonial Revival influences. Ca. 1910. Shingles set in imbricated pattern on second story. West bay entrance with transom and sidelights, fenestration is varied with upper sash of second-story openings containing a leadedglass pattern.

316: frame (aluminum siding added); 2 stories; hip roof with central two-part dormer; 10 2 bays; single-story full front porch with projecting central pediment and Tuscan columns in central bay; Vernacular dwelling. Ca. 1890. Decorative bargeboard in gable end; projecting 3-sided bay window on left side wall. Central bay entrance with transom and sidelights. Interior end chimney.

#### **United States Department of the Interior** National Park Service

### National Register of Historic Places Inventory—Nomination Form

GOSPEL HILL HISTORIC DISTRICT, Staunton, Virginia Continuation sheet 33 Item number

## For NPS use only received date entered Page 4

#### 7. EAST BEVERLEY STREET

Beverley Street was one of the original streets in the earliest plat of Staunton (1747) when it is called "Cross Street." Very shortly thereafter, in a revised plat of 1749, it is re-named Beverley Street for Sir William Beverley, who in 1736 received the land grant called "Beverley's Manor." Beverley Street is Staunton's "Main Street" and has also been known by that name on and off through the years. When the institute for the Deaf, Dumb and Blind (VSDB) was built in the early 1840s, Beverley Street was extended past Coalter Street to give access to the school. This portion of Beverley Street was known as "Institute Road" for many years. Residences began being built along this road in the 1840s. At the turn of the century the trolley line ran the full length of Beverley Street from VSDB on the east side to Thornrose Cemetery on the west side.

7

North side:

,%^^`` City Parking Lot

32 11 213-215: stucco; 2 stories; gable roof with gable facing front; 2 bays; 2-story full front porch. English Tudor Revival influences in half timber framing. Ca. 1920. Two entrances in west bay. 6/1 lights.

217: brick; 2 stories with raised basement; hip roof; 2 bays; 1-story full front porch with Tuscan columns. Italianate characteristics. Ca. 1870. Simple bracketed cornice. Entrance in west bay with transom. 6/6 lights. 1 central corbelled chimney.

221: brick; 2 stories; complex hip roof with pediment; 3 bays with projecting, 3-sided, 3 2-story tower on right; 1-story porch across 3 west bays with Tuscan columns. Italianate characteristics. Ca. 1860. Entrance in west bay. 8/1 and 6/1 lights. Remodeling mid-twentieth century resulted in: brackets and hood molds removed; "Federal-Style" entrance, steps, brick walls, and iron railing added; second story added to projecting tower. (1893 publication pictures original house before remodeling).

225: pressed brick (Flemish bond); 2 stories; hip roof; 2 bays; 1-story full front porch with turned balusters and fluted Corinthian columns (altered). Italianate characteristics. Ca. 1860. Bracketed cornice; architrave trim with cornerblocks. Side steps up to porch with entrance in west bay. 6/6 lights. Interior chimney.

229: brick; 2 stories; complex gable roof with projecting gable facing front; 4 bays; 1-story porch across ½ front with second-story porch over entrance. Italianate characteristics with Colonial Revival alterations in porch and fenestration. Ca. 1860. Patterned slate roof. Large decorative brackets in roof cornice. Brick quoins. Porch has paired Corinthian columns. Entrance with transom and side lights in central bay. 3-part window on both stories of projecting gable with lunette in gable end. Label molds over segmental arched openings in east bays with unusual 4 vertical lights over 2. Corbelled chimneys. (1893 publication pictures structure before alterations). **United States Department of the Interior** National Park Service

## National Register of Historic Places Inventory—Nomination Form

GOSPEL HILL HISTORIC DISTRICT, Staunton, Virginia Continuation sheet 34 Item number

				88.
Far N	PS use	only		
recei	ved			
data	entere			

Page 5

#### 7. <u>EAST</u> <u>BEVERLEY</u> <u>STREET</u> -- North side (con't.)

235: brick; 2½ stories; gable roof with 3 "Federal" dormers; 3 bays; 1-story full front porch with Tuscan columns and turned balusters. Colonial Revival. Ca. 1910. Brick quoins. Classical cornice with modillion blocks. Entrance in east bay has fanlight and sidelights. Fenestration is varied. Two endwall chimneys.

7

301: stucco; 2<sup>1</sup>/<sub>2</sub> stories; complex gable roof with projecting gable facing front and central gabled dormer; 3 bays; single-story full front porch. Mild English Tudor Revival influences. Ca. 1910. Simple bracketed porch cornice. Entrance with transom and sidelights in central bay. 3-part openings in both side bays. Stone endwall chimney on left.

305 (Peyton House): brick; 2½ stories; gable roof with 4 "Federal" dormers; 5 bays. Colonial Revival. 1912. Entrance in central bay with unusual frontispiece including tracery in fanlight, flanked by fluted semi-engaged Tuscan columns and sidelights in a Palladian form. Broken pediment over entrance with dentils (this motif echoed in attic story dormers). 6/6 lights. Stone lintels with keystones on first-story openings. Two endwall chimneys. Designed by T. J. Collins & Son.

313: stucco; 2 stories; shallow pitched gable tile roof with gable facing front; 2 bays; Single-story full front and side porch. Spanish Colonial Revival and Prairie School influences. 1915. Stone pillars and foundation surround porch. Entrance in center of west bay. Curious bay window in west bay second story. Stone chimney. Designed by T. J. Collins and Son.

(NOTE: #305 and #313 each own 1/2 portion of Gospel Hill Lot 3, map 376)

317 (Blackley House): brick; 2 stories, complex gable roof with projecting gable facing front; 3 bays; 1-story front porch starting in central bay extending around east corner. Queen Anne characteristics. Ca. 1875. Eclectic mixture of detailing including modillion blocks, dentils and brackets. Entrance with narrow transom and sidelights in center bay. 3-part window in projecting gable with simple Palladian window above. 1/1 lights. Elaborate corbelled chimney.

المرال Lot B/3 (map 376): Part of property of #317.


331: brick and shingles; 2 stories; hip roof with central 2-part hipped dormer; 2 bays; single-story full front and side porch with turned balusters and Ionic columns. Shingle style and Colonial Revival influences (remodelings). Original house dates from circa 1850. Entrance in west bay has leaded-glass transom and sidelights. Interior corbelled chimney. Mid-section of house enlarged and porch changed to current proportions 1904-1909 during major remodeling. House belonged in late 19th century to Nelson Hotchkiss, brother of Major Jed Hotchkiss of "The Oaks" (see #437 E. Beverley Street).

337: frame (asbestos shingles added); 2 stories; complex hip and gable roof with projecting gable facing front; 3 bays; 1-story porch on western half with second-story porch over entrance. Queen Anne characterists. Ca. 1895. Turned balusters and porch posts.

United States Department of the Interior National Park Service

## National Register of Historic Places Inventory—Nomination Form

GOSPEL HILL HISTORIC DISTRICT, Staunton, Virginia Continuation sheet 35 Item number



OMB No. 1024-0018

Exp. 10-31-84

Page 6

#### 7. EAST BEVERLEY STREET -- North side (con't.)

Entrance in central bay. Bay window with framing on first story of projecting gable. Interior chimney. Front bay window added ca. 1910. Designed by T. J. Collins for M. W. Mercereau.

7

405 (Armistead C. Gordon House): frame (clapboards) with stone foundation; 2 stories; hip roof; 3 bays; single-story front and side porchawith coupled Tuscan columns and dentils in cornice. Originally Italianate with Colonial Revival characteristics added during remodeling. Ca. 1855. Three lunettes in stone foundation. Entrance with fanlight and sidelights in center bay. 6/6 lights. Curious bay window on west corner of structure with basement entrance below. Interior chimney. A. C. Gordon was a distinguished lawyer and author and from 1884-1886, mayor of Staunton. His house is of similar design and was built at the same time as 425 East Beverley Street. Deed research indicates that this is one of four houses built in a row prior to 1857 by same builder. Remodeled 1911 by T. J. Collins & Son.

411: brick; 2 stories; gable roof; 3 bays with 2-story wing on left. Colonial Revival. Ca. 1925. Detailing includes modillion blocks in cornice, pedimented frontispiece, and keystones. Entrance in central bay. Fenestration is varied. Two endwall chimneys.

 $\mathcal{A}^{V}$  Lot B/7 (map 376): Private parking for #411.

425: frame (clapboards); 2 stories; hip roof; 3 bays with 2-story side wing on left; single-story entrance portico supported by Tuscan columns. Italianate characteristics. Ca. 1855. Entrance in center bay. Corbelled interior chimney. Windows changed to 1/1 lights; west wing added circa 1910; front porch altered, mid-20th century. Deed research indicated this is one of four houses built in a row prior to 1857 by same builder (See also 405 East Beverley).

United States Department of the Interior National Park Service

### National Register of Historic Places Inventory—Nomination Form

OMB No. 1024-0018 Exp. 10-31-84

For NPS use only received date entered 

Page 7

GOSPEL HILL HISTORIC DISTRICT, STAUNTON, VA Continuation sheet #37 Item number 7

7. DESCRIPTION -- Inventory (continued)

EAST BEVERLEY STREET (continued)

North Side (continued)

(132-21)

437 (The Oaks): brick; 3 stories; complex hip roof; 3 bays; recessed entrance in west bay with sleeping porch above, sleeping porch is also in top level of east bay, both recessed under the roof line. Characteristics of Shingle Style. Ca. 1888. Modillion blocks in cornice. Protruding 5-sided bay on west features brick string courses and open wedge pattern of rubbed bricks forming the joints between each side. Rear portion of house is a 3-story brick chalet-style structure (ca. 1876). Main entrance porch includes swept pediment and slender half-fluted Tuscan columns. 3 doors, one above the other in central bay originally all led Fenestration is varied and includes 3-part round-headed to balconies. window with stained glass in second-story central bay with square-headed 3-part windows placed above and below; second-story openings on west bay include molded brick keystones. Interior features elaborate woodwork, stained glass and brass hardware all with oak leaf motifs. 1888-1890 major expansion of original ca. 1840s house to present design by Major Jedediah Hotchkiss (owner) and architects Winslow and Wetherell of Boston. Hotchkiss was the topographical engineer during the Civil War to generals Robert E. Lee and "Stonewall" Jackson. He was also an educator, writer, and publisher. His extensive collection of Civil War maps is now housed in the Library of Congress. It is believed that Hotchkiss deserves much of the credit for the design and detailing of The Oaks. Listed in the National Register of Historic Places (6/19/79). (Property also includes lots D/2-5, map 343, listed on Vine Street.)

brick; 2 stories; complex gable roof with projecting facing front; 501: 4 bays; single-story front porch on west half of structure with secondstory porch above entrance. Characteristics of Italianate with Eastlake Ca. 1875. Elaborate cornice with decorative brackets. detailing. Barge-Molded labels around second-story openings. boards in gable end. Decorative spindle work in secont-story porch. Entrance in central bay. 1/1 lights. Corbelled endwall chimney.

brick; 2 stories; hip roof with pediment over east projecting bay; 509: 3 bays; single-story front porch on west half of structure. Italianate Double brackets and alternating decorative characteristics. Ca. 1875. panels in cornice. Brick string course forms segmental arches over openings Entrance with transom and sidelights in center with decorative lintels. bay. 2/2 lights. 2 corbelled interior chimneys.

132-35-26

132-35-27

## National Register of Historic Places Inventory-Nomination Form

3 use anly

Exp. 10-31-84

OMB No. 1024-0018

For NPS use only reserved date entered

Page 8

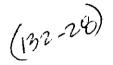
GOSPEL HILL HISTORIC DISTRICT, STAUNTON, VA Continuation sheet #38 Item n

Item number 7

7. DESCRIPTION -- Inventory (continued)

EAST BEVERLEY STREET (continued)

North Side (continued)



521 (J.C.M. Merrillat House): board and batten; 2 stories; complex gable roof with projecting central gable and 4 gabled dormers; 4 bays; 1-story entrance porch below central gable. Gothic Revival. 1851. Elaborate finials and bargeboard in gable ends and dormers. Entrance in center bay. Fenestration is varied. Detached garage has much of same detailing. This house was built for (and by) Dr. J.C.M. Merrillat who was superintendent at Virginia School for Deaf and Blind for many years. Listed in the National Register of Historic Places (9/16/82).

605 (Oakdene): brick, stone, stucco and shingles; 2½ stories; complex hip and gable roof; 4 bays; single-story porch (roof is missing) on west bay with gabled entrance portico. Queen Anne. 1893. Eclectic mixture of materials, form, styles, and fenestration including round arches, tudor arches, half-timber framing and turret with chimney. Entrance to left of central turret. 1/1 lights. Numerous elaborately corbelled chimneys. Few significant alterations have been made. Oakdene was built in 1893 by the Honorable Edward Echols, Lieutenant Governor of Virginia (1898-1902). The house has remained in the family since that time and is presently owned by Echols' daughter, Harriet Echols Hanger. Listed in the National Register of Historic Places (11/24/82).

605<sup>1</sup>/<sub>2</sub> (Oakdene Guest Cottage): frame (clapboard); 2 stories; complex gable roof with two projecting gable ends facing front; 7 bays. Vernacular cottage with Colonial Revival influences. Ca. 1930 (?). Entrance in central bay. 6/6 lights.

611 (Sherwood): frame (clapboard); 2½ stories; hip roof with pediment; 3 bays; 1-story entrance portico with pediment, modillion blocks and Tuscan columns. Italianate dwelling with later classical elements. Ca. 1855. Heavily bracketed cornice with 2-part openings. Wooden string course between first and second stories. Transom and sidelights surround entrance in central bay. Paired, second-story openings. 2/2 lights.

615: brick and shingles; 1½ stories; complex gable roof with projecting gable end and shed dormer; 3 bays; 1-story full front porch. Bungalow. Ca. 1920. 5-part bay window in gable end. Exposed rafters. Entrance in central bay. Fenestration is varied.

Lot F/10 (map 343): Part of property of #615.

(132-27)

132-35-28

132-35-829

132-35-30

#### United States Department of the Interior National Park Service

### **National Register of Historic Places Inventory—Nomination Form**

For NPS use only received date entered

Page 9

GOSPEL HILL HÍSTORIC DISTRICT, STAUNTON, VA Continuation sheet #39

Item number 7

7. DESCRIPTION -- Inventory (continued)

EAST BEVERLEY STREET (continued)

North Side (continued)

132-35-31

32

,33

621: stucco; 2 stories; gable roof; 3 bays with 1-story side wing; bracketed hood over entrance. Colonial Revival characteristics. Ca. 1915. Transom and sidelights surround entrance in central bay. Fenestration is varied.

649 (Capote): stucco; 2<sup>1</sup>/<sub>2</sub> stories; complex gable roof with projecting gable end facing front and two multipaned gable roof dormers; 6 bays with 1-story side wing; 1-story entrance porch with coupled columns and modillion English Tudor Revival. Ca. 1905. Extensive Tudor framing with blocks. stucco. Wooden cornice with modillion blocks separates first and second stories. Side wing is topped by a turned balustrade. Entrance in central Fenestration is varied and includes grouped openings, leaded-glass bay. openings and 6/1 lights. Stone foundation and chimneys.

145 Lots G/3 and G/4 (map 343): Part of property of #649.

675: frame (clapboards); 2 stories; complex hip roof with hipped central pavilion and dormer; 3 bays plus side wing on left; 1-story front porch with Tuscan columns and pillars. 1920s alterations include porch, side wing, and central bay of second story. Original house ca. 1905. Colonial Revival.

683: stucco;  $1\frac{1}{2}$  stories; L-gable roof with projecting gable facing front; Vernacular with English cottage influences. 1924. 3 bays. 6/6 lights. Central interior chimney. Designed by T.J. Collins and Son.

frame (clapboards); 2 stories; gable roof with large 3-part shed 687: dormer; 3 bays with 2-story side wing on right; 1-story full front, screened in porch under flared roof supported by Tuscan columns. Bungalow and Colonial Revival influences. Ca. 1920. 6/1 lights. 1 endwall chimney.

South Side




204 (Woodward Apartments): brick; 4 stories; flat roof; 7 bays. Italian Renaissance Revival influences. 1929. Round arch openings with keystones on first story have tracery in arches. Entrance in central bay features Classical details.

208: brick; 2 stories; hip roof with 1 central 2-part, hipped dormer; 2 bays; 1-story porch entrance within west corner of structure with 37 elaborately decorated pediment supported by scroll brackets. Colonial Revival. Ca. 1900. Palladian-type window on first story. Small central oculus on second story flanked by 1/1 sash windows with tracery in upper sash. Wide, decorated cornice with dentils and elaborate corner brackets. Unusual endwall chimneys.

(See Continuation Sheet #40)

#### United States Department of the Interior National Park Service

## National Register of Historic Places Inventory—Nomination Form



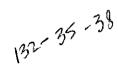
GOSPEL HILL HISTORIC DISTRICT, STAUNTON, VA Continuation sheet #40

Item number 7

7. DESCRIPTION -- Inventory (continued)

EAST BEVERLEY STREET (continued)

South Side (continued)



214: brick; 2 stories; hip roof with central 2-part dormer; 3 bays; 1-story full front porch supported by fluted Ionic columns, and central secondstory porch also with fluted columns. Colonial Revival. Ca. 1900. Heavy entablature with dentils and underdecorated frieze. Entrance with transom and sidelights in central bay. Interior endwall corbelled chimneys.

220: brick and frame; 1 story; gable roof; 9 bays; 1-story porch across center front with entrance portico. Vernacular dwelling. Ca. 1875. Main entrance in third bay. Moved from behind 19 South Market Street (Kalorama) in late 1960s. Original use was tenements, now 1-family dwelling.

222: brick; 2 stories; hip roof; 3 bays; 1-story full front porch with circular motif balustrade, heavy bracketing and scrollwork. High Victorian cornice. Double segmental brick arches over openings. Stained glass in second story Palladian window and over main entrance which is in the central bay. 2/2 lights. 2 interior elaborate corbelled chimneys.

230: brick; 2 stories; hip roof with central pediment decorated with floral and rope-like motif; 3 bays; full front porch removed. Italianate dwelling. Ca. 1875. Elaborate brickwork in roof cornice between and below unusual brackets. Brickwork also separates first and second stories. Heavy cornice-like trim over first-story openings. Entrance with transom and sidelights in central bay. 2/2 lights. Interior chimneys.

232: brick; 2½ stories; hip roof with 3 pedimented dormers; 3 bays; small center portico altered ca. 1905 to include full 1-story front porch with heavy Classical cornice, multiple groupings of composite columns, and turned balusters. Originally Italianate, heavily remodeled to Colonial Revival. Ca. 1870 -- major remodeling ca. 1905. Heavy Classical cornice with modillion blocks. Federal entrance in central bay. Other openings (including 3-part windows) probably remodeled. Corbelled interior chimneys. Stone foundation.

238: brick; 2 stories; hip roof with central pediment; 3 bays; 1-story entrance portico in central pavilion with fluted Ionic columns. Italianate structure with later Colonial Revival detailing. Ca. 1850, remodeled ca. 1915. Leaded glass in sidelights and transom of entrance. Federal swags on door. Heavy roof entablature with dentils. 1/1 lights in casement-like sash windows. Brackets have been replaced by dentils in cornice. Plaque in nearby stone wall states, "On this corner stood Sampson Eagon's Blacksmith Shop in which Central Methodist Church was organized in 1791 and from which the area derived its name of Gospel Hill."

United States Department of the Interior National Park Service

### **National Register of Historic Places Inventory**—Nomination Form

GOSPEL HILL HISTORIC DISTRICT, STAUNTON, VA Continuation sheet #41 Item number 7

DESCRIPTION -- Inventory (continued) 7.

EAST BEVERLEY STREET (continued)

South Side (continued)

302-304: brick and shingles;  $2\frac{1}{2}$  stories; hip roof with point hip twin towers and 1 central 2-part hipped dormer; 4 bays (duplex of 2 bays each unit); 1-story porch across center front with decorative balustrade, posts and cornice. Queen Anne influences. Ca. 1890. Two 3-sided towers topped by flared shingle 1 story. Stringcourses define stories. Segmental-arched openings with decorative lintels. Two separate entrances are in central bays. 1/1 lights. 2 interior chimneys.

brick (Flemish bond); 2 stories; hip roof; 5 bays; 1-story entrance 310: 45 portico with Tuscan columns (probably altered). Greek Revival. 1845. Architrave trim around openings. Entrance in central bay with sidelights and elliptical fanlight. 6/6 lights. 4 simple interior endwall chimneys.

316: brick; 2 stories; hip roof; 3 bays; original porch replaced by small entrance portico with Doric columns. Italianate dwelling. Ca. 1875. 40 Ornate paired scroll brackets and dentils below eaves. Segmental-arched openings with decorative lintels. Entrance in central bay. 6/6 lights. 2 interior corbelled chimneys. Portico added in 1916, designed by T.J. Collins and Son.

brick; 2 stories; hip roof with belvedere; 3 bays with wings on 324: right side; entrance portico with 4 slender Tuscan columns. Greek Revival. Ca. 1848. Decorative cast-iron fence balustrade tops portico. Heavy undecorated entablature. Entrance with transom and sidelights in central bay flanked by brick pilasters. 3-part opening above central portico. 8/8 openings with simple architrave trim. West wing added ca. 1890 to connect house with service wing and original detached kitchen. Listed in the National Register of Historic Places (Thomas Michie House, 9/9/82).


\*332: brick (Flemish bond); 2 stories; gable roof; 5 bays on first story, 4 bays on second story. Colonial Revival. Ca. 1940. Plain entablature. Flat arches with keystone over first-floor openings. Entrance in central bay. 6/6 lights. 2 endwall chimneys. Structure does not contribute to historic character of district.

frame (German siding); 2 stories; hip roof; 3 bays; 1-story full 340: front porch with Tuscan columns and turned balusters. Italianate influences. Ca. 1860. Bracketed cornice. Entrance with transom and sidelights in central bay. 6/6 lights, 3-part openings on first story. Central corbelled chimney. Front porch altered ca. 1910. This was the residence of Charles Ashburton, first city manager in the country; he moved to Staunton from Richmond when the city manager form of government was adopted in 1908.

(32-33)

132-35-47

132-25-44



OMB No. 1024-0018 Exp. 10-31-84

### National Register of Historic Places **Inventory—Nomination Form**

GOSPEL HILL HISTORIC DISTRICT, STAUNTON, VA Continuation sheet #42

Item number 7

7. DESCRIPTION -- Inventory (continued)

EAST BEVERLEY STREET (continued)

South Side (continued)

132.35-48

49

402: brick and shingles; 2 stories; complex hip roof with 2 central, 2-part hipped dormers; 3 bays; 1-story entrance portico with projecting Characteristics of Shingle style with Prairie School pavilion above. influences. Ca. 1900. Large roof overhang with exposed rafters. Entrance with sidelights in center bay. Fenestration is varied. Endwall chimney.

brick and shingles; 21 stories; complex gable roof with projecting 414: gable facing front; 3 bays. 1-story front and side porch with gable end over entrance and decorative spindlework. Queen Anne. Ca. 1880. Unusual and varied decoration in gable ends; dentils in cornice. Simple cornicelike trim above openings. Entrance in west bay. 1/1 lights. 2 interior endwall corbelled chimneys.

brick; 2 stories; hip roof with central pediment; 3 bays; 422 (Lytasse): 50 1-story full front porch with fluted Ionic columns and bracketed cornice. Italianate dwelling. Ca. 1860. Decorative brackets under roof eaves. Entrance in central bay with elliptical fanlight. Fenestration is varied and includes: lunettes in central pediment; 3-part window on second-story central bay flanked by paired windows with 4/4 lights. 2 interior endwall chimneys.

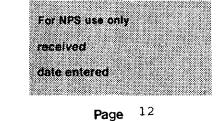
Lots F/5A, F/6, and F/8 (map 376): Part of property of #422 East Beverley 197 Street.

stucco; 2 stories; L-gable roof with gable facing front; 3 bays; 434: 1-story porch across west half of structure. Vernacular with Bungalow -51 influence in porch. Ca. 1880. Entrance in center bay. 2/2 lights. 2 interior corbelled chimneys. Stucco and porch not original.

frame (asbestos and shingles added); 2 stories; hip roof; 3 bays; 440: pedimented entrance portico with Tuscan columns. Italianate characteristics. 52 Decorative brackets below wide overhanging eaves. Ca. 1860. Entrance with transom and sidelights in central bay. 6/6 lights. 1 central chimney. Shingles and portico not original.

brick; 2 stories; hip roof; 2 bays with 1-story garage on left; 506: 53 1-story entrance portico with dentils, supported by Tuscan columns. Italianate characteristics. Ca. 1874. Bracketed cornice. Entrance in east bay with transom and sidelights. 1/1 lights with leaded glass in the upper sash. Large interior chimney.

OMB No. 1024-0018 Exp. 10-31-84



13

#### **United States Department of the Interior** National Park Service

## National Register of Historic Places Inventory—Nomination Form

Far NPS use only received date entered

GOSPEL HILL HISTORIC DISTRICT, STAUNTON, VA Continuation sheet #43 Item number 7

Page

7. DESCRIPTION -- Inventory (continued)

EAST BEVERLEY STREET (continued)

South Side (continued)

132-35-54

512: frame (clapboard); 2 stories; L-gable roof with projecting gable facing front and gabled dormer; 3 bays; central gabled entrance porch with vertical stick detailing. Stick style influences. Ca. 1852. Shingled gable dormer with turned balusters in balcony. 3-part openings. 2 central round chimneys. Full front porch altered to present proportions after 1929. Probable alterations in detailing over the years.

654: log with cinderblock foundation; 1½ stories; gable roof; 4 bays. Vernacular log cabin. Ca. 1869. 2 entrances in end bays. 6/6 lights. Central chimney.

660: frame (clapboard); 2 stories; gable roof; 3 bays; 1-story pedimented entrance portico with Tuscan columns. Vernacular. Ca. 1860. Entrance in central bay. 6/6 lights. Interior chimney.

Lot J/6 (map 343): Vacant. Appears to be used as part of property of #660.

- .57 674: frame (clapboard); 2 stories; hip roof; 2 bays; 1-story porch across front with sawn millwork brackets and balusters. Vernacular. Ca. 1870. Entrance in west bay. 2/2 lights. Interior corbelled chimney.
- NOTE: Virginia School for Deaf and Blind owns several parcels of land along the south side of East Beverley Street, located between #512 and #674. These lots are considered part of the VSDB property and are NOT included in the Gospel Hill Historic District. VSDB owns the following lots: F/12A (map 376); J/10, J/9, J/5, J/4, J/2 and J/1 on map 343.

#### COALTER STREET (South to North)

Named for Judge John Coalter who served as Commonwealth Attorney until he was appointed in 1809 as a judge to the general court in Staunton. Two years later, he was appointed to the Court of Appeals and he moved to Richmond in 1821. Coalter Street was also known as the Old Winchester Road. The corner of Coalter and Beverley streets is known as Gospel Hill. Blacksmith Samson Eagon lived on the southwest corner where he held religious meetings for the fledgling Methodist community at the end of the 18th century.

East Side

132-35-510

31 South: frame (clapboard); 2 stories; hip roof with central gable; 3 bays; single-story full front porch with decorative sawn millwork. Italianate influences. Ca. 1890. Bracketed cornice and decorative lintels. Central entrance with sidelights and transom. 2/2 lights. 2 central interior chimneys with corbelled caps. (See Continuation Sheet #44)

**United States Department of the Interior** National Park Service

## **National Register of Historic Places Inventory**—Nomination Form

GOSPEL HILL HISTORIC DISTRICT, STAUNTON, VA Continuation sheet #44

Item number 7

DESCRIPTION -- Inventory (continued) 7.

COALTER STREET (South to North) (continued)

East Side (continued)

132-35-59 29 South: frame (shingles); 2 stories; L-gable roof with projecting gable facing front; 2 bays; single-story ½ front porch with balustrade above. Vernacular. Ca. 1875. Entrance in north bay. Fenestration is varied; some windows have leaded glass.

> frame (clapboard); 2 stories; gable roof; 4 bays; hood over 23 South: entrance supported by decorative millwork. Vernacular. Ca. 1850. Cornice decorated with bargeboard-like trim. Entrance in central bay. Openings topped by architrave trim, first-story openings with paneled aprons. 2/2 lights. Central chimney. (May be much older than 1850 and log underneath clapboards.)

shingles and stucco (over original frame); 2 stories; complex 19 South: hip roof; 3 bays; single-story ½ front porch with Tuscan columns. 101 Vernacular dwelling with Shingle style influences (original style hard to determine due to extensive alterations). Ca. 1875. Central entrance with transom and sidelights. 2/2 lights.

shingles and stucco; 2 stories; hip roof with central hipped 15 South: 3-part dormer; 3 bays; hood over entrance supported by brackets. Prairie -62 Large roof overhang, School and Shingle style influences. Ca. 1920. protruding central bay. Entrance in central bay with sidelights, 3-part openings. Endwall chimney.

107 North: brick and stucco; 2 stories; hip roof with second-story central projecting gable; 3 bays; single-story front and side porch supported -63 by Tuscan columns with porch entrance at corner. Greek Revival and Colonial Revival influences. Ca. 1865. Entrance in central bay with transom and sidelights. 6/1 lights. Central chimney. Heavily remodeled in 20th century.

129-133 North: brick; 2 stories; hip roof with central gabled roof dormer; duplex with 2 bays each unit; 2 separate single-story entrance porches topped by pediments, supported by Tuscan columns. Colonial Revival influenced. Ca. 1915. Palladian window motif in roof dormer. Entrances First-story openings topped by segmental in far north and south bays. arches with decorative lintels.

135 North: stucco (over original frame); 2 stories; hip roof; 3 bays; .65 single-story full front porch with decorative balustrade and bracketed cornice. Italianate influences. Ca. 1900. Bracketed cornice. Entrance in central bay with transom and sidelights. 6/6 lights. 2 central chimneys.

For NPS use only received date entered 

Page 14

OMB No. 1024-0018

Exp. 10-31-84





-60

United States Department of the Interior National Park Service

### **National Register of Historic Places** Inventory---Nomination Form

OMB No. 1024-0018 Exp. 10-31-84

For NPS use only received dale entered 

Page 15

GOSPEL HILL HISTORIC DISTRICT, STAUNTON, VA Continuation sheet #45

Item number 7

DESCRIPTION -- Inventory (continued) 7.

COALTER STREET (South to North) (continued)

East Side (continued)

132-35-66

141 North: frame (German siding); 2 stories; complex gable roof with gable facing front; 2 bays; single-story full front porch. Vernacular. Ca. 1905. Entrance in north bay with transom. 1/1 lights.

frame (German siding); 21 stories; hip roof with belvedere 145 North: and central Classically decorated, 2-part dormer; 3 bays; single-story 101 full front porch supported by Tuscan columns and topped by balustrade that has projecting central bay. Colonial Revival influences. Ca. 1915. Roof dormer features decorated tympanum and dentils. Roof and porch cornices also have dentils. Entrance in central bay with transom and sidelights. Paired openings. 1/1 lights. Interior chimney.

147 North: frame (asbestos shingles added); 2 stories; hip roof; 3 bays; -68 single-story entrance porch with plain square columns. Italianate influences. Ca. 1875. Bracketed cornice. Entrance in central bay with transom and sidelights. 6/6 lights. 2 interior chimneys.

frame (clapboard); 2 stories; hip roof; 3 bays; single-story 151 North: full front porch with plain square columns. Italianate influences. Ca. -69 1875. Bracketed cornice. Entrance in central bay with transom and side-4/4 lights in second-story openings; paired openings with 4/4 lights. lights on first story. 2 interior chimneys.

frame (aluminum siding added); 2 stories; complex hip roof; 155 North: \_670 Entrance in central bay with transom 3 bays. Vernacular. Ca. 1860. Porch removed mid-20th and sidelights. 6/6 openings. Central chimney. century, and right bay added to original 2-bay house ca. 1905.

frame (German siding); 2 stories; complex hip roof; 3 bays; 161 North: single-story 1 front porch extended at corner, highly decorated with sawn .11 millwork. Italianate influences. Ca. 1880. Bracketed cornice. Entrance in central bay with transom and sidelights. 2/2 lights. 2 interior corbelled chimneys.

brick; 2 stories; complex hip roof; 3 bays; single-story 165 North: entrance porch (altered). Italianate influences. Ca. 1880. Entrance ,12 in central bay with transom and sidelights. Segmental-arched openings 2 interior corbelled chimneys. with brick hood molds. 1/1 lights. Original front porch was across right half of house.

\_198 Lots D/15 and D/144A (map 343): Part of property of #203 North.

**United States Department of the Interior** National Park Service

### **National Register of Historic Places Inventory**—Nomination Form

GOSPEL HILL HISTORIC DISTRICT. STAUNTON, VA Continuation sheet #46

Item number 7

OMB No. 1024-0018 Exp. 10-31-84

For NPS use only received date entered

Page 16

DESCRIPTION -- Inventory (continued) 7.

COALTER STREET (South to North) (continued)

East Side (continued)

132-35-73

.74

\_18

.200 Mar

203 North: stucco and stone; 2 stories; tiled hip roof; 2 bays. Spanish Colonial Revival influences. 1926. Stone quoins. 3 small vertical openings in second-story of north bay. Recessed, arched entry with stone surround, voussoirs, and iron grille within arch. Designed by local architect Sam Collins.

215 North (Grubert Residence): brick; 2 stories; hip roof; 3 bays; singlestory full front porch with decorative balustrade and millwork topped by second-story balustrade. Italianate influences. Ca. 1877. Bracketed lintels. Entrance in central bay with segmental-arched transom and side-2/2 lights. 2 central corbelled chimneys. Built by Augustus A. lights. Grubert,

301 North: stucco (over original frame);  $2\frac{1}{2}$  stories; complex gable roof -15 with projecting gable facing front and intersecting wall gable in south bay; 3 bays; single-story ½ front porch topped by gable over entry. Stick Ca. 1895. Shingles and millwork in all gable ends. style influences. Entrance in central bay. 1/1 lights. Interior chimney.

frame (clapboard); 2 stories; hip roof; 2 bays; single-story 311 North: 16 full front porch with decorative balustrade and millwork. Italianate influences. Ca. 1890. Bracketed cornice. Entrance in south bay with transom and sidelights. 2/2 lights. Central corbelled chimney.

315 North: stucco (over frame); 2 stories; hip roof; 2 bays; single-story full front porch. Vernacular. Ca. 1905. Porch composed of a set of ,11 Central corbelled triple arches. Entrance in north bay. 2/2 lights. chimney.

317 North: frame (clapboard and shingle); 2 stories; hip roof; 2 bays; single-story full front porch. Vernacular. Ca. 1905. Entrance in north bay. 1/1 lights.

327 North: frame (clapboard); 2 stories; gable roof; 3 bays; single-story ,19 full front porch with turned posts and balustrade. Vernacular. Ca. 1925. Entrance in central bay with transom. 2/2 lights. 2 central chimneys.

\*331 North: brick: 1 story; gable roof; 3 bays; single-story ½ front porch. Mid-20th-century Ranch style. Structure does not contribute to historic character of district.

\*333 North: brick; 1 story; gable roof; 3 bays. Mid-20th-century Ranch style. Structure does not contribute to historic character of district.

### **National Register of Historic Places** Inventory—Nomination Form

GOSPEL HILL HISTORIC DISTRICT, STAUNTON, VA Continuation sheet #47 Item number

DESCRIPTION -- Inventory (continued) 7.

COALTER STREET (South to North) (continued)

East Side (continued)

132-35-80 349 North: frame (aluminum siding added); 2 stories; hip roof; 2 bays; single-story porch across front and around side with millwork balustrade. Vernacular. Ca. 1890. Entrance in north bay. 2/2 lights. Central chimney.

7

101 Lot VA Land Co./19 (map 343): 1 portion each to #349 and #351.

\*351 North: brick; 1 story; gable roof; 4 bays; awning over entrance. Nill Mid-20th-century Ranch style. Structure does not contribute to historic  $, \mathcal{WV}$  character of district.

\*353 North: brick; 1 story; gable roof with central intersecting gable end over entry; 3 bays. Mid-20th-century Ranch style. Structure does  $\mathcal{M}^{\dot{\eta}}$  not contribute to historic character of district.

stucco (over original frame); 2 stories; gable roof with gable 365 North: facing front; 2 bays; single-story full front porch with set of triple -81 arches. Vernacular. Ca. 1870. Simple bargeboard in gable end. Entrance in north bay. 2/2 lights.

brick; 2 stories; hip roof; 2 bays; single-story full front 369 North: -82 porch with decorative balustrade and millwork. Italianate influences. Ca. 1870. Entrance in south bay. 4/4 lights. Central chimney.

379 North: frame (clapboard); 2 stories; hip roof; 2 bays; single-story -83 full front porch with decorative balustrade and sawn millwork. Italianate influences. Ca. 1890. Entrance in north bay. 2/2 lights.

West Side

28 South: brick; 2 stories; gable roof with two intersecting wall gables; -84 2 bays; hood over entrance supported by brackets. Mid-20th-century vernacular.

22 South: brick; 2 stories; hip roof with central pediment; 2 bays; singlestory full front porch (altered). Colonial Revival remodeling of Italianate dwelling. Ca. 1865. Strong Classical cornice with modillion blocks tops an undecorated frieze and architrave. Tympanum of central pediment features lunette. Oval leaded-glass window between second-story openings. Entrance in south bay with transom and sidelights. 1/1 lights. Interior chimneys. Original porch was full front and around side.

(See Continuation Sheet #48)

date entered 

For NPS use only

Page 17

received

OMB No. 1024-0018 Exp. 10-31-84



-85



United States Department of the Interior National Park Service

#### National Register of Historic Places Inventory—Nomination Form

GOSPEL HILL HISTORIC DISTRICT, STAUNTON, VA
Continuation sheet #48
Item number 7

Exp. 10-31-84

Far NPS use anly

received

date entered

OMB No. 1024-0018

Page 18

7. <u>DESCRIPTION</u> -- Inventory (continued)

COALTER STREET (South to North) (continued)

West Side (continued)

132-35-86

18 South: brick and shingles; 2 stories; hip roof with central hipped dormer; 2 bays; single-story full front porch supported by Tuscan columns and topped by gable end over entrance. Shingle style influences. Ca. 1905. Unusual shingled supports on roof dormer. Wide cornice with dentils. Small arched opening between second-story openings. Wide roof overhang. Entrance in north bay. 15/1 lights. Corbelled endwall chimney.

-87

- 89

(B2-4)

14 South: brick; 2½ stories; complex hip roof with projecting gable facing front and gabled roof dormer; 2 bays; single-story full front porch with Tuscan columns. Colonial Revival. Ca. 1900. Gable ends decorated with patterned shingles. Dentils decorate roof and porch cornice. Entrance in north bay. Openings with tracery topped by lintels with corner blocks.

10 South: frame (clapboard); 2½ stories; complex gable roof with gable facing front; 2 bays; single-story full front and side screened porch supported by coupled Tuscan columns topped by gable end over entry. Queen Anne and Shingle style influences. Ca. 1900. Patterned shingles decorate gable ends; 2-part opening topped by bracketed cornice in front gable. Entrance in north bay. 1/1 lights. Interior chimney.

18 North (Effinger House): brick; 21 stories; complex hip roof with intersecting wall and roof dormers; 3 bays. Chateauesque. Ca. 1896 remodeling of pre-1870 structure. Large central wall dormer features Palladian window flanked by brick pilasters. Smaller classically decorated wall dormer Cornice is decorated with modillion blocks, garlands and in south bay. 5-sided bay conservatory topped by wrought-iron scroll balustrade swaqs. and set of triple-arched openings. Central bay is defined by brick Entrance in central bay with pilasters topped by Corinthian capitals. Federal frontispiece. 1/1 lights. Remodeling designed by local architect T.J. Collins for the J. Fred Effinger family. Property also includes large gable-roofed carriage house and stone walls. 1896 porch around two sides of house removed mid-20th century.

20 North: brick; 2 stories; hip roof; 3 bays; single-story entry porch supported by Tuscan columns. Ca. 1880. Italianate, heavily remodeled ca. 1910 to Colonial Revival. Entrance in central bay with elliptical fanlights and sidelights. 8/1 lights. 2 interior endwall chimneys.

24 North (Woodrow Wilson Birthplace): brick (Flemish bond); 2 stories; hip roof; 3 bays; single-story entrance porch supported by Tuscan columns and topped by pediment. Greek Revival. 1846. Rear of house features a 3-story portico with massive Tuscan columns and Chippendale inspired balustrade. Entrance in central bay with transom and sidelights. 6/6

**United States Department of the Interior** National Park Service

### **National Register of Historic Places Inventory**—Nomination Form

GOSPEL HILL HISTORIC DISTRICT, STAUNTON, VA Continuation sheet #49

Item number 7

7. DESCRIPTION -- Inventory (continued)

COALTER STREET (South to North) (continued)

West Side (continued)

[24 North (Woodrow Wilson Birthplace) - continued]

.) lights. 2 interior endwall chimneys. This structure was built as the manse for the First Presbyterian Church of Staunton. Thomas Woodroow Wilson was born in this house in 1856, while his father was the minister of the church. A National Historic Landmark (7/19/64).

138-140 North: brick; 2 stories; hip roof; 4 bays (duplex of 2 bays each unit); single-story full front porch supported by Tuscan columns. Vernacular. Ca. 1910. Paired entrances in central bay. Segmental-arched openings throughout. Large 3-part openings with sidelights on first story; 2/2 lights on second story.

146 North: brick; 2 stories; hip roof with central pediment; 4 bays; single-story full front porch supported by Tuscan columns. Colonial Revival \_92 influences. Ca. 1905. Lunette in central pediment. Entrance in south center bay with transom and sidelights. Interior chimneys.

150 North: frame (German siding); 2 stories; complex hip roof with projecting gable facing front; 3 bays; single-story full front porch with turned -73 posts and balustrade. Vernacular. Ca. 1875. Entrance in central bay with transom. 3-sided bay window in north bay. 2/2 lights. 2 interior corbelled chimneys.

shingles and concrete stone; 2 stories; complex gambrel roof; 156 North: 2 bays; single-story full front and side porch supported by Tuscan columns .94 on a concrete stone foundation. Shingle style. Ca. 1910. Heavy cornicelike trim outlinging forms of roof, openings and dormers. Leaded glass in upper sashes. Entrance in north bay. Interior chimney. 2-story, 2-bay carriage house in rear has been converted into residence. Frame. Vernacular. Ca. 1910. (Street  $\#156\frac{1}{2}$ )

 $\mathcal{W}^{4}$  Lot B/7 (map 343): Part of property of #156.

164 North (Fulton House): brick; 2 stories; hip roof; 2 bays with secondstory rear side wing; single-story full front and side porch with decorative millwork and balustrade. Italianate. Ca. 1870. Double brackets in cornice. Entrance in north bay. 2/2 lights. Interior chimneys.

172 North (Shannon Hill): stucco; 2½ stories; gable roof with central projecting pediment flanked by 2 pedimented roof dormers; 3 bays; 2-story central portico topped by pediment with lunette and single-story full front porch extending around both sides and supported by Tuscan columns. Arched openings with tracery in dormers. Colonial Revival. 1913.

OMB No. 1024-0018

Exp. 10-31-84

Page 19

132-35-91

-95

\_94

96

132-35-97

United States Department of the Interior National Park Service

**National Register of Historic Places Inventory**—Nomination Form

GOSPEL HILL HISTORIC DISTRICT, STAUNTON, VA Continuation sheet #50 Item number 7

7. DESCRIPTION -- Inventory (continued)

COALTER STREET (South to North) (continued)

West Side (continued)

[172 North (Shannon Hill) - continued]

Bracketed cornice. Entrance in central bay with elliptical fanlight and Second-story entrance to upper porch has sidelights. sidelights. 6/6 Designed by local architect T.J. Collins and Son for S.D. lights. Timberlake, Jr.

204 North (Loeb Brothers House): brick; 21 stories; complex hip and gable roof with  $2\frac{1}{2}$ -story side turret; 4 bays; single-story entrance porch. Ca. 1896. Patterned slate roof interrupted by Chateauesque residence. Classical cornice with gable wall dormer with triple arch openings. Round turret decorated with finial and modillion blocks and dentils. series of arched openings on upper ½ story. Entrance in central bay with multipaneled door. Segmental-arched openings. 1/1 lights. Designed by local architect T.J. Collins for dry goods merchants, the Loeb Brothers.

Located behind #204 is former garage, now facing south onto Kable Street and bearing the street number of 219 Kable Street, but part of property brick; 2 stories; complex hip roof with 2-part dormers; 4 bays. \_98 of 204: Ca. 1925. Formerly a garage with dwelling above, now Colonial Revival. converted to 2-story residence. Bracketed cornice. Architrave trim around Entrance with transom and sidelights in west bay. 6/6 lights. openings. Endwall chimneys.

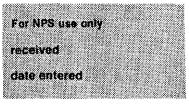
stucco (over frame); 2 stories; gable roof with gable facing 212 North: 99 front; 2 bays; single-story full front and side porches. Vernacular. Ca. 1900. Entrance in north bay with transom. 2/2 lights.

216 North: concrete block stone; 2 stories; hip roof with projecting gable facing front; 2 bays; single-story porch across front and around Queen Anne influences. Ca. 1895. Patterned shingles in -10D both sides. gable end. Rinceau decoration in cornice; 3-sided projecting bay on south. Entrance in north bay with transom and sidelights. 1/1 lights. Interior chimney.

#### EAST FREDERICK STREET

Named for Frederick, Prince of Wales, father of King George III. Frederick was one of the original streets of Staunton laid out by surveyor Thomas Lewis in 1747 on the town plat of that year.

All of the north side of East Frederick Street is part of the \*North Side: Mary Baldwin College and is NOT included in the Gospel Hill Historic District.



OMB No. 1024-0018

Exp. 10-31-84

Page 20

### National Register of Historic Places Inventory—Nomination Form

GOSPEL HILL HISTORIC DISTRICT, STAUNTON, VA Continuation sheet #51 OMB No. 1024-0018 Exp. 10-31-84

For NPS use only received date entered

Page 21

7. DESCRIPTION -- Inventory (continued)

EAST FREDERICK STREET (continued)

#### South Side

132-35-101

204: brick; 2 stories; hip roof; 3 bays; single-story brick entrance porch forms balcony for second story. Italianate. Ca. 1865. Heavily bracketed cornice. Segmental-arched dripstones around openings. Firstand second-story entrance with transom and sidelights in central bay. 4/4 lights. Full front porch removed after 1929.

7

212: frame (German siding); 2 stories; L-gable roof with projecting gable facing front; 3 bays; single-story full front porch with slender chamfered columns. Vernacular dwelling with Stick style and Queen Anne detailing. Ca. 1890. Decorative bargeboard and Palladian window in both gable walls. Entrance in central bay. 1/1 and 2/2 lights. 2 interior chimneys.

10<sup>3</sup> 214-216: Very similar to 212 East Frederick Street except Tuscan columns on porch and porch cornice decorated with dentils.

218: frame (German sidin); 2 stories; hip roof; 3 bays; single-story full front porch with decorative brackets and balusters. Vernacular. Ca. 1900. Central entrance with transom and 1 sidelight. 2/2 lights. 2 interior chimneys.

105 Block C/3 (map 376): Entrance to Woodrow Wilson Birthplace parking lot.

226 (William Wholey Tenements): frame (clapboard); 2 stories; complex hip roof with 3-part gable dormer in west bay; 2 bays; single-story pedimented entrance porch with Tuscan columns. Colonial Revival influences. Ca. 1905. Fishscale shingles set in inbricated pattern in gable dormer and porch gable. East entrance with transom. Fenestration is varied. 2 interior endwall chimneys with corbelled caps. Designed by T.J. Collins.

-106 228: Identical to 226 East Frederick Street.

230-232: frame (clapboard); 2 stories; complex hip roof; 2 bays with 3-sided tower; ½ entrance porch with Tuscan columns supporting a wide entablature. Italianate and Colonial Revival influences. Ca. 1895. Architrave trim on openings. Central bay entrance with sidelights and transom. 2/2 lights. Interior chimney.

#### KALORAMA STREET

The name Kalorama means "beautiful view" in Greek. The street is named for the adjacent property that now houses the public library (see entry for #19 South Market Street for further information).

#### United States Department of the Interior National Park Service

## National Register of Historic Places Inventory—Nomination Form

GOSPEL HILL HISTORIC DISTRICT, STAUNTON, VA Continuation sheet #52 Iten

Item number 7

Page 22

For NPS use only

received

date entered

7. DESCRIPTION -- Inventory (continued)

KALORAMA STREET (continued)

North Side

(132-15)

132-35-108

215 (Arista Hoge House): brick and stone; 3 stories; gable roof with turret and decorative gable end; 2 bays; larged arched opening on right enters into recessed porch. Originally brick Italianate dwelling. Romanesque Revival facade added 1891. Rough cut brownstone, Ca. 1882. large round turret with decorative finial, 3 sets of triple square-headed openings, oculus and decorative bargeboard in east gable end; Art Nouveau motif in iron scrollwork on front balcony. Elaborate latticework on east side porch with unique, adjustable fan slats; Neo-Classical porch on west. East bay main entrance in large arch, front basement entrance in west The facade addition, designed by local architect T.J. Collins for bay. city treasurer Arista Hoge, is the only domestic example of Richardsonian Romanesque in Staunton. Italianate house in the rear has bracketed cornice, segmental-arched openings, double brick stringcourses around openings; porches described above are attached to this part of house. Listed in the National Register of Historic Places (7/15/82).

217: frame (clapboard); 2 stories with raised basement; hip roof with central projecting gable end; 3 bays; single-story full front and side porch with second-story central portion featuring Stick style detailing. Italianate with Stick style porch detailing. Ca. 1880. Central gable end decorated with bargeboard and framing. Bracketed cornice. Architrave trim surrounding openings. Central bay entrance with transom and sidelights. 2/2 lights. Central interior chimney. First-story front porch added ca. 1893. Second-story porch added ca. 1900.

221: brick; 2 stories; hip roof; 2 bays; single-story full front porch curving around east side with dentils in cornice and Tuscan columns (altered). Italianate influences. Ca. 1880. Double bracketing under eaves. Openings topped by cornice-like trim. West bay entrance with transom. 1/1 lights. Central interior chimney. Porch remodeled. Ca. 1910.

227 (C.R. Caldwell House): brick; 2½ stories; complex gable and hip roof with central hipped dormer flanked by 2 different roof gables; 3 bays; single-story ½ front porch with dentils and turned balusters topped by a second-story porch over central bay (now enclosed). High Victorian Eclectic and Jacobean influences. 1898. Jacobean influences in roof gables, stone stringcourse that separates stores, wrought-iron railing in east gable. Central bay entrance with elaborate door detailing. Palladian window in west roof gable. Twin 1/1 windows in right gable end. Designed by local architect T.J. Collins.

(See Continuation Sheet #53)

### **National Register of Historic Places Inventory—Nomination Form**

GOSPEL HILL HISTORIC DISTRICT, STAUNTON, VA Continuation sheet #53

Item number 7

For NPS use only received date entered 

Page 23

DESCRIPTION -- Inventory (continued) 7.

KALORAMA STREET (continued)

North Side (continued)

132-35-111

229: brick; 2 stories; hip roof; 3 bays; 1-story full front porch supported by Tuscan columns. Italianate influences. Ca. 1875. Bracketed cornice. Segmental-arched openings with decorative lintels on second story. Central bay entrance with transom and sidelights. 6/6 lights. 2 interior corbelled chimneys.

235: frame (clapboards); 2 stories; complex hip and gable roof with hipped dormers and projecting central gable end; 3 bays; single-story full front -112 porch with Tuscan columns and dentils topped by a second-story central Colonial Revival influences. Ca. 1880. Fishscale shingles and porch. decorative oculus in gable end. Bracketed cornice. Architrave trim around openings. Central bay entrance with transom and sidelights; similar secondstory porch entrance. 1/1 lights. 4 corbelled chimneys. Front porch enlarged and remodeled ca. 1905.

239 (Summerson House): brick; 2 stories; hip roof with 3 intersecting front gables; 3 bays; single-story full front porch with turned balusters -113 and sunburst decoration in the gable end of central bay. Late 19th-century Eclectic and Italianate influences. Ca. 1875. Bracketed cornice. Unusual brick corbelled arches contained in gable ends over openings; motif repeated on first story with emphasis placed on entry with large arch. Central bay entrance with transom and sidelights flanked by 2 small slender openings with arched dripstones. 1/1 lights.

frame (clapboards); 2 stories; hip roof with central gable; 3 bays; 303: 114 single-story full front porch with decorative balustrade and sawn millwork. Italianate influences. Ca. 1870. Twin entrances with transoms in central Second-story central window is flanked by sidelights. 6/6 lights. bay. 2 interior chimneys.

305: frame (clapboard and shingles); 2 stories; gable roof with gable -115 facing front; 2 bays; single-story full front porch with gable roof and turned posts. Vernacular. Ca. 1935. Right bay entrance. 8/1 lights.

frame (clapboards); 2 stories; hip roof; 2 bays; single-story full 309: -116 Central entrance. 6/6 lights. front porch. Vernacular. Ca. 1865. Central chimney. Porch added early 1880s.

brick; 2 stories with raised basement; gable roof; 6 bays; single-313: story ½ front porch with stick-like balustrade. Vernacular duplex dwelling. -117 Ca. 1840. Boxed cornice. Plain window molding. Entrances in second and fourth bays with transoms. 6/6 lights. 3 interior chimneys. 1 front porch added ca. 1895.

#### **United States Department of the Interior** National Park Service

### National Register of Historic Places Inventory—Nomination Form

GOSPEL HILL HISTORIC DISTRICT, STAUNTON, VA Continuation sheet #54 Iten

Item number 7

7

7. <u>DESCRIPTION</u> -- Inventory (continued)

KALORAMA\_STREET (continued)

South Side

119

32-35-118 204: frame (aluminum siding added); 2 stories; hip roof; 2 bays; singlestory full front porch with decorative balustrade and sawn millwork. Vernacular with Italianate influences. Ca. 1870. Bracketed cornice. East bay entrance with transom and sidelights. 2/2 lights. Central interior chimney.

> 208: frame (German siding); 2 stories; hip roof with central projecting gable; 3 bays; single-story full front porch with bracketed cornice topped by a second-story central porch with gable roof. Italianate influences. Ca. 1880. Bracketed cornice. Central projecting entrance with sidelights and transom. 4/4 lights. Corbelled central chimney. First-story porch added ca. 1905; second-story porch added ca. 1920.


212 (John B. Blackley House): brick; 2 stories; L-gable roof with projecting gable facing front and central tower bay; 3 bays; single-story with <sup>1</sup>/<sub>2</sub> front porch with grouped columns and decorated gable end with sawn millwork in central bay. Queen Anne with Eastlake motifs. Ca. 1880. Central bay consists of a 2-story projecting tower with mansard roof and cresting. Corbelled brick cornice. Bargeboard and lunette in west gable end. Twin windows with 9 small lights in small lights in upper story of tower. 2/2 lights.

218: stucco (over frame); 2 stories; hip roof; 2 bays; single-story full front bungalow-type porch with rounded arch in west bay. Italianate influences. Ca. 1875. Heavy architrave trim around openings. Bracketed cornice. West bay entrance with transom. 6/6 lights. Central corbelled chimney. Porch altered.

222: brick; 2 stories; hip roof with central projecting gable; 3 bays; single-story full front porch with decorative sawn millwork and balustrade topped by a central frame addition. Italianate influences. Ca. 1875. Segmental-arched openings with decorative lintels. Double brackets in cornice. Central entrance with sidelights and transom. 2/2 lights. Corbelled chimney. 2-story central frame addition ca. 1920.

226: frame (asbestos shingles added); 2 stories; hip roof; 2 bays; singlestory full front porch with decorative balusters. Vernacular with Italianate influences. Ca. 1870. Bracketed cornice. 6/1 lights.

228: brick; 2 stories; hip roof with central gable; 2 bays; single-story full front porch with Tuscan columns. Vernacular. Ca. 1910. Fishscale shingles in gable end. 1/1 lights. Central entrance with transom. Interior endwall chimneys.



#### United States Department of the Interior National Park Service

### National Register of Historic Places Inventory—Nomination Form

For NPS use only received date entered

Page 25

GOSPEL HILL HISTORIC DISTRICT, STAUNTON, VA Continuation sheet #55 Item

Item number 7

7. <u>DESCRIPTION</u> -- Inventory (continued)

KALORAMA STREET (continued)

South Side (continued)

32-35-125 232: frame (clapboards); 2 stories; hip roof; 3 bays; single-story full front porch with decorative balusters and sawn millwork. Italianate influences. Ca. 1865. Bracketed cornice. Second-story openings topped by cornice-like trim. Central entrance with transom and sidelights. 1/1 lights. 2 interior chimneys.

> 236: frame (clapboards); 2 stories; hip roof with projecting central pediment over porch; 3 bays; single-story full front porch with Tuscan columns topped with a second-story central porch. Italianate with later Colonial Revival influences. Ca. 1875. Bracketed cornice. Architrave trim surrounding openings. Central entrance with transom and sidelights. Double-hung 6/6 lights with paneled aprons on first story. 2 corbelled chimneys. Porch added ca. 1895.

> 240-242: stucco (over frame); 2 stories; hip roof with central hipped dormer; 2 bays; single-story full front porch. Vernacular. Ca. 1925. Three entrances. 2/2 lights. Front altered when made into apartments.

304: frame (clapboards); 2 stories; hip roof; 3 bays; single-story central entrance porch with decorative balustrade. Italianate influences. Ca. 1870. Bracketed cornice. Central bay entrance with transom. 6/6 lights.

Me \*310: brick; 1 story; flat roof; 3 bays; mid-20th-century commercial structure. Structure does not contribute to the historic character of the district.

314: frame (clapboards); 2 stories with raised basement; hip roof; 3 bays; single-story entrance porch with decorative balusters and sawn millwork. Italianate influences. Ca. 1870. Bracketed cornice. Paneled aprons under first-story windows. Entrance in central bay with transom and sidelights. Central chimney.

#### MARKET STREET

Originally part of the twenty-five-acre common ground given to Augusta County by Beverley in 1749, this area was later subdivided into lots and streets and entered officially into plat form in 1786.

East Side

33 South (G.G. Gooch House): brick; 2 stories; hip roof; 3 bays; singlestory full front porch decorated with dentil blocks. Italianate influences. Ca. 1875. Modillion blocks in cornice. Brick stringcourse forms segmental arch over openings. Decorative lintels above openings. Entrance in central bay with transom and sidelights. 2/2 lights. Interior chimney. (See Continuation Sheet #56)



OMB No. 1024-0018 Exp. 10-31-84

## **National Register of Historic Places Inventory—Nomination Form**

GOSPEL HILL HISTORIC DISTRICT, STAUNTON, VA Continuation sheet #56

Item number 7

DESCRIPTION -- Inventory (continued) 7.

MARKET STREET (continued)

East Side (continued)

132-35-131

frame (clapboards); 2 stories; complex hip roof; 3 bays; single-27 South:  $\frac{1}{2}$  front porch with decorative sawn millwork and balustrade. story Italianate. Ca. 1880. Cornice with brackets and panels; similar treatments on porch and bay window. Molded architrave around openings. Entrance in central bay with transom and sidelights. 2/2 lights. 2 interior chimneys.

brick (Flemish bond).; 2 stories; gable roof with 19 South (Kalorama): central projecting pediment; 5 bays with 1-bay addition slightly recessed on right side; porch removed. Vernacular. Early 19th century or earlier, with later remodelings. Plain cornice and trim around window openings. First-story windows nearly twice as tall as second-story openings and have iron railings in front. Central entrance bay has 3-part window above main doorway that has double paneled door flanked by sidelights and topped with an elliptical fanlight. The doorway is framed with a stone arch Kalorama is one of 2/2 lights. 2 endwall chimneys. with keystones. It is the site of Sir William Staunton's most historic properties. Beverley's first structure on his 1736 land grant. Although the date of this particular house is now known, research indicates a substantial house was on the property in the very early 19th century. It has been used over the years as a girls' school, run by the family of the Honorable Daniel Sheffey, who named the house Kalorama ("beautiful view" in Greek), a hotel, and since the 1940s, the public library. Many alterations have been made, especially to the interior where very little original fabric is left. In 1968, a large modern wing was attached to the rear, but the facade, which is probably fairly original in form, and its beautiful site, still allow Kalorama a commanding aspect.


132-35-132 ing gable facing front; 5 bays; single-story ½ front porch with projecting gable ends at entrance and side. Queen Anne influences for 1005 with shingles. Ocular opening in main gable end. Entrance in central bay. 1/1 lights.

15 North (Temple House of Israel): stucco; 1 story; tile gable roof; 133 Early Assyrian motifs. Ca. 1925. Flanking twin towers with 3 bays. suppressed buttresses. Large arched opening in central bay supported by unusual columns, decorated with tiles. Designed by Sam Collins of the local architectural firm T.J. Collins and Son.

(See Continuation Sheet #57)

-----

(132-3)



OMB No. 1024-0018 Exp. 10-31-84

7.

## National Register of Historic Places Inventory-Nomination Form

GOSPEL HILL HISTORIC DISTRICT, STAUNTON, VA Continuation sheet #57 Item number 7

DESCRIPTION -- Inventory (continued)

MARKET STREET (continued)

East Side (continued)

132-35-134 21-23 North: brick; 2 stories; hip roof; 5 bays; single-story brick entrance with second-story balcony above. Italianate controls for Entrance in central bay. Decorative segmental arch trim around double-arched openings. 2/2 lights. Corbelled chimneys. Porches altered for apartments.

#### PLEASANT TERRACE

Until the 1920s, this was the end of Vine Street. Pleasant was extended and renamed at that time.

#### North Side

- -125 307: stucco;  $2\frac{1}{2}$  stories; complex gable roof with gable end facing front; 3 bays; gabled entrance porch in west bay. Tudor Revival influences. Ca. 1925. Half timber framing in gable end. 6/6 lights. Interior chimneys.
  - $\gamma p^{\gamma}$  Lot D/17 (map 343): Part of property of #307.

311: stucco; 2 stories; single gambrel roof with large 3-part shingled 136 dormer; 3 bays; single-story entry porch with slender Tuscan columns. Colonial Revival influences. Ca. 1925. Entrance in east bay. 6/6 lights. Interior chimney.

104 Lot D/19 (map 343): Part of property of #311.

South Side

\*306-308: brick; 1 story; gable roof with large projecting central gable NO end; 3 bays. Vernacular duplex. Mid-20th century. Structure does not 10 contribute to historic character of district.

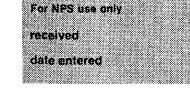
\*310: frame (clapboards); 1 story; gable roof; 3 bays. Cape Code style. Mc Mid-20th century. Recessed central entrance with Colonial Revival frontis-W piece. 8/8 lights. Structure does not contribute to historic character of district.

#### SHERWOOD AVENUE

Originally called Maple Street, and later Grubert (after a mayor of Staunton), it was named Sherwood in the early 20th century, probably after a nearby mansion at 611 East Beverley Street that bears the historical name of Sherwood.

27

OMB No. 1024-0018 Exp. 10-31-84



Page

### **National Register of Historic Places Inventory—Nomination Form**

GOSPEL HILL HISTORIC DISTRICT, STAUNTON, VA Continuation sheet #58

Item number 7

7. DESCRIPTION -- Inventory (continued)

SHERWOOD AVENUE (continued)

East Side

1301: stone, frame and shingle; 1 story; hip roof; 3 bays. Bungalow influences. Ca. 1910. Facade is composed of multipilasters set on a stone foundation. Central entrance.

- 305: stucco; 2 stories; hip roof with central 3-part hipped dormer; 2 138 bays; 1-story entrance portico topped by a pediment. Vernacular. Ca. 1920. Grouped openings. Entrance in north bay. 1/1 lights. Endwall chimney.

309: brick and shingles; 2 stories; hip roof with central 2-part hipped First-story Vernacular. Ca. 1920. Entrance in south bay with transom. opening flanked by sidelights. 6/1 lights. Interior chimney.

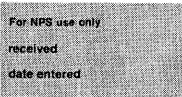
- 311: stucco; 2 stories; hip roof with central 3-part hipped dormer; 2 140 bays; single-story full front porch. Vernacular. Ca. 1920. Large overhanging eaves. Entrance in north bay with oval glass opening. Paried windows on second-story. 1/1 lights.
- frame (aluminum siding added); 2 stories; hip roof; 2 bays; single-315: -|4|story full front porch supported by tripled Tuscan columns. Vernacular. Ca. 1925. Entrance in south bay flanked by two large openings. 8/1 lights.
- frame (German siding); 2 stories; hip roof with central gable; 2 321: bays; single-story full front porch with Tuscan columns. -142 Vernacular. Ca. 1910. Entrance in south bay with transom. 1/1 lights.
- 325: frame (aluminum siding added); 2 stories; hip roof with side gable facing front; 2 bays. Vernacular. Ca. 1890. Shingles in gable end. 143 Entrance in south bay. Porch removed; frontispiece entrance added. 2/2 lights.
  - 211 Lot G/5 (map 343): Part of property of #635.

\*635: frame (clapboards); 2 stories; gable roof; 3 bays; 2-story portico. Ca. 1940. Entrance in central bay. 6/6 lights. Endwall Vernacular. NEY (Although street number is out of sequence, it is correct. chimney.  $\mathcal{N}^{\mathcal{V}}$  Probably was numbered originally from Beverley Street, which the property also front on, of which this is the 600 block.) Structure does not contribute to historic character of district.

 $\mathcal{N}^{\prime}$  Lot G/7 (map 343): Part of property of #635.

1 Lot 7/VA Land Co. (map 343): Part of property of #353.

received date entered



OMB No. 1024-0018

Exp. 10-31-84

28 Page

United States Department of the Interior National Park Service

### National Register of Historic Places **Inventory—Nomination Form**

For NPS use only received date entered 

Page 29

OMB No. 1024-0018

Exp. 10-31-84

GOSPEL HILL HISTORIC DISTRICT, STAUNTON, VA #59

Continuation sheet

Item number 7

DESCRIPTION -- Inventory (continued) 7.

SHERWOOD AVENUE (continued)

East Side (continued)

132-35-144 353: frame (German siding); 2 stories; L-gable roof with projecting gable facing front; 2 bays; single-story porch across 1 5 cular. Ca. 1890. Patterned shingles in gable end. Entrance in south bay with transom. 2/2 lights.

355: frame (German siding); 2 stories; gable roof with gable facing front; 355: frame (German siding); 2 stories; gable roof with gable facing front; 2 bays with 1-bay, 2-story wing on right; single-story porch across front with sawn millwork posts and balusters. Vernacular with Eastlake detailing. Ca. 1890. Patterned shingles and decorative bargeboards in gable ends. Entrance in north bay with transom. 2/2 lights.

359: frame (German siding); 2 stories; L-gable roof with projecting gable facing front; 2 bays. Single-story full front porch supported by Tuscan .146 columns and topped by pediment over entrance. Vernacular with Colonial Revival influences. Ca. 1890, with porch alteration ca. 1920. Fishscale shingles decorate gable ends. Entrance in south bay with transom and sidelights. 2/2 lights.

\_215 Lot 3/VA Land Co. (map 343): #359 and #365 each own one-half portion of this lot.

365: stucco (over original frame); 2 stories; complex gable roof with large projecting gable facing front; 3 bays. Late 19th-century frame dwelling remodeled mid-20th century. 3-part bay window on right. Entrance in central bay with semicircular pediment, flanked by fluted pilasters. Fenestration is varied.

 $\mathcal{U}^{\bigcup}$  Lot 1/VA Land Co. (map 343): Part of property of #365.

West Side

\_148

306: stucco (over frame); 2 stories; L-gable roof with projecting gable facing front; 2 bays; single-story porch across  $\frac{1}{2}$  front and side supported by Tuscan columns. Vernacular. Ca. 1890. Bargeboard in gable end. Dentils on porch cornice. Entrance in north bay. 2/2 lights. Interior chimneys.

 $\mathcal{M}$  Lot E/15 (map 343): Part of property of #314.

314: frame (German siding); 2 stories; hip and gable roof with projecting gable facing front; 2 bays; single-story full front porch with decorative sawn millwork. Vernacular. Ca. 1890. Gable end decorated with fishscale shingles. Diamond-shaped opening on second story over entrance. Entrance in north bay. 2/2 lights. Interior chimney.

(See Continuation Sheet #60)

#### **United States Department of the Interior** National Park Service

## National Register of Historic Places Inventory—Nomination Form

For NPS use only received date entered

GOSPEL HILL HISTORIC DISTRICT, STAUNTON, VA Continuation sheet #60 Item number 7

Page 30

7. DESCRIPTION -- Inventory (continued)

SHERWOOD AVENUE (continued)

West Side (continued)

132-35-150 316: facin

157

316: frame (shingles added); 2 stories; hip and gable roof with gable facing front; 2 bays; single-story full front porch with decorative sawn millwork. Vernacular. Ca. 1890. Entrance in north bay. Interior chimney. Very similar to 314 Sherwood Avenue.

320: frame (German siding); 2 stories; hip roof; 2 bays; single-story full front porch with dentils and supported by Tuscan columns. Italianate characteristics. Ca. 1876. Bracketed cornice. Entrance in north bay with transom and sidelights. 6/6 lights. Interior corbelled chimney.

324: frame (clapboards); 2 stories; hip roof; 3 bays; porch removed mid--152 20th century. Italianate with later Colonial Revival alterations. Ca. 1876. Bracketed cornice. Entrance in central bay with transom and broken pediment. 6/6 lights. Central chimney.

330: brick; 1½ stories; gable roof with central 3-part gabled dormer; 2 bays; single-story full front porch under flare of roof extension. Bungalow influences. Ca. 1925. Large overhanging eaves with exposed rafter ends. Entrance in south bay. Large 3-part window on first story. Fenestration is varied. Interior endwall chimney.

334: frame (German siding); 2½ stories; gable roof with gable facing front; 2 bays; single-story full front porch with turned posts. Vernacular. Ca. 1910. Fishscale shingles decorated gable end. Entrance in north bay with transom. 2/2 lights. Interior chimney.

342: frame (shingles); 1½ stories; complex hip roof with central gabled 3-part dormer; 3 bays; single-story front porch under roof. Bungalow influences. Ca. 1915. Large stick-like brackets under eaves. Entrance in central bay. 3-part openings with 4/1 and 6/1 lights. Endwall chimney.

348: stucco and brick (added over frame); 2 stories; complex gable roof -156 with projecting gable facing front; 3 bays; 2-story porch over entrance. Vernacular with Queen Anne influences. Ca. 1890. Entrance in central bay. 2/2 lights. Interior chimney.

NS Lot 13/VA Land Co. (map 343): #348 and #354 each own one-half of this lot.

354: stucco (over original frame); 2 stories; complex gable roof with projecting gable facing front; 3 bays; single-story corner porch across 1/2 front with decorative sawn millwork. Vernacular with Queen Anne influences. Ca. 1890. Corner entrance in south bay. 1/1 lights. Interior chimneys.

United States Department of the Interior **National Park Service** 

### National Register of Historic Places Inventory—Nomination Form

GOSPEL HILL HISTORIC DISTRICT. STAUNTON, VA Continuation sheet #61

Item number 7

7 DESCRIPTION -- Inventory (continued)

SHERWOOD AVENUE (continued)

West Side (continued)

 $\mathcal{M}^{A}$  Lot 11/VA Land Co. (map 343): Part of property of #354.

 $\mathcal{N}^{\mathcal{V}}$  Lot 10/VA Land Co. (map 343): Part of property of #362.

NUL Lot 8/VA Land Co. (map 343): Part of property of #362.

362: frame (German siding); 2<sup>1</sup>/<sub>2</sub> stories; complex gable roof with projecting gable facing front; 2 bays; single-story porch across front with turned 132-35-158 balusters and decorative sawn millwork and decorated projecting gable end over entry. Vernacular with Stick style influences. Ca. 1890. Gable ends decorated with patterned shingles and Stick style elements. Entrance in south bay. 1/1 lights. Interior chimney with corbelled cap.

372: frame (German siding); 2 stories; hip and gable roof with projecting \_159 gable facing front; 2 bays; single-story full front porch with sawn millwork. Vernacular. Ca. 1904. Gable end decorated with patterned shingles and small oculus. Entrance in north bay. 2/2 lights. Interior chimney.

brick; 2 stories; gable roof; 3 bays; single-story entrance porch. 380: -60 Colonial Revival influences. Ca. 1940. Entrance with fanlight and sidelights in central bay. First-story windows flanked by narrow sidelights. 6/6 lights. Endwall chimneys.

#### SYCAMORE STREET

A very recent addition to the district, Sycamore Street first appears on a 1914 Sanborn Map, as being newly laid out; but it was not built and opened until the 1921 Sanborn Map.

North Side

 $\mathcal{W}$  Lot B/5 (map 343): Rear property of #146 North Coalter Street.

frame (German siding); 2 stories; complex hip roof with projecting 231: gable facing front; 2 bays; single-story full front porch with Tuscan 101 columns and turned balustrade. Vernacular. Ca. 1910. Shingles in gable end. Entrance in east bay. 1/1 lights.

233: brick; 2 stories; gable roof with Jerkinhead ends and gabled wall -162 dormer; 2 bays; single-story } front porch under extended flared roof. English Cottage Revival influences. Ca, 1925. Entrance in west bay. Paired openings. 6/6 lights. Central chimney.

# For NPS use only received date entered

Page 31

#### United States Department of the Interior National Park Service

### National Register of Historic Places Inventory—Nomination Form

Far NPS use only received date entered

OMB No. 1024-0018

31

Exp. 10-31-84

GOSPEL HILL HISTORIC DISTRICT, STAUNTON, VA Continuation sheet #62 Iten

Item number 7

Page

7. <u>DESCRIPTION</u> -- Inventory (continued)

SYCAMORE STREET (continued)

North Side (continued)

132-35-163

(163) 235: stucco; 2 stories; hip roof with large central, 2-part pedimented dormer; 2 bays; single-story full front porch supported by Tuscan columns. Vernacular. Ca. 1925. Entrance in east bay with sidelights. 1/1 lights. Endwall chimney. Very similar to #239, except for dormer.

237: brick; 2 stories; hip roof with large central, 2-part pedimented dormer; single-story full front porch supported by brick piers. Vernacular with Bungalow influences in porch. Ca. 1925. Entrance in west bay with sidelights. 6/1 lights. Endwall chimney.

- 239: stucco; 2 stories; hip roof with central 2-part hipped dormer; 2 bays; single-story full front porch supported by Tuscan columns. Vernacular. Ca. 1925. Entrance in east bay has sidelights. 1/1 lights. Endwall chimney. Very similar to #235, except for dormer.
- \_166 243: brick; 2 stories; gable roof; 3 bays. Colonial Revival. Ca. 1940. Central entrance with simple frontispiece. 6/6 lights. Endwall chimney.
- 123 Lots 9 and 10/Grandview Addition (map 343): Part of property of #243.
- 245: shingles and brick; 1½ stories with raised basement; gable roof with large central 2-part gabled dormer; 3 bays; single-story full front porch under flared extended roof has turned balusters. Bungalow. Ca. 1925. Rafter-like brackets under roof eaves. Patterned metal roof. Wooden shingles on second story. Brick on first story. Central entrance. 1/1 lights. Central interior chimney.
  - Mut Lot 12/Grandview Addition (map 343): Part of property of #249.
- 249: brick; 2 stories with 1-story wing on right; gable roof; 2 bays plus wing. Colonial Revival. Ca. 1940. Entrance in east bay with semicircular fanlight and sidelights. 6/1 lights. Endwall chimney.

#### South Side

No dwellings face this side of Sycamore Street.

Jus Lots 1, 2 and 22/Grandview Addition (map 343): Vacant.

#### VINE STREET

Shown on maps and called Vine Street as early as 1870.

**United States Department of the Interior** National Park Service

### National Register of Historic Places Inventory—Nomination Form

GOSPEL HILL HISTORIC DISTRICT, STAUNTON, VA Continuation sheet #63 Item n

Item number 7

7. DESCRIPTION -- Inventory (continued)

VINE STREET (continued)

North Side

- 132-35-169
  - 309: stucco; 2 stories; gable with central projecting gable facing front; 3 bays with central pavilion; single-story full front porch with dentils. Vernacular. Ca. 1900. Central entrance with transom and sidelights. 2/2 lights. 2 interior chimneys.

313-315: brick; 2 stories; hip roof with central gabled dormer; 2-bay duplex. 2 separate single-story pedimented entrance porches with Tuscan columns. Colonial Revival influences. Ca. 1920. Segmental-arched openings with decorative lintels on first story; paired openings on second story; Palladian motif in dormer. 6/6 lights.

- 319: stucco; 2 stories; hip roof with central gable; 3 bays; single-story full front porch with turned balusters and chamfered columns. Vernacular. Ca. 1860 (porch altered ca. 1900). Architrave trim around openings. Central entrance with transom and sidelights. Palladian window motif in second-story central bay. 6/6 lights. 2 interior chimneys.
- -172- 321: brick; 1½ stories; gable roof with large central 3-part gabled dormer; 3 bays; large roof overhang forms front porch. Bungalow. Ca. 1925. Exposed eaves; central entrance. 1/1 lights. Endwall chimney.
- 325: brick; 2 stories; gable roof with large gabled 3-part central dormer; 3 bays on first floor, 2 bays on second story; single-story full front porch with Tuscan columns and decorative brickwork instead of baluster. Colonial Revival influences. Ca. 1925. Central entrance with transom. 4 vertical/1 lights. Single endwall chimney.

335-337: brick; 2 stories; hip roof with 2-part central hipped dormer; 4 bays (duplex of 2 bays each); 2 single-story pedimented entrance porches with tapered porch posts and brick balustrade. Vernacular with Bungalow influences. Ca. 1935. Rafter-like brackets below large roof overhang. Paired 6/1 openings. 2 endwall chimneys.

#### South Side

308: brick (first floor) and shingles (second floor); 2 stories; hip roof with central 3-part gabled dormer; 2 bays; single-story full front porch with Tuscan columns and pediment in entrance bay. Colonial Revival and Shingle style influences. Ca. 1910. Heavy cornices with dentils under eaves and in porch. Entrance in east bay. First-story opening has transom; lights are varied. Corbelled chimney.

For NPS use only received date antered


Page 32

OMB No. 1024-0018 Exp. 10-31-84



#### United States Department of the Interior National Park Service

## National Register of Historic Places **Inventory—Nomination Form**



GOSPEL HILL HISTORIC DISTRICT, STAUNTON, VA Continuation sheet #64

Item number 7

7. DESCRIPTION -- Inventory (continued)

VINE STREET (continued)

South Side (continued)

32-35-176 complex hip roof with central gabled dormer; 3 bays (first) and 2 bays (second); single-story full front porch with The pediment over entrance. Colonial Revival and Shingle style influences. 1910. Classical cornice with dentils and modillion blocks. Both first and second stories have a 3-sided bay window in west bay. Central entrance with transom and sidelights. Leaded-glass windows. Palladian window in central dormer. 1/1 lights. Interior chimney.

> 314-316 (D.A. Bucher House): frame (German siding);  $2\frac{1}{2}$  stories; hip roof with central projecting turret, flanked by 2 round-headed roof dormers; 3 bays; single-story full front porch with Tuscan columns (altered). -177 High Victorian Eclectic influences. Ca. 1895. Bracketed cornice. Patterned slate roof. Finial on turret. Segmental-arched trim on secondstory windows. 2 central entrances (house was converted to duplex in 1920s). Turret roof has dormer with round window and twin round-headed narrow window in second floor. 2/2 lights. Designed by local architect T.J. Collins for dentist D.A. Bucher.

Lot 19/Gospel Hill (map 376): #314-316 and #320 each own one-half portion of this lot.

320: brick (first floor) and fishscale shingles (second floor); 2 stories; -178 hip roof with central eyebrow window and gabled dormer on right side; 3 bays (first), 2 bays (second). Shingle style influences. Ca. 1905. Entrance in west bay has simple pedimented frontispiece. Fenestration is varied. Full front porch was removed mid-20th century. Central interior chimney.

326: frame (German siding); 2 stories; hip roof; 3 bays with 1-story 179 side wing; single-story full front porch with open diamond-patterned porch Italianate influences. Ca. 1870. Heavy brackets in cornice. supports. Central entrance with transom. 1/1 lights. Endwall chimney.

330: frame (German siding, aluminum siding recently added over original); 2 stories; complex hip roof with gable ends facing front and side; 4 bays; -180 single-story ½ front porch. Queen Anne influences. Ca. 1900. Bracketed cornice. 2 entrances in second and third bays. First-story bay window, 2/2 lights. 2 interior corbelled chimneys.

336: frame (German siding); 2 stories; hip and gable roof with gable end facing front; 3 bays; single-story full front porch with Tuscan columns 181 Italianate influences. Ca. 1875 with 1910 addition and and dentils. porch alteration. Bracketed cornice. Architrave trim with pointed arch (See Continuation Sheet #65)

**United States Department of the Interior** National Park Service

### National Register of Historic Places Inventory—Nomination Form

GOSPEL HILL HISTORIC DISTRICT, STAUNTON, VA Continuation sheet #65

Item number 7

7. DESCRIPTION -- Inventory (continued)

VINE STREET (continued)

South Side (continued)

[336 continued]


-181

over window openings. Central entrance with sidelights. 6/6 and 2/2 lights. 2 decorated interior chimneys. (Original house was 2 bays, hip roof with 6/6 lights; ca. 1910 addition to the north has gable roof and 2/2 lights; new front porch spanned whole 3 bays.)

132-35-182-340: frame (clapboards); 2 stories; hip roof; 3 bays; single-story full front porch with decorative balustrade and sawn millwork. Vernacular. Ca. 1880. Central entrance with transom. 6/6 lights. 2 corbelled chimneys.



 $\eta \gamma 1$  Lots D/2, 3, 4, and 5 (map 343): Rear property of #437 East Beverley Street.



OMB No. 1024-0018 Exp. 10-31-84

United States Department of the Interior National Park Service

### **National Register of Historic Places Inventory**—Nomination Form

GOSPEL HILL HISTORIC DISTRICT, Staunton, Virginia Continuation sheet Item number 10 36

#### GEOGRAPHICAL DATA - - Verbal Boundary and Boundary Justification 10.

to and including #314 Kalorama St.; thence N along an alley to the rear property line of #324 E. Beverley St.; thence NE along all rear property lines fronting on the S. side of E. Beverley St., up to and including #674 E. Beverley St., but excluding any and all lots owned by the Commonwealth of Virginia for Virginia school for the Deaf and the Blind; thence across E. Beverley St. and around the N. property lines of #687 E. Beverley St., #365 Sherwood Ave., #380 Sherwood Ave. and #379 N. Coalter St., to include all these properties; thence S along N. Coalter St. to #216; thence along the rear property lines of all properties fronting on Coalter and Sycamore streets; thence continuing S on N Coalter St. to E. Frederick St.; thence W along E. Frederick St. to the beginning.


#### JUSTIFICATION - - Boundary

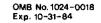
The boundaries of the Gospel Hill Historic District are justified as follows (begin at same point as verbal boundary description): to the W of Market St. is the existing Beverley Historic District; to the S. of the Kalorama St. properties is an area of commercial development; to the SE of the E. Beverley St. properties is the state-owned Virginia School for the Deaf and the Blind; to the NE is a new townhouse development (Waverley Green); to the W of the properties along N. Coalter and Sycamore streets and to the N of E. Frederick St. is the campus of Mary Baldwin College.

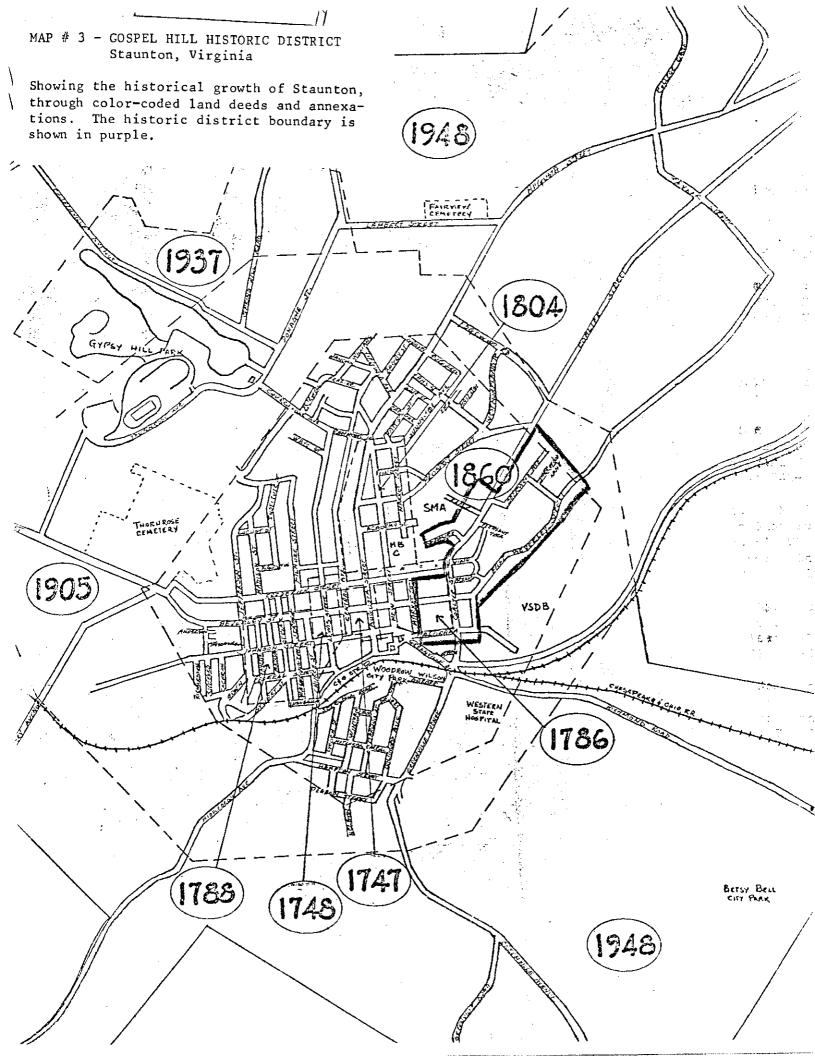
UTM

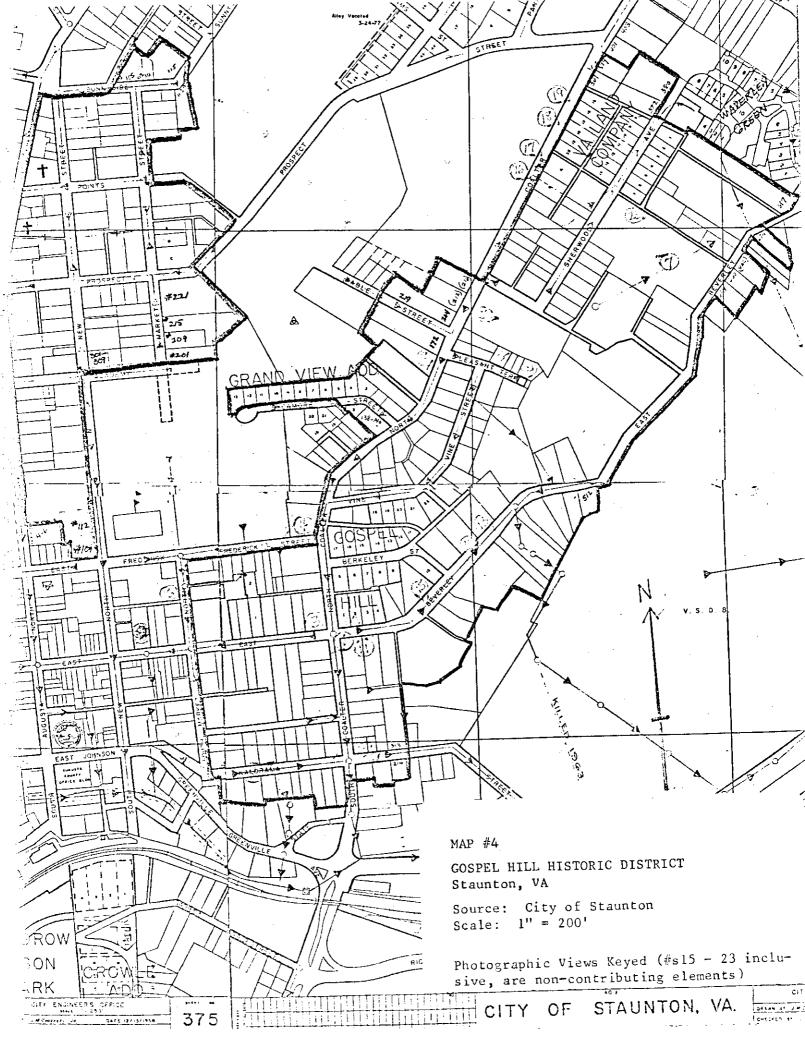
I-17/669030/4224070 K-17/669040/4224280 M-17/669350/4224430

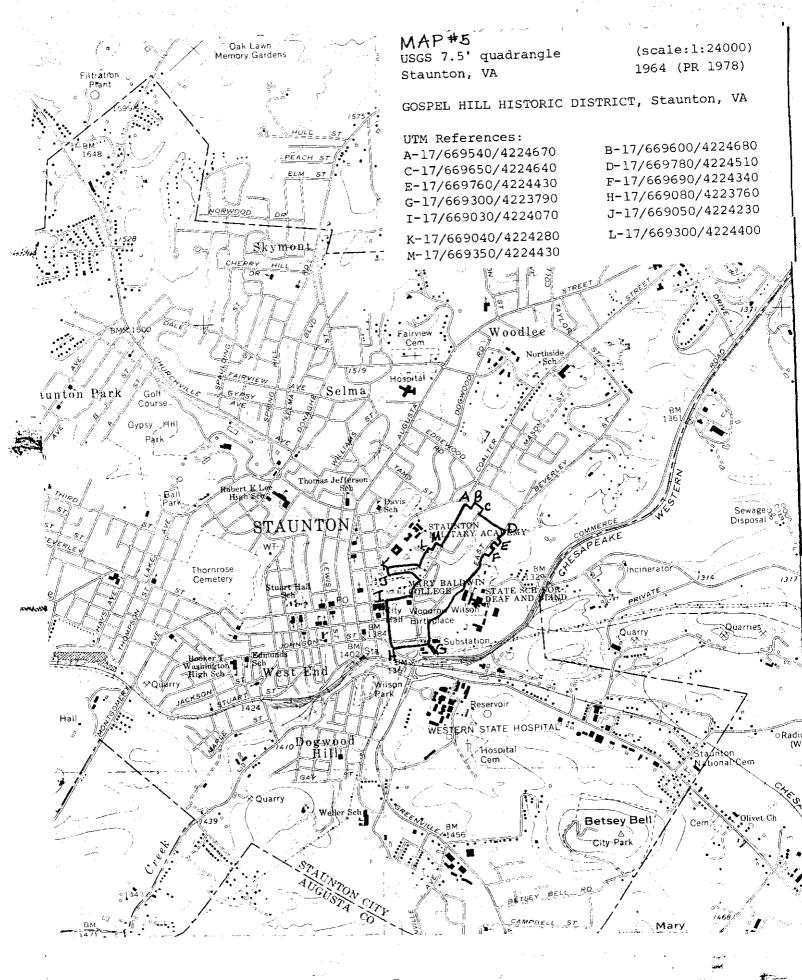
J-17/669050/4224230 L-17/669300/4224400











----