SECOND PHASE OF AN ARCHITECTURAL SURVEY IN ARLINGTON COUNTY, VIRGINIA

Final Report

Prepared by Traceries

for

The Virginia Department of Historic Resources

and

Arlington County, Virginia
Department of Community Planning, Housing and Development

(Contact: William Dale Waters, Historic Preservation Coordinator 703/358-3760)

TABLE OF CONTENTS

ABSTRACT
CKNOWLEDGMENTS
IST OF ILLUSTRATIONS
NTRODUCTION
MAPS OF SURVEY AREA: PHASES I and II
IISTORIC THEMES 12 1. Theme: Domestic 13 2. Theme: Education 39 3. Theme: Military/Defense 42 4. Theme: Religion 43 5. Theme: Social 46 6. Theme: Recreation/Arts 47 7. Theme: Commerce/Trade 56 8. Theme: Funerary 54 9. Theme: Ethnicity/Immigration 57 10. Theme: Settlement Patterns 60 11. Theme: Architecture/Community Planning 68 12. Theme: Government/Law/Political 95 13. Theme: Transportation/Communication 97 14. Theme: Subsistence/Agriculture 100
ESEARCH DESIGN
URVEY FINDINGS
NALYSIS OF SURVEY FINDINGS115
ECOMMENDATIONS126
IDI TOCO ADITY

ABSTRACT

The Phase II Architectural Survey of Arlington County was conducted between October 1996 and September 1997 by the architectural and historic preservation firm of Traceries under the direction of the Virginia Department of Historic Resources (VDHR) and the Arlington County Department of Community Planning, Housing and Development. The project encompassed the reconnaissance survey of 1015 properties representing the areas and periods of significance of Arlington County within the defined boundaries established in the Phase I Architectural Survey. The Phase I on-site reconnaissance survey, which consisted of 750 properties, centered on the residential neighborhoods of southern Arlington, specifically Neighborhood Service Areas F, G, and H, as well as selected Target Areas. The substantial number of properties within this part of southern Arlington County that had reached the fifty-year-age limit set by the federal and state governments reduced the on-site survey to include the Target Areas – Nauck, Columbia Heights West, and Arna Valley – and 95% of Neighborhood Service Area H with a total of 761 resources documented. Phase II continued the reconnaissance survey process within the specified Neighborhood Service Areas F, G and H. The on-site survey anticipated the identification, documentation and assessment of 1000 additional properties.

As stated in the historic context, completed during the Phase I Architectural Survey in 1995-1996, the period of significance for Arlington County began in 1674 with the patenting of the Howson Tract. The development and growth of the county was directly related to Washington, DC and the federal presence as early as 1791, when the land was surveyed as part of the Nation's Capital. Returned to the Commonwealth of Virginia by the U.S. Congress in 1846, Arlington officially separated from the City of Alexandria in 1870. Adopting the name Arlington County in 1920, the community began its greatest phase of development, growing from a population of 16,000 in 1920 to 170,936 in 1990. Today, almost all of the land in Arlington has been developed, and consists of extensive single-family residential neighborhoods, and areas where commercial, office and multiple-family dwellings predominate.

The study resulted in the completion of Virginia Department of Historic Resources Field Forms for 1015 properties at the reconnaissance-level. Each resource was architecturally defined, physically assessed, photographed with black and white film, and documented for its contribution to the historic context of Arlington County. The impressive number of historic properties within the targeted survey area forced methodology based largely on historic maps and county needs. Traceries used a 1936 Sanborn Fire Insurance Map and the 1943 Franklin Survey Map to properly identify historic resources to be included in the survey. Area H was completely surveyed to include all resources erected prior to 1943. Area G, the major focus of the Phase II Survey, included Arlington View, Columbia Heights, Foxcroft Heights, Central Arlington, Arlington Heights, Alcova Heights, Nauck and New Arlington-Douglas Park. All of these neighborhood communities were comprehensively surveyed to the 1936 date of construction as documented by historic maps. With the completion of Area G, the focus of the survey was centered on Neighborhood Service Area F. Within this area,

the historic properties in the community of Glen Carlyn were completely recorded to the 1936 date of construction. The northwest section of Barcroft, above Pershing Drive, was surveyed to 1936, as well.

Following the reconnaissance survey, twenty properties were recommended for further investigation at the intensive-level. The neighborhoods of Arlington Ridge, Central Arlington, and Glen Carlyn were researched and documented as potential historic districts, which is defined by the National Register of Historic Places as possessing a significant concentration, linkage, or continuity of sites, buildings, or structures united historically or aesthetically by plan or physical development. Supplementary to the above recommendations, it is proposed that additional on-site field survey work be conducted to comprehensively document all properties erected prior to 1947 within Areas F, G and H. Additionally, the survey field work should be continued within Neighborhood Service Areas that have not previously been documented.

ACKNOWLEDGMENTS

Traceries wishes to thank William Dale Waters at the Department of Community Planning, Housing and Development of Arlington County. David A. Edwards of VDHR also deserves recognition and praise for assisting Traceries for a second year in meeting the needs of the County and the State. Traceries would also like to thank the Library of Virginia, VDHR Archives, Arlington County Public Library's Virginia Room and the Arlington County Historical Society.

A special word of gratitude is sent to the many residents of Arlington County, who allowed access to their homes and provided valuable information regarding the history of the county, neighborhood communities, and individual resources.

LIST OF ILLUSTRATIONS

Figure 1:	Springhill Farm [Alcova] 000-2017	page 15
Figure 2:	House, 2415 South First Street 000-1932	page 17
Figure 3:	House, 1420 South Glebe Road 000-1804	page 18
Figure 4:	House, 204 South Fillmore Street 000-1917	page 19
Figure 5:	Olcott House 000-2133	page 20
Figure 6:	House, 1533 South 11th Street 000-1658	page 21
Figure 7:	House, 1057 South 26th Road 000-1304	page 23
Figure 8:	2800 Block of South Arlington Ridge Road	page 24
Figure 9:	House, 3024 South 2nd Street 000-1965	page 25
Figure 10:	1926 Advertisement for the Conway	page 27
Figure 11:	House, 1216 South Monroe Street 000-1736	page 27
Figure 12:	House, 3233 South 13th Street 000-1725	page 28
Figure 13:	Twin Dwelling, 517-519 South 26th Road 000-1531-001	page 30
Figure 14:	Twin Dwelling along 3100 Block of South High Street 000-1629	page 30
Figure 15:	Apartment Building, 702 South 22nd Street 000-1387	page 31
Figure 16:	Lustron House, 2915 South 7th Street 000-1987	page 33
Figure 17:	Shed, 701 South Wakefield Street 000-2262	page 34
Figure 18:	Wellhouse, 1507 South Monroe Street 000-1795	page 35
Figure 19:	House and Garage, 811 South 26th Place 000-1522	page 36
Figure 20:	Garage, 2411 South Inge Street 000-1507	page 37
Figure 21:	Garage, 1060 South 26th Road 000-1302	page 37
Figure 22:	House, 1030 South 26th Road 000-1552	page 38
Figure 23:	Barcroft School 000-2255	page 40
Figure 24:	Hoffman-Boston School 000-1665	page 41
Figure 25:	True Salvation Temple 000-2040	page 43
Figure 26:	Arlington Baptist Church 000-2041	page 45
Figure 27:	Arlington Theater 000-2214	page 49
Figure 28:	Besley Store, 310A South 4th Street 000-2147	page 50
Figure 29:	Old Dominion Bank 000-2201	page 52
Figure 30:	Arlington Hardware 000-2203	page 53
Figure 31:	Westmont Shopping Center, 3233 Columbia Pike 000-2007	page 53
Figure 32:	Travers Family Cemetery 000-1757	page 55
Figure 33:	Butler House, 2407 South 2nd Street 000-1916	page 58
Figure 34:	Holmes House, 2803 South 2nd Street 000-1940	page 59
Figure 35:	900 Block of South Orme Street	page 63
Figure 36:	Butler House 000-1916	page 64
Figure 37:	House, 1703 South Oakland Street 000-1783	page 70
Figure 38:	House, 4812 South 18th Street 000-2250	page 71
Figure 39:	Schaaf House 000-2135	page 72

Central Control Building at VDOT Complex 000-1990	page 73
	page 75
Jones-Boyd House 000-2148	page 76
House, 1707 South Arlington Ridge Road 000-1434	page 77
	page 78
House, 721 South 26th Street 000-1543	page 79
House, 1706 South Arlington Ridge Road 000-1497	page 80
North Elevation of Springhill Farm 000-2017	page 81
House, 2321 South Joyce Street 000-1495	page 82
House, 2336 South Nash Street 000-1446	page 83
House, 3211 South 7th Street 000-1993	page 84
House, 3424 South 9th Street 000-2011	page 85
Doremus-Marye House, circa 1905, 000-2247	page 86
Doremus-Marye House 000-2247	page 86
Concrete Balustrade of 4708 South 8th Street 000-2257	page 87
House, 1224 South Oakcrest Road 000-1274	page 88
Acme Supermarket 000-1643	page 90
House, 919 South Monroe Street 000-2123	page 91
Wythe House 000-1435	page 92
House, 2333 South Nash Street 000-1455	page 93
Shepherd House 000-2134	page 94
Arlington View Fire Department, Number 1 000-1690	page 95
Arlington Post Office 000-2197	page 96
Extended Trolley Lines in 1902	page 97
Hunter Trolley Station, 2312 South 2nd Street 000-1923	page 99
Garage at the VDOT Complex 000-1990	oage 100
	House, 1706 South Arlington Ridge Road 000-1497 North Elevation of Springhill Farm 000-2017 House, 2321 South Joyce Street 000-1495 House, 2336 South Nash Street 000-1446 House, 3211 South 7th Street 000-1993 House, 3424 South 9th Street 000-2011 Doremus-Marye House, circa 1905, 000-2247 Doremus-Marye House 000-2247 Concrete Balustrade of 4708 South 8th Street 000-2257 House, 1224 South Oakcrest Road 000-1274 Acme Supermarket 000-1643 House, 919 South Monroe Street 000-2123 Wythe House 000-1435 House, 2333 South Nash Street 000-1455 Shepherd House 000-2134 Arlington View Fire Department, Number 1 000-1690 Arlington Post Office 000-2197 Extended Trolley Lines in 1902

INTRODUCTION

Project Purpose and Goals

The Architectural Survey Report of Arlington County, Virginia is a multi-phase project funded for a second year (RFP Number 96-97-1) in October 1996 under the terms of the Virginia Department of Historic Resources' Cost-Share Program. The Virginia Department of Historic Resources (VDHR) in conjunction with Arlington County contracted with Traceries to conduct the second phase of the reconnaissance survey of southern Arlington County, Virginia which included approximately 1000 properties, a detailed survey report, and to make recommendations regarding further study of any, or all, of the resources retaining significance and integrity within the historic context established in Phase I (conducted in 1995-1996).

Scope of Work

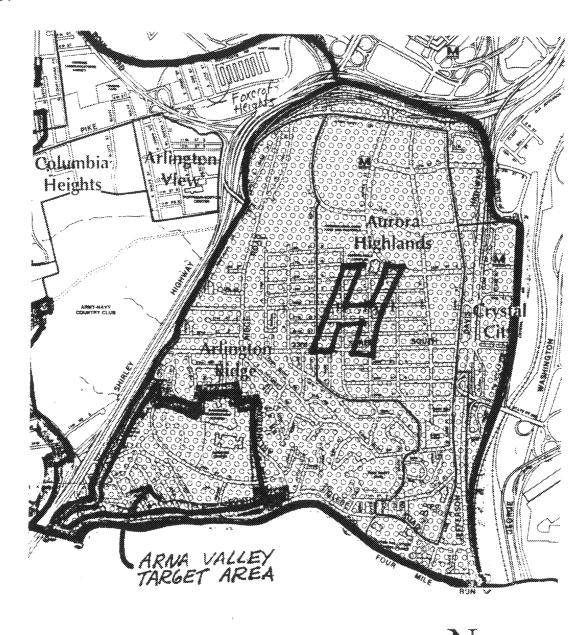
The project anticipated the survey of previously identified properties as well as those resources not previously identified that met the fifty-year-age requirement and were located within the boundaries of Neighborhood Service Areas F, G, and H in the southern portion of Arlington County. Each resource was assessed, surveyed, documented, and photographed at the reconnaissance-level on Virginia Department of Historic Resources Field Forms. This process allowed for a thorough study of each resource, its date of construction substantiated by historic maps, building materials, architectural style and use. All of the properties were entered into the Integrated Preservation Software Database (IPS), which allowed for recordation, comparison and contrast of each of the resources identified in Phases I and II. Within the established significance of Arlington County, each resource was assessed for its contribution with recommendations for further study as a potential individual landmark or historic district.

Staffing

Funded by VDHR in conjunction with Arlington County, Phase II of the Survey of Arlington County was contracted to Traceries, an architectural history firm specializing in historic preservation. Laura V. Trieschmann served as Project Manager/Architectural Historian, responsible for overseeing the completion of the project, writing the final survey report and final assessment of the resources. The on-site survey, field work, IPS data entry, and initial assessment of the properties was conducted by architectural historians Kathryn A. Gettings, Sheryl Farber Jaslow, and Andrea Bakewell Lowery. Kathryn A. Gettings was responsible for the archival research and documentation conducted at local, state and federal repositories, as well as contacting the community associations.

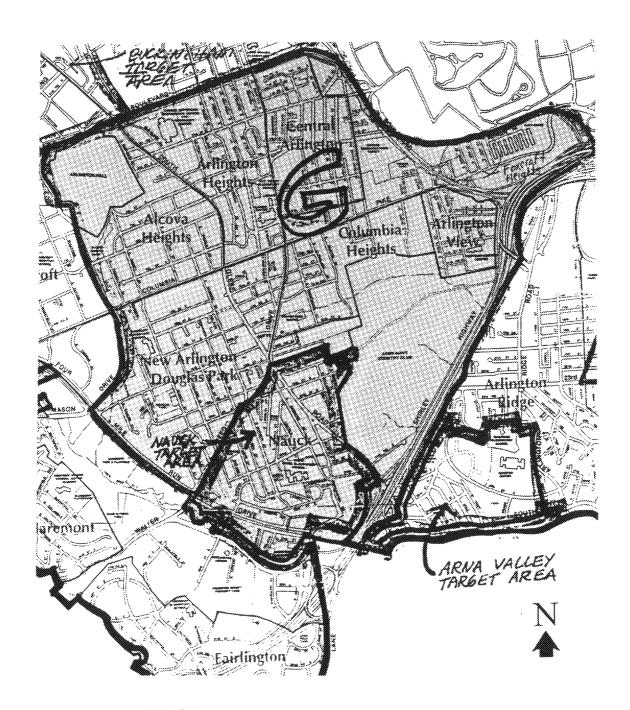


SURVEY AREA IN THE SOUTHERN PORTION OF ARLINGTON COUNTY FOR PHASES I AND II





NEIGHBORHOOD SERVICE AREA H SURVEYED COMPREHENSIVELY TO 1942 DATE OF CONSTRUCTION DURING PHASES I AND II



NEIGHBORHOOD SERVICE AREA G SURVEYED COMPREHENSIVELY TO THE 1936 DATE OF CONSTRUCTION DURING PHASES I AND II



NEIGHBORHOOD SERVICE AREA F
GLEN CARLYN AND PORTIONS OF BARCROFT SURVEYED
COMPREHENSIVELY TO THE 1936 DATE OF CONSTRUCTION.
COLUMBIA HEIGHTS WEST TARGET AREA SURVEYED TO 1942
DATE OF CONSTRUCTION DURING PHASES I AND II.

HISTORIC THEMES

The Virginia Department of Historic Resources has developed eighteen historic themes that capture the context of Virginia's heritage from the earliest times. These themes are defined in the Survey Findings section of this report. Fourteen of the eighteen themes are discussed here as they pertain to the extant historic resources within the survey area of south Arlington County. The most prevalent theme is the Architecture/Community Planning Theme, followed closely by the Domestic Theme. Resources relating to the Commerce/Trade, Government/Law/Political, Military/Defense. Education. Religion, Funerary, Recreation/Arts. Settlement Social. Subsistence/Agriculture. Patterns, Transportation/Engineering, and Ethnicity/Immigration themes were also identified, although only minimally. The remaining four themes - Health Care/Medicine, Technology/Engineering, Landscape, and Industry/Processing/Extraction - were not identified during this survey. Whenever possible, the resources were placed within the eighteen historic context themes established by VDHR to allow for a better understanding of the development impacts affecting the survey area.

THEME: DOMESTIC

RESOURCE TYPES: Single-Family Dwellings, Multiple-Family Dwellings, and Domestic Outbuildings

During this phase of the architectural survey of south Arlington County, 986 resources out of a total of 1015 properties were documented as associated with the Domestic Theme. The resource types identified in the survey area include 974 single-family dwellings, 12 multifamily dwellings, and 612 associated outbuildings, such as sheds, carports, well houses, greenhouses, and garages. Intense development of domestic buildings in this area began in the Reconstruction and Growth Period (1865-1917), extending into the World War I to World War II Period (1917-1945). The greatest growth within the survey area occurred between 1930 and 1939, with forty percent of the 986 domestic buildings being erected during this nine-year span. This increase in domestic buildings can be directly associated with the need for working and middle class housing for the employees brought to the Washington Metropolitan Area by the federal government. The construction of multi-family dwellings, which provided the greatest concentration of housing within a limited area, was introduced in Arlington in the 1930s. This practice reached its culmination in the survey area during the World War I to World War II Period (1917-1945), with the construction of twenty-six multi-family dwellings.

The domestic resources in the survey area, both single-family and multi-family dwellings, are typically one-and-a-half stories to two stories in height, constructed of wood on solid brick foundations. Wood frame was documented 575 times, while masonry was noted 416 times with the greatest concentration of brick dwellings being in the neighborhood of Arlington Ridge. The roofs are primarily gable (985 documented), and typically clad in asphalt shingles throughout the survey area. The chimneys, predominately constructed of brick, are interior (379 identified). The more modest dwellings in the survey area are threeto five-bays wide with a central entry; however, a significant number of side-passage dwellings were documented. In total, 667 or sixty-eight percent, of the single-family dwellings have one-story porches on the facade. While the double-hung, wood sash window was overwhelmingly prominent throughout the survey area, casement windows were remarkably documented 221 times. The architectural styles in the survey area range from the Greek Revival style to the International style of the latter half of the 20th century. The dominant domestic style is the Colonial Revival style, comprising 430 out of the 986 (or forty-four percent) of the domestic properties surveyed. The Bungalow/Craftsman style, which also illustrates a building form, was documented 369 times.

Interestingly, the Phase I Architectural Survey of south Arlington County concluded that the majority of the dwellings were constructed between 1920-1929, ten years earlier than the average date identified during Phase II. Additionally, the residential building types surveyed in Phase I were predominately equipped with exterior end brick chimneys, rather than the interior brick chimney which dominated the Phase II survey area. The plan, form, and massing of the dwellings, however, were consistent between the survey phases. One dwelling dating from the Colony to Nation Period (1750-1789) was identified during Phase I, while the oldest residential buildings identified during Phase II were constructed during the Antebellum Period (1830-1860). While the Phase I survey area, which generally focused

on Neighborhood Service Area H, did experience early development, the community has undergone vast late-20th-century growth; thereby diminishing much of its historic context. Ironically, while the Phase II survey area has not experienced as much late-20th-century growth, fewer pre-Civil War properties are extant.

Typically, the majority of the suburban domestic buildings had associated outbuildings. Since most suburbs throughout the nation developed after 1900 were predicated on the use of automobiles, garages were an essential feature. A total of 338 garages were identified during the survey, 269 of which were determined to be historically associated with the primary dwelling. Instigated by the mail-order catalogues in the 1910s and 1920s, the garages and other associated outbuildings tended to be similar in style and form to the dwelling house. Unlike the garages, the sheds in the survey area appear to be extremely unassuming and of a prefabricated nature. The utilitarian function of the buildings dictated the one-story, front-gable form of the sheds. A total of 213 sheds were documented in the survey area, only twenty-seven of which were ascertained to be historic.

While the style and forms will be discussed under the Domestic Theme, a more in-depth description and comparison will be examined in the Architecture/Community Planning Theme. For a discussion of residential development during the European Settlement to Society Period (1607-1750); the Colony to Nation Period (1750-1789); and the Early National Period (1789-1830) see "First Phase of an Architectural Survey in Arlington County," (September 1996).

Antebellum Period (1830-1860)

As documented during both Phases I and II, only a limited number of domestic structures were erected at the beginning of this period, largely because of the sole ownership of the vast land patents and the agricultural nature of the area. By the middle part of the 19th century, however, the nature of the county was being transformed as transportation in and around Arlington was greatly improved by the construction of canals, trading routes, and railroads. By the 1840s, residential development began in earnest within the elevated central sections of south Arlington County as numerous dwelling houses were being erected by relocating northerners and vacationing residents of Washington, DC seeking a reprieve from the sweltering summer heat.

Only four domestic buildings were identified in the survey that dated from the Antebellum Period -- Sunnydale Farm (000-1327), Springhill Farm [Alcova] (000-2017), Kollmeyer-Corbett House (000-1765), and the house at 1504 South Randolph Street (000-1822).



Figure 1: Springhill Farm [Alcova] (000-2017)

Sunnydale Farm was constructed during the mid-19th century in the Greek Revival style. The imposing building, substantially altered numerous times, stands as one of the oldest resources in Aurora Highlands. Similarly, Springhill Farm was erected between 1847 and 1860 by Samuel Davidon King. The property, renamed Alcova, consisted of 163 acres that constitutes much of present day Alcova Heights. The wood frame building was substantially altered and enlarged, thus exhibiting traits of the Italianate and Classical Revival styles. Despite this, however, the original Greek Revival form is evident on the southeast corner. The original main block was three bays wide and consisted of a side-passage, double-pile plan. This portion of the building is currently engulfed in the Classical Revival style portico that extends the full-height of the building and reoriented the facade to the north.

The Kollmeyer-Corbett House was constructed between 1850 and 1860 in the New Arlington/Douglas Park neighborhood. The building, currently exhibiting the Colonial Revival style, was originally designed with the traditional central-passage, single-pile plan. Local history contends the building was the overseer's house on the property of Sewell B. Corbett, a prominent member of the county courts from 1866 to 1869.

The house at 1504 South Randolph Street, dating from 1850, also exhibits the same central-passage plan. Extensively altered, the building's particularly close proximity to the road is one of the few extant indications of its original function as a carriage house.

Civil War Period (1861-1865)

During the Civil War Period (1861-1865), the Arlington area was occupied by the Army of the Potomac. Immediately upon arriving, the Federal troops began to erect forts, lunettes, ravines, and bridges in an effort to protect the nation's capital. The residents of the area, accustomed to traveling to Washington, DC and local ports, were circumscribed by the troops and forced to abandon their traditional way of life. Unfortunately, land and buildings were appropriated for military use, and inevitably suffered from misuse or destruction. The economy of Arlington, like the rest of the Confederacy, quickly declined. Consequently, many historic resources were destroyed and no domestic improvements were made during this period in the survey area, or Arlington as a whole. Not surprisingly, no domestic resources dating from this period were documented in Phase I either.

Reconstruction and Growth Period (1865-1917)

During the Reconstruction and Growth Period, the number of residents grew from 3,185 in 1870 to 6,430 residents in 1900. By 1910, the population had nearly doubled, growing to 10,231.\(^1\) The growth and development of the Washington Metropolitan Area, which paralleled that of the entire nation, began to feverishly expand following the Civil War. Consequently, the last third of the 19th century was marked by a power struggle between architects, plan-book writers, builders, and social reformers, all of whom tried to gain control over the vast new middle-class housing market. At stake were not only millions of new customers and the opportunity to make a fortune, but the ideals of home and family and the chance to once again make single-family housing a standard for the nation.\(^2\) Beginning with the horse-drawn railway cars and later with the electric trolley lines, the burgeoning transportation facilities greatly aided in the promotion of a new vision of suburban neighborhood living.

Expanding on the Late Victorian trends that began in the Civil War Period, the architecture of the Reconstruction and Growth Period in Virginia included more elaborate detailing and intricate floor plans. With little attempt to be historically precise, the stylistic detailing was freely adapted from both medieval and classical precedents. Typical styles of the period included the Second Empire, Stick, Queen Anne, Shingle, and Richardsonian Romanesque, all of which often incorporated traditional elements from the Gothic Revival and Italianate styles. Many of the domestic buildings of the Victorian era had irregular plans, strong asymmetrical facades, and steeply pitched roofs. The plans provided a diversity not previously experienced with an emphasis on human scale and domestic comfort.

¹ 1870 census numbers from Alexandria County (VA) Census, reel 1632, and 1900 census numbers from Alexandria County (VA) Census, reel 1698.

² Clifford Edward Clark, Jr. *The American Family Home, 1800-1960.* (Chapel Hill, NC: The University of North Carolina Press, 1986), p. 73.

Within the survey area, 156 domestic resources were identified as associated with the Reconstruction and Growth Period (1865-1917), all of which are single-family dwellings. Following a nominal development spurt at the beginning of the 20th century, the majority of the dwellings dating from this period, a total of fifty-eight, were erected between the years of 1910 and 1915. During this period, transportation lines, community services such as water and sewer, and the influx of government workers caused a substantial rise in the population of the survey area, which was developing rapidly as a suburban community of the District of Columbia.

The dominant form and detailing in the survey area for this period followed the Queen Anne style, with fifty-four examples identified. The Bungalow/Craftsman style was documented fifty-two times. Interspersed throughout the area were numerous examples of Colonial Revival, Greek Revival, Gothic Revival, and Italianate style dwellings. Traditionally, the domestic buildings were one-and-a-half stories or two stories in height with full-width porches on the facades. Of the 156 domestic resources, a total of 135 have porches. The roof-lines are primarily low-pitched side-, front-, or multiple gables. The low pitch of the roofs directly related to the small number of dormers, just thirty-three in all.




Figure 2: House, 2415 South First Street (000-1932)

One of the oldest dwellings located in the survey area that dates from the Reconstruction and Growth Period (1865-1917) is the Italianate-style dwelling at 2415 South First Street (000-1932). This modestly adorned dwelling did not incorporate many of the commonly applied embellishments associated with the period, instead drawing from traditional stylistic trends such as the Greek Revival style of the Antebellum Period. Dating from between 1870 and

1885, the five-course American bond brick building has the traditional front gable roof with overhanging eaves. This simple box form, popularized by the Greek Revival style, has a side-passage, double-pile plan. Due to the narrow plan, the building form was commonly utilized in large cities. In the case of 2415 South First Street, the building is freestanding and set back from the road at the center of a large yard. The segmental arch of the single-leaf entry opening on the east elevation suggests the orientation of the facade was altered when South First Street was laid.

The traditional I-house retained its popularity during the latter part of the 19th century. Yet, in contrast to the house at 2415 South First Street, the I-house form was stylistically detailed by applied ornament associated with the fashionable trends. The cross gable roof, open pediment at the central bay of the side gable I-house form was one of the most popular elements throughout Virginia. The I-house form was also often enlarged by the construction of one- to two-story ells that gave the building a T- or L-shaped plan. Another popular variation to the form was enlargement of the front parlor by a two-story canted or square bay that was often encircled by a one-story wrap-around porch. The house at 1420 South Glebe Road (000-1804) is one of the better examples of this I-house variation.



Figure 3: House, 1420 South Glebe Road (000-1804)

Typically five bays wide and two bays deep, the I-house building form has a central-passage, single -or double-pile plan. The use of the passage as a summer hall that was popular during the early part of the 19th century had changed with the introduction of numerous asymmetrically placed window openings and the wrap-around porch. Thus, the hall was

reduced in width and served as a connecting hyphen that usually accommodated the main stair.

By the turn of the 20th century, however, the domestic form was once again being interpreted for economy and convenience. The resulting Bungalow form mimicked the plan and massing traditionally associated with the fashionable Queen Anne style; yet, the bungaloid form is invariably one to one-and-a-half stories in height. Overwhelmingly known as a style rather than a form, the Bungalow was covered by a low-pitched, intersecting gable roof that encompassed the wrapping porch. The irregular plan allowed for additional window openings and direct access to the porch from various secondary rooms. The modest arrangement of the wood frame buildings made them one of the most popular low- to middle-income forms in numerous growing suburban communities across the United States. The form was inevitably linked with the Craftsman style, popular between 1905-1930. The modest form of the Bungalow was often trimmed with stone and brick, half-timbering, exposed rafter ends, multi-light fixed windows, and massive porch supports, thus, melding the Bungalow form with the Craftsman style perpetually. As the second most popular form during the Reconstruction and Growth Period, the Bungalow form of south Arlington County was equally embellished with Late Victorian and Craftsman detailing.



Figure 4: House, 204 South Fillmore Street (000-1917)

Another of the most popular building forms of the late 19th and early 20th centuries was the American Four-square, commonly ornamented with Colonial Revival- and Craftsman-style detailing. The term Four-square is often used in reference to an architectural style, yet it means a particular house form – just as Bungalows and cabins are forms rather than styles.

The two-story, four-room-per-floor house plan without a center hall is a much-used concept that refers to the hall/parlor plan of the 18th century. The Foursquare is characteristically distinguished by its two-story height, hipped or pyramidal roofs with pronounced eaves and dormers that light an extra half-story, large front porches, and the lack of ornate exterior ornament. The overall shape is a cube, and the main entry opening is generally located off-center.³

One excellent illustration of the American Foursquare exhibiting the Colonial Revival style is the Olcott House (000-2133). This imposing dwelling was constructed in 1900 by W. Harry and Alice Hedrick Olcott to replace their previous home that had been destroyed by fire.




Figure 5: Olcott House (000-2133)

³ James C. Massey and Shirley Maxwell, "Figuring Out the Foursquare," *Old-House Journal*, Volume XXII, Number 6, (September/October 1994), pp. 20-22.



Figure 6: House, 1533 South 11 Street (000-1658)

Two of the most distinctive domestic structures identified are located at 1533 South 11th Street (000-1658) and 1006 South Queen Street (000-1653). Erected between 1890 and 1910, the house at 1533 South 11th Street is a one-and-a-half-story frame dwelling with a shotgun plan. One room wide, shotgun houses typically featured a gable-end entry and consisted of two or three all-purpose rooms placed back to back. Associated primarily with the rural South, the shotgun traditionally was used for workers' and tenants' housing, and, by the 1920s, was found nationwide. The only documented examples in the survey area, the two shotgun dwellings have limited detailing and have been significantly enlarged and altered. The neighboring context, as well as the reconstructed brick foundations, strongly suggest that the buildings were moved to their present site.

World War I to World War II Period (1917-1945)

During the World War I to World War II Period (1917-1945), the county as a whole was developing at a rapid rate as a suburban community with strong ties to Washington, DC. Many of the employees under the New Deal programs of the 1930s relocated to Arlington during this period. The number of Arlingtonians continued to grow, with the population reaching 26,615 residents in 1930. This number was nearly doubled ten years later, in 1940, with a total of 57,040 residents. Of those employed in 1940, more than forty percent were involved with the government on a local, state, and federal basis. Additionally, the growing number of government jobs and city wages caught the attention of local farmers, who began selling their land to speculating real estate developers.

Between 1917 and 1945, the survey area saw its greatest phase of development, with the construction of 829 domestic dwellings (eighty-four percent of the domestic resources identified). Of those 829 buildings, 816 were single-family dwellings and, for the first time in southern Arlington County, twenty-six were multiple-family dwellings. Two of the multiple-family dwellings included in the survey were actually apartment complexes, providing approximately sixteen domestic units. The remaining multiple-family examples were twin dwellings that shared an interior party wall.

Beginning in 1917, Arlington County grew to become the largest suburb of Washington, DC, due to numerous domestic resources within the survey area being erected to primarily serve the growing government population. Between the years 1930 and 1939, the greatest number of single- and multiple-family domestic resources were constructed, 404 of the 829 surveyed form this period. Typically, the buildings were one-and-a-half stories to two-and-a-half stories in height with one- and three-bay-wide front porches. The plan of the dwellings usually had a central passage and were two rooms deep. Roof-lines were overwhelmingly gabled, clad in asphalt shingles. Continuing the architectural styles and plans of the previous period, the domestic buildings of the World War I to World War II Period (1917-1945) were primarily erected in the Bungalow/Craftsman and Colonial Revival styles. The Bungalow/Craftsman style dominated the early part of the period, being overwhelmingly substituted by 1930 with the Colonial Revival style.




Figure 7: House, 1057 South 26th Road (000-1304)

The Colonial Revival style is the most prevalent style of domestic resources dating from this period with 409 examples noted. The form typically has a central-passage plan, although a substantial number of side-passage plans were documented. The rectangular buildings measure three to five bays wide with a variety of rooflines. Drawing from several architecturally popular styles of the early part of the 19th century, the Colonial Revival style exhibits accentuated entry doors, normally decorated with pediments supported by pilasters or slender columns. Dormers range in form from front gable, semi-circular arched, and eyebrow windows.

The neighborhood of Arlington Ridge contains one of the greatest concentrations of high-style Colonial Revival buildings from the World War I to World War II period. These dwellings are commonly constructed of brick with side gable or hipped roofs clad in slate tiles. Three to five bays wide, the dwellings of Arlington Ridge are larger in scale and plan than those of neighboring Colonial Revival-style dwellings. Another notable distinction is the high-style ornamentation displayed on the Arlington Ridge dwellings, a trend that was reduced by the mass production of domestic dwellings to meet the growing housing needs of the nation's capital in the 1930s and 1940s. This more modest interpretation is visible on the southern part of Arlington Ridge Road where the two-story brick dwellings are virtually identical in plan, form, massing, material, and have limited stylistic ornamentation.




Figure 8: 2800 Block of South Arlington Ridge Road

The Bungalow/Craftsman style was the second most dominant style and form of domestic structure during this period with 301 properties noted. In contrast to the bungaloid form of the late 19th and early 20th centuries, the Bungalow/Craftsman-style domestic buildings of this period of intense development tended to be more modest and smaller in scale. Often, the wrapping porches indicative of the form were limited to the facade and, in several instances, they were enclosed to provide additional living space.




Figure 9: House, 3024 South 2nd Street (000-1965)

The number of domestic dwellings following the Bungalow/Craftsman form and style greatly increased at the beginning of this period because of the availability of kit-house and mail-order plans. The largest, and by far the most well known, of the mail-order companies was Sears, Roebuck and Company of Chicago, Illinois. The company began to design and sell house kits in the mid-1890s, and in its three decades of operation, Sears made a substantial contribution to 20th-century housing in America. Sears, however, was not the only American company to manufacture or sell houses through mail-order catalogs, nor was it the only company to sell house designs. The late 19th and early 20th centuries were ripe for entrepreneurs who sold architectural plans as well as the houses themselves. The Hodgson Company, Aladdin Homes, Ray H. Bennett Lumber Company and Montgomery Ward all had their start in the housing business between 1895 and 1910. One of the reasons for the popularity of Sears houses was that they consciously reflected popular American tastes of the period. All shipping was done by rail; consequently the largest concentration of mail-order houses is in the Northeast and Midwest, areas that were served by many rail lines.⁴

⁴ Katherine Cole Stevenson and H. Ward Jandl, Houses by Mail: A Guide to Houses from Sears, Roebuck and Company, (Washington, DC: The Preservation Press, 1986), pp. 19-30; Aladdin "Built in a Day" House Catalog, 1917: The Aladdin Company, (New York, New York: Dover Publications, Inc., 1995), passim.

It has been documented that Arlington County contained numerous examples of mail-order and catalog houses, particularly in those communities located within close proximity to Washington, DC and to the rail lines. South Arlington, where the survey was conducted, contains examples of mail-order and catalog housing, many of which are genuine examples. Commonly, builders and real estate developers purchased a plan and proceeded to erect numerous examples of the building based on the original mail-order design. Consequently, positive identification of mail-order and catalog houses during a reconnaissance survey is nearly impossible; however, at least sixteen possible houses have been identified. The date of construction for all possible examples, which ranges from 1920 to 1944, was largely based on the date provided in reproduced mail-order catalogs.

Examples identified from an on-site reconnaissance survey include:

2206 South Grant Street (000-1400)	322 South Adams Street (000-1873)
2611 South Grant Street (000-1537)	409 South Barton Street (000-1897)
126 South Irving Street (000-1545)	306 South Barton Street (000-1920)
2610 South 11th Street (000-1684)	303 South Barton Street (000-1924)
1216 South Monroe Street (000-1736)	116 South Garfield Street (000-1950)
3721 South 14th Street (000-1752)	3211 South 7th Street (000-1993)
1619 South 16th Street (000-1761)	3903 South 9th Street (000-2076)
720 South Vietch Street (000-1/61)	4413 South 8th Street (000-2076)



Figure 10: 1926 Advertisement for the Conway



Figure 11: House at 1216 South Monroe Street [Sears' Conway House] (000-1736)

The domestic kit-house examples typically had a bungaloid form, trimmed with Craftsmanstyle detailing that was mass-produced. A few examples of the American Four-square form were also documented as genuine examples of kit-houses.

The increasing need for mass-produced housing at a low cost led to the reinvention of the Cape Cod form, popularized early in the 18th century. The form is one to one-and-a-half stories in height with a side gable roof and an end chimney. Unlike its ancestor, the 20th-century Cape Cod house was pierced with dormers that allowed the upper story to be more fully utilized. The facades were commonly marked with entry porticoes or porches. Like the I-house form of the late 19th century, the Cape Cod was augmented by rear additions and projecting bays on the facade. Stylistic detailing followed the Colonial Revival style.




Figure 12: House, 3233 South 13th Street (000-1725)

One of the most distinct building forms being erected in Arlington County during this period was the multiple-family dwelling, demonstrating the influences of the rowhouses that populated urban Washington, DC since the early part of the 19th century. Twenty-four illustrations of the twin dwelling were noted, interspersed within the freestanding single-family neighborhoods. The form afforded two single-family dwellings joined by a separating party wall on the interior, allowing for yard space on three sides. Covered by a side gable roof, the buildings are four bays wide, providing two bays per dwelling.

The identical form, massing, and style of these twin dwellings within select neighborhoods strongly suggests that they were constructed in the 1930s by a single developer. Examples include:

1521-1523 South 11th Street (000-1160)	504-506 South 26th Road (000-1531-005)
836-838 South 20th Street (000-1325)	508-510 South 26th Road (000-1531-006)
832-834 South 20th Street (000-1332)	512-514 South 26th Road (000-1531-007)
813-815 South 20th Street (000-1336)	516-518 South 26th Road (000-1531-008)
521-523 South 26th Road (000-1528-001)	3102-3104 South High St. (000-1629-001)
501-502 South 26th Road (000-1528-002)	3103-3105 South High St. (000-1629-002)
500-502 South 26th Road (000-1528-003)	3105-3107 South High St. (000-1634-001)
520-522 South 26th Road (000-1528-004)	3101-3103 South High St. (000-1634-002)
517-519 South 26th Road (000-1531-001)	3109-3111 South High St. (000-1634-003)
513-515 South 26th Road (000-1531-002)	3110-3112 South High St. (000-1634-004)
509-511 South 26th Road (000-1531-003)	3114-3116 South High St. (000-1634-001)
505-507 South 26th Road (000-1531-004)	3113-3115 South High St. (000-1634-002)




Figure 13: Twin Dwellings, 517-519 South 26th Road (000-1531-001)




Figure 14: Twin Dwelling along 3100 Block of South High Street (000-1629)

Similarly, the apartment buildings that first emerged during this period, displayed symmetrically boxy forms with regular plans. From the exterior, the buildings read as large central-passage dwellings; yet, on the interior, they consist of approximately eight units each. Only two such examples were noted – 702 South 22nd Street (000-1387) and 710 South 22nd Street (000-1389).




Figure 15: Apartment Building, 702 South 22nd Street (000-1387)

The New Dominion Period (1945-present)

After the close of World War II, residential and commercial communities began to develop at an increasing rate. With the greatest growth in residents occurring between 1940 and 1950, the population grew from 57,040 to just more than 135,000, requiring additional housing and commercial amenities. The rural image of the county was dissipating as commercial centers like Rosslyn and Crystal City developed.

As a whole the county was impacted by the following conditions: an unprecedented rise in automobile use and relative decline of mass transit; the evolution of regional shopping centers; the presence of the defense community centered at the Pentagon; the growth of high-rise and low-rise apartment housing; and the changing patterns of local traffic circulation.⁵ Today, almost all of the land in Arlington has been developed, and consists of extensive single-family residential neighborhoods, and corridors where commercial, office and multiple-family dwellings dominate.

However, under the criteria established for this architectural survey, which directly follows the federal and state government guidelines, no resources less than fifty years old were to be included unless they were architecturally significant. While a vast majority of Arlington County domestic resources were erected after 1945, only two distinct domestic buildings from this period were documented during the survey.

The 1946 date for the modest dwelling at 2608 South 1st Street (000-1936) was provided by the present owner who was responsible for its construction. The square form is augmented by an imposing front gable dormer with triple windows, a massive exterior-end brick chimney, and a full-width front entry porch. The building illustrates a reduction of applied ornament, a compressed plan under the steeply pitched gable roof, and the waning influence of the Bungalow/Craftsman style by the middle part of the 20th century.

⁵ Netherton, p. 168.




Figure 16: Lustron House at 2915 South 7th Street (000-1987)

The one-story dwelling at 2915 South 7th Street (000-1987) was constructed between 1947 and 1950. This particular building merits inclusion in the survey because of its cladding. Known as Lustron, the pre-fabricated porcelain enamel material, produced between 1947 and 1950, was an inexpensive alternative to the traditional frame or brick construction materials. Approximately 2500 Lustron buildings were erected during this three-year period across the United States, with the greatest concentration in the Midwest. Interestingly, the Army Corps of Engineers utilized the material at military bases. Sixty such examples are located at the Quantico Marine Base in Quantico, Virginia.

Although slightly altered, the house at 2915 South 7th Street has its original rectangular form with an asymmetrical entry. Additionally, the modest dwelling retains much of its original interior detailing. The enamel panels measure two feet by two feet on the exterior with interior panels measuring two feet by eight feet. The only elements not made of the porcelain enamel were the windows and structural framing. The house at 2915 South 7th Street is the only Lustron-clad domestic resource documented in the survey, although a second example has been seen in the unsurveyed area of northern Barcroft.

Domestic Outbuildings

Typically, the domestic resources constructed in Arlington County had associated outbuildings (613 were identified), particularly garages and sheds. These structures were typically built of wood frame or brick, depending on the construction material of the main dwelling. The most significant number of outbuildings were constructed during the World War I to World War II period, usually simultaneous to the original construction period of the main dwelling. Over 339 garages were documented, remarkably 269 of the examples were historically associated with the main dwelling. The second most common outbuilding identified was the shed, which is actually a catch-all term often applied to any storage or unidentified structure. The form is typically one-story, being constructed of wood frame or pre-fabricated metal. Indicative of the popularity of this latter construction material, only twenty-seven of the 213 sheds documented were considered to be historic.




Figure 17: Shed at 701 South Wakefield Street (000-2262)

Other notable outbuildings include non-historic animal-related structures, carports, dovecotes, gazeboes, greenhouses, playhouses, and pools. Numerous historically associated outbuildings were noted, including five barbecue pits, seven guest houses, and three well houses.




Figure 18: Wellhouse at 1507 South Monroe Street (000-1795)

In 1900, more than 8,000 cars were on the road nationwide; just fifteen years later the number was well over two million. America's fascination with the automobile made a tremendous impact on the laying of new roads and the siting of resources within a property. In addition, the trend caused the manipulation of traditional styles and forms as the garage struggled to be architecturally compatible and non-intrusive to existing neighborhoods.

By the 1920s, the main dwelling house and the garage were being erected simultaneously. Traditionally, garages of this period mimicked the architectural style and detailing exhibited on the dwelling. This was particularly true in regard to building materials, roof form, and building plan. One illustration of this harmony is seen at 811 South 26th Place (000-1522). The main dwelling and garage, both erected in 1941, are similar in material and form..




Figure 19: House and Garage, 811 South 26th Place (000-1522)

Another good example of the architectural style and form of the main dwelling dictating that of the garage can be seen at 2411 South Inge Street (000-1507). The Tudor Revival-style influences include the five-course Flemish bonding, extremely steep-pitched front gable roof, boxed cornice with returns, and multi-light wood doors with vertical panels. An overwhelming number of the garages retain their original entry doors, either folding wood and glass double- or triple-leaf doors or paneled roll-up doors.




Figure 20: Garage, 2411 South Inge Street (000-1507)




Figure 21: Garage, 1060 South 26th Road (000-1302)

Phase II Architectural Survey Report of Arlington County, Virginia Traceries, 1997 Page 38

The attached garage was a prevalent feature during the latter part of the 1930s and early 1940s for the larger, more imposing dwellings. The garage, which traditionally had a utilitarian function, was being reevaluated as a usable auxiliary space. The garage at 1060 South 26th Road (000-1302) displays this new trend with a balustraded roof that serves as a sun deck accessible from the second story of the main dwelling.

The imposing dwelling at 1030 South 26th Road (000-1552) is an excellent illustration of the non-intrusive garage that was attached to the main dwelling. Constructed in 1941, the Colonial Revival-style dwelling exhibits the traditional three-part plan of the early 19th century with flanking dependencies. The garage inconspicuously took the place of the western dependency, being symmetrically balanced by the sun-room on the east.




Figure 22: House, 1030 South 26th Road (000-1552)

Within the more modest neighborhoods, the properties generally were not improved by the construction of garages, forcing the automobile to be parked on the street at the front of the house. Typically in more prominent neighborhoods such as Arlington Ridge, nearly all of the properties were interrupted by curb cuts and driveways. The exception to this, noted during the Phase I survey, was found along the highly traveled Arlington Ridge Road.

ARLINGTON COUNTY SURVEY: DOMESTIC THEME REPORT

=	ದ್ಲ	Z A			88	82	للنبة	RESOURCE(S)
000-1263 000-1264 000-1265	HOUS &	4222 4252 8552	Oakcrest Road, Oakcrest Road, Oakcrest Road,	South South South		S. Oakcrest Road S. Oakcrest Road S. Oakcrest Road		N N N N N N N N N N N N N N N N N N N
000-1266	House	1227	Oakcrest Road,	South	1227	S. Oakcrest Road	ကတင်	Single Dwelling
000-1267	House,	22	Oakcrest Road,	South	1221	S. Oakcrest Road	ကတင်	Single Dwelling
000-1268	House,	1217	Oakcrest Road,	South	1217	S. Oakcrest Road	7 M 1	Single Dwelling
000-1269	House,	1209	Oakcrest Road,	South	1209	S. Oakcrest Road	rms	Single Dwelling
000-1270	House,	2410	Lynn Střeet, S	outh	2410	S. Lynn Street	r co s	Single Dwelling
000-1271	House,	2501	Fort Scott Dri	Φ >	2501	Fort Scott Drive	ကတ္ဝ	Single Dwelling
000-1272	House,	2430	Fort Scott Dri	Q >>	2430	Fort Scott Drive	1 M 5	Single Dwelling
000-1273 000-1274	House, House,	2 2 2 2 2	Fort Scott Driv Oakcrest Road,	ve South	24 22 22 22	Fort Scott Drive S. Oakcrest Road	, Q, Q, Q	Single Dwelling Single Dwelling
000-1275 000-1276 000-1277	House, House, House,	2222 2422 71122 7110	Fort Scott Dri Fort Scott Dri Fort Scott Dri	0 0 0 > > >	222 222 202 203	Fort Scott Drive Fort Scott Drive Fort Scott Drive		Single Dwelling Single Dwelling Single Dwelling
000-1278	House,	2409	Fort Scott Dri	₩ >-	2409	Fort Scott Drive	* (M) <	Single Dwelling
000-1279	House.	230	Fort Scott Dri	o >	2301	Fort Scott Drive	t m t	Single Dwelling
000-1280	House,	23.15	Fort Scott Dri	a >	2315	Fort Scott Drive	r M S	Single Dwelling
000-1281	House,	2400	Fort Scott Driv	യ >	2400	Fort Scott Drive	rma	Single Dwelling
000-1282	House,	2316	Fort Scutt Dri	a) >>	2316	Fort Scott Drive	ကြက္	Single Owelling
000-1283	House,	2406	Fort Scott Dri	a >	2406	Fort Scott Drive	r (2) a	Single Dwelling
000-1284	House,	2322	Fort Scutt Dri	a >	2322	Fort Scott Drive	ကက္က	Single Dwelling
000-1285	House,	2401	Lynn Street, S	South	2401	S. Lynn Street	1000	Single Dwelling
000-1285	House,	2402	Fort Scott Dri	a) ≫	2402	Fort Scott Drive	rond	Single Dwelling
000-1287 000-1288	House.	222222222	Fort Scott Dri Fort Scott Dri	0 Q > >	223	Fort Scott Drive Fort Scott Drive	1 4 6 0 0 0 0 0 0 0 0 0 0 0 0 0 0 0 0 0 0	Single Dwelling Single Dwelling
000-1289	House,	013	26th Street, S	outh	e e	S. 26th Street	rma	Single Dwelling
000-1290	House	2506	Fort Scott Dri	۸e	2506	Fort Scott Drive	ಗಣ್ಣ	Single Dwelling
000-1291	House,	1016	26th Street, S	South	900	S. 26th Street	ကြောင်	Single Dwelling
000-1292	House,	ς Σ	Fort Scott Drive	eu ≯	22 23 23	Fort Scott Dnive	. W Q	Single Dwelling

Page No. 2

ARLINGTON COUNTY SURVEY: DOMESTIC THEME REPORT

ARLINGTON CO	NNIA 208AEA: DOWE2110 TURUE VELOUT		DATE RESOURCE(S)
VOHR ID #	PROPERTY NAME	ADDRESS	
000-1293	House, 1027 26th Street, South	IOS/ 2. Socii acreer	1942
000-1294	House, 1009 26th Street, South	1009 S. 26th Street	1936- Single Dwelling 1942
000-1295	House, 1053 26th Street, South	1053 S. 26th Street	1936- Single Dwelling 1942
000-1296	House, 1049 26th Street, South	1049 S. 26th Street	1936 - Single Dwelling 1942
000-1297	House, 1039 26th Street, South	1039 S. 26th Street	1936 - Single Dwelling 1942
000-1298	House, 1045 26th Street, South	1045 S. 26th Street	1936 - Single Dwelling 1942
000-1299	House, 1030 26th Street, South	1030 S. 26th Street	1936 - Single Dwelling 1942
000-1300	House, 1035 26th Street, South	1035 S. 26th Street	1939- Single Dwelling 1940
000-1301 000-1302	House, 1006 26th Street, South House, 1060 26th Road, South	1006 S. 26th Street 1060 S. 26th Road	1937 Single Dwelling 1936- Single Dwelling 1942
000-1303	House, 2620 Fort Scott Drive	2620 Fort Scott Drive	1936- Single Dwelling 1942
000-1304	House, 1057 26th Road, South	1057 S. 26th Road	1936- Single Dwelling 1942
000-1305	House, 1200 26th Street, South	1200 S. 26th Street	1936- Single Dwelling 1942
000-1306	House, 1201 26th Street, South	1201 S. 26th Street	1936- Single Dwelling 1942
000-1307	House, 1212 26th Street, South	1212 S. 26th Street	1936- Single Owelling 1942
000-1308	House, 1211 26th Street, South	1211 S. 26th Street	1936 - Single Dwelling 1942
000-1309	House, 710 18th Street, South	710 S. 18th Street	1936- Single Dwelling 1942
000-1310	House, 1211 25th Street, South	1211 S. 25th Street	1936- Single Dwelling 1942
000-1311	House, 724 18th Street, South	724 S. 18th Street	1936- Single Dwelling 1942
000-1312	House, 614 18th Street, South	614 S. 18th Street	1936- Single Dwelling 1942
000-1313	House, 1004 18th Street, South	1004 S. 18th Street	1936 - Single Dwelling 1942
000-1314	House, 732 18th Street, South	732 S. 18th Street	1936 - Single Dwelling 1942
000-1315	House, 1027 19th Street, South	1027 S. 19th Street	1936- Single Owelling 1942
000-1316	House, 736 18th Street, South	736 S. 18th Street	1936 - Single Dwelling 1942
000-1317	House, 1940 Lynn Street, South	1940 S. Lynn Street	1936 - Single Dwelling 1942
000-1318	House, 1008 18th Street, South	1008 S. 18th Street	1936- Single Dwelling 1942
000-1319	House, 1038 20th Street, South	1038 S. 20th Street	1936- Single Dwelling 1942
000-1320	House, 1120 19th Street, South	1120 S. 19th Street	1940- Single Dwelling

Page No. 3

ARLINGTON COUNTY SURVEY: DOMESTIC THEME REPORT

VOHR ID #	PROPERTY NAME	ADDRESS)	DATE RESOURCE(S)
***********	PROPERTY NAME			
000-1321	House, 1004 20th Street, South	-	5. 20th Street	1936- Single Dwelling 1942
000-1322	House, 1818 Lynn Street, South	1818	S. Lynn Street	1936 - Single Owelling 1942
000-1323	House, 927 20th Street, South	927	S. 20th Street	1936 - Single Dwelling 1942
000-1324 000-1325	House, 1616 Lynn Street, South Twin Owelling, 836-838 20th Street, South	836	S. Lynn Street S. 20th Street	1938 Single Dwelling 1938 Multiple dwelling
000-1326	House, 1016 20th Street, South	1016	S. 20th Street	1936- Single Dwelling 1942
000-1327	Sunnydale Farm *	822	S. 20th Street	1840- Single Dwelling 1860
000-1328	House, 2001 Joyce Street, South	2001	S. Joyce Street	1936- Single Dwelling 1942
000-1330 000-1331	House, 928 20th Street, South House, 624 20th Street, South	928 624	S. 20th Street S. 20th Street	1942 Single Dwelling 1936- Single Dwelling 1942
000-1332	Twin Dwelling, 832-834 20th Street,	, 832	S. 20th Street	1938 Multiple dwelling
000-1333	South House, 612 20th Street, South	612	S. 20th Street	1936- Single Dwelling 1942
000-1334	House, 830 20th Street, South	830	S. 20th Street	1936- Single Dwelling 1942
000-1335	House, 606 19th Street, South	606	S. 19th Street	1936- Single Dwelling 1942
000-1336	Twin Dwelling, 813-815 20th Street	, 813	S. 20th Street	1936- Multiple 1942 dwelling
000-1337	South House, 626 19th Street, South	626	S. 19th Street	1920- Single Dwelling 1930
000-1338	House, 724 20th Street, South	724	S. 20th Street	1936- Single Dwelling 1942
000-1339	House, 809 19th Street, South	809	S. 19th Street	1936 - Single Dwelling 1942
000-1340	House, 718 20th Street, South	718	S. 20th Street	1936 - Single Dwelling 1942
000-1341	House, 629 21st Street, South	629	S. 21st Street	1936 - Single Dwelling 1942
000-1342	House, 619 20th Street, South	619	S. 20th Street	1936 - Single Dwelling 1942
000-1342	House, 2000 Grant Street, South	2000	S. Grant Street	1936 - Single Dwelling 1942
000-1344	House, 606 20th Street, South	606	S. 20th Street	1936- Single Dwelling 1942
	House, 709 21st Street, South	709	S. 21st Street	1936– Single Dwelling
000-1345	House, 2815 Arlington Ridge Road,	2815	S. Arlington Ridg	1942 e 1936- Single Dwelling
000-1346	South House, 916 21st Street, South	Road 916	S. 21st Street	1942 1936- Single Dwelling
000-1347	House, 722 19th Street, South	722	S. 19th Street	1942 1936 - Single Dwelling
000-1348		928	S. 21st Street	1942 1936– Single Dwelling
000-1349	House, 928 21st Street, South	ميو سد مي		

Page No. 4

ARLINGTON COUNTY SURVEY: DOMESTIC THEME REPORT

VOHR ID #	PROPERTY NAME	ADDRESS		RESOURCE(S)
***			1942	~ · 3
000-1350	House, 717 19th Street, South	717 S. 19th Street	1942	Single Dwelling
000-1351	House, 935 21st Street, South	935 S. 21st Street	1936- : 1942	Single Dwelling
000-1352	House, 715 20th Street, South	715 S. 20th Street	1936- : 1942	Single Dwelling
000-1353	House, 2108 Joyce Street, South	2108 S. Joyce Street	1940- 1 1944	Single Dwelling
000-1354	House, 637 21st Street, South	637 S. 21st Street	1936 - 3 1942	Single Dwelling
000-1355	House, 2110 Joyce Street, South	2110 S. Joyce Street	1940- 1 1944	Single Dwelling
000-1356	House, 643 21st Street, South	643 S. 21st Street	1942	Single Dwelling
000-1357	House, 2116 Joyce Street, South	2116 S. Joyce Street	1940- 1944	Single Dwelling
000-1358	House, 835 21st Street, South	835 S. 21st Street	1936- 1942	Single Dwelling
000-1359 000-1360	House, 2202 Joyce Street, South House, 912 21st Street, South	2202 S. Joyce Street 912 S. 21st Street		Single Owelling Single Owelling
	House, 937 17th Street, South	937 S. 17th Street	1942 1942-	Single Owelling
000-1361	•		1946	Single Dwelling
000-1362	House, 921 21st Street, South	921 S. 21st Street	1942	<u>-</u>
000-1363	House, 923 17th Street, South	923 S. 17th Street	1946	Single Dwelling
000-1364	House, 932 21st Street, South	932 S. 21st Street	1936- 1942	Single Dwelling
000-1365	House, 915 17th Street, South House, 2100 Joyce Street, South	915 S. 17th Street 2100 S. Joyce Street		Single Dwelling Single Dwelling
000-1366	House, 907 17th Street, South	907 S. 17th Street	1944 1942 -	Single Dwelling
000-1367	House, 2104 Joyce Street, South	2104 S. Joyce Street	1946	Single Dwelling
000-1368			1944	Single Dwelling
000 - 1369	House, 900 17th Street, South	•	1946	~
000-1370	House, 2114 Joyce Street, South	2114 S. Joyce Street	1944	Single Dwelling
000-1371	House, 918 17th Street, South	918 S. 17th Street	1942- 1946	Single Dwelling
000-1372	House, 931 17th Street, South	931 S. 17th Street	1942- 1946	Single Dwelling
000-1373	House, 926 17th Street, South	926 S. 17th Street	1942- 1946	Single Owelling
000-1374	House, 927 17th Street, South	927 S. 17th Street	1946	Single Owelling
000-1375	House, 936 17th Street, South	936 S. 17th Street	1942 - 1946	Single Dwelling
000-1376	House, 919 17th Street, South	919 S. 17th Street		Single Dwelling
000-1377	House, 1806 Hayes Street, South	1806 S. Hayes Street		Single Dwelling

Page No. 5

ARLINGTON COUNTY SURVEY: DOMESTIC THEME REPORT

VOHR ID #	PROPERTY NAME	ADDRES			DATE	RESOURCE(S)
******	**************************************				1936	
000-1378	House, 911 17th Street, South	911	S. 171	ch Street	1946	Single Dwelling
000-1379	House, 1906 Ives Street, South	1906	S. Ive	es Street	1936- 1942	Single Dwelling
000-1380	House, 901 17th Street, South	901	S. 17	th Street	1942- 1946	Single Dwelling
000-1381	House, 2308 Fern Street, South	2308	S. Fe	rn Street	1935	Single Dwelling
000-1382	House, 906 17th Street, South	906	S. 17	th Street	1946	Single Owelling
000-1383	House, 2306 Eads Street, South	2306	S. Ea	ds Street	1942	Single Dwelling
000-1384	House, 910 17th Street, South	910	S. 17	th Street	1946	Single Dwelling
000-1385	House, 628 22nd Street, South	628	S. 22	nd Street	1942	- Single Owelling
000-1386	House, 922 17th Street, South	922	S. 17	th Street	1946	- Single Dwelling
000-1387	Apartment Building, 702 22nd	702	S. 22	nd Street	1942	- Multiple dwelling
000-1388	Street, South House, 930 17th Street, South	930	S. 17	th Street	1946	- Single Dwelling
000-1389	Apartment Building, 710 22nd	710	S. 22	nd Street	1942	- Multiple dwelling
000-1390	Street, South House, 810 18th Street, South	810	S. 18	ith Street	1946	- Single Dwelling
000-1391	House, 2205 Fern Street, South	2205	S. Fe	ern Street	1942	- Single Dwelling
000-1392	Realty Company House, 2321 Fern Street, South	2321	S. Fe	ern Street	1942	
000-1393	House, 936 21st Street, South	936	S. 21	lst Street	1942	- Single Dwelling
000-1394	House, 616 22nd Street, South	616	S. 22	2nd Street	1942	- Single Dwelling
000-1395 000-1396	House, 2311 Inge Street, South House, 624 22nd Street, South	2311 624	S. 11 S. 27	nge Street 2nd Street	1942	<pre>Single Dwelling </pre>
000-1397	House, 1315 20th Street, South	1315	S. 2	Oth Street	1942	<pre>5- Single Owelling !</pre>
000-1398	House, 636 22nd Street, South	636	S. 2	2nd Street	1942	
000-1399	House, 1318 20th Street, South	1318	S. 2	Oth Street	1942	5- Single Dwelling 2
000-1400	House, 2206 Grant Street, South	2206	S. G	rant Street	1936 1942	5- Single Dwelling 2
000-1401 000-1402	House, 1400 20th Street, South House, 2201 Fern Street, South	1400 2201		Oth Street ern Street	194	5- Single Dwelling 2
000-1403	House, 1407 21st Street, South	1407	S. 2	lst Street	194	6- Single Dwelling 2
000-1404	House, 2204 Joyce Street, South	2204	S. J	oyce Street	193 194	6- Single Dwelling 2
000-1405	House, 1400 21st Street, South	1400	S. 2	lst Street	194	

Page No. 6
ARLINGTON COUNTY SURVEY: DOMESTIC THEME REPORT

VOHR ID #	PROPERTY NAME	ADDRESS	DATE RESOURCE(S)
000-1406	House, 1001 23rd Street, South	1001 S. 23rd Street	1936- Single Owelling 1942
000-1407	House, 1318 21st Street, South	1318 S. 21st Street	1936- Single Dwelling 1942
000-1408	House, 1323 20th Street, South	1323 S. 20th Street	1936 - Single Dwelling 1942
000-1409	House, 1312 22nd Street, South	1312 S. 22nd Street	1925- Single Dwelling 1936
000-1410	House, 1314 20th Street, South	1314 S. 20th Street	1930 - Single Dwelling 1936
000-1411	House, 1715 Army-Navy Drive	1715 Army-Navy Drive	1936 - Single Dwelling 1942 ·
000-1412	House, 1322 20th Street, South	1322 S. 20th Street	1936- Single Dwelling 1942
000-1413	House, 1811 Army-Navy Drive	1811 Army-Navy Drive	1936- Single Dwelling 1942
000-1414	House, 1313 21st Street, South	1313 S. 21st Street	1936- Single Owelling 1942
000-1415	House, 1908 Arlington Ridge Road, South	1908 S. Arlington Ridge Road	1920- Single Dwelling 1935
000-1416	House, 1411 21st Street, South	1411 S. 21st Street	1936- Single Dwelling 1942
000-1417	House, 1922 Arlington Ridge Road, South	1922 S. Arlington Ridge Road	1922 Single Dwelling
000-1418	House, 1406 21st Street, South	1406 S. 21st Street	1936- Single Dwelling 1942
000-1419	House, 1806 Arlington Ridge Road, South	1806 S. Arlington Ridge Road	1920- Single Dwelling 1936 1936- Single Dwelling
000-1420	House, 1314 21st Street, South	1314 S. 21st Street	1942 1936- Single Dwelling
000-1421	House, 1722 Arlington Ridge Road, South	1722 S. Arlington Ridge Road 1313 S. 22nd Street	1942 1936- Single Dwelling
000-1422	House, 1313 22nd Street, South		1942 1936- Single Dwelling
000-1423	House, 1714 Arlington Ridge Road, South	1714 S. Arlington Ridge Road 1709 Army-Navy Drive	1942 1939 Single Dwelling
000-1424 000-1425	House, 1709 Army-Navy Drive House, 1618 Arlington Ridge Road,	1618 S. Arlington Ridge	1926- Single Dwelling 1936
000-1426	South House, 1805 Army-Navy Drive	Road 1805 Army-Navy Drive	1936- Single Dwelling 1942
000-1427	House, 1706 Arlington Ridge Road, South	1706 S. Arlington Ridge Road	1936- Single Dwelling 1942
000-1428	House, 1826 Arlington Ridge Road, South	1826 S. Arlington Ridge Road	1925- Single Dwelling 1936
000-1429	House, 1608 Arlington Ridge Road, South	1608 S. Arlington Ridge Road	1925- Single Dwelling 1936
000-1430	House, 1914 Arlington Ridge Road, South	1914 S. Arlington Ridge Road	1925- Single Dwelling 1936
000-1431	House, 1607 Arlington Ridge Road, South	1607 S. Arlington Ridge Road	1936- Single Dwelling 1942
000-1432	House, 1611 Army-Navy Drive	1611 Army-Navy Orive	1936 - Single Dwelling 1942
000-1433	House, 1800 Lynn Street, South	1800 S. Lynn Street	1925 - Single Dwelling

Page No. 7

VOHR ID #	PROPERTY NAME	ADDRESS	DATE RESOURCE(S)
22 22 22 22 22 23 23 24 22 22			1935
000-1434	House, 1707 Arlington Ridge Road, South	1707 S. Arlington Ridge Road	1942 Single Dwelling
000-1435 000-1436	Wythe House House, 1604 Lynn Street, South	1325 S. 23rd Street 1604 S. Lynn Street	1936 Single Dwelling 1936- Single Dwelling 1942
000-1437 000-1438 000-1439 000-1440	House, 1312 23rd Street, South House, 1315 23rd Street, South House, 2312 Nash Street, South House, 1308 23rd Stweet, South	1312 S. 23rd Street 1315 S. 23rd Street 2312 S. Nash Street 1308 S. 23rd Street	1933 Single Dwelling 1936 Single Dwelling 1937 Single Dwelling 1925- Single Dwelling
000-1441 000-1442	House, 2328 Nash Street, South House, 2308 Nash Street, South	2328 S. Nash Street 2308 S. Nash Street	1936 1936 Single Dwelling 1936- Single Dwelling 1942
000-1443	House, 2019 Arlington Ridge Road,	2019 S. Arlington Ridge Road	1936- Single Dwelling 1942
000-1444 000-1445	South House, 2318 Nash Street, South House, 2310 Arlington Ridge Road,	2318 S. Nash Street 2310 S. Arlington Ridge Road	1936 Single Dwelling 1925- Single Dwelling 1936
000-1446 000-1447	South House, 2336 Nash Street, South House, 2346 Nash Street, South	2336 S. Nash Street 2346 S. Nash Street	1938 Single Dwelling 1936- Single Dwelling 1942
000-1448	House, 1409 24th Street, South	1409 S. 24th Street	1936- Single Dwelling 1942
000-1449	House, 2350 Nash Street, South	2350 S. Nash Street	1936- Single Dwelling 1942
000-1450	House, 2347 Nash Street, South	2347 S. Nash Street	1936- Single Dwelling 1942
000-1451	House, 2353 Nash Street, South	2353 S. Nash Street	1936- Single Dwelling 1942
000-1452 000-1453	House, 2343 Nash Street, South House, 2339 Nash Street, South	2343 S. Nash Street 2339 S. Nash Street	1940 Single Dwelling 1938- Single Dwelling 1939
000-1454 000-1455 000-1456 000-1457 000-1458	House, 2327 Nash Street, South House, 2333 Nash Street, South House, 1307 24th Street, South House, 2315 Nash Street, South House, 2012 Arlington Ridge Road,	2327 S. Nash Street 2333 S. Nash Street 1307 S. 24th Street 2315 S. Nash Street 2012 S. Arlington Ridge	1937 Single Dwelling 1937 Single Dwelling 1938 Single Dwelling 1939 Single Dwelling 1930- Single Dwelling 1936
000-1459	South House, 2316 Arlington Ridge Road,	Road 2316 S. Arlington Ridge Road	
000-1460	South House, 2300 Arlington Ridge Road, South	2300 S. Arlington Ridge Road	1925- Single Dwelling 1936
000-1461 000-1462	House, 2330 Meade Street, South House, 2322 Arlington Ridge Road, South	2330 S. Meade Street 2322 S. Arlington Ridge Road	
000-1463	House, 2334 Meade Street, South	2334 S. Meade Street	1925- Single Dwelling 1936
000-1464 000-1465 000-1466 000-1467 000-1468	House, 2326 Meade Street, South House, 2346 Meade Street, South House, 2338 Meade Street, South House, 1300 24th Street, South House, 2342 Meade Street, South	2326 S. Meade Street 2346 S. Meade Street 2338 S. Meade Street 1300 S. 24th Street 2342 S. Meade Street	1935 Single Dwelling 1935 Single Dwelling 1935 Single Dwelling 1941 Single Dwelling 1930- Single Dwelling 1936

ARLINGTON COUNTY SURVEY: DOMESTIC THEME REPORT

SOURCE(S)		ngle Dwelling ngle Dwelling	ngle Dwelling	ngle Dwelling	ngle Dwelling	ngle Dwelling	ngle Owelling	ngle Owelling	ngle Dwelling	ngle Dwelling	ngle Dwelling	ngle Owelling	ngle Owelling	ngle Dwelling	ngle Dwelling ngle Dwelling	ngle Dwelling	ngle Dwelling	ngle Dwelling	ngle Dwelling	ngle Dwelling	ngle Dwelling	ngle Dwelling	ngle Dwelling	ngle Dwelling	*
DATE RES			22. 22. 23.	330° S		336° Si	20: 20: 20: 20:	936- Si	20° S	030° 20° 20°	 2002 2004 2004	000 200 200 200 200 200 200 200 200 200	939: 20:03:03:03:03:03:03:03:03:03:03:03:03:03	1936- Sin	936 936 836 837	936- Si	030 200 030	940- 940- 21	936- 036- 037-	930-075 030-075	936- 836- 8	936- Si	936- 936- 01	Ś	
W 100 AW		24th Street 24th Street	22nd Street	Pierce Street	21st Street	21st Street	21st Street	21st Street	21st Street	21st Street	21st Street	21st Street	Inge Street	Inge Street	June Street June Street	23rd Road	Joyce Street	26th Street	Joyce Street	Joyce Street	Joyce Street	Joyce Street	26th Street	26th Street	
S	ကြတ်တ်တ်တ်တ်	တ် ဟ	vi	'n	vi	ŵ	i	i	Š	ś	o'i	ú	'n	ŝ	и́и́	ŵ	Š	i	i	ŵ	vi	vi	'n	vi	
8		98	1404	2305	200	50	1013	200	1009	5	1022	80	2308	2306	222	,	2326	1005	2320	2321	2401	2405	947	3	
	Street, South Street, South Street, South Street, South Street, South Street, South	et, South et, South	et, South	treet, South	et, South	et, South	et, South	et, South	et, South	et, South	et, South	et, South	et, South	et, South	et, South et, South	, South	eet, South	et, South	reet, South	eet, South	eet, South	eet, South	t, South	et, South	
	#2##2# #440#4# #444#####################	24th Str 24th Str	22nd Stree	Pierce S	21st Streed	21st Stre	21st Stre	21st Stree	21st Stre	21st Stree	21st Stree	21st Stre	Inge Stre	Inge Stre	June Stre June Stre	23rd Road	Joyce Str	26th Stree	Joyce St	Joyce Str	Jayce Stre	Joyce Stre	26th Street	26th Stree	
	2 2 2 2 2 2 2 2 2 2 2 2 2 2 2 2 2 2 2	300	1404	2305	103	50	1017	1015	5001		1022	000	2308	2306	2313	,(,(,(2326	1005	2320	2321	2401	2405	947	Q	
808		House,	House,	House,	House,	House,	House	House,	House,	House,	House,	House,	House,	House,	House,	House,	House,	House,	House,	House,	House,	House,	House	House,	
<u></u>	000 000 000 1470 000 1472 1473 1473 1473 1473	000-1475 000-1476	000-1477	000-1478	000-1479	000-1480	000-1481	000-1482	000-1483	000-1484	000-1485	000-1486	000-1487	000-1488	000-1489 000-1490	000-1491	000-1492	000-1493	000-1494	000-1495	000-1496	000-1497	000-1498	000-1499	

Page No. 9
ARLINGTON COUNTY SURVEY: DOMESTIC THEME REPORT

VOHR ID #	PROPERTY NAME	ADDRESS		JRCE(S)
000-1500 000-1501 000-1502 000-1503	House, 939 26th Street, South House, 935 26th Street, South House, 942 26th Street, South House, 2410 Inge Street, South	939 S. 26th Street 935 S. 26th Street 942 S. 26th Street 2410 S. Inge Street	1940 Sing 1940 Sing 1938 Sing	le Dwelling le Dwelling le Dwelling le Dwelling
000-1504	House, 2324 Inge Street, South	2324 S. Inge Street		le Dwelling
000-1505	House, 2404 Inge Street, South	2404 S. Inge Street		le Dwelling
000-1506	House, 2409 Inge Street, South	2409 S. Inge Street	1936- Sing 1942	le Dwelling
000-1507	House, 2411 Inge Street, South	2411 S. Inge Street	1936- Sing 1942	le Dwelling
000-1508	House, 2323 Inge Street, South	2323 S. Inge Street	1936- Sing 1942	le Dwelling
000-1509	House, 2327 Inge Street, South	2327 S. Inge Street		le Dwelling
000-1510	House, 2404 Ives Street, South	2404 S. Ives Street	1936- Sing 1942	le Dwelling
000-1511	House, 2410 Ives Street, South	2410 S. Ives Street		le Dwelling
000-1512	House, 2414 Ives Street, South	2414 S. Ives Street		le Dwelling
000-1513	House, 2418 Ives Street, South	2418 S. Ives Street		le Dwelling
000-1514	House, 918 26th Place, South	918 S. 26th Place		le Owelling
000-1515	House, 920 26th Place, South	920 S. 26th Place		le Dwelling
000-1516 000-1517	House, 912 26th Place, South House, 914 26th Place, South	912 S. 26th Place 914 S. 26th Place	1941 Sing	le Dwelling le Dwelling
000-1518	House, 907 26th Place, South	907 S. 26th Place	1940- Sing 1942	le Owellinģ
000-1519	House, 911 26th Place, South	911 S. 26th Place		le Dwelling
000-1520	House, 901 26th Place, South	901 S. 26th Place		le Dwelling
000-1521	House, 823 26th Place, South	823 S. 26th Place		ple Dwelling
000-1522 000-1523	House, 811 26th Place, South House, 817 26th Place, South	811 S. 26th Place 817 S. 26th Place	1941 Sing	ple Dwelling ple Dwelling
000-1524 000-1525	House, 2612 Hayes Street, South House, 2600 Hayes Street, South	2612 S. Hayes Street 2600 S. Hayes Street	1942 Sing	ple Dwelling ple Dwelling
000-1526	House, 822 26th Street, South	822 S. 26th Street		gle Dwelling
000-1527	House, 818 26th Street, South	818 S. 26th Street		gle Dwelling
000-1528-00	l Twin Dwelling, 521-523 26th Road,	521 S. 26th Road	1936- Mul	tiple Iling
000-1528-00	South 2 Twin Dwelling, 501-503 26th Road, South	501 S. 26th Road	1936 - Muli	

VDHR ID #	PROPERTY NAME	ADDRESS	DATE RESOURCE(S)
	Twin Dwelling, 500-502 26th Road,	500 S. 26th Road	1936- Multiple
000-1528-004	South Twin Dwelling, 520-522 26th Road,	520 S. 26th Road	1936- Multiplě
000-1529	South House, 900 26th Street, South	900 S. 26th Street	1942 dwelling 1936- Single Dwelling
000-1530	House, 2616 Fern Street, South	2616 S. Fern Street	1942 1936- Single Dwelling
000-1531-001	Twin Dwelling, 517-519 26th Road,	517 S. 26th Road	1942 1936- Multiple
000-1531-002	South Twin Dwelling, 513-515 26th Road,	513 S. 26th Road	1942 dwelling 1936- Multiple
000-1531-003	South Twin Dwelling, 509-511 26th Road,	509 S. 26th Road	1942 dwelling 1936- Multiple
000-1531-004	South Twin Dwelling, 505-507 26th Road,	505 S. 26th Road	1942 dwelling 1936- Multiple
000-1531-005	South Twin Dwelling, 504-506 26th Road,	504 S. 26th Road	1942 dwelling 1936- Multiple
000-1531-006	South Twin Dwelling, 508-510 26th Road,	508 S. 26th Road	1942 dwelling 1936- Multiple
000-1531-007	South Twin Dwelling, 512-514 26th Road,	512 S. 26th Road	1942 dwelling 1936- Multiple
000-1531-008	South Twin Dwelling, 516-518 26th Road,	516 S. 26th Road	1942 dwelling 1936- Multiple
000-1532	South House, 2628 Fern Street, South	2628 S. Fern Street	1942 dwelling 1936- Single Dwelling
000-1533	House, 2612 Fern Street, South	2612 S. Fern Street	1942 1936- Single Dwelling
000-1534	House, 632 26th Street, South	632 S. 26th Street	1942 1936 - Single Dwelling
000-1535	House, 2624 Fern Street, South	2624 S. Fern Street	1942 1936- Single Dwelling
000-1536	House, 2615 Grant Street, South	2615 S. Grant Street	1942 1936- Single Dwelling
000-1537	House, 2611 Grant Street, South	2611 S. Grant Street	1942 1944 Single Dwelling
000-1538	House, 2619 Grant Street, South	2619 S. Grant Street	1936- Single Dwelling 1942
000-1539	House, 2623 Grant Street, South	2623 S. Grant Street	1936- Single Dwelling 1942
000-1540	House, 2627 Grant Street, South	2627 S. Grant Street	1936 - Single Dwelling 1942
000-1541 000-1542	House, 2631 Grant Street, South House, 2700 Grant Street, South	2631 S. Grant Street 2700 S. Grant Street	1940 Single Dwelling 1936- Single Dwelling
000-1543	House, 721 26th Street, South	721 S. 26th Street	1942 1936- Single Dwelling
000-1544	House, 1025 26th Road, South	1025 S. 26th Road	1942 1936- Single Dwelling
000-1545	House, 126 Irving Street, South	126 S. Irving Street	1942 1920– Single Dwelling
000-1546	House, 1037 26th Road, South	1037 S. 26th Road	1935 1936– Single Dwelling
000-1547	House, 1031 26th Road, South	1031 S. 26th Road	1942 1936- Single Dwelling 1942

Page No. 11
ARLINGTON COUNTY SURVEY: DOMESTIC THEME REPORT

VOHR ID #	PROPERTY NAME	ADDRESS	DATE RESOURCE(S)
000-1548	House, 1047 26th Road, South	1047 S. 26th Road	1936- Single Dwelling 1942
000-1549	House, 1036 26th Road, South	1036 S. 26th Road	1936- Single Dwelling 1942
000-1550	House, 1044 26th Road, South	1044 S. 26th Road	1936- Single Owelling 1942
000-1551	House, 2651 Fort Scott Drive	2651 Fort Scott Drive	1936 - Single Dwelling 1942
000-1552 000-1553	House, 1030 26th Road, South House, 2639 Fort Scott Drive	1030 S. 26th Road 2639 Fort Scott Drive	1941 Single Dwelling 1936- Single Dwelling 1942
000-1554	House, 1022 26th Road, South	1022 S. 26 th Road	1936- Single Dwelling 1942
000-1555 000-1556	House, 2633 Fort Scott Drive House, 2645 Fort Scott Drive	2633 Fort Scott Drive 2645 Fort Scott Drive	1940 Single Dwelling 1936- Single Dwelling 1942
000-1557	House, 2612 Joyce Street, South	2612 S. Joyce Street	1936- Single Dwelling 1942
000-1558	House, 2630 Fort Scott Drive	2630 Fort Scott Drive	1936- Single Dwelling 1942
000-1559 000-1560	House, 2618 Joyce Street, South House, 2606 Joyce Street, South	2618 S. Joyce Street 2606 S. Joyce Street	1930 Single Dwelling 1936- Single Dwelling 1942
000-1561	House, 2619 Lynn Street, South	2619 S. Lynn Street	1936- Single Dwelling 1942
000-1562	House, 2605 Joyce Street, South	2605 S. Joyce Street	1936- Single Dwelling 1942
000-1563	House, 2615 Lynn Street, South	2615 S. Lynn Street	1936- Single Dwelling 1942
000-1564 000-1565	House, 1102 Oakcrest Road, South House, 2606 Lynn Street, South	1102 S. Oakcrest Road 2606 S. Lynn Street	1936 Single Dwelling 1936- Single Dwelling 1942
000-1566 000-1567	House, 2611 Lynn Stmeet, South House, 1215 26th Road, South	2611 S. Lynn Street 1215 S. 26th Road	1936 Single Dwelling 1936- Single Dwelling 1942
000-1568	House, 2610 Lynn Street, South	2610 S. Lynn Street	1936- Single Dwelling 1942
000-1569 000-1570	House, 1222 26th Road, South House, 2618 Lynn Street, South	1222 S. 26th Road 2618 S. Lynn Street	1937 Single Dwelling 1936- Single Dwelling 1942
000-1571	House, 2712 June Street, South	2712 S. June Street	1936- Single Dwelling 1942
000-1572	House, 1223 26th Road, South	1223 S. 26th Road	1936- Single Dwelling 1942
000-1573	House, 2700 June Street, South	2700 S. June Street	1936- Single Dwelling 1942
000-1574	House, 1218 26th Road, South	1218 S. 26th Road	1936 - Single Dwelling 1942
000-1575	House, 2701 June Street, South	2701 S. June Street	1936- Single Dwelling 1942
000-1576 000-1577	House, 2708 June Street, South House, 1019 27th Street, South	2708 S. June Street 1019 S. 27th Street	1943 Single Dwelling 1936- Single Dwelling 1942
000-1578	House, 2648 June Street, South	2648 S. June Street	1936- Single Dwelling

Page No. 12
ARLINGTON COUNTY SURVEY: DOMESTIC THEME REPORT

VOHR ID #	PROPERTY NAME	ADDRESS	DATE	RESOURCE(S)
000-1579	House, 906 26th Place, South	906 S. 26th Place	1942 9 1936-	Single Dwelling
000-1580	House, 2707 June Street, South	2707 S. June Stre		Single Owelling
000-1581	House, 808 26th Place, South	808 S. 26th Place	1936 9 1936- 1942	Single Dwelling
000-1582	House, 910 26th Place, South	910 S. 26th Place		Single Dwelling
000-1583	House, 727 26th Street, South	727 S. 26th Stre	***	Single Dwelling
000-1584	House, 820 26th Place, South	820 S. 26th Place	* * * * * * * * * * * * * * * * * * * *	Single Dwelling
000-1585	House, 1005 27th Street, South	1005 S. 27th Stre	7 7 7	Single Dwelling
000-1586	House, 811 26th Street, South	811 S. 26th Stre		Single Dwelling
000-1587	House, 2804 Joyce Street, South	2804 S. Joyce Str		Single Owelling
000-1588	House, 1009 27th Street, South	1009 S. 27th Stre		Single Dwelling
000-1589	House, 2812 Joyce Street, South	2812 S. Joyce Str	7	Single Dwelling
000-1590	House, 2704 Joyce Street, South	2704 S. Joyce Str		Single Dwelling
000-1591	House, 2816 Joyce Street, South	2816 S. Joyce Str		Single Dwelling
000-1592	House, 2808 Joyce Street, South	2808 S. Joyce Str		· Single Dwelling
000-1593	House, 2824 Joyce Street, South	2824 S. Joyce Str		- Single Dwelling
000-1594	House, 2820 Joyce Street, South	2820 S. Joyce Str	eet 1936- 1942	- Single Dwelling
000-1595	House, 2805 Joyce Street, South	2805 S. Joyce Str	eet 1936- 1942	- Single Dwelling
000-1596	House, 2823 Joyce Street, South	2823 S. Joyce Str		- Single Dwelling
000-1597	House, 927 28th Street, South	927 S. 28th Stre	et 1936- 1942	- Single Dwelling
000-1598	House, 2809 Joyce Street, South	2809 S. Joyce Str		- Single Owelling
000-1599	House, 2714 Inge Street, South	2714 S. Inge Stre		- Single Dwelling
000-1600	House, 2709 Joyce Street, South	2709 S. Joyce Str		- Single Dwelling
000-1601	House, 3101 Glebe Road, South	3101 S. Glebe Roa		- Single Dwelling
000-1602	House, 924 28th Street, South	924 S. 28th Stre		- Single Owe lling
000-1603	House, 2721 Lang Street, South	2721 S. Lang Stre		- Single Dwelling
000-1604	House, 2819 Arlington Ridge Road, South	2819 S. Arlington Road		- Single Owelling
000-1605	House, 2800 Arlington Ridge Road,	2800 S. Arlington		- Single Dwelling

VOHR ID #	PROPERTY NAME	ADDRESS		DATE	RESOURCE(S)
******	South	Road	•	1936	Cinala Buallina
000-1606	House, 2811 Arlington Ridge Road, South	Road	Arlington Ridge	1942	Single Dwelling
000-1607	House, 1116 28th Street, South	1116 S.	28th Street	1936- 1942	Single Dwelling
000-1608	House, 1110 28th Street, South	1110 S.	28th Street	1935 - 1936	Single Dwelling
000-1609	House, 1119 28th Street, South	1119 S.	28th Street		Single Dwelling
000-1610	House, 1120 28th Street, South House, 2705 Lang Street, South		28th Street Lang Street	1941	Single Dwelling Single Dwelling
000-1611	•		.	1936	*
000-1612	House, 1127 28th Street, South	1127 S.	28th Street	1935	Single Dwelling
000-1613	House, 2724 Arlington Ridge Road, South	2724 S. Road	Arlington Ridge	1925 - 1936	Single Owelling
000-1614	House, 2709 Lang Street, South		Lang Street	1936 - 1942	Single Dwelling
000-1615	House, 2721 Arlington Ridge Road,	2721 S. Road	Arlington Ridge		Single Dwelling
000-1616	House, 2728 Arlington Ridge Road,	2728 S. Road	Arlington Ridge		Single Dwelling
000-1617	South House, 2708 Arlington Ridge Road,	2708 S.	Arlington Ridge	~	Single Dwelling
000-1618	South House, 2722 Arlington Ridge Road,		Arlington Ridge		Single Dwelling
000-1619	South House, 2707 Arlington Ridge Road,		Arlington Ridge		Single Dwelling
000-1620	South House, 2712 Arlington Ridge Road,		Arlington Ridge		Single Dwelling
000-1621	South House, 3137 Glebe Road, South	Road 3137 S.	Glebe Road		Single Dwelling
000-1622	House, 2710 Arlington Ridge Road,	2710 S. Road	Arlington Ridge		Single Dwelling
000-1623	South House, 2808 Ives Street, South		Ives Street		Single Dwelling
000-1624	House, 2706 Arlington Ridge Road,	2706 S. Road	Arlington Ridge		Single Dwelling
000-1625	South House, 2815 Ives Street, South		Ives Street		Single Dwelling
000-1626	House, 3127 Glebe Road, South	3127 S.	Glebe Road		Single Dwelling
000-1627	House, 3211 Glebe Road, South	3211 S.	Glebe Road		Single Dwelling
000-1628	House, 3141 Glebe Road, South	3141 5.	Glebe Road		Single Dwelling
000-1629-001	Twin Dwelling, 3102-3104 High	3102 S.	High Street		Multiple dwelling
000-1629-002	Street, South Twin Dwelling, 3103-3105 Hill	3103 S.	Hill Street	1936-	Multiple dwelling
000-1630	Street, South House, 3207 Glebe Road, South	3207 S.	Glebe Road		Single Dwelling
000-1631	House, 3111 Grove Street, South	3111 S.	Grove Street		Single Dwelling

Page No. 14

VDHR ID #	PROPERTY NAME	ADDRESS	DATE	RESOURCE(S)
000-1632	House, 3215 Glebe Road, South	3215 S. Glebe Road		Single Dwelling
000-1633	House, 600 29th Road, South	600 S. 29th Road		Single Dwelling
000-1634-001	Twin Dwelling, 3105-3107 High	3105 S. High Street		Multiple dwelling
000-1634-002	Street, South Twin Dwelling, 3101-3103 High	3101 S. High Street		Multiple dwelling
000-1634-003	Street, South Twin Dwelling, 3109-3111 High	3109 S. High Street		Multiple dwelling
000-1634-004	Street, South • Twin Dwelling, 3110-3112 High	3110 S. High Street		Multiple dwelling
000-1635	Street, South House, 714 22nd Street, South	714 S. 22nd Street		Single Dwelling
000-1636-001	Twin Dwelling, 3114-3116 High	3114 S. High Street		Multiple dwelling
000-1636-002	Street, South Twin Dwelling, 3113-3115 High	3113 S. High Street		Multiple dwelling
000-1637	Street, South House, 539 23rd Street, South	539 S. 23rd Street		Single Dwelling
000-1638	Astrology Readings By Flora House, 3113 Grove Street, South	3113 S. Grove Street		Single Dwelling
000-1640	House, 605 29th Road, South	605 S. 29th Road		Single Dwelling
000-1647	House, 1001 Rolfe Street, South	1001 S. Rolfe Street		Single Dwelling
000-1648	House, 526 23rd Street, South	526 S. 23rd Street		Single Dwelling
000-1649	Portofino Restaurant House, 1022 Rolfe Street, South	1022 S. Rolfe Street		Single Dwelling
000-1650	House, 1014 Rolfe Street, South	1014 S. Rolfe Street		Single Dwelling
000-1651	House, 1102 Queen Street, South	1102 S. Queen Street		Single Dwelling
000-1652	House, 1026 Rolfe Street, South	1026 S. Rolfe Street		Single Dwelling
000-1653	House, 1006 Queen Street, South	1006 S. Queen Street		Single Dwelling
000-1654	House, 1716 12th Street, South	1716 S. 12th Street	1925-	Single Dwelling
000-1655	House, 1541 11th Street, South	1541 S. 11th Street		- Single Owelling
000-1656	House, 1563 11th Street, South	1563 S. 11th Street	1900 1925 - 1936	Single Dwelling
000-1657	House, 1526 llth Street, South	1526 S. 11th Street	1920- 1936	- Single Dwelling
000-1658	House, 1533 11th Street, South	1533 S. 11th Street		- Single Dwelling
000-1659	House, 1606 11th Street, South	1606 S. 11th Street		- Single Owelling
000-1660	House, 1606 12th Street, South Twin Dwelling, 1521-1523 11th	1606 S. 12th Street 1521 S. 11th Street		- Multiple dwelling
000-1661	Street, South House, 1726 Columbia Pike	1726 Columbia Pike	1930 1920 1936	- Single Dwelling

VOHR ID #	PROPERTY NAME	ADDRESS		RESOURCE(S)
000-1662	House, 1558 12th Street, South	1558 S. 12th Street		Single Dwelling
000-1663	House, 1806 Columbia Pike	1806 Columbia Pike		Single Dwelling
000-1664	House, 1624 12th Street, South	1624 S. 12th Street		Single Dwelling
000-1666	House, 1724 Columbia Pike	1724 Columbia Pike		Single Dwelling
000-1667	House, 1704 14th Street, South	1704 S. 14th Street		Single Dwelling
000-1668	House, 1829 Columbia Pike	1829 Columbia Pike		Single Dwelling
000-1669	House, 1724 14th Street, South	1724 S. 14th Street		Single Dwelling
000-1670	House, 1700 14th Street, South	1700 S. 14th Street		Single Dwelling
000-1671	House, 1719 14th Street, South	1719 S. 14th Street		Single Dwelling
000-1672	House, 1714 14th Street, South	1714 S. 14th Street		Single Dwelling
000-1673	House, 1709 14th Street, South	1709 S. 14th Street		Single Dwelling
000-1674	House, 1721 14th Street, South	1721 S. 14th Street		Single Dwelling
000-1675 000-1676	House, 912 Orme Street, South House, 1705 14th Street, South	912 S. Orme Street 1705 S. 14th Street	1935 S	Single Dwelling Single Dwelling
000-1677 000-1678 000-1679	House, 920 Oak Street, South House, 908 Orme Street, South House, 2707 11th Street, South	920 S. Oak Street 908 S. Orme Street 2707 S. 11th Street	1935 S 1935 S	Single Dwelling Single Dwelling Single Dwelling
000-1680 000-1681	House, 921 Oak Street, South House, 2614 11th Street, South	921 S. Oak Street 2614 S. 11th Street	1936 1935 S 1920- S	Single Dwelling Single Dwelling
000-1682 000-1683	House, 2615 11th Street, South House, 2617 12th Street, South	2615 S. 11th Street 2617 S. 12th Street		Single Dwelling Single Dwelling
000-1684 000-1685	House, 2610 11th Street, South House, 1203 Edgewood Street, South	2610 S. 11th Street 1203 S. Edgewood Street	1922 S	Single Dwelling Single Dwelling
000-1686 000-1687	House, 1621 12th Street, South House, 1100 Edgewood Street, South	1621 S. 12th Street 1100 S. Edgewood Street	1936 S	Single Dwelling Single Dwelling
000-1688	House, 1108 Edgewood Street, South	1108 S. Edgewood Street		Single Dwelling
000-1689	House, 1100 Cleveland Street, South	1100 S. Cleveland Street		Single Owelling
000-1691 000-1692	House, 2811 12th Street, South House, 2803 12th Street, South	2811 S. 12th Street 2803 S. 12th Street	1905 S	Single Dwelling Single Dwelling
000-1693 000-1694 000-1695 000-1696	House, 1315 Edgewood Street, South House, 2823 13th Street, South House, 2705 13th Street, South House, 1301 Edgewood Street, South	1315 S. Edgewood Street 2823 S. 13th Street 2705 S. 13th Street 1301 S. Edgewood Street	1927 S 1929 S 1925 S	Single Dwelling Single Dwelling Single Dwelling Single Dwelling

Page No. 16

VOHR ID #	PROPERTY NAME	ADDRESS	DATE RESOURCE(S)
000-1697	House, 1210 Walter Reed Drive,	1210 S. Walter Reed	1936 1895– Single Dwelling
	South	Drive	1910
000-1698	House, 2703 13th Street, South	2703 S. 13th Street	1 936 – Single Dw elling 1940
000-1699	House, 916 Ode Street, South	916 S. Ode Street	1935– Single Dwelling 1936
00-1700	House, 3007 12th Street, South	3007 S. 12th Street	1895- Single Dwelling 1910
00-1701	House, 903 Ode Street, South	903 S. Ode Street	1935- Single Dwelling 1936
30-1702 30-1703	House, 921 Ode Street, South House, 900 Ode Street, South	921 S. Ode Street 900 S. Ode Street	1935 Single Dwelling 1935– Single Dwelling 1936
00 : 704 00 - 1705	House, 909 Ode Street, South House, 906 Ode Street, South	909 S. Ode Street 906 S. Ode Street	1935 Single Dwelling 1935- Single Dwelling 1936
30-1706 30-1707	House, 901 Ode Street, South House, 917 Oak Street, South	901 S. Ode Street 917 S. Oak Street	1935 Single Dwelling 1935- Single Dwelling 1936
J00-1708 000-1709	House, 902 Ode Street, South House, 902 Oak Street, South	902 S. Ode Street 902 S. Oak Street	1935 Single Dwelling 1935- Single Dwelling 1936
000-1710 000-1711	House, 908 Oak Street, South House, 818 Oak Street, South	908 S. Oak Street 818 S. Oak Street	1935 Single Dwelling 1935- Single Dwelling 1936
000-1712 000-1713	House, 906 Oak Street, South House, 3018 12th Street, South	906 S. Oak Street 3018 S. 12th Street	1935 Single Dwelling 1895- Single Dwelling 1910
000-1714 000-1715	House, 900 Oak Street, South House, 3017 12th Street, South	900 S. Oak Street 3017 S. 12th Street	1935 Single Dwelling 1916- Single Dwelling 1917
000-1716	House, 3014 12th Street, South	3014 S. 12th Street	1895- Single Dwelling 1910
000-1717 000-1718	House, 3115 13th Street, South House, 3008 12th Street, South	3115 S. 13th Street 3008 S. 12th Street	1920 Single Dwelling 1915- Single Dwelling 1925
000-1719	House, 3127 13th Street, South	3127 S. 13th Street	1915 - Single Dwelling
000-1720	House, 3011 13th Street, South	3011 S. 13th Street	1930 1900– Single Dwelling
000-1721	House, 1107 Highland Street, South	1107 S. Highland Street	
000-1722	House, 3121 13th Street, South	3121 S. 13th Street	1935 1920- Single Dwelling
000-1723	House, 1103 Highland Street, South	1103 S. Highland Street	1930 1920- Single Dwelling 1935
000-1724	House, 1036 Highland Street, South Ethiopian Development Office	1036 S. Highland Street	1935 1920- Single Dwelling 1930
000-1725	House, 3233 13th Street, South	3233 S. 13th Street	1925- Single Dwelling 1936
000-1726	House, 3117 12th Street, South	3117 S. 12th Street	1930- Single Dwelling
000-1727	House, 3235 13th Street, South	3235 S. 13th Street	1936 1925- Single Dwelling

VOHR ID #	PROPERTY NAME	ADDRESS	DATE	RESOURCE(S)
000-1728	Miles Munson House ACRI- Arlington City Community	1212 S. Irving Street	1936	Single Dwelling
000-1729	Residences House, 3501 13th Street, South	3501 S. 13th Street		Single Dwelling
000-1730	House, 1216 Glebe Road, South	1216 S. Glebe Road		Single Dwelling
000-1731	House, 3510 13th Street, South	3510 S. 13th Street	1910 1920- 1935	Single Dwelling
000-1732	House, 3502 13th Street, South	3502 S. 13th Street		Single Dwelling
000-1733 000-1734	House, 1301 Monroe Street, South House, 1310 Glebe Road, South	1301 S. Monroe Street 1310 S. Glebe Road	1930 1915 1930- 1936	Single Dwelling Single Dwelling
000-1735 000-1736	House, 1305 Monroe Street, South House, 1216 Monroe Street, South	1305 S. Monroe Street 1216 S. Monroe Street	1915 1920- 1930	Single Owelling Single Owelling
000-1737	House, 1122 Monroe Street, South	1122 S. Monroe Street		Single Dwelling
000-1738 000-1739	House, 1210 Monroe Street, South House, 3701 13th Street, South	1210 S. Monroe Street 3701 S. 13th Street	1935 1920 - 1935	Single Dwelling Single Dwelling
000-1740	House, 1110 Monroe Street, South	1110 S. Monroe Street		Single Dwelling
000-1741	House, 3706 14th Street, South	3706 S. 14th Street		Single Dwelling
000-1742 0 00-1743	House, 3713 13th Street, South House, 3742 14th Street, South	3713 S. 13th Street 3742 S. 14th Street	1929	Single Dwelling Single Dwelling
000-1744	House, 3614 14th Street, South	3614 S. 14th Street		Single Dwelling
000-1745	House, 3801 14th Street, South	3801 S. 14th Street		Single Dwelling
000-1746	House, 3712 14th Street, South	3712 S. 14th Street		Single Dwelling
000-1747	House, 3701 14th Street, South	3701 S. 14th Street		Single Dwelling
000-1748 000-1749	House, 3815 14th Street, South House, 1418 Nelson Street, South	3815 S. 14th Street 1418 S. Nelson Street	1915	Single Dwelling Single Dwelling
000-1750	House, 3725 14th Street, South	3725 S. 14th Street		Single Dwelling
000-1751 000-1752	House, 1500 Nelson Street, South House, 3721 14th Street, South	1500 S. Nelson Street 3721 S. 14th Street	1922	Single Dwelling Single Dwelling
000-1753	House, 3500 16th Street, South	3500 S. 16th Street		Single Dwelling
000-1754	House, 1417 Nelson Street, South	1417 S. Nelson Street		Single Dwelling
000-1755 000-1756	House, 3506 16th Street, South House, 3507 16th Street, South	3506 S. 16th Street 3507 S. 16th Street	1918	Single Dwelling Single Dwelling
000-1758	House, 3511 16th Street, South	351 1 S. 16th Street		Single Dwelling

Page No. 18
ARLINGTON COUNTY SURVEY: DOMESTIC THEME REPORT

VOHR ID #	PROPERTY NAME	ADDRESS	DATE RESOURCE(S)	
000-1759	House, 3535 l6th Street, South	3535 S. 16th Street	1930 1885- Single Dwellir	
000-1760	House, 3517 16th Street, South	3517 S. 16th Street	1900 1920- Single Owellir 1930	19
000-1761 000-1762	House, 1619 16th Street, South House, 3516 16th Street, South	1619 S. 16th Street 3516 S. 16th Street	1920 Single Dwellir 1930- Single Dwellir 1936	
000-1763	House, 1704 Monroe Street, South	1704 S. Monroe Street	1920- Single Dwellir 1935)G
000-1764	House, 3532 16th Street, South	35 32 S. 16th Street	1920- Single Dwellir 1935	ng
000-1765	Kollmeyer-Corbett House	1708 S. Lincoln Street	1850- Overseer's 1860 House	
000-1766	House, 1616 Monroe Street, South	1616 S. Monroe Street	1920 - Single Dwellir 1935	ng
000-1767	House, 3606 16th Street, South	3606 S. 16th Street	1920 - Single Dwellir 1935	19
000-1768	House, 1710 Monroe Street, South	1710 S. Monroe Street	1925- Single Dwellir 1936	19
000-1769	House, 3616 16th Street, South	3616 S. 16th Street	1934 Single Dwellin	
000-1770	House, 3525 17th Street, South	3525 S. 17th Street	1927 Single Dwellir	
000-1771	House, 3723 16th Street, South	3723 S. 16th Street	1920- Single Dwellir 1935	•
000-1772	House, 3621 16th Street, South	3621 S. 16th Street	1900- Single Dwellir 1915	•
000-1773	House, 3706 16th Street, South	3706 S. 16th Street	1920- Single Dwellir 1936	-
000-1774	House, 3718 16th Street, South	3718 S. 16th Street	1920- Single Dwellir 1930	
000-1775	House, 3800 16th Street, South	3800 S. 16th Street	1920- Single Dwellir 1936	,
000-1776	House, 3722 16th Street, South	3722 S. 16th Street	1920- Single Dwellir 1935	-
000-1777	House, 3818 16th Street, South	3818 S. 16th Street	1920- Single Dwellir 1936	~
000-1778	House, 3806 16th Street, South	3806 S. 16th Street	1930- Single Dwellir 1936	-
000-1779	House, 1616 Oakland Street, South	1616 S. Oakland Street	1935 Single Dwellir	
000-1780	House, 1620 Oakland Street, South	1620 S. Oakland Street	1935 Single Dwellir	
000-1781	House, 1615 Oakland Street, South	1615 S. Oakland Street	1935 Single Dwellin	
000-1782	House, 1621 Oakland Street, South	1621 S. Oakland Street	1930- Single Dwellin 1935	
000-1783	House, 1703 Oakland Street, South	1703 S. Oakland Street	1885- Single Dwellin 1900	
000-1784	House, 1707 Oakland Street, South	1707 S. Oakland Street	1925- Single Dwellin 1935	~
000-1785	House, 1508 Oakland Street, South	1508 S. Oakland Street	1920- Single Dwellin 1935	
000-1786	House, 1507 Oakland Street, South	1507 S. Oakland Street	1920- Single Dwellin 1935	
000-1787	House, 1503 Oakland Street, South	1503 S. Oakland Street	1920- Single Dwellin 1935	
000-1788	House, 1413 Oakland Street, South	1413 S. Oakland Street	1925- Single Dwellin	ng

Page No. 19
ARLINGTON COUNTY SURVEY: DOMESTIC THEME REPORT

VOHR ID #	PROPERTY NAME	ADDRESS	DATE RESOURCE(S)
000-1789	House, 1700 Nelson Street, South	1700 S. Nelson Street	1935 1920- Single Dwelling
000-1790	House, 1624 Nelson Street, South	1624 S. Nelson Street	1935 1920- Single Dwelling
000-1791	House, 1704 Nelson Street, South	1704 S. Nelson Street	1935 1920- Single Dwelling
000-1792	House, 1625 Nelson Street, South	1625 S. Nelson Street	1935 1925- Single Dwelling
000-1793	House, 1621 Nelson Street, South	1621 S. Nelson Street	1935 1915- Single Dwelling
000-1794	House, 1701 Nelson Street, South	1701 S. Nelson Street	1930 1930- Single Dwelling 1936
000-1795	House, 1507 Monroe Street, South	1507 S. Monroe Street	1890- Single Dwelling 1905
000-1796	House, 1615 Nelson Street, South	1615 S. Nelson Street	1925- Single Owelling 1935
000-1797	House, 1418 Monroe Street, South	1418 S. Monroe Street	1905- Single Dwelling 1920
000-1798	House, 1417 Monroe Street, South	1417 S. Monroe Street	1890- Single Owelling 1905
000-1799	House, 1414 Glebe Road, South	1414 S. Glebe Road	1895 - Single Dwelling 1910
000-1800	House, 1322 Glebe Road, South	1322 S. Glebe Road	1920- Single Dwelling 1930
000-1801	House, 1504 Glebe Road, South	1504 S. Glebe Road	1920- Single Dwelling
000-1802	House, 1314 Glebe Road, South	1314 S. Glebe Road	1930 - Single Dwelling 1936
000-1803	House, 3915 16th Street, South	3915 S. 16th Street	1920 - Single Dwelling 1935
000-1804	House, 1420 Glebe Road, South	1420 S. Glebe Road	1890- Single Dwelling 1905
000-1805 000-1806	House, 4015 16th Street, South House, 4003 16th Street, South	4015 S. 16th Street 4003 S. 16th Street	1925 Single Dwelling 1920- Single Dwelling
000-1807	House, 4023 16th Street, South	4023 S. 16th Street	1930 1920- Single Dwelling
000-1808	House, 4007 16th Street, South	4007 S. 16th Street	1935 1925 Single Dwelling
000-1809	House, 4203 16th Street, South	4203 S. 16th Street	1920 - Single Dwelling 1935
000-1810	House, 4019 16th Street, South	4019 S. 16th Street	1925- Single Dwelling 1930
000-1811	House, 4122 16th Street, South	4122 S. 16th Street	1920- Single Dwelling 1935
000-1812	House, 4205 16th Street, South	4205 S. 16th Street	1920 - Single Dwelling 1930
000-1813	House, 4216 16th Street, South	4216 S. 16th Street	1930 - Single Dwelling 1936
000-1814	House, 4208 16th Street, South	4208 S. 16th Street	1935 1925 - Single Owelling 1935
000-1815	House, 4223 16th Street, South	4223 S. 16th Street	1933 1930 - Single Dwelling 1936
000-1816	House, 4220 16th Street, South	4220 S. 16th Street	1930 - Single Dwelling

Page No. 20

VDHR ID #	PROPERTY NAME	ADDRESS	DATE RESOURCE(S)
000-1817 000-1818	House, 1508 Randolph Street, South House, 4207 l6th Street, South	1508 S. Randolph Street 4207 S. 16th Street	1936 1900 Single Dwelling 1925- Single Dwelling 1935
000-1819	House, 1421 Randolph Street, South	1421 S. Randolph Street	1920 - Single Dwelling 1935
000-1820	House, 1618 Randolph Street, South	1618 S. Randolph Street	1930 1930 - Single Dwelling 1936
000-1821	House, 1308 Randolph Street, South	1308 S. Randolph Street	1915- Single Dwelling 1930
000-1822 000-1823	House, 1504 Randolph Street, South House, 1415 Quincy Street, South	1504 S. Randolph Street 1415 S. Quincy Street	1850 Single Dwelling 1920- Single Dwelling 1935
000-1824	House, 1310 Randolph Street, South	1310 S. Randolph Street	1920- Single Dwelling 1930
000-1825	House, 3917 14th Street, South	3917 S. 14th Street	1915- Single Dwelling
000-1826	House, 3922 14th Street, South	3922 S. 14th Street	1920- Single Dwelling 1930
000-1827	House, 1625 Quincy Street, South	1625 S. Quincy Street	1895- Single Dwelling
000-1828	House, 3918 14th Street, South	3918 S. 14th Street	1920 - Single Dwelling 1930
000-1829	House, 4003 18th Street, South	4003 S. 18th Street	1920- Single Dwelling 1935
000-1830	House, 1620 Quincy Street, South	1620 S. Quincy Street	1920 - Single Dwelling 1930
000-1831	Symond's House	4100 S. 18th Street	1880- Single Dwelling 1895
000-1832	House, 1700 Quincy Street, South	1700 S. Quincy Street	1925 - Single Dwelling 1935
000-1833	House, 3538 18th Street, South	3538 S. 18th Street	1900- Single Dwelling 1915
000-1834	House, 4012 18th Street, South	4012 S. 18th Street	1920 - Single Dwelling 1930
000-1835	House, 3530 18th Street, South	3530 S. 18th Street	1915 - Single Dwelling 1930
000-1836 000-1837	House, 3730 13th Street, South House, 840 Wayne Street, South	3730 S. 13th Street 840 S. Wayne Street	1932 Single Dwelling 1925- Single Dwelling 1935
000-1838	House, 817 Wayne Street, South	817 S. Wayne Street	1920 - Single Dwelling 1930
000-1839 000-1840	House, 801 Wayne Street, South House, 809 Wayne Street, South	801 S. Wayne Street 809 S. Wayne Street	1925 Single Dwelling 1920- Single Dwelling 1935
000-1841	House, 804 Vietch Street, South	804 S. Vietch Street	1910 - Single Dwelling 1925
000-1842	House, 721 Wayne Street, South	721 S. Wayne Street	1910 - Single Dwelling 1925
000-1843	House, 718 Vietch Street, South	718 S. Vietch Street	1920 - Single Dwelling 1935
000-1844	House, 720 Vietch Street, South	720 S. Vietch Street	1920 - Single Dwelling 1930
000-1845	House, 602 Adams Street, South	602 S. Adams Street	1920 - Single Dwelling

Page No. 21
ARLINGTON COUNTY SURVEY: DOMESTIC THEME REPORT

VDHR ID #	PROPERTY NAME	ADDRESS	DATE RESOURCE(S)
****			1935
000-1846	House, 619 Adams Street, South	619 S. Adams Street	1930 - Single Dwelling 1936
000-1847	House, 720 Adams Street, South	720 S. Adams Street	1915- Single Dwelling 1930
000-1848 000-1849	House, 803 Barton Street, South House, 841 Barton Street, South	803 S. Barton Street 841 S. Barton Street	1924 Single Dwelling 1920- Single Dwelling 1935
000-1850	House, 802 Barton Street, South	802 S. Barton Street	1920 - Single Dwelling
000-1851	House, 729 Barton Street, South	729 S. Barton Street	1920- Single Dwelling 1935
000-1852	House, 819 Barton Street, South	819 S. Barton Street	1930- Single Dwelling 1936
000-1853	House, 723 Barton Street, South	723 S. Barton Street	1929 Single Dwelling
000-1854	House, 804 Barton Street, South	804 S. Barton Street	1936 Single Dwelling
000-1855	House, 707 Barton Street, South	707 S. Barton Street	1920- Single Dwelling 1935
000-1856	House, 717 Barton Street, South	717 S. Barton Street	1940 Single Owelling
000-1857	House, 635 Barton Street, South	635 S. Barton Street	1920 - Single Dwelling
		705 6 7	1936
000-1858	House, 701 Barton Street, South	701 S. Barton Street 631 S. Barton Street	1930 Single Dwelling 1920- Single Dwelling
000-1859	House, 631 Barton Street, South	631 S. Barton Street	1935
000-1860	House, 626 Barton Street, South	626 S. Barton Street	1925 Single Dwelling
000-1861	House, 619 Barton Street, South	619 S. Barton Street	1920- Single Dwelling 1935
000-1862	House, 627 Barton Street, South	627 S. Barton Street	1920 - Single Dwelling
000-1863	House, 615 Barton Street, South	615 S. Barton Street	1920 - Single Dwelling
000-1864	House, 623 Barton Street, South	623 S. Barton Street	1925 - Single Dwelling
000-1865	House, 630 Barton Street, South	630 S. Barton Street	1920 - Single Dwelling
000-1866	House, 609 Barton Street, South	609 S. Barton Street	1930 Single Dwelling
000-1867	House, 702 Barton Street, South	702 S. Barton Street	1920- Single Dwelling 1936
000-1868	House, 606 Barton Street, South	606 S. Barton Street	1920 - Single Owelling
000-1869	House, 710 Barton Street, South	710 S. Barton Street	1920 - Single Dwelling
000-1870	House, 614 Barton Street, South	614 S. Barton Street	1925 - Single Dwelling 1935
000-1871	House, 504 Adams Street, South	504 S. Adams Street	1920- Single Dwelling 1935
000-1872	House, 718 Barton Street, South	718 S. Barton Street	1923 - Single Dwelling
000-1873	House, 322 Adams Street, South	322 S. Adams Street	1915- Single Dwelling 1930
000-1874	House, 616 Adams Street, South	616 S. Adams Street	1934 Single Dwelling
000-1875	House, 319 Adams Street, South	319 S. Adams Street	1890- Single Dwellin
000-1876	House, 404 Adams Street, South	404 S. Adams Street	1905 1920- Single Dwellin

Page No. 22

VOHR ID #	PROPERTY NAME	ADDRESS	DATE RESOURCE(S)
000-1877	House, 409 Adams Street, South	409 S. Adams Street	1930 1890– Single Dwelling 1910
000-1878	House, 301 Adams Street, South	301 S. Adams Street	1910- Single Dwelling
000-1879	House, 419 Adams Street, South	419 S. Adams Street	1925 1890- Single Dwelling
000-1880	House, 315 Adams Street, South	315 S. Adams Street	1895 1900- Single Dwelling
000-1881	House, 416 Wayne Street, South	416 S. Wayne Street	1915 1900- Single Dwelling
000-1882	House, 403 Adams Street, South	403 S. Adams Street	1915 1890- Single Dwelling 1905
000-1883	House, 402 Wayne Street, South	402 S. Wayne Street	1900- Single Dwelling 1915
000-1884	House, 415 Adams Street, South	415 S. Adams Street	1905- Single Dwelling 1920
000-1885	House, 307 Adams Street, South	307 S. Adams Street	1920 1885- Single Dwelling 1900
000-1886	House, 507 Adams Street, South	507 S. Adams Street	1905 - Single Dwelling 1920
000-1887	House, 2321 2nd Street, South	2321 S. 2nd Street	1925 - Single Dwelling 1935
000-1888	House, 412 Wayne Street, South	412 S. Wayne Street	1930 1920- Single Dwelling 1930
000-1889 000-1890	House, 2417 2nd Street, South House, 300 Wayne Street, South	2417 S. 2nd Street 300 S. Wayne Street	1933 Single Dwelling 1895– Single Dwelling
000-1891	House, 302 Barton Street, South	302 S. Barton Street	1910 1920- Single Dwelling
000-1892	House, 405 Barton Street, South	405 S. Barton Street	1935 1920- Single Dwelling 1930 .
000-1893	House, 310 Barton Street, South	310 S. Barton Street	1930 1920- Single Dwelling 1935
000-1894	House, 412 Cleveland Street, South	412 S. Cleveland Street	: 1895 - Single Dwelling
000-1895	House, 305 Barton Street, South	305 S. Barton Street	1910 1920- Single Dwelling 1936
000-1896	House, 308 Cleveland Street, South	308 S. Cleveland Street	: 1915- Single Dwelling : 1930
000-1897	House, 409 Barton Street, South	409 S. Barton Street	1921- Single Owelling
000-1898	House, 210 Cleveland Street, South	210 S. Cleveland Street	1929 : 1880- Single Owelling 1900
000-1899	House, 404 Cleveland Street, South	404 S. Cleveland Street	: 1905- Single Dwelling : 1920
000-1900 000-1901	House, 2608 2nd Street, South House, 302 Cleveland Street, South	2608 S. 2nd Street 302 S. Cleveland Street	1910 Single Owelling 1915- Single Owelling 1930
000-1902	House, 300 Edgewood Street, South	300 S. Edgewood Street	1925- Single Owelling 1935
000-1903	House, 204 Cleveland Street, South	204 S. Cleveland Street	: 1890- Single Owelling 1905
000-1904	House, 401 Edgewood Street, South	401 S. Edgewood Street	1900 Single Dwelling

VOHR ID #	PROPERTY NAME	ADDRESS	DATE RESOURCE(S)
000-1905	House, 2800 2nd Street, South	2800 S. 2nd Street	1920- Single Dwelling 1935
000-1906	House, 419 Edgewood Street, South	419 S. Edgewood Street	1920 - Single Dwelling 1930
000-1907	House, 209 Edgewood Street, South	209 S. Edgewood Street	1915 - Single Dwelling 1930
000-1908	House, 412 Edgewood Street, South	412 S. Edgewood Street	1920 - Single Dwelling 1930
000-1909	House, 302 Edgewood Street, South	302 S. Edgewood Street	1890- Single Dwelling 1905
000-1910	House, 2808 5th Street, South	2808 S. 5th Street	1905 - Single Dwelling 1906
000-1911	House, 420 Edgewood Street, South	420 S. Edgewood Street	1920- Single Dwelling 1936
000-1912	House, 302 Wayne Street, South	302 S. Wayne Street	1890- Single Dwelling 1905
000-1913	House, 406 Edgewood Street, South	406 S. Edgewood Street	1905 1920- Single Dwelling 1935
000-1914	House, 2317 2nd Street, South	2317 S. 2nd Street	1935 1925 - Single Dwelling 1935
000-1915 000-1916	House, 417 Fillmore Street, South Butler House	417 S. Fillmore Street 2407 S. 2nd Street	1932 Single Dwelling 1879- Single Dwelling 1889
000-1917	House, 203 Fillmore Street, South	203 S. Fillmore Street	1915 - Single Dwelling 1930
000-1918	House, 210 Barton Street, South	210 S. Barton Street	1940 - Single Dwelling 1945
000-1919	House, 2813 2nd Street, South	2813 S. 2nd Street	1895 - Single Dwelling 1910
000-1920	House, 306 Barton Street, South	306 S. Barton Street	1921 - Single Dwelling 1925
000-1921	House, 2805 2nd Street, South	2805 S. 2nd Street	1915- Single Dwelling 1930
000-1922 000-1923	House, 316 Barton Street, South Hunter Station	316 S. Barton Street 2312 S. 2nd Street	1925 Single Dwelling 1890- Depot 1905
000-1924	Finkelstein Store House, 303 Barton Street, South	303 S. Barton Street	1920- Single Dwelling 1930
000-1925	House, 2525 2nd Street, South	2525 S. 2nd Street	1920 - Single Dwelling 1935
000-1926	House, 401 Fillmore Street, South	401 S. Fillmore Street	1890- Single Dwelling 1905
000-1927	House, 2700 1st Street, South	2700 S. 1st Street	1915 - Single Dwelling 1930
000-1928	House, 2808 2nd Street, South	2808 S. 2nd Street	1900 - Single Dwelling 1915
000-1929	House, 2708 1st Street, South	2708 S. 1st Street	1915 - Single Dwelling 1930
000-1930	House, 2701 2nd Street, South	2701 S. 2nd Street	1925 - Single Dwelling 1935
000-1931	House, 2315 1st Street, South	2315 S. 1st Street	1910- Single Dwelling 1925
000-1932	House, 2415 1st Street, South	2415 S. 1st Street	1870- Single Dwelling 1885

Page No. 24

VOHR ID #	PROPERTY NAME	ADDRESS	DATE RESOURCE(S)
000-1933	House, 113 Fillmore Street, South	113 S. Fillmore Street	1915- Single Dwelling 1930
000-1934	House, 2701 1st Street, South	2701 S. 1st Street	1900- Single Dwelling 1915
000-1935	House, 7 Garfield Street, South	7 S. Garfield Street	1910- Single Dwelling 1925
000-1936 000-1937	House, 2608 1st Street, South House, 19 Garfield Street, South	2608 S. 1st Street 19 S. Garfield Street	1946 Single Dwelling 1920- Single Dwelling 1935
000-1938	House, 2309 1st Street, South	2309 S. 1st Street	1910- Single Dwelling 1925
000-1939	House, 102 Garfield Street, South	102 S. Garfield Street	1915 - Single Dwelling 1930
000-1940 000-1941 000-1942	Dr. Holmes House House, 119 Garfield Street, South House, 17 Fenwick Street, South	2803 S. 2nd Street 119 S. Garfield Street 17 S. Fenwick Street	1918 Single Dwelling 1927 Single Dwelling 1925- Single Dwelling 1935
000-1943	House, 125 Garfield Street, South	125 S. Garfield Street	1935 1920- Single Dwelling 1935
000-1944	House, 101 Garfield Street, South	101 S. Garfield Street	1925- Single Dwelling 1935
000-1945	House, 3001 2nd Street, South	3001 S. 2nd Street	1920 - Single Dwelling 1936
000-1946	House, 20 Garfield Street, South	20 S. Garfield Street	1930 - Single Dwelling 1936
000-1947	House, 127 Highland Street, South	127 S. Highland Street	1895 - Single Dwelling 1910
000-1948	House, 107 Garfield Street, South	107 S. Garfield Street	1920 - Single Dwelling 1930
000-1949	House, 138 Garfield Street, South	138 S. Garfield Street	1920 - Single Dwelling 1935
000-1950	House, 116 Garfield Street, South	116 S. Garfield Street	1920 - Single Dwelling 1930
000-1951	House, 2909 2nd Street, South	2909 S. 2nd Street	1920- Single Dwelling 1936
000-1952	House, 3017 2nd Street, South	3017 S. 2nd Street	1910- Single Dwelling 1925
000-1953	House, 108 Highland Street, South	108 S. Highland Street	1917- Single Dwelling 1919
000-1954 000-1955	House, 111 Highland Street, South House, 18 Highland Street, South	111 S. Highland Street18 S. Highland Street	1920 Single Dwelling 1920 Single Dwelling 1935
000-1956 000-1957	House, 132 Garfield Street, South House, 15 Highland Street, South	132 S. Garfield Street 15 S. Highland Street	1921 Single Dwelling 1920- Single Dwelling 1936
000-1958	House, 3103 2nd Street, South	3103 S. 2nd Street	1910- Single Dwelling 1925
000-1959 000-1960	House, 7 Highland Street, South House, 130 Highland Street, South	7 S. Highland Street 130 S. Highland Street	1934 Single Dwelling 1920- Single Dwelling 1930
000-1961	House, 302 Highland Street, South	302 S. Highland Street	1920- Single Dwelling 1935
000-1962	House, 105 Highland Street, South	105 S. Highland Street	1920- Single Dwelling 1930

Page No. 25

VOHR ID #	PROPERTY NAME	ADDRESS	DATE RESOURCE(S)
000-1963	House, 303 Highland Street, South	303 S. Highland Street	1920- Single Dwelling 1935
000-1964	House, 12 Highland Street, South	12 S. Highland Street	1925- Single Dwelling 1935
000-1965	House, 3024 2nd Street, South	3024 S. 2nd Street	1920- Single Dwelling 1935
000-1966	House, 3100 Arlington Boulevard	3100 Arlington Boulevard	1920- Single Dwelling 1930
000-1967	House, 309 Highland Street, South	309 S. Highland Street	1920- Single Dwelling 1935
000-1968	House, 3107 2nd Street, South	3107 S. 2nd Street	1920- Single Dwelling 1930
000-1969	House, 407 Highland Street, South	407 S. Highland Street	1915- Single Dwelling 1930
000-1970	House, 304 Highland Street, South	304 S. Highland Street	1930 - Single Dwelling 1935
000-1971	House, 504 Highland Street, South	504 S. Highland Street	1920 - Single Dwelling 1935
000-1972	House, 3102 2nd Street, South	3102 S. 2nd Street	1910 - Single Dwelling 1925
000-1973	House, 419 Highland Street, South	419 S. Highland Street	1920 - Single Dwelling 1935
000-1974	House, 401 Highland Street, South	401 S. Highland Street	1915 - Single Dwelling 1925
000-1975	House, 601 Highland Street, South	601 S. Highland Street	1920 - Single Dwelling 1935
000-1976	House, 404 Highland Street, South	404 S. Highland Street	1920 - Single Dwelling 1930
000-1977	House, 3007 6th Street, South	3007 S. 6th Street	1920 - Single Dwelling 1935
000-1978	House, 510 Highland Street, South	510 S. Highland Street	1895 - Single Dwelling 1910 .
000-1979	House, 2915 6th Street, South	2915 S. 6th Street	1920- Single Dwelling 1935
000-1980	House, 509 Highland Street, South	509 S. Highland Street	1915 - Single Owelling 1925
000-1981	House, 612 Garfield Street, South	612 S. Garfield Street	1920 - Single Dwelling 1935
000-1982	House, 615 Highland Street, South	615 S. Highland Street	1925 - Single Dwelling 1935
000-1983	House, 626 Garfield Street, South	626 S. Garfield Street	1920 - Single Dwelling 1935
000-1984 000-1985	House, 3004 6th Street, South House, 627 Garfield Street, South	3004 S. 6th Street 627 S. Garfield Street	1935 Single Dwelling 1920- Single Dwelling 1936
000-1986	House, 2919 6th Street, South	2919 S. 6th Street	1920 - Single Dwelling 1930
000-1987	House, 2915 7th Street, South	2915 S. 7th Street	1930 1947- Single Dwelling 1950
000-1988 000-1989	House, 3000 6th Street, South House, 3115 7th Street, South	3000 S. 6th Street 3115 S. 7th Street	1935 Single Dwelling 1936- Single Dwelling 1942
000-1990	VDOT - Central Control Building	1440 Columbia Pike	1915- Single Dwelling 1930

Page No. 26

VOHR ID #	PROPERTY NAME	ADDRESS	DATE RESOURCE(S)
000-1991	House, 3119 7th Street, South	3119 S. 7th Street	1936- Single Dwelling 1942
000-1992	House, 620 Garfield Street, South	620 S. Garfield Street	
000-1993	House, 3211 7th Street, South	3211 S. 7th Street	1935 1915 - Single Dwelling 1930
000-1994	House, 615 Garfield Street, South	615 S. Garfield Street	
000-1995	House, 713 Glebe Road, South	713 S. Glebe Road	1930 1920- Single Dwelling 1935
000-1996	House, 516 Fillmore Street, South	516 S. Fillmore Street	
000-1997	House, 807 Glebe Road, South	807 S. Glebe Street	1930 1920- Single Dwelling 1935
000-1998 000-1999	House, 700 Highland Street, South House, 3414 8th Street, South	700 S. Highland Street 3414 S. 8th Street	
000-2000	House, 3123 7th Street, South	3123 S. 7th Street	1936- Single Dwelling 1942
000-2001	House, 3418 8th Street, South	3418 S. 8th Street	1942 1920- Single Dwelling 1935
000-2002	House, 3215 7th Street, South	3215 S. 7th Street	1933 1920- Single Dwelling 1935
000-2003	House, 5941 4th Street, South	5941 S. 4th Street	1933 1895- Single Dwelling 1910
000-2004	House, 719 Glebe Road, South	719 S. Glebe Road	1920 - Single Dwelling 1935
000-2005	House, 3513 8th Street, South	3513 S. 8th Street	1920 - Single Dwelling 1935
000-2006	House, 801 Glebe Road, South	801 S. Glebe Road	1915- Single Dwelling 1930
000 - 2007	House, 815 Lincoln Street, South	815 S. Lincoln Street	1920- Single Dwelling 1935
000-2008	House, 802 Glebe Road, South	802 S. Glebe Road	1920 - Single Dwelling 1930
000-2009	House, 819 Lincoln Street, South	819 S. Lincoln Street	1920 - Single Dwelling 1930
000-2010	House, 3508 8th Street, South	3508 S. 8th Street	1930 - Single Dwelling 1936
000-2011	House, 3424 9th Street, South	3424 S. 9th Street	1920 - Single Dwelling 1935
000-2012 000-2013	House, 3512 8th Street, South House, 2810 Arlington Ridge Road, South	3512 S. 8th Street 2810 S. Arlington Ridge	1930 Single Dwelling
000-2014	House, 3507 8th Street, South	Road 3507 S. 8th Street	1920 - Single Owelling 1930
000-2015	House, 2818 Arlington Ridge Road,	2818 S. Arlington Ridge	
000-2016	South House, 3511 8th Street, South	Road 3511 S. 8th Street	1936 - Single Dwelling 1942
000-2017	Springhill Farm	3435 S. 8th Street	1847 - Single Dwelling 1860
000-2018	Alcova House, 809 Lincoln Street, South	809 S. Lincoln Street	1930- Single Dwelling 1936

VOHR ID #	PROPERTY NAME	ADDRESS	DATE RESOURCE(S)
000-2019	House, 2000 6th Street, South	2000 S. 6th Street	1920- Single Dwelling 1936
000-2020	House, 2804 Arlington Ridge Road, South	2804 S. Arlington Ridge Road	1936- Single Dwelling 1942
000-2021	House, 2033 6th Street, South	2033 S. 6th Street	1920- Single Dwelling 1936
000-2022	House, 2814 Arlington Ridge Road, South	2814 S. Arlington Ridge Road	1936- Single Owelling 1942
000-2023	House, 3610 Arlington Boulevard		1935- Single Dwelling 1940
000-2024	House, 2822 Arlington Ridge Road, South	2822 S. Arlington Ridge	1936- Single Dwelling 1942
000-2025	House, 3602 Arlington Boulevard	Road 3602 Arlington Boulevard	1935- Single Dwelling 1940
000-2026	House, 2807 Arlington Ridge Road, South	2807 S. Arlington Ridge	1936- Single Dwelling 1942
000-2027	House, 3516 Arlington Boulevard	Road 3516 Arlington Boulevard	1935- Single Dwelling 1940
000-2028	House, 2020 6th Street, South	2020 S. 6th Street	1935- Single Dwelling 1945
000-2029	House, 3530 22nd Street, South	3530 S. 22nd Street	1915- Single Dwelling 1930
000-2030	House, 2001 6th Street, South	2001 S. 6th Street	1920- Single Dwelling 1935
000-2031	House, 3501 7th Street, South	3501 S. 7th Street	1920 - Single Dwelling 1936
000-2032	House, 311 Fillmore Street, South	311 S. Fillmore Street	1895 - Single Owelling 1910
000-2033	House, 3511 7th Street, South	3511 S. 7th Street	1920 - Single Dwelling 1936
000-2034	House, 3606 Arlington Boulevard	3606 Arlington Boulevard	1935 - Single Dwelling 1940 .
000-2035	House, 3523 7th Street, South	3523 S. 7th Street	1920 - Single Dwelling 1936
000-2036	House, 3524 Arlington Boulevard	3524 Arlington Boulevard	1935 - Single Dwelling 1940
000-2037	House, 3619 7th Street, South	3619 S . 7th Street	1920 - Single Dwelling 1936
000-2038	House, 3520 Arlington Boulevard	3520 Arlington Boulevard	1935- Single Dwelling 1940
000-2039 000-2042	House, 3616 7th Street, South House, 2143 Nelson Street, South	3616 S. 7th Street 2143 S. Nelson Street	1927 Single Dwelling 1936 - Single Dwelling
000-2043	House, 3528 6th Street, South	3528 S. 6th Street	1942 1920 - Single Owelling
000-2044	House, 1919 Monroe Street, South	1919 S. Monroe Street	1936 1936 Single Dwelling
000-2045	House, 612 Glebe Road, South	612 S. Glebe Road	1942 1920- Single Dwelling
000-2046	House, 700 Glebe Road, South	700 S. Glebe Road	1936 1920– Single Dwelling
000-2047	House, 3608 8th Street, South	3608 S. 8th Street	1930 1920- Single Dwelling
000-2048	House, 3519 7th Street, South	3519 S. 7th Street	1936 1932 Single Dwelling
	, ,		

VOHR ID #	PROPERTY NAME	ADDRESS		RESOURCE(S)
000-2049	House, 3809 8th Street, South	3809 S. 8th Street		Single Dwelling
000-2050	House, 3615 7th Street, South	3615 S. 7th Street		Single Dwelling
000-2051 000-2052	House, 3830 8th Street, South House, 3707 7th Street, South	3830 S. 8th Street 3707 S. 7th Street	1926 1928	Single Dwelling Single Dwelling
000-2053	House, 3836 8th Street, South	3836 S. 8th Street		Single Dwelling
000-2054	House, 3704 7th Street, South	3704 S. 7th Street		Single Dwelling
000-2055	House, 3915 9th Street, South	3915 S. 9th Street	1920	Single Dwelling
000-2056	House, 3526 7th Street, South	3526 S. 7th Street	1920-	Single Dwelling
000-2057	House, 4007 9th Street, South	4007 S. 9th Street		Single Dwelling
000-2058	House, 3606 6th Street, South	3606 S. 6th Street	1938	Single Dwelling
000-2059	House, 3423 7th Street, South	3423 S. 7th Street	1920- 1936	Single Dwelling
000-2060	House, 3527 6th Street, South	3527 S. 6th Street		Single Dwelling
000-2061	House, 3057 7th Street, South	3057 S. 7th Street	1920 - 1936	Single Dwelling
000-2062	House, 3600 8th Street, South	3600 S. 8th Street		Single Dwelling
000-2063	House, 3531 7th Street, South	3531 S. 7th Street		Single Dwelling
000-2064	House, 3717 8th Street, South	3717 S. 8th Street		Single Dwelling
000-2065	House, 3712 7th Street, South	3712 S. 7th Street		Single Dwelling
000-2066	House, 3704 8th Street, South	3704 S. 8th Street		Single Dwelling
000-2067	House, 3608 7th Street, South	3608 S. 7th Street		Single Dwelling
000-2068	House, 3814 8th Street, South	3814 S. 8th Street		Single Dwelling
000-2069 000-2070	House, 3524 7th Street, South House, 3834 8th Street, South	3524 S. 7th Street 3834 S. 8th Street	1925	Single Dwelling Single Dwelling
	House, 3514 7th Street, South	3514 S. 7th Street	1936	Single Dwelling
000-50/1	nouse, sar* /th street, south	Joi4 J. /tm Jireet	1936	Jingle Deciting
000-2072	House, 3918 8th Street, South	3918 S. 8th Street	1920- 1930	Single Dwelling
000-2073	House, 3516 6th Street, South	3516 S. 6th Street		Single Dwelling
000-2074	House, 4001 9th Street, South	4001 S. 9th Street		Single Dwelling
000-2075	House, 3504 6th Street, South	3504 S. 6th Street		Single Dwelling
000-2076	House, 3903 9th Street, South	3903 S. 9th Street		Single Dwelling
000-2077	House, 3517 8th Street, South	3517 S. 8th Street		Single Dwelling
000-2078	House, 903 Quincy Street, South	903 S. Quíncy Street		Single Dwelling

Page No. 29

VOHR ID #	PROPERTY NAME	ADDRESS	DATE RESOURCE(S)
000-2079	House, 912 Quincy Street, South	912 S. Quincy Street	1936 1920– Single Dwelling
000-2080	House, 3829 9th Street, South	3829 S. 9th Street	1936 1920– Single Dwelling
000-2081	House, 3914 9th Street, South	3914 S. 9th Street	1936 1920- Single Dwelling
000-2082	House, 3709 9th Street, South	3709 S. 9th Street	1936 1925- Single Dwelling
000-2083	House, 3713 9th Street, South	3713 S. 9th Street	1936 1920- Single Dwelling 1936
000-2084	House, 812 Glebe Road, South	812 S. Glebe Road	1925- Single Dwelling 1935
000-2085	House, 3705 9th Street, South	3705 S. 9th Street	1920 - Single Owelling 1930
000-2086	House, 3818 8th Street, South	3818 S. 8th Street	1920 - Single Dwelling 1930
000-2087	House, 816 Glebe Road, South	816 S. Glebe Road	1925 - Single Dwelling 1936
000-2088	House, 3908 8th Street, South	3908 S. 8th Street	1920 - Single Dwelling 1930
000-2089 000-2090	House, 832 Glebe Road, South House, 3912 8th Street, South	832 S. Glebe Road 3912 S. 8th Street	1925 Single Dwelling 1920- Single Dwelling 1935
000-2091	House, 3417 9th Street, South	3417 S. 9th Street	1930 1920- Single Dwelling 1930
000-2092	House, 827 Quincy Street, South	827 S. Quincy Street	1920 - Single Dwelling 1935
000-2093	House, 3515 9th Street, South	3515 S. 9th Street	1920 - Single Dwelling 1930
000-2094	House, 3911 9th Street, South	3911 S. 9th Street	1920- Single Dwelling 1935
000-2095	House, 3517 9th Street, South	3517 S. 9th Street	1920- Single Dwelling 1930
000-2096	House, 902 Quincy Street, South	902 S. Quincy Street	1925 - Single Dwelling 1935
000-2097	House, 3603 9th Street, South	3603 S. 9th Street	1920 - Single Dwelling 1930
000-2098	House, 918 Quincy Street, South	918 S. Quincy Street	1920 - Single Dwelling 1935
000-2099	House, 3609 9th Street, South	3609 S. 9th Street	1920 - Single Dwelling 1930
000-2100	House, 3832 9th Street, South	3832 S. 9th Street	1920 - Single Dwelling 1930
000-2101	House, 3613 9th Street, South	3613 S. 9th Street	1920- Single Dwelling 1936
000-2102	House, 842 Glebe Road, South	842 S. Glebe Road	1920- Single Dwelling 1930
000-2103	House, 3617 9th Street, South	3617 S. 9th Street	1920- Single Dwelling 1936
000-2104	House, 848 Glebe Road, South	848 S. Glebe Road	1920- Single Dwelling 1930
000-2105	House, 3701 9th Street, South	3701 S. 9th Street	1920– Single Dwelling 1936

VOHR ID #	PROPERTY NAME	ADDRESS		DATE	RESOURC	E(S)
000-2106	House, 816 Lincoln Street, South		oln Street			Owelling
000-2107	House, 820 Glebe Road, South	820 S. Glebe	e Road		Single	Owelling
000-2108	House, 3508 9th Street, South	3508 S. 9th :	Street		Single	Owelling
000-2109	House, 824 Glebe Road, South	824 S. Glebe	e Road		Single	Dwelling
000-2110	House, 912 Monroe Street, South	912 S. Monro	oe Street		Single	Dwelling
000-2111	House, 3409 9th Street, South	3409 S. 9th S	Street		Single	Dwelling
000-2112	House, 3520 9th Street, South	3520 S. 9th	Street		Single	Dwelling
000-2113	House, 3503 9th Street, South	3503 S. 9th	Street		Single	Owelling
000-2114	House, 3616 9th Street, South	3616 S. 9th	Street		Single	Dwelling
000-2115	House, 3516 9th Street, South	3516 S. 9th	Street		Single	Owelling
000-2116	House, 825 Monroe Street, South	825 S. Monro	oe Street		Single	Dwelling
000-2117	House, 918-922 Monroe Street, South All American Imports	918 S. Monro	oe Street		Single	Dwelling
000-2118	House, 3416 9th Street, South	3416 S. 9th	Street		Single	Dwelling
000-2119	House, 3612 9th Street, South	3612 S. 9th	Street		Single	Dwelling
000-2120	House, 904 Glebe Road, South	904 S. Glebe	e Road		Single	Dwelling
000-2121	House, 3616 8th Street, South	3616 S. 8th	Street		Single	Owelling
000-2122	House, 911 Randolph*Street, South	911 S. Rando	olph Street		Single	Dwelling
000-2123	House, 919 Monroe Street, South	919 S. Monro	oe Street		Single	Dwelling
000-2124	House, 5812 1st Street, South	5812 S. lst :	Street		Single	Owelling
000-2125	House, 902 Glebe Road, South	902 S. Glebe	e Road		Single	Owelling
000-2126	House, 102 Kensington Street, South	102 S. Kens Street	ington		Single	Owelling
000-2127	House, 3518 8th Street, South	3518 S. 8th	Street		Single	Owelling
000-2128	House, 103 Kensington Street, South	103 S. Kens [*] Street	ington		Single	Owelling
000-2129	House, 5806 1st Street, South	5806 S. 1st	Street		Single	Owelling
000-2130	The Gables	6 S. Kens Street	ington		Single	Dwelling
000-2131	House, 16 Lexington Street, South	16 S. Lexi	ngton Street		Single	Owelling
000-2133 000-2134	Olcott House Shepherd House	5608 S. lst : 5527 S. 3rd :		1900		Owelling Owelling

Page No. 31

VOHR ID #	PROPERTY NAME	ADDRESS		ESOURCE(S)
000-2135 000-2136 000-2137	Schaaf House King-Hilder House House, 5803 2nd Street, South	5729 S. 2nd Street 5501 S. 3rd Street 5803 S. 2nd Street	1925 1880 S 1891 S 1920- S	ingle Dwelling ingle Dwelling ingle Dwelling
000-2138	House, 5833 5th Street, South	5833 S. 5th Street	1936 1920- S 1935	ingle Dwelling
000-2139 000-2140	House, 5520 3rd Street, South House, 418 Carlin Springs Road, South	5520 S. 3rd Street 418 S. Carlin Springs Road	1880 S	ingle Dwelling ingle Dwelling
000-2141	House, 303 Illinois Street, South	303 S. Illinois Street		ingle Dwelling
000-2142 000-2143	House, 500 Jefferson Street, South Jarvo House	500 S. Jefferson Street 5426 S. 5th Street	1924 S	ingle Dwelling ingle Dwelling
000-2144	House, 4029 Columbia Pike	4029 Columbia Pike		ingle Dwelling
000-2145	Deavers House	610 S. Carlin Springs Road		ingle Dwelling
000-2146	House, 5816 1st Street, South	5816 S. 1st Street		ingle Dwelling
000-2147	House, 310 4th Street, South House, 310A-B 4th Street, South	310 S. 4th Street 310A S. 4th Street 310B S. 4th Street		ingle Dwelling
000-2148	Jones-Boyd House	5740 Arlington Boulevard	1885 - S 1900	ingle Owelling
000-2149	Binsett House	5907 S. 5th Road		ingle Dwelling
000-2150	House, 5629 1st Street, South	5629 S. 1st Street		ingle Dwelling
000-2151	House, 4015 7th Street, South	4015 S. 7th Street		ingle Dwelling
000-2152	House, 5716 2nd Street, South	5716 S. 2nd Street		ingle Dwelling
000-2153	House, 902 Taylor Street, South	902 S. Taylor Street		ingle Dwelling
000-2154	House, 201 Lexington Street, South	201 S. Lexington Street	1915- S 1930	ingle Dwelling
000-2155 000-2156	House, 4406 9th Street, South House, 5809 2nd Street, South	4406 S. 9th Street 5809 S. 2nd Street	1898 S	ingle Dwelling ingle Dwelling
000-2157	House, 819 Wakefield Street, South	819 S. Wakefield Street		ingle Owelling
000-2158	House, 5619 4th Street, South	5619 S. 4th Street		ingle Dwelling
000-2159	Malpes House	4508 S. 8th Street		ingle Owelling
000-2160 000-2161	Mitchell House House, 4413 8th Street, South	5516 S. 4th Street 4413 S. 8th Street	1888 S	ingle Dwelling ingle Dwelling
000-2162 000-2163	Parham-Boster House House, 4318 8th Street, South	5433 S. 3rd Street 4318 S. 8th Street	1894 S	ingle Dwelling ingle Dwelling
000-2164	House, 4029 8th Street, South	4029 S. 8th Street		ingle Owelling

Page No. 32

VOHR ID #	PROPERTY NAME	ADDRESS	DATE RESOURCE(S)
000-2165 000-2166	House, 4301 8th Street, South House, 920 Taylor Street, South	4301 S. 8th Street 920 S. Taylor Street	1942 1927 Single Dwelling 1930- Single Dwelling 1936
000-2167	House, 4008 8th Street, South	4008 S. 8th Street	1936- Single Dwelling
000-2168	House, 924 Taylor Street, South	924 S. Taylor Street	1942 1920- Single Dwelling
000-2169	House, 915 Taylor Street, South	915 S. Taylor Street	1935 1920- Single Dwelling
000-2170	House, 4405 9th Street, South	4405 S. 9th Street	1936 1895- Single Dwelling
000-2171 000-2172	House, 4312 9th Street, South House, 4413 9th Street, South	4312 S. 9th Street 4413 S. 9th Street	1910 1934 Single Dwelling 1925- Single Dwelling 1935
000-2173 000-2174	Davis House House, 912 Taylor Street, South	4516 S. 8th Street 912 S. Taylor Street	1931 Single Dwelling 1895– Single Dwelling 1910
000-2175	House, 4404 8th Street, South	4404 S. 8th Street	1920– Single Dwelling 1936
000-2176 000-2177	House, 4500 8th Street, South House, 4313 8th Street, South	4500 S. 8th Street 4313 S. 8th Street	1909 Single Dwelling 1920– Single Dwelling 1936
000-2178	House, 4401 8th Street, South	4401 S. 8th Street	1920- Single Dwelling 1935
000-2179 000-2180	House, 632 Taylor Street, South House, 704 Taylor Street, South	632 S. Taylor Street 704 S. Taylor Street	1927 Single Dwelling 1920- Single Dwelling 1930
000-2181	House, 4316 6th Street, South	4316 S. 6th Street	1920- Single Dwelling 1936
000-2182	House, 614 Taylor Street, South	614 S. Taylor Street	1930 1895- Single Dwelling 1910
000-2183	House, 4400 6th Street, South	4400 S. 6th Street	1920- Single Dwelling 1936
000-2184	House, 4401 6th Street, South	4401 S. 6th Street	1920 - Single Dwelling 1930
000-2185	House, 4410 6th Street, South	4410 S. 6th Street	1920 - Single Dwelling 1936
000-2186	House, 4404 6th Street, South	4404 S. 6 th Street	1920 - Single Dwelling 1930
000-2187	House, 4414 6th Street, South	4414 S. 6th Street	1920- Single Dwelling 1936
000-2188 000-2189	House, 4411 6th Street, South House, 510 Wakefield Street, South	4411 S. 6th Street 510 S. Wakefield Street	1926 Single Dwelling : 1920- Single Dwelling 1936
000-2190	House, 4503 6th Street, South	4503 S. 6th Street	1920- Single Dwelling 1930
000-2191	House, 506 Wakefield Street, South	506 S. Wakefield Street	: 1920- Single Dwelling : 1930
000-2192	House, 4504 6th Street, South	4504 S. 6th Street	1915- Single Dwelling 1930
000-2193	House, 412 Wakefield Street, South	412 S. Wakefield Street	: 1920- Single Dwelling 1936
000-2194	House, 4508 6th Street, South	4508 S. 6th Street	1929- Single Dwelling

Page No. 33

VOHR ID #	PROPERTY NAME	ADDRESS	DATE RESOURCE(S)
000-2196	House, 624 Taylor Street, South	624 S. Taylor Street	1930 1920– Single Dwelling 1930
000-2198	House, 4303 6th Street, South	4303 S. 6th Street	1905- Single Dwelling
000-2200	House, 509 Taylor Street, South	509 S. Taylor Street	1917 1900- Single Dwelling 1915
000-2202 000-2204	House, 412 Taylor Street, South House, 408 Taylor Street, South	412 S. Taylor Street 408 S. Taylor Street	1927 Single Dwelling 1923- Single Dwelling 1925
000-2206	House, 4313 4th Street, South	4313 S. 4th Street	1920 - Single Dwelling 1930
000-2208	House, 4317 4th Street, South	4317 S. 4th Street	1930 1920- Single Dwelling 1930
000-2209	House, 2910 16th Street, South	2910 S. 16th Street	1915- Single Dwelling 1930
000-2211	House, 3136 17th Street, South	3136 S. 17th Street	1920- Single Dwelling 1936
000-2213	House, 3126 17th Street, South	3126 S. 17th Street	1920- Single Dwelling 1936
000-2215	House, 3112 17th Street, South	3112 S. 17th Street	1905- Single Dwelling
000-2217	House, 2918 17th Street, South	29 18 S. 17th Street	1920 1915- Single Dwelling 1930
000-2220	House, 2912 16th Street, South	2912 S. 16th Street	1930 1925 - Single Dwelling 1935
000-2222	House, 2804 16th Street, South	2804 S. 16th Street	1930 1920– Single Dwelling 1930
000-2223	House, 4503 4th Street, South	45 03 S. 4th Street	1925- Single Dwelling 1935
000-2224 000-2225	House, 3134 17th Street, South House, 4414 4th Street, South	3134 S. 17th Street 4414 S. 4th Street	1922 Single Dwelling 1915- Single Dwelling 1930
000-2226	House, 3120 17th Street, South	3120 S. 17th Street	1920– Single Dwelling
000-2227	House, 4510 4th Street, South	4510 S. 4th Street	1930 1915– Single Dwelling 1930
000-2228	House, 3100 17th Street, South	3100 S. 17th Street	1920- Single Dwelling 1930
000-2229	House, 4419 4th Street, South	4419 S. 4th Street	1920- Single Dwelling
000-2230	House, 2900 17th Street, South	2900 S. 17th Street	1930 1905- Single Dwelling 1920
000-2231	House, 4406 4th Street, South	44 06 S. 4t h Street	1920– Single Dwelling
000-2232	House, 811 Stafford Street, South	811 S. Stafford Stree	
000-2233	House, 4418 4th Street, South	4418 S. 4th Street	1930 1920- Single Dwelling 1930
000-2234	House, 404 Wakefield Street, South	404 S. Wakefield Stree	et 1920- Single Dwelling
000-2235	House, 609 Wakefield Street, South	609 S. Wakefield Stre	1930 et 1930- Single Dwelling
000-2236	House, 616 Wakefield Street, South	616 S. Wakefield Stree	1936 et 1920- Single Dwelling

VOHR ID #	PROPERTY NAME	ADDRESS	DATE RESOURCE(S)
000-2237 000-2238	House, 624 Wakefield Street, South House, 400 Wakefield Street, South	624 S. Wakefield Street 400 S. Wakefield Street	
000-2239 000-2240	House, 602 Wakefield Street, South House, 620 Wakefield Street, South	602 S. Wakefield Street 620 S. Wakefield Street	1908 Single Dwelling
000-2241 000-2242	House, 632 Wakefield Street, South House, 712 Wakefield Street, South	632 S. Wakefield Street 712 S. Wakefield Street	
000-2244	House, 4838 9th Street, South	4838 S. 9th Street	1920 - Single Dwelling 1936
000-2245	House, 806 Wakefield Street, South	806 S. Wakefield Street	1940 - Single Dwelling
000-2246 000-2247 000-2248	McMahon-Daniels House Doremus-Marye House House, 4713 8th Road, South	5719 S. 3rd Street 902 S. Buchanan Street 4713 S. 8th Road	1922 Single Dwelling 1892 Single Dwelling 1900- Single Dwelling
000-2249	House, 809 Buchanan Street, South	809 S. Buchanan Street	1917 1900- Single Dwelling
000-2250	House, 4812 8th Street, South	4812 S. 8th Street	1915 1890- Single Dwelling
000-2251	House, 4700 8th Street, South	4700 S. 8th Street	1910 1895- Single Dwelling
000-2252	House, 4616 8th Street, South	4616 S. 8th Street	1910 1905 - Single Dwelling
000-2253	House, 4609 8th Street, South	4609 S. 8th Street	1920 1920 - Single Dwelling
000-2254	House, 4713 7th Street, South	4713 S. 7th Street	1936 1915- Single Dwelling
000-2256 000-2257 000-2258	Walter Ker Handy House House, 4708 8th Street, South House, 4709 7th Street, South	4712 S. 8th Road 4708 S. 8th Street 4709 S. 7th Street	1930 1908 Single Dwelling 1928 Single Dwelling 1915- Single Dwelling 1930
000-2259	House, 4717 7th Street, South	471 7 S. 7th Street	1920- Single Dwelling 1930
000-2260	House, 4705 7th Street, South	4705 S. 7th Street	1920 - Single Dwelling 1935
000-2261	House, 4701 7th Street, South	4701 S. 7th Street	1905 - Single Dwelling 1920
000-2262	House, 701 Wakefield Street, South	701 S. Wakefield Street	1915- Single Dwelling 1930

985 RECORDS IN THIS REPORT

THEME: EDUCATION RESOURCE TYPES: Schools

As similarly noted in Phase I of the architectural survey, few properties associated with the education theme were identified. During Phase II, only two such purpose-built resources out of the 1015 documented, were associated with the Education Theme. Although numerous education-related facilities were located within the survey boundaries, the majority of these resources have not yet reached the fifty-year age requirement established by the federal government, and therefore were not included in the reconnaissance survey.

Of particular note are the two domestic resources associated with the Education theme — the King-Hilder House at 5501 South 3rd Street (000-2136) and the house at 500 South Jefferson Street (000-2142). The King-Hilder House in Glen Carlyn was constructed in 1891 for Major William King. For a short period between 1891 and 1914, a portion of the Queen Anne-style building was utilized as the first school for the growing community.

The American Four-square dwelling at 500 South Jefferson Street was constructed in 1924 for the Perkins family. During the 1930s, the dwelling was converted into a private school, operated by Cora Worth. The original building form was subsequently enlarged in the 1940s to provide additional classroom space for the kindergarten and first grade classes. The private school continued to operate at 500 South Jefferson Street until 1963, when the dwelling was returned to its original use.

As the residential population of Arlington grew during the World War I to World War II period, so did the need for purpose-built school buildings. In 1920, the average daily attendance in the public schools was 2,022. By 1929, it had reached 4,568, despite the annexation by Alexandria. Records show that after 1929, Arlington had twenty school buildings, the majority of which were located in the Arlington District.

Typically, the children from the Arlington and Washington districts attended high school in the District of Columbia, while the Jefferson District was serviced by the City of Alexandria. Despite the population growth and housing development occurring throughout the county during this period, the Jefferson District, located in the southern section of the county, remained largely rural. This area provided sporadic residential housing for laborers, blue-collar workers, and farmers. Thus, the need for school buildings was minimal in this area until the 1920s when development needs began to extend southward.



Figure 23: Barcroft School (000-2255)

The educational system of Barcroft predated the construction of the present Barcroft School (000-2255). Educational classes for the community, which was subdivided in 1903, were originally held at the Barcroft Community Center (000-0040). Listed on the National Register of Historic Places, the one-room Gothic Revival-style community center served the growing neighborhood until 1925 when its educational functions were moved to the Barcroft School at 625 South Wakefield Street. The original portion of the 1925 building was designed in a simplified expression of the Colonial Revival style with a five-part plan emphasized by the stepped front parapet and entry bay. The building was subsequently enlarged to meet the growing number of students. It is presently known as the Barcroft Elementary School.




Figure 24: Hoffman-Boston School (000-1665)

Following a 1930 survey of Arlington County schools conducted by the Office of Education of the U.S. Department of the Interior, several of the existing schools were enlarged to include additional classroom space. Additionally, the final report required high school facilities for African-Americans, the establishment of a vocational high school and the construction of more school buildings. Prior to funding assistance by the Federal Public Works Administration, however, the Hoffman-Boston School (00-1665) on South 13th Street in Arlington View was constructed in 1930 to provide additional facilities for the elementary level students in the Jefferson School District. The two-story building was designed in the Art Deco style with bricks laid in three-course Flemish bond and large metal frame windows. A distinctive architectural feature of the building are the vertical piers with geometric caps.

ARLINGTON COUNTY SURVEY: EDUCATION THEME REPORT

VOHR ID #	PROPERTY NAME	ADDRESS	DATE	RESOURCE(S)
***************************************	**********	******	~~~~	*****
000-1665	Hoffman-Boston School Carver Community Center	1415 S. 13th Road	1930- 1936	School
000-2136	King-Hilder House	5501 S. 3rd Street	1891	Single Dwelling
000-2142 000-2255	House, 500 Jefferson Street, South Barcroft School Barcroft Elementary School	500 S. Jefferson Street 625 S. Wakefield Street	1924	Single Dwelling

⁴ RECORDS IN THIS REPORT

THEME: MILITARY/DEFENSE

RESOURCE TYPES: Fortifications and Military Facilities

The most significant military association to be found in Arlington County's history dates to the Civil War, and specifically to the defense of the nation's capital. Seven Civil War military forts were constructed within the boundaries of the survey area, only one of which is extant. Additionally the survey area contains a defense facility associated with World War II. Arlington Hall for Girls (00-18) was taken over by the United States Army for highly secretive purposes in the 1940s. The Hall remains in the hands of the army, and thus was not included in the survey.

The defense of the District of Columbia necessitated occupation of the Virginia shore of the Potomac River, and on May 23-24, 1861, Federal troops entered Virginia. In addition to the erection of the forts, several extant domestic and agricultural properties were seized by the federal government for use as headquarters, military hospitals, and in an effort to control residents. Three such properties were recorded during the survey, all of which are located in the New Arlington/Douglas Park neighborhood.

The most historically significant of the three is the Travers Cemetery (000-1757) at 1309 South Monroe Street. A detailed significance statement regarding the cemetery, the only property of this type recorded in the survey, is discussed under the Funerary Theme of this report. Located a quarter mile south of the Travers property, the federal government seized Sewell Corbett's property as the site of Fort Berry, which was erected in June 1863 (now the site of the dwelling at 3525 South 17th Street -- 000-1770). With the officer quarters and mess hall located adjacent to the Travers, the cemetery was the site of food preparation during the Civil War. It was depicted on an 1861 map published by the U.S. Army Corps of Engineers, noting the boundaries of the graveyard as 100-150 feet wide and 450-500 feet long.

The original dwelling at 1212 South Irving Street (000-1728) was seized by Federal troops and occupied as defense headquarters. The main dwelling was subsequently destroyed, although the original foundations remain. The property was improved by the construction of the Miles Munson House between 1890-1905. Similarly, the mid-19th century Kollmeyer-Corbett House at 1708 South Lincoln Street (000-1765) served the army as a headquarters and military hospital.

ARLINGTON COUNTY SURVEY: MILITARY/DEFENSE THEME REPORT

VOHR ID #	PROPERTY NAME	ADDRESS	DATE	RESOURCE(S)
200 000 000 000 000 000 000 000 000 000	*************************	~~~~~~~~~~~~~~~	******	~~~~~~
000-1728	Miles Munson House ACRI- Arlington City Community Residences	1212 S. Irving Street	1890- 1905	Single Dwelling
000-1757 000-1765	Travers Family Cemetery Kollmeyer-Corbett House	1309 S. Monroe Street 1708 S. Lincoln Street		Cemetery Overseer's House

3 RECORDS IN THIS REPORT

THEME: RELIGION

RESOURCE TYPES: Places of Worship

The Phase II reconnaissance survey of south Arlington County revealed only five resources related to the Religion Theme within the survey area. The denominations include one Baptist church, one Methodist church, one temple, and one Vietnamese Martyrs congregation. The oldest of these congregations is the Arlington United Methodist Church (000-2221), however, the present building was erected in 1945. The oldest building recorded is located at 915 South Wakefield Street (000-2243), which is presently occupied by the Blessed Vietnamese Martyrs Church. Also of note is the True Salvation Temple at 2116 South Nelson Street (000-2040), dating from 1949. This building was constructed for Daisy Robinson by builder Roger Pickenpeck.




Figure 25: True Salvation Temple (000-2040)

The Arlington United Methodist Church was established in 1859, holding its earliest services at Hunter's Chapel at the corner of S. Glebe Road and Columbia Pike (the present site of the Westmont Shopping Center 000-2207). The congregation was forced to worship in the homes of local residents after the chapel was destroyed during the Civil War. In 1870, services were held at the Old Columbia School House, and by 1894, a new Columbia Pike church was constructed. The growing congregation the church constructed the present church building at 716 South Glebe Road in 1945 (000-2221).

At the turn of the 20th century, the closest Presbyterian church for residents of Alcova and Columbia Heights was the Ballston Presbyterian Church at the intersection of North Glebe Road and Wilson Boulevard. By 1906, Miles Munson began to hold Sunday school class at his home for local residents (000-1728). That same year, a mission church was established under the direction of the Ballston church. Eventually independent, the Arlington Presbyterian Church erected their first church building in 1909 on the north side of Columbia Pike, about 200 feet west of Monroe Street. By 1919, a larger building was needed to house the growing congregation, and an addition was erected. Unfortunately, the original church was destroyed by fire on December 20, 1924.

The present site of the Arlington Presbyterian Church (000-2219) was purchased by the congregation on May 1, 1925. A prefabricated wooden building, known as the Little Chapel, was erected. In 1930, with funding provided by the national Mission Board, a new church building was constructed with seating for 240 worshippers. The ground breaking ceremony was held on October 12, 1930. The population of the congregation had increased greatly by the 1940s. In 1946, membership had grown to 605, rising to 725 by 1949. Luckily plans to expand the present building had begun in 1945. Local church architects, McLeod and Ferrara were retained and, by 1949, additional funding allowed for the construction of a new building. It was constructed by the Cowles Construction Company for a low bid of \$99,987 with the ground breaking held on June 26, 1949. Services were relocated to the Colonial Revival building on May 21, 1950.




Figure 26: Arlington Baptist Church (000-2041)

The Arlington Baptist Church was established on January 25, 1928, although a church building was not constructed until 1930. Services were originally held at Springhill Farm [Alcova] (000-2017) at 3435 South 8th Street until the building was completed. This wood frame church was located at 3600 South 7th Street, being enlarged by a wing addition in 1932. The enlargement was a notable indication that the modest church building was proving to be too small for the growing congregation. In 1940, architect H.L. Cain was contracted to design a new brick church building in the popular Colonial Revival style. The building was completed in 1941 for a cost of \$19,400 by the Offutt Construction Company. By 1951, it was enlarged by a wing addition designed by McLeod and Ferrara. This addition prompted the relocation of the original wood frame church building to the west. The second church building was renovated and enlarged again by architects J. Raymond Mims and Sons.

Page No. 1

ARLINGTON COUNTY SURVEY: RELIGION THEME REPORT

	VOHR ID #	PROPERTY NAME	ADDRES		DATE	RESOURCE(S)
	000-2040	True Salvation Temple	2116	S. Nelson Street	1949	Synagogue
	000-2041	Arlington Baptist Church	3600	S. 7th Street		Church
	000-2219	Arlington Presbyterian Church	3507	Columbia Pike	1930	Church
i	000-2221	Arlington United Methodist Church	716	S. Glebe Road	1945- 1947	Church
1	000-2243	Blessed Vietnamese Martyrs Church and Day Care Center	915	S. Wakefield Street	1920- 1936	Church

⁵ RECORDS IN THIS REPORT

THEME: SOCIAL

RESOURCE TYPES: Community Center

The Phase II survey of south Arlington County documented a single property associated with the Social Theme -- The Hoffman-Boston School (000-1665). The Hoffman-Boston School on South 13th Street in Arlington View was constructed in 1930 to provide additional facilities for the elementary level students in the Jefferson School District. The two-story building was designed in the Art Deco style with bricks laid in three-course Flemish bond and large metal frame windows. A distinctive architectural feature of the building is the vertical piers with geometric caps.

The building has served a dual purpose, functioning primarily as a school with social activities as a secondary service. Known as the Carver Community Center, the one-story addition was constructed on the north elevation of the main block of the school building in the late 1970s or early 1980s.

ARLINGTON COUNTY SURVEY: SOCIAL THEME REPORT

VOHR ID #	PROPERTY NAME	ADDRESS	DATE	RESOURCE(S)
000-1665	Hoffman-Boston School Carver Community Center	1415 S. 13th Road		School

1 RECORD IN THIS REPORT

THEME: RECREATION/ARTS THEME RESOURCE TYPES: Theaters

The Phase II survey of south Arlington County recorded a single property associated with the Recreation/Art Theme – the Arlington Theater (000-2214).

The booming motion picture industry required a building type of its own by the turn of the 20th century. In contrast to traditional theater design, whose lineage could be traced to antiquity, motion picture theater architecture in the United States drew on commercial building designs to accommodate melodramas, traveling shows, operas, and concert halls. Deriving from the traditional 19th century forms, which included storefronts, churches, hotels, royal palaces, and period revival styles, the modern motion picture theater conceptually had its source in the passion for the exotic and the desire for novelty. Selectively merging the old conventions with new requirements and symbols, familiar architectural remnants were used in motion picture theaters.

Once established, the motion picture theater evolved in both type and style, drawing from popular as well as elitist traditions. The appearance of feature-length films, which told an artistically edited story, coincided with the development of feature motion picture theaters. Movies in the 1910s and 1920s were silent adventures and romances, seldom very realistic and often set in an imaginary, exotic locale. Movie palaces were equally exotic and romantic in mood, seeking not to break the spell until the patron left the building. Amenities, such as lounges, ushers, and elaborate gathering spots, reinforced this ambiance. Architects of this period employed then-popular historical styles, stretching these styles to their limits in unheard of romantic fantasies. Necessary features such as the box office and marquee combined elements associated with both popular and serious entertainment. Marketing and advertising techniques were borrowed from commercial traditions, as well as the circus. Rich materials and fabrics, plush seats, draperies, chandeliers, lounges, and smoking rooms echoed grand hotels, government institutions, and private clubs. For the first time, builders and managers gave serious consideration to safety, sight lines, maximum capacity, heating, lighting, and ventilation. The impact of the expanded film format prompted higher ticket prices, reserved seats, scheduled showings, and longer runs.

By the mid-1920s, the motion picture palace, with all its trappings, was an accepted and cherished part of American life. Theater openings and movie premieres drew crowds far in excess of the number who could actually attend each show. The largest concentrations of grand-scale movie theaters were in the major metropolitan areas - Chicago, Los Angeles, and New York. Yet theater patrons in less populous cities such as Minneapolis, Seattle, Denver, and Washington, DC could take their pick from among ten or more palaces. Even small towns generally could boast one or two fancy movie houses, clustered along Main Street or around the town square. Traditionally, the nickelodeon owners had to purchase the two- or three-reel films, paying for the films by the foot. By the second decade of the 20th century, with the formation of the Hollywood studios and theater chains, leasing a motion picture to several theaters simultaneously became common practice. The early exhibitors

quickly expanded their operations to meet the increasing demand for and availability of films.

With the introduction of the talkies in 1927, the movie palace no longer needed to supplement the mechanical equipment with live entertainment. Whereas the traditional theater and early movie palaces had been designed around the stage and live performances, the new movie theater was planned around the projection booth and speakers. Sound required renovation of existing theaters to accommodate the speakers, while in new buildings, it often eliminated the need for a stage or orchestra pit. Theater owners responded quickly to these changes because of the popularity of the talkies and the money to be saved.

The heavy rush to build ever-more elaborate theaters in the late 1920s and early 1930s resulted in an overabundance of picture palaces with too many seats to fill. The economic hardships of the Depression eventually fostered some commercial creativity on the part of the theater owners. Extravagant promotional stunts were concocted in attempts to boost box office totals. Some theaters arranged for movie-stars to appear at grand premiers, while others could only offer contests sponsored by area businesses or charities. For the duration of World War II, promotional displays in the lobbies were replaced by booths selling war stamps and savings bonds.

Despite adversity, movie attendance peaked in the 1940s as the public embraced messages of patriotism and romance, and theater chains responded to the demand. Neighborhood movie houses reflected America's new emphasis on family and their love of the automobile, by showing up in suburban locations. As movies became films with a more serious attitude, the seemingly anachronistic ornate architecture and design disappeared from the buildings. Both product and process were stripped of their artificial decoration in favor of a more honest examination of life. In the late 1940s and 1950s, with the disbanding of studio-owned theater chains, the introduction of the television, and the emphasis on suburbanization, movie attendance declined. Eventually, customer amenities were reduced to nothing more than the refreshment stand. The vestiges of lighted signs were the only indications of a motion picture theater as the buildings evolved back into storefront spaces.

Built in profusion on valuable downtown city blocks, theaters incurred heavy losses and rising expenses. Thus, the over building of the 1930s led directly to the theatrical demolition derby of the 1960s.⁶ Theater owners responded with creative, although somewhat destructive, solutions to their problems. Some subdivided their auditoriums, occasionally piggybacking or twinning a screening room. More than a few owners chose to revive their long dormant stage apparatus to put on rock concerts, supplementing dwindling movie revenues. By the 1970s and 1980s, the era of preservation brought restoration of downtown picture palaces, while the construction of suburban multi-cinemas commenced.

⁶ David Naylor, American Picture Palaces: The Architecture of Fantasy. (New York: Prentice Hall Editions, 1981), p. 26.

The Arlington Theater was constructed in 1939 along the highly traveled Columbia Pike for C. F. Munson by builder A.H. Brooks. The prominent Art Deco theater, a common architectural style for theater design in the 1930s and 1940s, has the stylistic vertical thrust, ziggurat roofline, surface articulation, and eye-catching marquee and sign. The recreational use of the building is supported by the several commercial stores that flank the main theater entry and wrap around the corner of South Walter Reed Drive. The Arlington Theater is one of the most significant extant examples of this building type in the Washington, DC region.



Figure 27: Arlington Theater (000-2214)

ARLINGTON COUNTY SURVEY: RECREATION/ARTS THEME REPORT

		PROPERTY NAME Arlington Theater Arlington Cinema and Drafthouse Canton Gourmet Express Venus Stereo Systems Columbia Pike Artist Studio Karin's Hair-Nail Salon Don Alberto's Piza Edgardo's Pizza	2903 2911 2901 922 930 928	Columbia Pike Columbia Pike Columbia Pike Columbia Pike Walter Reed Drive Walter Reed Drive Walter Reed Drive Walter Reed Drive	DATE 1939	RESOURCE(S) Theatre
--	--	---	---	---	--------------	---------------------

1 RECORD IN THIS REPORT

THEME: COMMERCE/TRADE

RESOURCE TYPES: Specialty Stores, Professional and Financial Institutions

Populated by the commercial and trade industry today, south Arlington County historically was limited in the number of resources associated with the Commerce/Trade theme. Early businesses in the area were generally associated with the farm and agricultural industry; yet, because the need for agricultural produce was not within the boundaries of the rural county, the products were transported to the port cities of Alexandria and Georgetown. Small temporary commercial enterprises, such as retail stores and taverns, were located along the major transportation routes or at small crossroads to assist the local residents. These structures, however, did not survive the rapid growth and construction that occurred during the 20th century.

A total of twenty-eight properties associated with the Commerce/Trade Theme were recorded during the Phase II comprehensive survey of south Arlington County. Two distinct transportation corridors with concentrated commercial development were identified along Columbia Pike and South 23rd Street. The commercial resources were generally erected on lots previously improved by single-family dwellings, often with the domestic resources being rehabilitated for commercial use.




Figure 28: Besley Store, 310A South 4th Street (000-2147)

Illustrations of the conversion of domestic resources for commercial use was noted a total of six times throughout the survey area. Of particular note is the complex of buildings at 310 South 4th Street (000-2147) in Glen Carlyn. The first grocery store, operated by Edward

Hall, for the community was located at the corner of Carlin Spring Road and Third Street. Hall sold his business on March 25, 1912 to William Isaac Besley. Besley received his license as a retail merchant on May 1, 1912, continuing to operate the store until he was forced by financial difficulties to close in 1918. Within three years, Besley had constructed a country store on his property at Fourth Street and Carlin Spring Road. Dating from 1900 to 1915, the property presently contains a main dwelling, guest house, several sheds, and the original store. The one-story wood frame store, exhibiting the form of a shotgun house, is set to the south of the main dwelling, with a landscaped walk extending from the drive to the buildings. Besley continued to operate the modest store until his retirement in 1952.

With the influx of military and federal personnel to the metropolitan area, Arlington County entered its greatest phase of growth and development during the 1920s and 1930s. Consequently, vacant lots were improved with single-family dwellings, thus creating cohesive neighborhoods. By the latter part of the 1920s, the need for amenities to support the residential communities became apparent.

Within each of the planned communities, such as Aurora Highlands and Arlington Ridge, smaller roads and streets that extended from the major routes into the neighborhoods were being adapted for commercial use. This is particularly evident along South 23rd Street, where ten commercial properties were recorded. Extending from Aurora Highlands into Arlington Ridge, South 23rd Street was historically improved with wood frame single-family dwellings that were bungaloid in form and style. Three of these dwellings, now serving as commercial specialty stores and office spaces, have been identified in the Phase II survey: house at 539 South 23rd Street (000-1637), house at 543 South 23rd Street (000-1642), and the house at 526 South 23rd Street (000-1648).

Predominately dating from circa 1925, the remaining properties presently lining the eastern end of South 23rd Street were constructed as commercial stores, offices and restaurants. The one- to two-story resources are all constructed of masonry with brick foundations and chimneys. The roofs tend to be flat, composed of a built-up composite material. Some examples include the store at 523-525 South 23rd Street (000-1639), the store at 513-515 South 23rd Street (000-1641), and the commercial building at 529 South 23rd Street (000-1644).

As traditionally was the case with commerce and trade, commercial establishments began to be constructed along major transportation corridors in an effort to attract travelers. Arlington Boulevard, Columbia Pike, Walter Reed Drive, and George Mason Drive were quickly transformed into commercial corridors, supplying restaurants, specialty stores, and offices. While the highly traveled Columbia Pike has been substantially developed and redeveloped, numerous examples of the early 1920s and 1930s architecture is present. Twelve historic properties were recorded along Columbia Pike between the 2600 and 3000 blocks, exhibiting a variety of architectural styles ranging from Art Deco to streamlined commercial.




Figure 29: Old Dominion Bank (000-2201)

One of the most notable commercial building located in the area was the Old Dominion Bank (000-2201). This particular one-story building is constructed of brick, laid in five-course American bond, at the corner of Columbia Pike and South Walter Reed Drive. It was erected in 1900, making it the oldest resources documented that was associated with the Commerce/Trade theme. Historically, the building had a commercial style flat roof with pedimented entry opening. Now operating as the Bohsali Lebanese Restaurant, the building has a hipped roof clad in regularly placed Spanish tiles with exposed rafter ends. The original pedimented entry, circular medallions in the wall plane of the facade, and elongated semi-circular arched windows are extant.

Adjacent to the Old Dominion Bank is the Arlington Hardware Store at 2920 Columbia Pike (000-2203). This two-story brick building, laid in six-course American bond, is an excellent illustration of the 1920s commercial architecture that once completely line the pike. Traditionally, as seen at the hardware store, the buildings were modest in scale and sited at the roads edge. The location of the buildings allowed passers-by to be attracted by the architectural style of the resource, the ornate signage applied to the facade, and the merchandise displayed in the show windows. In contrast, the commercial facilities erected in the 1940s and 1950s tended to attract shoppers by supplying ample parking and a specialized grouping of stores. This is clearly illustrated at the Westmont Shopping Center at 3233 Columbia Pike (000-2207), which was originally designed in the Art Deco style.



Figure 30: Arlington Hardware (000-2203)



Figure 31: Westmont Shopping Center, 3233 Columbia Pike (000-2207)

ARLINGTON COUNTY SURVEY: COMMERCE/TRADE THEME REPORT

VOHR ID #	PROPERTY NAME	ADDRESS	DATE RESOURCE(S)
000-1329	Store, 805 20th Street, South	805 S. 20th Street	1936- Commercial
000-1391	House, 2205 Fern Street, South Realty Company	2205 S. Fern Street	1942 Building 1936- Single Dwelling 1942
000-1637	House, 539 23rd Street, South Astrology Readings By Flora	539 S. 23rd Street	1920- Single Dwelling 1936
000-1639	Store, 523-525 23rd Street, South Bangkok Gourmet Restaurant Subway	523 S. 23rd Street	1925- Commercial 1936 Building
000-1641	Store, 513-515 23rd Street, South China Restaurant Taco House Restaurant	513 S. 23rd Street	1925- Commercial 1935 Building
000-1642	House, 543 23rd Street, South Airport Motors Inc. Used Cars	543 S. 23rd Street	1925- Single Dwelling 1935
000-1643	Acme Supermarket 7-Eleven Convenience Store	426 S. 23rd Street	1930- Commercial · 1942 Building
000-1644	Commercial Building, 529 23rd Street, South Crystal City Sports Pub - Annex	529 S. 23rd Street	1936- Commercial 1942 Building
000-1645	Young Chow Restaurant	420 S. 23rd Street	1936- Commercial 1942 Building
000-1646	Arlington Fire Department Number 5 Jefferson District Fire Department Zavarella's Music	507 S. 23rd Street	1928 Fire Station
000-1648	House, 526 23rd Street, South Portofino Restaurant	526 S. 23rd Street	1930- Single Dwelling 1936
000-1671	House, 1719 14th Street, South	1719 S. 14th Street	1920 - Single Dwelling 1936
000-1690	Arlington Volunteer Fire Department Number 1 The Uncommon Market	1041 S. Edgewood Street	
000-1923	Hunter Station Finkelstein Store	2312 S. 2nd Street	1890- Depot 1905
000-2132	Arlington Village Center	2500 Columbia Pike	1905 1936- Shopping Center 1942
000-2147	House, 310 4th Street, South House, 310A-B 4th Street, South	310 S. 4th Street 310A S. 4th Street 310B S. 4th Street	1900- Single Dwelling 1915
000-2195	Fillmore Gardens Shopping Center Fillmore Shopping Center Attila's Turkish Restaurant Cecelia's Restaurant & Night Club Comic Book Store Nails For You CVS Pharmacy Sandy's Bloomers, Inc.	2601 Columbia Pike 2601 Columbia Pike 2601 Columbia Pike 2611 Columbia Pike 2603 Columbia Pike 2607 Columbia Pike 2615 Columbia Pike 2617 Columbia Pike 2619 Columbia Pike 2705 Columbia Pike	1948 Shopping Center
000-2197	Arlington Post Office Ski Chalet	2704 Columbia Pike	1925- Post Office 1936
000-2199	Commercial Building, 919-927 Walter Reed Drive, South and 2801 -2811 Columbia Pike	Drive	1936 1936- Commercial 1947 Building
000-2201	Old Dominion Bank Bohsali Lebanese Restaurant	2801 Columbia Pike 2900 Columbia Pike	1900 Commercial Building

Page No. 2

ARLINGTON COUNTY SURVEY: COMMERCE/TRADE THEME REPORT

VOHR ID #	PROPERTY NAME	ADDRE	SS ========		DATE	RESOURCE(S)
000-2203	Arlington Hardware	2920	Columbia	Pike	1920	Commercial Building
000-2205	Charles Building Specialty Cleaners Community Insurance Beathz International Hair Salon	3008	Columbia	Pike	1937	Commercial Building
000-2207	Westmont Shopping Center	3233	Columbia	Pike	1940	Shopping Center
000-2210	Arlington Animal Hospital	2624	Columbia	Pike	1936- 1942	Commercial Building
000-2212	Birds 'N Things	2628	Columbia	Pike	1936- 1942	Commercial Building
000-2216	St. Coletta Thrift Store	2919	Columbia	Pike	1936- 1942	Commercial Building
000-2218	A & P Food Store 7-11 Convience Store/El Puerto Restaurant/Pupusas	3003	Columbia	Pike	1938	Commercial Building

27 RECORDS IN THIS REPORT

THEME: FUNERARY RESOURCE TYPES: Cemetery

The number of resources within the south Arlington County survey area associated with the Funerary Theme is limited to one property: the Travers Family Cemetery (000-1757). This family cemetery is one of the rare examples of the funerary practices of the Antebellum Period (1830-1860) in Arlington County.

The dispersed settlement patterns of the Middle Atlantic region and the South often made the custom of churchyard burials impractical for all but those living close to the churches. As extensive plantations were established to facilitate the production of large scale cash crops such as tobacco, several factors often made burial in a churchyard problematical. As towns were located far apart, geographically large parishes were often served by only a single church, and transportation was difficult. The distance of family plantations from churches necessitated alternative locations for cemeteries, which took the form of family cemeteries on the plantation grounds. Usually established on a high, well-drained point of land, the family plots were often surrounded by a fence or wall. Although initially dictated by settlement patterns, plantation burials became the tradition once the precedent was set. Along with a variety of dependencies, agricultural lands, and other features, family cemeteries help illustrate the degree of self-sufficiency sustained by many of these plantations.⁷ Ironically, the oldest burial site at Arlington National Cemetery is the grave of Mary Lee Fitzhugh Custis, the wife of George Washington Parke Custis. Typical of family cemeteries, the burial site of Mary Custis, who died in 1853 at the age of sixty-five, is located approximately 100 yards to the north of Arlington House.

The Travers Family Cemetery (00-1757) is one of the best examples of the family cemetery dating from the Antebellum Period revealed in Arlington County. Relocating from Virginia, the John Travers family settled in the area now known as New Arlington-Douglas Park as early as 1832, purchasing a thirty acre parcel of land at the intersection of Columbia Pike and Glebe Road.⁸ The earliest graves in the cemetery, MET (1830) and WT (1832), predate the Travers' purchase of the land, suggesting the graves were moved to this location. John Travers died in 1837 at age 34 and was buried in the family cemetery. Within a year, Elizabeth Travers married William P. Taylor (1813-1866), a farmer who was nine years her junior.

By April 1851, the Travers land, which had been increased to seventy-four acres, was subdivided into six lots for Elizabeth and each of her five children. Lot 2, which included the cemetery, was allotted to Mary Ann Travers, the youngest of the family. Six years later,

⁷ Elisabeth Walton Potter and Beth M. Boland, National Register Bulletin 41: Guidelines for Evaluating and Registering Cemeteries and Burial Places (Washington, D.C.: National Park Service, Interagency Resources Division, 1992), p. 4.

⁸ The following documentation regarding the Travers Family Cemetery was gleaned from "Historical and Genealogical Study of the Travers Family Cemetery 1309 South Monroe Street, Arlington County." The report was produced by Robinson and Associates of Washington, D.C. in September 1989.

it has been documented that only one of the seventeen identified burial sites at the cemetery contains the remains of a non-Travers family member. The sister of neighboring family friends, Dretta Doremus Whiteraft (1862-1900) was "buried in a private cemetery at 1309 South Monroe Street, Arlington" as stated in family records. The archaeological investigation addressed the tradition of "unmarked" graves in the Middle Atlantic and Southern United States during the colonial period and 19th century. Additionally, wooden grave markers were often utilized to memorialize the deceased, however, this type of marker was impermanent and quickly deteriorated. Thus, because of the vast number of Travers descendants living in the area from 1832 to the early part of the 20th century, it appears probable that more than the identified seventeen burials took place at the family cemetery.

after her marriage to John W. Clement, Mary Ann sold the four-and-a-half-acre tract for \$400 to her brother Henry W. Travers.

Located a quarter mile south of the Travers property, the federal government seized Sewell Corbett's property as the site of Fort Berry, which was erected in June 1863 (now the site of the dwelling at 3525 South 17th Street -- 000-1770). With the officers' quarters and mess hall located adjacent to the Travers, the cemetery was the site of food preparation during the Civil War. It was depicted on an 1861 map published by the U.S. Army Corps of Engineers, noting the boundaries of the graveyard as 100-150 feet wide and 450-500 feet long.

By the early part of the 20th century, the land on which the Travers Family Cemetery stood was subdivided by Seymour Henson, a direct descendent of Anna Travers Henson. In 1924, the cemetery plot was sold to Herbert A. Cleveland. Known as Lot 5, the property consisted of 6,419 square feet. In 1926, it was conveyed to Harry C. Morgan, who in turn sold it to William J. And Carrie M. Stuart in 1945. Between 1925 and 1938, a dwelling house with outbuildings was constructed on the property, directly adjacent to the grave markers. After 1952, the dwelling was razed, preserving the context of the family cemetery.




Figure 32: Travers Family Cemetery (000-1757)

Archaeological assessments conducted in 1989 at the Travers Family Cemetery indicate that there are two predominant types of markers: professional white marble stones and folk stones of a grayish hue. Of the seventeen visible grave markers, only the stone of Laura V. Whitehead was ornamented with carvings, depicting a closed hand with the index finger pointing to heaven. Based on historic family records, physical evidence and census records,

08/30/1997

Page No. 1

ARLINGTON COUNTY SURVEY: FUNERARY THEME REPORT

VOHR ID #	PROPERTY NAME	ADDRESS	DATE	RESOURCE(S)
			****	**********
000-1757	Travers Family Cemetery	1309 S. Monroe Street	1837	Cemetery

THEME: ETHNICITY/IMMIGRATION

RESOURCE TYPES: Properties that exemplify the ethos of immigrant or ethnic groups.

Only four extant resources associated with the Ethnicity/Immigration Theme were identified in this on-site survey, three of which were directly associated with the development of Butler-Holmes Subdivision in Central Arlington.

In March 1865, the Congress of the United States had established the Bureau of Refugees, Freedmen, and Abandoned Lands to help African-American citizens make the transition from servitude to freedom and from wartime to peace. Beyond the provision of assistance to African Americans, the Bureau maintained a number of settlements throughout the South and bordering states. These settlements began under the wartime supervision of the Union army and were managed by the Quartermaster's Department. Perhaps the most famous of the Freedmen's Villages was the community founded in 1863 on the grounds of Arlington House. This village superseded several temporary camps, including Duff Green's Row and Camp Barker in the District of Columbia, becoming a magnet for freed people throughout the area. As a model camp, Freedmen's Village attracted widespread attention and support from both the federal government and 19th-century reformers.⁹ The village proper is presently the site of the Arlington Cemetery, the Pentagon, and the complex system of roads that transverse the area.

The village originally consisted of approximately 100 frame houses that were to temporarily house African Americans. The freed men were required to work for their wages, saving enough to relocate to permanent housing elsewhere. However, many villagers tended to permanently reside in the community, thus, forcing the government to expand the boundaries and purchase additional acreage outside of the village proper. Known as the Arlington Tract, the additional land circumscribed Freedmen's Village. Despite attempts to disband the original village, approximately 148 families were documented as residing in the area in 1890. With the eventual phasing out of the village in the 1890s, residents relocated to nearby communities, such as Arlington View [Johnson's Hill], Nauck, East Arlington, Queen City, and South Washington. Many of these communities, as well as the remnants of the village itself, were destroyed by the construction of the Pentagon and its roadways.

⁹ "Freedmen's Village Museum: The Black Heritage Museum," (Arlington, VA: Arlington Community Foundation, n.d.), brochure.

Two prominent members of Freedmen's Village were William H. Butler and Dr. Henry L. Holmes (1856-1905). These gentlemen, upon being forced to leave the temporary government-supported village, jointly purchased a vast tract of largely undeveloped land adjacent to Fort Myer. The property was subdivided and sold, being referred to as the Butler-Holmes Subdivision. While the community attracted African Americans, it was not exclusive. The rectangular -shaped neighborhood community with its perpendicular roads is now known as Central Arlington.

In addition to being a successful developer, William H. Butler served the county as the Village and Superintendent of Roads for the County. In 1879, Butler constructed a wood frame Queen Anne-style dwelling at 2407 South 2nd Street (000-1916), which continues to be owned and occupied by the Butler family. The house at 2417 South 2nd Street (000-1889), was constructed in 1933 by a descendent of William Butler and continues to be occupied by a descendent of the family.



Figure 33: Butler House, 2407 South 2nd Street (000-1916)




Figure 34: Holmes House, 2803 South 2nd Street (000-1940)

Similarly, Dr. Holmes erected a modest Bungalow/Craftsman-style dwelling in 1918 at 2803 South 2nd Street (000-1940). In addition to his medical efforts, Dr. Holmes was appointed as the Commissioner of the Revenue for the County. Mrs. Henry Holmes continued to reside in the dwelling until her death in the 1960s.

Page No. 1

ARLINGTON COUNTY SURVEY: ETHNICITY/IMMIGRATION THEME REPORT

VOHR ID #	PROPERTY NAME	ADDRESS	DATE	RESOURCE(S)
000-1724	House, 1036 Highland Street, South Ethiopian Development Office	1036 S. Highland Street	1930	Single Dwelling
000-1889	House, 2417 2nd Street, South	2417 S. 2nd Street	1933	Single Dwelling
000-1916	Butler House	2407 S. 2nd Street	1879- 1889	Single Dwelling
000-1940	Dr. Holmes House	2803 S. 2nd Street	1918	Single Dwelling

⁴ RECORDS IN THIS REPORT

THEME: SETTLEMENT PATTERNS RESOURCE TYPES: Village and Town Plans

Planned Communities: Neighborhoods of Southern Arlington County

The commencement of the 20th century heralded major civic, social and governmental improvements throughout the county. By the 1920s, the character of the County had dramatically changed with rapid subdivision and development of suburbs such as Ballston, Cherrydale, and Barcroft. This suburban development is evidenced by the increase in the county's population, from 6,430 in 1900 to 16,040 in 1920. During the 1930s and 1940s, large numbers of houses and garden apartments were constructed throughout the county as Arlington kept pace with the expansion of Federal activities and the demand for housing throughout the metropolitan area. The rapid expansion and enormous development activity of the Northern Virginia suburbs in the 1960s and 1970s transformed the rural, community-based character of Arlington County to the predominately transient urban/suburban area it is today.

During the Phase I Survey of South Arlington, the development history of the communities of Glencarlyn, Nauck, Aurora Highlands, Arlington View, Arlington Ridge, Arna Valley, and Columbia Heights West were documented. Phase II continued with this effort, documenting New Arlington-Douglas Park, Alcova Heights, Arlington Heights, Foxcroft Heights, Central Arlington, and Barcroft.

New Arlington-Douglas Park

The New Arlington-Douglas Park community is the compilation of two separate housing developments: New Arlington and Douglas Park. The neighborhood development of Douglas Park, also spelled as Douglass Park, first began to appear on historic maps of Arlington County in 1927. This area was historically associated with Sewell B. Corbett, who owned vast acres of property throughout Arlington County in 1907. The newly developed community was bounded to the south by Fort Barnard, Four Mile Run and the Washington and Old Dominion Railroad; Fort Berry and Washington Avenue to the north-northwest, and the Washington-Virginia Electric Railway line and the community of Nauck to the east. About half of the original Douglas Park subdivision, the area southeast of what is now Walter Reed Drive, is now contained within the area of Nauck. The name Douglas Park may derive from the Douglas family, prominent residents of the county. William W. Douglas served as Supervisor for Arlington County between 1904 and 1907.

Similarly, New Arlington had been laid out by 1927. Larger in size, although less densely subdivided in the early years of development, the community was located to the north of

¹⁰ Nan & Ross Netherton, Arlington County in Virginia: A Pictorial History. (Norfolk, VA: The Donning Company, 1987), p. 106.

Douglas Park, south of Columbia Pike. The land had previously been associated with Edward Denterman, William H. Palmer and Sewell B. Corbett. By 1938, as indicated by historic maps, the two communities began to overlap, blending their streets, utilities and neighborhood activities. Later tracts encompassed in the area now known as New Arlington-Douglas Park community included John Travers' Addition, the Joel Whitehead estate, C.B. Munson's Second and Third Additions, the A.E. Dye Plan and the R.R. Dye Plan Subdivision.

Many of the older buildings, predominately located along South Monroe Street, date from the latter part of the 19th century to the early 20th century. Constructed prior to the establishment of the community in 1927, the Queen Anne-style buildings are larger in scale and plan than the more modest Bungalow and Colonial Revival-style dwellings dating from the 1920s through to the 1940s. The construction of these grander dwellings in the Late Victorian period within the rural farm land was prompted by the establishment of the Washington, Arlington, and Falls Church Electric Railway lines, extending as early as 1900 from the District to Rosslyn to Nauck. This streetcar line not only greatly impacted the development of New Arlington-Douglas Park, but spurred residential construction in Central Arlington, Nauck, and Columbia Heights.

Documented on Sanborn maps, the community of New Arlington-Douglas Park developed sporadically during the 1920s-1930s period of planned growth on narrow rectangular lots improved by single-family freestanding dwellings. The streets and alleys were laid in a grid-like pattern between the previously established crossroads and major transportation routes such as South Glebe Road, Columbia Pike, and the Arlington County and Fairfax Railway that originally marked the county. The great influx of military and federal personnel during the years of World War II prompted the construction of housing and commercial amenities, thereby establishing New Arlington-Douglas Park as a densely populated residential neighborhood.

Spurred by the vast development by the middle part of the 20th century, apartment buildings and commercial structures developed along the historic routes, depleting the area of many of its mid- to late-19th-century resources. The development of the 1930-1940s, however, remained largely intact to provide a contained residential community, circumscribed by this later growth. The 125 properties recorded tended to exhibit the modest bungalow form with small concentrations of late Victorian Queen Anne-style dwellings. Infill dating from the 1950s, generally in the form of a "Cape Cod," are interspersed throughout the large community, although they were not included in the survey.

Alcova Heights

The neighborhood known today as Alcova Heights was purchased in 1915 from the Young-Gray estates by the Columbia Land Company. In 1921, this company was dissolved, however, and its holdings transferred to the Alcova Improvement Company with Judge Joseph Cloyd Byars as president. A former state senator, Byars subdivided the tract into

lots measuring 50 and 100 feet in width, selling each for five cents per square foot. Many of the present property owners in the community purchased their land directly from the Improvement Company, improving it soon after buying the land.

Due to the community's location near the trolley and two major transportation routes --Columbia Pike and Glebe Road, Alcova Heights became a popular Washington, DC suburb by the latter part of the 1920s. The residential community is bounded by Glebe Road on the east, Doctors Branch on the west, Columbia Pike on the south, with South 6th Street and the Arlington Hall Station (00-0018) to the north.

A total of 107 properties were documented from the Alcova Heights community, ranging in date from the 1847 Springhill Farm (000-2017) to the 1945 Arlington United Methodist Church. The majority of the domestic buildings date from 1920-1930. The common form is that of a modest bungalow, predominately constructed of wood frame with Craftsman-style detailing. The buildings tended to be one to one-and-a-half stories in height with full-width front porches.

Arlington Heights

Originally settled by farmers who worked the land themselves or with indentured servants, Arlington Heights was comprised of the vast stretch of rolling farm land included in the Arlington Estate owned by the Custis family. During the Civil War, federal troops occupied the "Arlington Heights across from Washington," which afforded them a protective vista over the nation's capital. Reduced by development, the Arlington Heights community presently is bounded by Arlington Boulevard on the north, Fillmore Street and Walter Reed Drive on the east, Columbia Pike on the south and Glebe Road to the west.

The neighborhood is predominately comprised of freestanding single-family dwellings with garden and high-rise apartments and mixed commercial establishments occupying the perimeters. Seventy-two properties were documented in Arlington Heights, ranging in date from the 1890s to the 1950s. The wood frame Queen Anne and Colonial Revival were noted, as were numerous examples of the Bungalow/Craftsman style in the northern portion of the neighborhood. Later development is scattered with pockets of two-story Colonial Revival brick dwellings concentrated along South 6th Street and the streets branching off to the north and south.

Foxcroft Heights

Like Arlington Heights, the Foxcroft Heights neighborhood was originally part of the vast stretch of farm land included in the Custis family's Arlington estate. In 1861, the property was seized by the government for nonpayment of taxes. In the years following the Civil War, the area to be known as Foxcroft Heights was owned by R. Swallow Brown with John W. Clark and Stevens Lodge as adjoining neighbors.




Figure 35: 900 Block of South Orme Street

By the early 1900s, after the land had been conveyed numerous times, the unimproved property became the site of speculative development as construction companies began to improve and develop the area as a residential suburb of Washington, DC. The Central Building Company, owned by the Kibler family, purchased the one-and-a-half acres of land that made up most of what is today known as Foxcroft Heights. Between 1935 and 1940, the property was subdivided for the construction of freestanding single-family dwellings and rowhouses. Simultaneously, the landscape that encompassed the community was rapidly changed by the expansion of nearby government facilities, such as the Navy Annex in the early 1940s and the Pentagon between 1941-1943. With the exception of several parcels, including the area encircled by South Orme, Ode and Oak streets in the southwestern section of the community near Columbia Pike, much of the land has since been developed by the federal government.

The Foxcrost Heights community is located within Neighborhood Service Area G, along the southern boundary of Arlington Cemetery. Bounded by Shirley Highway, the neighborhood is located to the southwest of the Pentagon and northeast of Central Arlington. Eighteen properties were recorded in the community of Foxcrost Heights. The dwellings of this area are virtually identical in form, detailing, and massing. They are front and side gable one-story brick buildings with a variety of porch types. There is an enclave of Tudor Revival rowhouses, constructed of brick, and several 1950s high-rise apartment buildings. All of the properties included in the survey date from 1935.

Central Arlington

As is typically the case with neighborhood communities in Arlington prior to 1900, Central Arlington was a rural community, sparsely settled and devoted largely to farming. The first impetus to growth occurred in 1882 when Henry Louis Holmes and William H. Butler, both respected African-American community leaders, purchased the land west of Fort Meyer. Known as the Butler-Holmes subdivision, the land was subdivided and sold as lots for residential development. Originally a resident of Freedmen's Village, Butler and his brothers relocated to the neighborhood, improving it with substantial freestanding dwellings.¹¹



Figure 36: Butler House (000-1916)

William H. Butler and Henry Louis Holmes each held public office in the county prior to their real estate development ventures -- Holmes served as Commissioner of Revenue between 1876 and 1903, as well as being one of the first officers of St. John's Baptist Church; Butler served as Superintendent of Roads in 1879 and later as Superintendent of the Poor. Descendants of William H. Butler continue to occupy several of the original dwellings constructed in the Butler-Holmes subdivision along South 2nd Street. The

¹¹ Rose, pp. 125 and 130.

¹² Netherton, p.87-88.

¹³ Rose, pp. 125, 130.

second home of Dr. Holmes (000-1940), erected in 1918, is located at 2803 South 2nd Street, while the 1879-1889 home of William Butler is located at 2407 South 2nd Street (000-1916).

Despite the subdivision of the lots, the community grew slowly during the latter part of the 19th century. By 1900, however, development was greatly impacted by the establishment of the Washington, Arlington, and Falls Church Electric Railway Company streetcar lines that connected the community to Rosslyn, Georgetown and the District of Columbia. Prior to 1917, the Hunter Trolley Station (000-1923) was established in the subdivision, thus allowing for a more direct connection to the nation's capital. The modest streetcar station is located on South 2nd Street just south of where the Washington, Arlington, and Fairfax Electric Railway line intersected with the trolley line.

Not mentioned on historical maps prior to 1927, the community of Central Arlington was historically part of Arlington Heights. Historically, the area contained the site of Civil War Fort Craig and the Arlington Wireless Station, now the Arlington Naval Radio Station on South Courthouse Road. As labeled on a 1917 map, the northern section of Central Arlington, to the north of South 2nd Street, was known as Penrose. Prior to 1927, this area was the most densely populated and improved neighborhoods of Central Arlington.

Because of the area's easy accessibility by trolley and the location of the station, the neighborhood witnessed the vast development and the construction of a number of single-family dwellings between 1900 and 1930, many of which are still extant. The rural aspect of the community was largely retained prior to the 1930 construction of Arlington Boulevard by open green space, reminiscent of the farming industry that historically sustained the area. This open landscape was further accented by the rural nature of the adjoining Arlington Cemetery. The construction of Arlington Boulevard, in addition to the tremendous development needs of World War II-era government, increased land values and encouraged the erection of many contemporary buildings. Continuing as established in the early part of the 20th century, however, Central Arlington is almost exclusively a single-family community with low-density, multi-family apartments and small commercial enclaves predominately located along South Wise Street, Columbia Pike and Arlington Boulevard.

Presently, Central Arlington is bounded on the north by Arlington Boulevard, Walter Reed Drive/ South Fillmore Street on the west, South 9th Street to the south and South Courthouse Road to the east. Central Arlington is comprised of modest working-class, single-family dwellings, the majority of which were constructed between 1910 and 1960. The streets are generally narrow and organized in a grid pattern. Some notable exceptions are South 6th and South 2nd streets. The width and curvilinear path of South 6th Street is largely due to its location over and along a former streambed, which prior to the late 1940s, ran alongside the dirt road.

The residential neighborhood of Central Arlington is bordered on the main transportation arteries by several large apartment buildings and office complexes. The most notable garden apartment complex in the area is Fillmore Gardens (dating from 1942-1948), located on

Walter Reed Drive between South 6th and South 8th streets. Intrusions into the historic fabric includes several winding streets populated by 1960s and 1970s modest ranch-type houses, and scattered enclaves of 1980s townhouse rows.

A total of 107 properties were recorded in the Central Arlington area, dating from the 1870s Butler House to the 1948 Fillmore Gardens Shopping Center. Substantial concentrations of late-19th- and early-20th-century domestic dwellings are found in the vicinity of South 2nd Street. The vast majority of the 20th century buildings are one-and-a-half to two stories in height with Bungalow/Craftsman and Colonial Revival-style detailing.

Barcroft

Barcroft was originally surveyed by George Washington in the mid-18th century as *Washington's Forest*. George Washington Parke Custis, who eventually inherited the land, established the Arlington Mill on Four Mile Run near Columbia Pike in the early 19th century.

Named the Custis Mill Tract of Washington's Forest, the land was purchased in 1880 by Dr. John Wolverton Barcroft. Barcroft, for whom the community was later renamed, had moved to Virginia in 1849 from New Jersey, settling on Columbia Pike beyond the county line at Holmes Run. A graduate of the Philadelphia Medical College, Dr. Barcroft operated the Arlington Mill until the Civil War when he was forced to relocate to New Jersey. The mill was eventually destroyed by Federal troops after the Second Battle of Bull Run. Having returned to Virginia after the war, Barcroft reconstructed the Arlington Mill, renamed the Barcroft Mill, on the original foundations, thus establishing it as one of the largest mills on the eastern seaboard.¹⁴

Eventually the land was owned by Frank Corbett, whose family had been purchasing land along Columbia Pike since the 1840s. The community of Barcroft evolved from a small subdivided portion of Corbett's 262-acre Cedar Hill Farm that was located on Columbia Pike at Four Mile Run. The subdivided Corbett property originally extended along Columbia Pike from what is currently known as George Mason Drive and South Taylor Street to Fairfax County. The community began to develop beginning about 1892, and the first dwelling was erected on Arlington Avenue by Annie Doremus on the first of two privately purchased lots. Upon the death of Frank Corbett in 1898, his executors sold two additional lots to Edgar Klemroth, who constructed a dwelling in 1900. In 1903, the farm and the unsold subdivided lots were purchased by Abigail G. Fox from the Corbett estate. 16

¹⁴ Eleanor Lee Templeman, Arlington Heritage (Arlington, VA: Templeman, 1959), p 84.

¹⁵ Templeman, p. 84.

¹⁶ Land Records of Arlington County, Liber DB 107, Folio 299.

In 1904, the village of Barcroft was re-surveyed, altering block sizes and changing street names.¹⁷ Together with her son-in-law, developer Stephen P. Wright, Mrs. Fox began to allocate lots intended for residential use. The *Barcroft News* often contained advertisements for undeveloped lots and houses in Barcroft, available through Stephen Wright.¹⁸ Fox and Wright attempted to attract city inhabitants to the developing suburban village, proclaiming Barcroft as a commuter town with "fresh country air." In 1908, B. F. Perrow, of Remington, Virginia, was retained by Fox to build houses on the subdivided property. Perrow constructed approximately 30 houses, using rock from the local stone quarry to erect the foundations.

As early as 1850 the first steam rail line, the Southern Railway, was constructed in the area with a stop at Columbia Pike for passengers, grain for the mill, and live animals. By the early years of the 20th century, many Barcroft citizens commuted to Washington, DC on the electric railroad along Four Mile Run, known as the Washington and Old Dominion Railroad. This railroad connection proved essential until paved roads offered more convenience for motorized vehicles. The population of Arlington County increased from 4,258 residents in 1890 to 16,040 residents in 1920.¹⁹ The character of the county, originally rural and agricultural, had been transformed to a suburban community. The railroad, in addition to the establishment of a post office in circa 1900, facilitated the growth of Barcroft along Columbia Pike to the north and east. By 1905, the village of Barcroft contained a mill, railroad station, a store, a blacksmith shop, a cattle pen, a stone quarry, a farm implement shop, and approximately twenty residents.²⁰ The community of Barcroft was often the focus of political surveys in the early to middle 20th century, as its population profile was considered to be representative of the nation at large.

Walter O'Hara was one of the most prominent local builders in the Barcroft area, responsible for the construction of several hundred domestic buildings between 1918 and 1952.

The seventy-six domestic properties of Barcroft are predominately wood frame Bungalows dating from the turn of the 20th century to the 1940s. These buildings are one- to one-and-a-half stories in height with the stylistic porches and low lying roofs. A vast number of two-story Colonial Revival-style buildings with side gable roofs were recorded in Barcroft as well. Later development, generally located to the north of Pershing Drive, tends to be of brick construction in the Colonial Revival style in a "Cape Cod" form.

¹⁷ Land Records of Arlington County, Liber DB 110, Folio 53.

^{18 &}quot;Own Your Home," *The Barcroft News.* Volume I, #10 (Barcroft, Virginia: October 12, 1903); "Barcroft Lots Are 100 x 250 Feet," *The Barcroft News.* Volume I, #8 (Barcroft, Virginia: September 14, 1903).

¹⁹ National Archives, Record Group 29: "Records of the Bureau of the United States Census." 1880, 1900, 1910, and 1920 census for Arlington County, Virginia.

²⁰ M. Louise Payne, "Barcroft's History Goes Back to Second Battle of Bull Run," *The Daily Sun*, Arlington, Virginia. April 15, 1955.

Page No. 1

ARLINGTON COUNTY SURVEY: SETTLEMENT PATTERNS THEME REPORT

VOHR ID #	PROPERTY NAME	7 100 60 4 5 00 40 40					RESOURCE(S)
000-1916	Butler House	2407			Street	1879- 1889	Single Dwelling
000-1940	Dr. Holmes House	2803	S.	2nd	Street	~ ~ ~ ~	Single Owelling
2 RECORDS IN	THIS REPORT						

THEME: ARCHITECTURE/COMMUNITY PLANNING

The majority of buildings in the survey area, typically the domestic, were constructed for a particular function and often were influenced by the forms, materials, details, or other features associated with the architectural styles that were currently in vogue. The survey area exhibits architectural detailing drawn from high-style examples commonly found in urban communities which commonly served as laboratories for styles. As these new trends were spread from the cities to the suburbs and to the rural communities, the styles were modified to accommodate smaller resources, utilizing varied materials that typically reduced construction costs.

Characteristically, buildings in a rural context did not consciously attempt to mimic current fashion, but instead provided shelter using the technology of the period. Often referred to as vernacular or folk housing, these rural buildings did, however, incorporate stylistic detailing and popular ornamentation, if only in a diluted state. The ornament was often just a distinguishing characteristic, without necessarily revealing a relationship to the building's function. Similarly, the 20th-century dwellings of suburban residential neighborhoods were often constructed to provide densely populated residential housing that was economically affordable while still in fashion. Typically, form took precedent over style and fashion, which often employed the actual structural materials to serve as architectural ornamentation. This is the case with the Bungalow/Craftsman-style dwellings, detailed with exposed rafters, brick and wood supporting posts, and molded concrete block foundations.

The survey of south Arlington County, which experienced its greatest surge of development and growth during the early part of the 20th century, contains fifteen different styles and forms of buildings. Largely domestic, the buildings' styles range from Gothic Revival to International, with the Bungalow/Craftsman and Colonial Revival styles dominating. Notably, several styles identified during the Phase I survey were not recorded in Phase II. This includes the Prairie style, Shingle style, Late Victorian and Late 19th and 20th century Revivals, and Federal.

Greek Revival Style

The Greek Revival adhered strictly to the Greek orders and systems of proportion and ornament, whereas the previously employed Federal style was derived from the Palladian ideal of ancient Roman design. Modeled on English precedents, the Greek Revival style was imported to America and spread rapidly along the coast and into the frontier. Linked by an educated elite to the ideals of ancient Greek democracy, it became associated with the young democratic government and was considered a natural choice for civic monuments. As a stylistic influence, the Greek Revival filtered down to even the most modest of rural farmhouses. Grander houses generally featured a columned portico supporting a triangular pediment — as on a Greek temple. Country builders accomplished the same effect simply by

turning the gable end of a house to the street, boxing in the gable with a triangular raking cornice, adding pilasters to the corners, and painting the building a pristine white.²¹

The Greek Revival style, extending from 1825 to 1860, was extremely popular in Arlington County during the Antebellum period, although few examples are extant. Five domestic illustrations of the style were noted, typically dating from the latter part of the 19th century, however.

One of the oldest domestic resources documented, Springhill Farm (000-2017), exhibits much of the high-style detailing and form associated with the Greek Revival style. This includes the side-passage plan, steeply pitched side gable roof, standardized window openings, and heavy cornice with returns. Although this original circa 1847 building has been encompassed within a Classical Revival-style 1920s addition, it retains much of its fine Greek Revival detailing.

More vernacular interpretations of the style are the unassuming one-and-a-half-story dwellings at 1533 South 11th Street (000-1658) and the house at 1006 South Queen Street (000-1653). Dating from the latter part of the 19th century, these wood frame buildings originally had narrow shot-gun plans that have been substantially altered. Yet, the buildings retain the low-pitched front gable roofs and molded lintel caps indicative of the style.

²¹ Carley, p. 100.




Figure 37: House, 1703 South Oakland Street (000-1783)

In form, the dwelling at 1703 South Oakland Street (000-1783) is an excellent illustration of the Greek Revival style. The building has a central-passage plan, extending three bays in width and two bays deep. It has the stylistic low-pitched roof and overhanging ogee-molded cornice with returns. The wood frame building is a late example of the style, dating from the 1890s.

Gothic Revival Style

The Gothic Revival was the first of the Victorian-era styles to challenge the symmetry and ordered reason of Classicism. Brooding and romantic, it was influenced by the Picturesque Movement, with vaulted ceilings, battlements, lancet-arched windows, and tracery all

suggesting the mysterious architectural vocabulary of a distant past. Popular in the 1830s and 1840s, the Gothic Revival was well suited to the dark brownstone increasingly used for the urban rowhouse, but it was most commonly applied to the large country "villa" and to the small cottage, the first house type in America designed specifically for the middle class. The domestic structures constructed during this period were influenced by architectural styles published in house plan books, such as Alexander Jackson Davis's Rural Residences published in 1832 and Andrew Jackson Downing's Cottage Residences in 1842. The most common style of the middle to late 19th century, the Gothic Revival style, dominated rural communities as it was compatible with the natural landscape. The style was identified by its steeply pitched roof, decorative bargeboard, and one-story porches with flattened Gothic arches. The influences of the Gothic Revival style, particularly the steeply pitched roof and pointed arches, continued until the end of the 19th century.




Figure 38: House, 4812 South 18th Street (000-2250)

Within the survey area, four buildings were found to exhibit the Gothic Revival style, three domestic and one church. Modest in detail when compared with the traditional Gothic Revival-style buildings, the dwelling at 4812 South 18th Street (000-2250) is a very late example of the style, dating from the 1890s. Although altered, the two-story building retains its symmetrical plan and steeply pitched cross gable roof. Also significantly altered, the Symond's House (000-1831) and Sunnydale Farm (000-1327) exhibit the same steeply pitched cross gable roofs. All of the dwellings have central passage plans and full-width front porches. The Blessed Vietnamese Martyrs Church at 915 South Wakefield Street (000-2242) also exhibits the architectural trends of the Gothic Revival style with its lancetarched windows.

Italianate Style

Well represented in pattern books, the Italianate style emerged in the 1830s along with the Gothic Revival and eventually proved to be even more popular, lasting into the 1870s. With square towers, asymmetrical plans, broad roofs, and generous verandahs, the rambling Italianate houses that began to appear in both the suburbs and the countryside were rather free and highly romanticized interpretations of the villas of Tuscany, Umbria, and Lombardy. During the mid-1800s, the Italianate style was enthusiastically adapted for urban rowhouse architecture and reached its zenith in the brownstone-fronted rowhouses of New York City, characterized by ornate door and window designs, weighty bracketed cornices, and high stoops with robust cast-iron stair rails.²²

The survey recorded three Italianate-style buildings, all of which are domestic in use. One of the best examples of the style is the Schaaf House (000-2135) at 5729 South 2nd Street. Constructed in 1880, the wood frame house has a central-passage plan with a prominent square entry tower at the facade. Characteristic of an Italian villa, the tower has the archetypal narrow paired window openings, front gable roof, and rafter ends emulating brackets. The two-and-a-half-story dwelling has a full-width front porch finished with a half-hipped roof supported by chamfered posts. The porch is accentuated by scrolled brackets and rafter ends.




Figure 39: Schaaf House (000-2135)

²² Rachel Carley, *The Visual Dictionary of American Domestic Architecture*, (New York, NY: Henry Holt and Company, 1994), p. 143.

The two other examples include the house at 1102 South Queen Street (000-1651) and the house at 2415 South 1st Street (000-1932). The two-story house at 1102 South Queen Street has been substantially altered by stone-like cladding, aluminum siding, and new roofing and cornice materials; yet the Italianate form traditionally associated with urban rowhouses is clearly evident. The abandoned house at 2415 South 1st Street is one of the most significant resources identified in the survey, dating from the middle part of the 19th century. The brick building, now reoriented by the laying of the roads, displays the archetypal front gable roof, segmentally arched openings, and side-passage plan.

Italian Renaissance Style

The Italian Renaissance style, directly inspired by the great Renaissance houses of Italy, was one of the most popular of the Beaux Arts design modes, lasting from the late 1800s until the 1920s. While the Victorian Italianate was essentially a loose interpretation of Italian architecture, drawn primarily from pattern books, the Italian Renaissance style took a much more academic approach, with design features often copied directly from actual Renaissance landmarks. Roman, Florentine, and Venetian prototypes — ducal palazzi or country villas — were transformed into American "palaces," primarily in cities such as New York and fashionable resorts like Newport, Rhode Island.²³



Figure 40: Central Control Building at VDOT Complex (000-1990)

²³ Carley, p. 179.

A single resource was identified in the survey of south Arlington County that exhibited the fashionable Italian Renaissance style — the former domestic building located at the VDOT Complex (000-1990) on Columbia Pike. Historically the main dwelling of a poultry farm, the building was constructed circa 1915. Distinctive stylistic elements include the broad overhanging eaves, accentuated lintels and surrounds, and semi-circular arched openings. It is covered by the typical low-pitched hipped roof and has brick stringcourses, arched porch recesses, and paired casement windows.

Queen Anne Style

Among the attractions generating considerable interest at the 1876 Centennial Exhibition in Philadelphia were several English buildings designed in the Queen Anne style, which would prove to be widely influential in America from the 1870s until the turn of the century. The style was identified with the Scottish-born architect Richard Norman Shaw and his followers, whose domestic work in England was a tremendously free and eclectic hybrid of forms drawn from a range of sources, including Classical, Tudor, and Flemish architecture. The Queen Anne style dismissed the impractical Gothic by emphasizing human scale and domestic comforts. Its facades showed a great variety, featuring projecting oriels, bay windows, and odd rooflines. It was also rich in texture, with cut and molded brick, terracotta, and ornamental plaster. The open, asymmetrical plan centered around a "great hall" with an enormous fireplace and cozy built-in inglenooks.

In America, the style found an exuberant expression in wood, and frequently incorporated Classical columns and decorative motifs borrowed from our own colonial architecture. The Queen Anne style was favored for everything from rowhouses to sprawling seaside retreats, whose designs frequently came from pattern books. All were resplendent in patterned shingles, spindles, brackets, and curlicue cutouts; many boasted ample verandahs, turrets, and sleeping porches.²⁴

²⁴ Carley, pp. 154-155.




Figure 41: King-Hilder House (000-2136)

Fifty-seven Queen Anne-style resources were identified in the survey area, all domestic resources. Examples of the style are the house at 1301 South Monroe Street (000-1733), the house at 1541 South 11th Street (000-1655), the Butler House at 2407 South 2nd Street (000-1916), the Gables at 6 South Kensington Street (000-2130), and the Walter Ker Handy House at 4712 South 8th Street (000-2256). This style was predominately confined to the neighborhoods of Barcroft, New Arlington/Douglas Park, Central Arlington, and Glen Carlyn, all of which are neighborhoods that developed at the end of the 19th century along streetcar and/or railroad lines that extended from Washington, DC.

Two of the most ornate, high-style examples of the Queen Anne style noted in the survey were the King-Hilder House (000-2136) and the Jones-Boyd House (000-2148). Designed with an L-shaped plan, the King-Hilder House at 5501 South 3rd Street was constructed in 1891 by Major William King. Stylistic detailing includes the fancy-turned posts and sawn balustrade, steeply pitched multiple gables, single and paired elongated window openings, and scrolled sawn brackets.




Figure 42: Jones-Boyd House (000-2148)

The Jones-Boyd House at 5740 Arlington Boulevard was constructed by Walter Jones at the end of the 19th century. Significant as the second domestic building erected in the newly founded community of Glen Carlyn, the Jones-Boyd House has an ornate wrap-around porch with fancy-turned posts, brackets, and thin balusters. The main block of the building is covered by a steeply pitched hip roof that is obscured by the imposing front gable pediments. The pediments have paired window openings, raked cornices, and fish-scale shingles. The walls of the building are asymmetrically pierced by large 1/1 double-hung, wood sash windows that vary in width. The high-style dwelling was strategically sited on a corner lot that allows the eccentric embellishments to be studied from various angles.

Colonial Revival Style

Following on the heels of America's Centennial celebrations in 1876, the Colonial Revival style emerged in the early 1880s. The style, which borrowed heavily from early American architecture -- particularly Georgian and Federal buildings -- was largely an outgrowth of a new nationwide pride in the past and a rapidly growing interest in historic preservation. In the early phase, the Colonial Revival style remained the exclusive domain of fashionable architectural firms and was favored for the large residences of wealthy clients. Designs incorporated characteristic features of Colonial buildings, including Palladian windows, gambrel roofs, pedimented porticoes, columns, and Classical detailing such as swags and

urns, and crisp white trim. This new building type was larger, however, than its historic counterpart, with details also enlarged and plans laid out on a grandiose scale.

With the 20th century came a related interest in a variety of period styles, particularly the Colonial Revival style. As the style spread to the suburbs, it became more conservative in design and scale, and was often applied to modest residences. By the 1940s, the style was widespread, lasting to the present.

Within the survey area, 431 buildings have features that are largely associated with the Colonial Revival style. Colonial Revival was the most dominant style documented, gaining popularity by the 1930s. Identifying features of the style commonly found in the area include accentuated main entry doors, symmetrically balanced facades, single and paired double-hung sash windows, and side gable or gambrel roofs.

The larger examples are typically more detailed with quoins, corbeled brick chimneys, and fanlights. An excellent example is the freestanding five-course American bond brick dwelling at 1707 South Arlington Ridge Road (000-1434). The imposing building has a central-passage plan with Palladian-like windows flanking the main entry opening. Characteristic of the style, the main entry has a multi-light fanlight, heavily molded surrounds, and balustraded portico. The one-story portico has a semi-circular form with a flat roof supported by tapered Tuscan columns. The dominating side gable roof is pierced by three symmetrically placed front gable dormers and accentuated by the shallow boxed cornice with plain frieze.



Figure 43: House, 1707 South Arlington Ridge Road (000-1434)




Figure 44: House, 2611 South Lynn Street (000-1566)

A total of twenty of the Colonial Revival-style dwellings identified in this survey have gambrel roofs with a continuous shed-roof dormer. The dwelling at 2611 South Lynn Street (000-1566) exhibits the typical detailing of the style, including a pedimented entrance hood, an interior end brick chimney, and a steeply pitched gambrel roof that provides a full second story of floor space. Known as Dutch Colonial Revival, the dwellings are generally three bays wide, two bays deep with a central-passage plan augmented by rear additions.




Figure 45: House, 721 South 26th Street (000-1543)

Dating from the 1930s and 1940s, the one-and-a-half-story "Cape Cod" cottages exhibit the familiar detailing and form of the Colonial Revival style. This form provided an adequate and affordable housing mode for the massive population of working and middle class residents of Arlington County, while mimicking the fashionable style of the period. A popular form found throughout the survey area, the buildings are typically constructed of brick with side gable roofs and front gable dormers. The examples identified in Arlington County are typically three bays wide, two bays deep, with a central-passage plan. Detailing includes the flat door surrounds with shallow Tuscan pilasters supporting a slightly projecting entablature, a corbeled brick cornice on the facade, and rectangular 6/6 double-hung wood sash windows with brick sills.

A restricted variation of the Colonial Revival style lent itself well to the multiple-family twin buildings constructed in the 1930s-1940s in Aurora Highlands and the southern portion of Arlington Ridge. Two-and-a-half stories in height, the twin dwellings were constructed of brick with side gable roofs. As seen along South 26th and High streets (000-1531 and 000-1629), the facades are detailed with projecting front gable porticoes and boxed cornices.

Classical Revival Style

The Classical Revival was based on the Neoclassical architecture of 18th-century France and England. Popular in America between the 1890s and 1950s, the fashion favored the French Neoclassical, which provided a striking alternative to the ostentatious sculptural ornament associated with the Beaux Arts style. By contrast, the style was subdued and dignified, although equally monumental in scale. Facades were markedly symmetrical and punctuated by rhythmic rows of columns, windows and entry doors. A grand two-story portico often emphasized the centrality of the design.

Seven such examples were identified in the survey of Arlington County. Notable stylistic details noted during the survey include the end chimneys, symmetrical plan, and full-height entry porticoes. As originally designed, the entry portico of the house at 1706 South Arlington Ridge Road (000-1497) has a semi-circular shaped portico with Tuscan columns and pilasters. The flat roof of the portico is accentuated by the boxed cornice and wide frieze. The Classical Revival style is also demonstrated in the semi-circular-arched window openings of the front gable dormers.




Figure 46: House, 1706 South Arlington Ridge Road (000-1497)




Figure 47: North Elevation of Springhill Farm (000-2017)

The Greek Revival-style Springhill Farm (000-2017) was enlarged in the 1920s by a side addition that reoriented the main entry to the north. This elevation was then distinctively detailed with a two-story front-gable pedimented portico. The tympanum is clad with siding and edged with a raking cornice. Full-height Tuscan columns with fluting support the projecting portico. The illusion of an upper story on the portico is created by the metal balustrade at the second-story opening of the main block.

Tudor Revival Style

The Tudor Revival style of the late 19th and early 20th centuries was derived primarily from English Renaissance buildings of the 16th and 17th centuries, including those of the Elizabethan and Jacobean periods. These rambling, asymmetrically-massed mansions typically featured steeply pitched gables, decorative — rather than structural — half-timbering, and long rows of casement windows. By the early 20th century, the Tudor Revival style was adapted to the middle-class suburban house and eventually became especially popular for the affordable small houses of the 1920s and 1930s.

As the third most popular style noted in the survey for the second year, the Tudor Revival style was identified sixty-five times. These dwellings exhibit multi-gabled roofs; prominent brick chimneys typically attached to the facade; and steeply pitched roofs. The typical modest suburban version at 2321 South Joyce Street (000-1495) has a projecting entry portico, paired windows, and is constructed of brick with stone detailing. Note the steeply pitched gable ends with raking cornices on the north elevation that outline the main block of the building and the one-story wing.




Figure 48: House, 2321 South Joyce Street (000-1495)

One of the most outstanding examples in the survey area, 2336 South Nash Street (000-1446), has imposing front gables, paired and triple windows, and half-timbering. The two-story building is clad with random laid stone with a multi-colored slate tile side gable roof.




Figure 49: House, 2336 South Nash Street (000-1446)

Bungalow/Craftsman Style

The first thirty years of the 1900s witnessed a building boom for small single- and two-family houses, along with the detached "auto barn," or garage. This growth was spurred by a social movement dedicated to the improvement of housing, as well as another development on the American scene — the suburb. In 1900, more than 8,000 cars were on the road; just fifteen years later the number was well over two million. This increased mobility, along with improved railroads, created a demand for affordable housing within reach of the city.

Magazines led the way in introducing affordable housing to the newly mobile consumers. Among the most influential was Ladies Home Journal, which around 1900 published designs for small model homes — often in chalet and period styles — complete with plans for prefabricated frames, specifications for fireproofing, and such novel conveniences as electricity, plumbing, and gas ranges. The Craftsman was responsible for the widespread popularity of the Craftsman bungalow, a typically snug one-an-a-half-story house with a wide overhanging roof, a deep, wide entry porch, and simple interiors with built-in amenities such as cupboards and cozy inglenooks. For a few dollars a reader could purchase working plans for a house that could be built for as little as \$1,000. Ready-to-build houses could also be bought by mail-order from enterprises such as Sears, Roebuck and Company which would deliver the crated materials, fixtures, and assembly instructions for an entire house to the nearest railroad station.²⁵




Figure 50: House, 3211 South 7th Street (000-1993)

²⁵ Carley, p. 212; For a more detailed report on the mail-order dwellings, refer to the Domestic Theme.

The second most popular style and building form identified in the survey area is the Bungalow/Craftsman, with a total of 370 buildings out of 1015 surveyed (nearly 37%). These Bungalow/Craftsman-style buildings typically have low-pitched gable roofs, wide unenclosed overhanging eaves, and exposed roof rafters, decorative false beams under the eaves, and full-width front porches.

Overwhelmingly, the Bungalow forms documented in the survey have traditional Craftsmanstyle detailing such as exposed rafter ends, paired and triple windows, staggered wood shingles, and inset porches supported by tapered square columns set upon brick or concrete block posts. Yet, a significant number of Craftsman-style dwellings with irregular, nonbungaloid plans were recorded.



Figure 51: House, 3424 South 9th Street (000-2011)

Influence of the Craftsman style, especially in easily replaceable elements such as porches, is evident throughout the county. The Doremus-Marye House at 902 South Buchanan Street (000-2247) historically had a porch with a shed roof that wrapped around the southeast corner of the building. Set upon a brick pier foundation, the porch was ornamented with thin square posts and spindlework. The Craftsman trend prompted the replacement of the original posts with brick pier bases supporting tapered square columns.




Figure 52: Doremus-Marye House (000-2247), circa 1905



Figure 53: Doremus-Marye House (000-2247), 1997

Of particular note is the much altered bungalow at 4708 South 8th Street (000-2257), which dates from 1928. The front entry porch features an ornate concrete balustrade, which is complemented by the low boundary wall surrounding the property. The detailing of the balustrade and wall recall the work of John Joseph Early, a prominent local craftsman who developed a unique way of mixing and coloring concrete that allowed the material to be worked in a sculptural way. Early (born 1881) was responsible for the now-razed Arlington Trust Company Building in Rosslyn, the mosaic tiles at the reptile house of the National Zoo, Meridian Hill Park in Washington, DC, and the walks and stairs at the Iwo Jima Memorial.




Figure 54: Concrete Balustrade of 4708 South 8th Street (000-2257)

Mission/Spanish Colonial Revival Style

Spanish-inspired houses began appearing at the turn of the century in the form of the Mission style, which reflected a loose adaptation of features often found on Spanish Colonial mission buildings. Features such as shaped parapets and quatrefoil windows were often incorporated. In 1915, the California-Pacific Exposition opened in San Diego to inaugurate the Panama Canal. One of the great sites of the fair was the California pavilion: a romantic, slightly exotic building designed in a freely interpreted Spanish Colonial style by the fashionable architect Bertram Grosvenor Goodhue. Both the exposition and Goodhue did much to promote this more academic and sophisticated interpretation, which borrowed from a broad vocabulary of Moorish, Byzantine, and Renaissance detailing, often based on

actual prototypes in Spain. In vogue into the 1930s, the Spanish Colonial Revival was found primarily in the Southwest, California, and fashionable Florida resorts.²⁶

A total of three Mission/Spanish Colonial Revival-style buildings were identified, all of which were historically domestic. Typically asymmetrical in plan, the dwellings are modest in size, generally one-and-a-half to two stories in height. The examples are the dwelling at 1224 South Oakcrest Road (000-1274), the house at 2610 South Lynn Street (000-1568), and the former dwelling at 1036 South Highland Street (000-1724).




Figure 55: House, 1224 South Oakcrest Road (000-1274)

The dwelling at 1224 South Oakcrest Road (000-1274) is an example of the Spanish Eclectic form, a variation of this style. The three-bay-wide building has a hip roof, a form common in only about 10% of all Mission/Spanish Colonial Revival-style buildings. Modest in detail, it has smooth wall surfaces, replacement double-hung windows, regularly laid Spanish tile roofing, and a recessed main entry opening.

²⁶ Carley, p. 196.

Art Deco Style

The term "Art Deco" derives from the title of a 1925 Paris design fair, called the *Esposition Internationale des Arts Decoratifs et Industriels Modernes*, where numerous rooms in the style were on display. Art Deco had begun to appear in Europe before World War I. It was a curious blend of Modernism, history, and fantasy, influenced by the speed-infused aesthetic of the Italian Futurists and the mystical images of Mayan, Assyrian, and Moorish cultures. These, in turn, were expressed by the richest of materials: marble, colored terrazzo, chrome, and ebony.

Adopted in America primarily in the 1930s, the Art Deco style was seldom used for single-family houses, but reached its apogee in New York, Los Angeles, and Miami, primarily in apartment buildings and city skyscrapers, which seemed best suited to this style of applied, concentrated decorations. The style is noted for its smooth wall surfaces, usually clad with stucco, zigzags, chevrons, and other stylized and geometric motifs.²⁷

Six examples of the Art Deco style were documented, none of which were domestic. Building types recorded are the Westmont Shopping Center (000-2207), Arlington Theater (000-2214), the Young Chow Restaurant (000-1645), the Arlington Hardware Building (000-2203), the Acme Supermarket (000-1643), and the Hoffman-Boston School (000-1665).

²⁷ Carley, p. 228.

One of the best intact examples is the Acme Supermarket, now commonly known as the 7-Eleven Convenience Store, at 426 South 23rd Street. The buff colored brick building is rectangular in plan with large show windows, single-course brick stringeourses with perpendicular designs, and a limestone encircled entry surround. This surround is composed of a low-pitched segmental arch of limestone, embossed with urns and floral motifs.



Figure 56: Acme Supermarket (000-1643)

Moderne Style

Making a short appearance in America in the 1930s, the smooth-surfaced, flat-roofed Moderne-style house was an essay in streamlined geometry and stripped ornament except for an occasional frieze of horizontal grooves. Such streamlining was also reflected in the curving wall planes. It expressed not only economy of line, but also a fascination with the aerodynamics of speed and the romance of the locomotive, airplane, and the ocean liner. In domestic architecture, the Moderne style was used primarily for small, single-family houses, found in residential area of small cities, in suburbs, and in seaside communities.

Just four resources were identified that exhibit the Moderne style of architecture -- the house at 919 South Monroe Street (000-2123), the Fillmore Gardens Shopping Center at 2601 Columbia Pike (000-2195), the commercial building at 919-927 South Walter Reed Drive (000-2199), and the St. Coletta Thrift Store at 2929 Columbia Pike (000-2216).




Figure 57: House, 919 South Monroe Street (000-2123)

As the only domestic dwelling exhibiting this style, the house at 919 South Monroe Street is detailed with the identifying smooth wall surfaces, several flat roofs, ribbon windows, and curved corners. The north corner of the building is curved, marking the main entry of the building which has few openings. Constructed between 1936 and 1945 as indicated by historic maps, the building follows the streamlined tradition of utilizing the building materials as ornamentation and thus, does not have any applied detailing.

International Style

In 1932, Alfred Barr, Jr., the director of the museum of Modern Art in New York, mounted a ground breaking show called "Modern Architecture: International Exhibition," organized by the American architect Philip Johnson and architectural historian Henry-Russell Hitchcock. That exhibition gave the Modernist movement in Europe and the United States its name. The phrase "less is more" is often invoked to explain the International style, which rejected all historical stylistic references in favor of clean, volumetric forms completely devoid of applied pattern, texture, and "superfluous" ornament. This mode of building, in which each element was defined as clearly as possible, was dependent on industrial technology. The use of steel and concrete as structural elements made the load-bearing wall unnecessary and

encouraged the use of large expanses of glass. Filled with light, interiors were opened up and fitted with simple, often built-in furniture to keep the space flowing and free of clutter.²⁸




Figure 58: Wythe House (000-1435)

Three domestic International style resources were recorded -- the Wythe House at 1325 South 23rd Street (000-1435), the house at 4220 South 16th Street (000-1816), and the house at 4029 South 8th Street (000-2164). One of the best illustrations of the style is the Wythe House, constructed in 1936 for George Wythe of the Wythe Candy Company by builder C.R. Matheny. The avant-garde building has a flat roof with a variety of levels, glass-block walls, ribbon windows, and smooth wall planes.

Modern Movement

Beginning in the 1920s, traditional and new architectural trends were the subject of experiments, often melding the historic with the fashionable. Remarkably, fifteen examples of this modern movement were identified, thirteen of which were single dwellings and two commercial buildings. Excellent innovations of the trend include the house at 1030 South 26th Street (000-1299), the house at 1400 South 20th Street (000-1401), the house at 911 South 26th Place (000-1519), and the store at 513-515 South 23rd Street (000-1641).

²⁸ Carley, p. 224.

As seen at 2333 South Nash Street (000-1455), the building has a central-passage, double-pile form covered by a side gable roof. Yet, the streamline, "less is more" modern aesthetic here influences the ornament. The building also exhibits a staggered roofline, short brick banding, glass-block windows, and recessed main entry opening.



Figure 59: House, 2333 South Nash Street (000-1455)

Other Styles

The building types that did not conform to a particular style were designated as "Other." This occurred forty-five times in the survey area and largely included domestic dwellings that were one-and-a-half stories in height. The most prevalent form was the L-shaped dwelling with a cut-away front porch. Generally without ornamentation, these buildings were constructed during the housing boom of the World War I to World War II Period (1917-1945) and the New Dominion Period (1945-present). The lack of detailing and grand form allowed for quick inexpensive construction using readily-available materials.

Yet, this trend was not the rule. The Shepherd House at 5527 South 3rd Street (000-2134) was constructed between 1914 and 1925 by a property owner with a particular interest in church architecture and poured concrete. Consequently, the dwelling exhibits a variety of rooflines, window forms, and cladding.




Figure 60: Shepherd House (000-2134)

Many of the domestic examples, and several of the commercial buildings like the Arlington Post Office (000-2197) which is now the Ski Chalet, did not conform to any style because the original structure had been severely altered, losing or obscuring the original forms and details.

# Uses	Text	
******	*****	***************************************
1	57	Italian Renaissance
1	01	No Style Listed
3	72	International Style
3	42	Italianate
3	56	Mission/Spanish Colonial Revival
4	32	Gothic Revival
4	71	Moderne
5	62	Commercial Style
5	31	Greek Revival
6	73	Art Deco
7	53	Classical Revival
15	70	Modern Movement
45	80	Other
57	45	Queen Anne
65	54	Tudor Revival
370	65	Bungalow/Craftsman
430		Colonial Revival

17 DIFFERENT CODES ARE USED 1024 *TIMES

Page No. 1

ARLINGTON COUNTY SURVEY: ARCHITECTURE THEME REPORT

VOHR ID #	PROPERTY NAME	ADDRESS	DATE RESOURCE(S)
000-1263 000-1264 000-1265	House, 1245 Oakcrest Road, South House, 1239 Oakcrest Road, South House, 1233 Oakcrest Road, South	1245 S. Oakcrest Road 1239 S. Oakcrest Road 1233 S. Oakcrest Road	1938 Single Dwelling 1941 Single Dwelling 1938- Single Dwelling 1939
000-1266	House, 1227 Oakcrest Road, South	1227 S. Oakcrest Road	1936- Single Dwelling 1942
000-1267	House, 1221 Oakcrest Road, South	1221 S. Oakcrest Road	1936- Single Dwelling 1942
000-1268	House, 1217 Oakcrest Road, South	1217 S. Oakcrest Road	1936- Single Dwelling
000-1269	House, 1209 Oakcrest Road, South	1209 S. Oakcrest Road	1936- Single Dwelling 1942
000-1270	House, 2410 Lynn Street, South	2410 S. Lynn Street	1936- Single Dwelling
000-1271	House, 2501 Fort Scott Drive	2501 Fort Scott Drive	1936- Single Dwelling 1942
000-1272	House, 2430 Fort Scott Drive	2430 Fort Scott Drive	1936 - Single Dwelling 1942
000-1273 000-1274	House, 2421 Fort Scott Drive House, 1224 Oakcrest Road, South	2421 Fort Scott Drive 1227 S. Oakcrest Road	1941 Single Dwelling 1925- Single Dwelling 1936
000-1275 000-1276 000-1277	House, 2427 Fort Scott Drive House, 2415 Fort Scott Drive House, 2401 Fort Scott Drive	2427 Fort Scott Drive 2415 Fort Scott Drive 2401 Fort Scott Drive	1941 Single Dwelling 1938 Single Dwelling 1936- Single Dwelling 1942
000-1278	House, 2409 Fort Scott Drive	2409 Fort Scott Drive	1936- Single Dwelling 1942
000-1279	House, 2301 Fort Scott Drive	2301 Fort Scott Drive	1936- Single Dwelling 1942
000-1280	House, 2315 Fort Scott Drive	2315 Fort Scott Orive	1936- Single Dwelling 1942
000-1281	House, 2400 Fort Scott Drive	2400 Fort Scott Drive	1936- Single Dwelling 1942
000-1282	House, 2316 Fort Scott Drive	2316 Fort Scott Drive	1936- Single Dwelling 1942
000-1283	House, 2406 Fort Scott Drive	2406 Fort Scott Drive	1936- Single Dwelling 1942
000-1284	House, 2322 Fort Scott Drive	2322 Fort Scott Drive	1936 - Single Dwelling
000-1285	House, 2401 Lynn Street, South	2401 S. Lynn Street	1936- Single Owelling 1942
000-1286	House, 2402 Fort Scott Drive	2402 Fort Scott Drive	1936- Single Dwelling 1942
000-1287 000-1288	House, 2515 Fort Scott Drive House, 2412 Fort Scott Drive	2515 Fort Scott Drive 2412 Fort Scott Drive	1941 Single Dwelling 1936 - Single Dwelling 1942
000-1289	House, 1013 26th Street, South	1013 S. 26th Street	1936 - Single Dwelling 1942
000-1290	House, 2506 Fort Scott Drive	2506 Fort Scott Drive	1936 - Single Dwelling 1942
000-1291	House, 1016 26th Street, South	1016 S. 26th Street	1936 - Single Dwelling 1942
000-1292	House, 2518 Fort Scott Drive	2518 Fort Scott Drive	1936- Single Dwelling 1942

Page No. 2

ARLINGTON COUNTY SURVEY: ARCHITECTURE THEME REPORT

VOHR ID #	PROPERTY NAME	ADDRESS	DATE RESOURCE(S)
000-1293	House, 1027 26th Street, South	1027 S. 26th Street	1936- Single Dwelling 1942
000-1294	House, 1009 26th Street, South	1009 S. 26th Street	1936- Single Dwelling 1942
000-1295	House, 1053 26th Street, South	1053 S. 26th Street	1936 - Single Dwelling 1942
000-1296	House, 1049 26th Street, South	1049 S. 26th Street	1936- Single Dwelling 1942
000-1297	House, 1039 26th Street, South	1039 S. 26th Street	1936- Single Dwelling 1942
000-1298	House, 1045 26th Street, South	1045 S. 26th Street	1936 - Single Dwelling 1942
000-1299	House, 1030 26th Street, South	1030 S. 26th Street	1936 - Single Dwelling 1942
000-1300	House, 1035 26th Street, South	1035 S. 26th Street	1939- Single Dwelling 1940
000-1301 000-1302	House, 1006 26th Street, South House, 1060 26th Road, South	1006 S. 26th Street 1060 S. 26th Road	1937 Single Dwelling 1936- Single Dwelling 1942
000-1303	House, 2620 Fort Scott Drive	2620 Fort Scott Drive	1936- Single Owelling 1942
000-1304	House, 1057 26th Road, South	1057 S. 26th Road	1936- Single Dwelling 1942
000-1305	House, 1200 26th Street, South	1200 S. 26th Street	1936- Single Owelling 1942
000-1306	House, 1201 26th Street, South	1201 S. 26th Street	1936- Single Dwelling 1942
000-1307	House, 1212 26th Street, South	1212 S. 26th Street	1936- Single Owelling 1942
000-1308	House, 1211 26th Street, South	1211 S. 26th Street	1936- Single Dwelling 1942
000-1309	House, 710 18th Street, South	710 S. 18th Street	1936 - Single Dwelling 1942
000-1310	House, 1211 25th Street, South	1211 S. 25th Street	1936- Single Dwelling 1942
000-1311	House, 724 18th Street, South	724 S. 18th Street	1936- Single Dwelling 1942
000-1312	House, 614 18th Street, South	614 S. 18th Street	1936 - Single Dwelling 1942
000-1313	House, 1004 18th Street, South	1004 S. 18th Street	1936 - Single Dwelling 1942
000-1314	House, 732 18th Street, South	732 S. 18th Street	1936 - Single Owelling 1942
000-1315	House, 1027 19th Street, South	1027 S. 19th Street	1936- Single Dwelling 1942
000-1316	House, 736 18th Street, South	736 S. 18th Street	1936- Single Dwelling 1942
000-1317	House, 1940 Lynn Street, South	1940 S. Lynn Street	1936 - Single Dwelling 1942 -
000-1318	House, 1008 18th Street, South	1008 S. 18th Street	1936- Single Dwelling 1942
000-1319	House, 1038 20th Street, South	1038 S. 20th Street	1936- Single Dwelling 1942
000-1320	House, 1120 19th Street, South	1120 S. 19th Street	1940- Single Dwelling

Page No. 3

ARLINGTON COUNTY SURVEY: ARCHITECTURE THEME REPORT.

VOHR ID #	PROPERTY NAME	ADDRESS	DATE RESOURCE(S)
**********		•	1942
000-1321	House, 1004 20th Street, South	1004 S. 20th Street	1936- Single Dwelling 1942
000-1322	House, 1818 Lynn Street, South	1818 S. Lynn Street	1936- Single Dwelling 1942
000-1323	House, 927 20th Street, South	927 S. 20th Street	1936- Single Dwelling 1942
000-1324 000-1325	House, 1616 Lynn Street, South Twin Dwelling, 836-838 20th Street, South	1616 S. Lynn Street 836 S. 20th Street	1938 Single Dwelling 1938 Multiple dwelling
000-1326	House, 1016 20th Street, South	1016 S. 20th Street	1936- Single Öwelling 1942
000-1327	Sunnydale Farm	822 S. 20th Street	1840- Single Dwelling 1860
000-1328	House, 2001 Joyce Street, South	2001 S. Joyce Street	1936- Single Dwelling 1942
000-1329	Store, 805 20th Street, South	805 S. 20th Street	1936- Commercial 1942- Building
000-1330 000-1331	House, 928 20th Street, South House, 624 20th Street, South	928 S. 20th Street 624 S. 20th Street	1942 Single Dwelling 1936- Single Dwelling 1942
000-1332	Twin Dwelling, 832-834 20th Street,	832 S. 20th Street	1938 Multiple dwelling
000-1333	South House, 612 20th Street, South	612 S. 20th Street	1936 - Single Dwelling 1942
000-1334	House, 830 20th Street, South	830 S. 20th Street	1936 - Single Dwelling 1942
000-1335	House, 606 19th Street, South	606 S. 19th Street	1936- Single Dwelling 1942
000-1336	Twin Dwelling, 813-815 20th Street,	813 S. 20th Street	1936- Multiple 1942 dwelling
000-1337	House, 626 19th Street, South	626 S. 19th Street	1920- Single Ďwelling 1930
000-1338	House, 724 20th Street, South	724 S. 20th Street	1936- Single Dwelling 1942
000-1339	House, 809 19th Street, South	809 S. 19th Street	1936- Single Dwelling 1942
000-1340	House, 718 20th Street, South	718 S. 20th Street	1936- Single Dwelling 1942
000-1341	House, 629 21st Street, South	629 S. 21st Street	1936- Single Dwelling 1942
000-1342	House, 619 20th Street, South	619 S. 20th Street	1936- Single Dwelling 1942
000-1343	House, 2000 Grant Street, South	2000 S. Grant Street	1936- Single Dwelling 1942
000-1344	House, 606 20th Street, South	606 S. 20th Street	1936- Single Dwelling 1942
000-1345	House, 709 21st Street, South	709 S. 21st Street	1936- Single Dwelling 1942
000-1346	House, 2815 Arlington Ridge Road, South	2815 S. Arlington Ridg Road	ge 1936- Single Dwelling 1942
000-1347	House, 916 21st Street, South	916 S. 21st Street	1936- Single Owelling 1942
000-1348	House, 722 19th Street, South	722 S. 19th Street	1936- Single Dwelling

Page No. 4

ARLINGTON COUNTY SURVEY: ARCHITECTURE THEME REPORT

VDHR ID #	PROPERTY NAME	ADDRESS		URCE(S) ======
*****			1942	le Dwelling
000-1349	House, 928 21st Street, South	928 S. 21st Street	1942	•
000-1350	House, 717 19th Street, South	717 S. 19th Street	1942	le Dwelling
000-1351	House, 935 21st Street, South	935 S. 21st Street	1942	le Dwelling
000-1352	House, 715 20th Street, South	715 S. 20th Street	1942	le Dwelling
000-1353	House, 2108 Joyce Street, South	2108 S. Joyce Street	1944	ple Owelling
000-1354	House, 637 21st Street, South	637 S. 21st Street	1942	le Owelling
000-1355	House, 2110 Joyce Street, South	2110 S. Joyce Street	1944	gle Owelling
000-1356	House, 643 21st Street, South	643 S. 21st Street	1942	gle Dwelling
000-1357	House, 2116 Joyce Street, South	2116 S. Joyce Street	1944	gle Dwelling
000-1358	House, 835 21st Street, South	835 S. 21st Street	1942	gle Dwelling
000-1359 000-1360	House, 2202 Joyce Street, South House, 912 21st Street, South	2202 S. Joyce Street 912 S. 21st Street		gle Dwelling gle Dwelling
000-1361	House, 937 17th Street, South	937 S. 17th Street		gle Dwelling
000-1362	House, 921 21st Street, South	921 S. 21st Street		gle Dwelling
000-1363	House, 923 17th Street, South	923 S. 17th Street		gle Dwelling
000-1364	House, 932 21st Street, South	932 S. 21st Street	1942	gle Dwelling
000-1365 000-1366	House, 915 17th Street, South House, 2100 Joyce Street, South	915 S. 17th Street 2100 S. Joyce Street	1940- Sir 1944	gle Dwelling gle Dwelling
000-1367	House, 907 17th Street, South	907 S. 17th Street	1942- Sir 1946	igle Dwelling
000-1368	House, 2104 Joyce Street, South	2104 S. Joyce Street		ngle Dwelling
000-1369	House, 900 17th Street, South	900 S. 17th Street	1942 - Sir 1946	ngle Owelling
000-1370	House, 2114 Joyce Street, South	2114 S. Joyce Street	1940- Sii 1944	ngle Dwelling
000-1371	House, 918 17th Street. South	918 S. 17th Street	1942- Sii 1946	ngle Owelling
000-1372	House, 931 17th Street, South	931 S. 17th Street	1946	ngle Dwelling
000-1373	House, 926 17th Street, South	926 S. 17th Street	1946	ngle Owelling
000-1374	House, 927 17th Street, South	927 S. 17th Street	1942- Si 1946	ngle Dwelling
000-1375	House, 936 17th Street, South	936 S. 17th Street	1942 - Si 1946	ngle Dwelling
000-1376	House, 919 17th Street, South	919 S. 17th Street	1942- Si	ngle Dwelling

Page No. 5
ARLINGTON COUNTY SURVEY: ARCHITECTURE THEME REPORT.

VOHR ID #	PROPERTY NAME	ADDRESS	DATE	RESOURCE(S)
******		•	1946	Single Dwelling
000-1377	House, 1806 Hayes Street, South	1806 S. Hayes Street	1936	,
000-1378	House, 911 17th Street, South	911 S. 17th Street	1942- 1946	Single Dwelling
000-1379	House, 1906 Ives Street, South	1906 S. Ives Street		Single Dwelling
000-1380	House, 901 17th Street, South	901 S. 17th Street	1942 - 1946	Single Dwelling
000-1381	House, 2308 Fern Street, South	2308 S. Fern Street	1925- 1935	Single Dwelling
000-1382	House, 906 17th Street, South	906 S. 17th Street		Single Dwelling
000-1383	House, 2306 Eads Street, South	2306 S. Eads Street		Single Owelling
000-1384	House, 910 17th Street, South	910 S. 17th Street		Single Dwelling
000-1385	House, 628 22nd Street, South	628 S. 22nd Street		Single Dwelling
000-1386	House, 922 17th Street, South	922 S. 17th Street		Single Owelling
000-1387	Apartment Building, 702 22nd	702 S. 22nd Street		Multiple dwelling
000-1388	Street, South House, 930 17th Street, South	930 S. 17th Street		Single Dwelling
000-1389	Apartment Building, 710 22nd	710 S. 22nd Street		Multiple 'dwelling
000-1390	Street, South House, 810 18th Street, South	810 S. 18th Street		Single Dwelling
000-1391	House, 2205 Fern Street, South Realty Company	2205 S. Fern Street		Single Dwelling
000-1392	House, 2321 Fern Street, South	2321 S. Fern Street	1936- 1942	Single Dwelling
000-1393	House, 936 21st Street, South	936 S. 21st Street	1936- 1942	Single Dwelling
000-1394	House, 616 22nd Street, South	616 S. 22nd Street		Single Dwelling
000-1395	House, 2311 Inge Street, South	2311 S. Inge Street	1939	Single Dwelling Single Dwelling
000-1396	House, 624 22nd Street, South	624 S. 22 nd Street	1942	•
000-1397	House, 1315 20th Street, South	1315 S. 20th Street	1936- 1942	- Single Dwelling
000-1398	House, 636 22nd Street, South	636 S. 22nd Street	1936 1942	Single Dwelling
000-1399	House, 1318 20th Street, South	1318 S. 20th Street	1936 1942	- Single Dwelling
000-1400	House, 2206 Grant Street, South	2206 S. Grant Street	1936 1942	- Single Dwelling
000-1401 000-1402	House, 1400 20th Street, South House, 2201 Fern Street, South	1400 S. 20th Street 2201 S. Fern Street	1941	Single Dwelling - Single Dwelling
000-1403	House, 1407 21st Street, South	1407 S. 21st Street		- Single Dwelling
000-1404	House, 2204 Joyce Street, South	2204 S. Joyce Street		- Single Dwelling

VDHR ID #	PROPERTY NAME	ADDRESS	DATE RESOURCE(S)
******			1942
000-1405 000-1406	House, 1400 21st Street, South House, 1001 23rd Street, South	1400 S. 21st Street 1001 S. 23rd Street	1941 Single Dwelling 1936- Single Dwelling 1942
000-1407	House, 1318 21st Street, South	1318 S. 21st Street	1936 - Single Dwelling 1942
000-1408	House, 1323 20th Street, South	1323 S. 20th Street	1936- Single Dwelling 1942
000-1409	House, 1312 22nd Street, South	1312 S. 22nd Street	1925 - Single Owelling 1936
000-1410	House, 1314 20th Street, South	1314 S. 20th Street	1930 - Single Dwelling 1936
000-1411	House, 1715 Army-Navy Drive	1715 Army-Navy Drive	1936 - Single Dwelling 1942
000-1412	House, 1322 20th Street, South	1322 S. 20th Street	1936 - Single Dwelling 1942
000-1413	House, 1811 Army-Navy Drive	1811 Army-Navy Drive	1936 - Single Dwelling 1942
000-1414	House, 1313 21st Street, South	1313 S. 21st Street	1936- Single Dwelling 1942
000-1415	House, 1908 Arlington Ridge Road,	1908 S. Arlington Ridge Road	1920- Single Dwelling 1935
000-1416	South House, 1411 21st Street, South	1411 S. 21st Street	1936- Single Dwelling 1942
000-1417	House, 1922 Arlington Ridge Road,	1922 S. Arlington Ridge Road	1922 Single Dwelling
000-1418	South House, 1406 21st Street, South	1406 S. 21st Street	1936- Single Dwelling 1942
000-1419	House, 1806 Arlington Ridge Road, South	1806 S. Arlington Ridge Road	1920 - Single Dwelling 1936
000-1420	House, 1314 21st Street, South	1314 S. 21st Street	1936- Single Dwelling 1942
000-1421	House, 1722 Arlington Ridge Road, South	1722 S. Arlington Ridge Road	1936- Single Dwelling 1942
000-1422	House, 1313 22nd Street, South	1313 S. 22nd Street	1936 - Single Owelling 1942
000-1423	House, 1714 Arlington Ridge Road, South	1714 S. Arlington Ridge Road	1936 - Single Dwelling 1942
000-1424 000-1425	House, 1709 Army-Navy Drive House, 1618 Arlington Ridge Road,	1709 Army-Navy Drive 1618 S. Arlington Ridge	1939 Single Dwelling 1926- Single Dwelling
000-1425	South House, 1805 Army-Navy Drive	Road 1805 Army-Navy Drive	1936 1936- Single Dwelling
	House, 1706 Arlington Ridge Road,	1706 S. Arlington Ridge	1942 1936- Single Owelling
000-1427	South	Road	1942
000-1428	House, 1826 Arlington Ridge Road, South	1826 S. Arlington Ridge Road	1925- Single Dwelling 1936
000-1429	House, 1608 Arlington Ridge Road, South	1608 S. Arlington Ridge Road	1925- Single Dwelling 1936
000-1430	House, 1914 Arlington Ridge Road, South	1914 S. Arlington Ridge Road	1925- Single Dwelling 1936
000-1431	House, 1607 Arlington Ridge Road, South	1607 S. Arlington Ridge Road	1936- Single Dwelling 1942
000-1432	House, 1611 Army-Navy Drive	1611 Army-Navy Drive	1936 - Single Owelling

Page No. 7

VOHR ID #	PROPERTY NAME	ADDRESS	DATE	RESOURCE(S)
*********	*	***************************************	1942	*
000-1433	House, 1800 Lynn Street, South	1800 S. Lynn St		Single Dwelling
000-1434	House, 1707 Arlington Ridge Road, South	1707 S. Arlingt Road		Single Dwelling
000-1435 000-1436	Wythe House House, 1604 Lynn Street, South	1325 S. 23rd St 1604 S. Lynn St		Single Dwelling Single Dwelling
000-1437 000-1438 000-1439 000-1440	House, 1312 23rd Street, South House, 1315 23rd Street, South House, 2312 Nash Street, South House, 1308 23rd Street, South	1312 S. 23rd St 1315 S. 23rd St 2312 S. Nash St 1308 S. 23rd St	reet 1936 reet 1937	Single Dwelling Single Dwelling Single Dwelling Single Dwelling
000-1441 000-1442	House, 2328 Nash Street, South House, 2308 Nash Street, South	2328 S. Nash St 2308 S. Nash St	reet 1936	Single Dwelling Single Dwelling
000-1443	House, 2019 Arlington Ridge Road, South	2019 S. Arlingt Road	on Ridge 1936- 1942	Single Dwelling
000-1444 000-1445	House, 2318 Nash Street, South House, 2310 Arlington Ridge Road, South	2318 S. Nash St 2310 S. Arlingt Road		Single Dwelling Single Dwelling
000-1446 000-1447	House, 2336 Nash Street, South House, 2346 Nash Street, South	2336 S. Nash St 2346 S. Nash St		Single Dwelling Single Dwelling
000-1448	House, 1409 24th Street, South	1409 S. 24th St		Single Dwelling
000-1449	House, 2350 Nash Street, South	2350 S. Nash St	· · · · · · · · · · · · · · · · · · ·	Single Dwelling
000-1450	House, 2347 Nash Street, South	2347 S. Nash St		Single Dwelling
000-1451	House, 2353 Nash Street, South	2353 S. Nash St	reet 1936- 1942	Single Owelling
000-1452 000-1453	House, 2343 Nash Street, South House, 2339 Nash Street, South	2343 S. Nash St 2339 S. Nash St		~
000-1454 000-1455 000-1456 000-1457 000-1458	House, 2327 Nash Street, South House, 2333 Nash Street, South House, 1307 24th Street, South House, 2315 Nash Street, South House, 2012 Arlington Ridge Road, South	2327 S. Nash St 2333 S. Nash St 1307 S. 24th St 2315 S. Nash St 2012 S. Arlingt Road	reet 1937 reet 1938 reet 1939	Single Dwelling Single Dwelling Single Dwelling Single Dwelling Single Dwelling
000-1459	House, 2316 Arlington Ridge Road, South	2316 S. Arlingt Road	on Ridge 1925. 1936	- Single Dwelling
000-1460	House, 2300 Arlington Ridge Road, South	2300 S. Arlingt Road	1936	- Single Dwelling
000-1461 000-1462	House, 2330 Meade Street, South House, 2322 Arlington Ridge Road, South	2330 S. Meade S 2322 S. Arlingt Road	on Ridge 1933	Single Owelling Single Dwelling
000-1463	House, 2334 Meade Street, South	2334 S. Meade S	1936	- Single Dwelling
000-1464 000-1465 000-1466 000-1467	House, 2326 Meade Street, South House, 2346 Meade Street, South House, 2338 Meade Street, South House, 1300 24th Street, South	2326 S. Meade S 2346 S. Meade S 2338 S. Meade S 1300 S. 24th SI	Street 1935 Street 1935	

Page No. 8

VOHR ID #	PROPERTY NAME	ADDRESS	DATE	RESOURCE(S)
000-1468	House, 2342 Meade Screet, South	2342 S. Meade Street		Single Dwelling
000-1469 000-1470 000-1471 000-1472 000-1473 000-1474	House, 2353 Meade Street, South House, 1232 24th Street, South House, 2343 Meade Street, South House, 2347 Meade Street, South House, 1312 24th Street, South House, 2335 Meade Street, South	2353 S. Meade Street 1232 S. 24th Street 2343 S. Meade Street 2347 S. Meade Street 1312 S. 24th Street 2335 S. Meade Street	1935 1941 1940 1935 1940 1936-	Single Dwelling Single Dwelling Single Dwelling Single Dwelling Single Dwelling Single Dwelling
000-1475 000-1476	House, 1306 24th Street, South House, 1318 24th Street, South	1306 S. 24th Street 1318 S. 24th Street	1940	Single Dwelling Single Dwelling
000-1477	House, 1404 22nd Street, South	1404 S. 22nd Street		Single Dwelling
000-1478	House, 2305 Pierce Street, South	2305 S. Pierce Street		Single Dwelling
000-1479	House, 1031 21st Street, South	1031 S. 21st Street		Single Dwelling
000-1480	House, 1019 21st Street, South	1019 S. 21st Street		Single Dwelling
000-1481	House, 1017 21st Street, South	1017 S. 21st Street		Single Dwelling
000-1482	House, 1015 21st Street, South	1015 S. 21st Street		Single Owelling
000-1483	House, 1009 21st Street, South	1009 S. 21st Street		Single Dwelling
000-1484	House, 1011 21st Street, South	1011 S. 21st Street		Single Dwelling
000-1485	House, 1022 21st Street, South	1022 S. 21st Street		Single Dwelling
000-1486	House, 1018 21st Street, South	1018 S. 21st Street		Single Dwelling
000-1487	House, 2308 Inge Street, South	2308 S. Inge Street		Single Dwelling
000-1488	House, 2306 Inge Street, South	2306 S. Inge Street		Single Dwelling
000-1489 000-1490	House, 2313 June Street, South House, 2310 June Street, South	2313 S. June Street 2310 S. June Street	1936	Single Dwelling Single Dwelling
000-1491	House, 1111 23rd Road, South	1111 S. 23rd Road	1936 - 1942	Single Owelling
000-1492	House, 2326 Joyce Street, South	2326 S. Joyce Street		Single Dwelling
000-1493	House, 1005 26th Street, South	1005 S. 26th Street		Single Dwelling
000-1494	House, 2320 Joyce Street, South	2320 S. Joyce Street		Single Dwelling
000-1495	House, 2321 Joyce Street, South	2321 S. Joyce Street		Single Owelling
000-1496	House, 2401 Joyce Street, South	2401 S. Joyce Street		Single Owelling
000-1497	House, 2405 Joyce Street, South	2405 S. Joyce Street		Single Dwelling
000-1498	House, 947 26th Street, South	947 S. 26th Street		Single Dwelling

Page No. 9

VDHR ID #	PROPERTY NAME	ADDRESS	DATE RESOURCE(S)
***********	*		1942
000-1499	House, 943 26th Street, South	943 S. 26th Street	1940 Single Dwelling 1940 Single Dwelling
000-1500 000-1501	House, 939 26th Street, South House, 935 26th Street, South	939 S. 26th Street 935 S. 26th Street	1940 Single Dwelling
000-1502	House, 942 26th Street, South	942 S. 26th Street	1938 Single Dwelling
000-1503	House, 2410 Inge Street, South	2410 S. Inge Street	1936- Single Dwelling 1942
000-1504	House, 2324 Inge Street, South	2324 S. Inge Street	1936- Single Dwelling 1942
000-1505	House, 2404 Inge Street, South	2404 S. Inge Street	1936- Single Dwelling 1942
000-1506	House, 2409 Inge Street, South	2409 S. Inge Street	1936- Single Dwelling 1942
000-1507	House, 2411 Inge Street, South	2411 S. Inge Street	1936- Single Dwelling 1942
000-1508	House, 2323 Inge Street, South	2323 S. Inge Street	1936- Single Dwelling 1942
000-1509	House, 2327 Inge Street, South	2327 S. Inge Street	1936- Single Dwelling 1942
000-1510	House, 2404 Ives Street, South	2404 S. Ives Street	1936- Single Dwelling 1942
000-1511	House, 2410 Ives Street, South	2410 S. Ives Street	1936- Single Dwelling 1942
000-1512	House, 2414 Ives Street, South	2414 S. Ives Street	1936- Single Dwelling 1942
000-1513	House, 2418 Ives Street, South	2418 S. Ives Street	1936- Single Dwelling 1942
000-1514	House, 918 26th Place, South	918 S. 26th Place	1936- Single Owelling 1942
000-1515	House, 920 26th Place, South	920 S. 26th Place	1936- Single Owelling 1942
000-1516	House, 912 26th Place, South	912 S. 26th Place	1941 Single Dwelling
000-1517	House, 914 26th Place, South	914 S. 26th Place	1936- Single Dwelling 1942
000-1518	House, 907 26th Place, South	907 S. 26th Place	1940 - Single Dwelling 1942
000-1519	House, 911 26th Place, South	911 S. 26th Place	1936- Single Owelling 1942
000-1520	House, 901 26th Place, South	901 S. 26th Place	1936- Single Dwelling 1942
000-1521	House, 823 26th Place, South	823 S. 26th Place	1936- Single Dwelling 1942
000-1522	House, 811 26th Place, South	811 S. 26th Place	1941 Single Dwelling
000-1523	House, 817 26th Place, South	817 S. 26th Place	1936- Single Dwelling 1942
000-1524	House, 2612 Hayes Street, South	2612 S. Hayes Street	1942 Single Dwelling
000-1525	House, 2600 Hayes Street, South	2600 S. Hayes Street	1936- Single Dwelling 1942
000-1526	House, 822 26th Street, South	822 S. 26th Street	1936- Single Dwelling 1942
000-1527	House, 818 26th Street, South	818 S. 26th Street	1936- Single Dwelling 1942
000-1528	Twin Dwellings, Fern Street & 26th Road, South	S. 26th Road, S. Fern	1936- 1942

Page No. 10

VOHR ID #	PROPERTY NAME	ADDRESS	DATE	RESOURCE(S)
*****	***************************************	Street		
000-1528-001	Twin Dwelling, 521-523 26th Road,	521 S. 26th Road		Multiple dwelling
000-1528-002	Twin Dwelling, 501-503 26th Road, South	501 S. 26th Road		Multiple dwelling
000-1528-003	Twin Dwelling, 500-502 26th Road, South	500 S. 26th Road		Multiple dwelling
000-1528-004	Twin Dwelling, 520-522 26th Road, South	520 S. 26th Road		Multiple dwelling
000-1529	House, 900 26th Street, South	900 S. 26th Street	1936 - 1942	Single Dwelling
000-1530	House, 2616 Fern Street, South	2616 S. Fern Street	1936- 1942	Single Dwelling
000-1531	Twin Dwellings, 26th Road, South	S. 26th Road	1936 - 1942	
000-1531-001	Twin Dwelling, 517-519 26th Road,	517 S. 26th Road		Multiple dwelling
000-1531-002	Twin Dwelling, 513-515 26th Road, South	513 S. 26th Road		Multiple
000-1531-003	Twin Dwelling, 509-511 26th Road, South	509 S. 26th Road		Multiple dwelling
000-1531-004	Twin Dwelling, 505-507 26th Road, South	505 S. 26th Road	1936 - 1942	Multiple dwelling
000-1531-005	Twin Dwelling, 504-506 26th Road, South	504 S. 26th Road		· Multiple
000-1531-006	Twin Dwelling, 508-510 26th Road, South	508 S. 26th Road		- Multiple
000-1531-007	Twin Dwelling, 512-514 26th Road,	512 S. 26th Road		- Multiple
000-1531-008	South Twin Dwelling, 516-518 26th Road, South	516 S. 26th Road		· Multiple
000-1532	House, 2628 Fern Street, South	2628 S. Fern Street		- Single Dwelling
000-1533	House, 2612 Fern Street, South	2612 S. Fern Street	1936- 1942	- Single Dwelling
000-1534	House, 632 26th Street, South	632 S. 26th Street		- Single Dwelling
000-1535	House, 2624 Fern Street, South	2624 S. Fern Street		- Single Dwelling
000-1536	House, 2615 Grant Street, South	2615 S. Grant Street	1936 1942	- Single Dwelling
000-1537	House, 2611 Grant Street, South House, 2619 Grant Street, South	2611 S. Grant Street 2619 S. Grant Street	1944	Single Dwelling - Single Dwelling
000-1538	House, 2623 Grant Street, South	2623 S. Grant Street	1942	- Single Dwelling
000-1539	House, 2627 Grant Street, South	2627 S. Grant Street	1942	- Single Dwelling
000-1540		2631 S. Grant Street	1942 1940	
000-1541 000-1542	House, 2631 Grant Street, South House, 2700 Grant Street, South	2700 S. Grant Street		- Single Dwelling
000-1543	House, 721 26th Street, South	721 S. 26th Street		- Single Dwelling
000-1544	House, 1025 26th Road, South	1025 S. 26th Road		- Single Dwelling

Page No. 11

VOHR ID #	PROPERTY NAME	ADDRESS	DATE RESOURCE(S)
22 22 22 22 22 22 22 22 22 22 22 22 22	*		1942 1920- Single Dwelling
000-1545	House, 126 Irving Street, South	126 S. Irving Street	1935
000-1546	House, 1037 26th Road, South	1037 S. 26th Road	1936- Single Dwelling 1942
000-1547	House, 1031 26th Road, South	1031 S. 26th Road	1936- Single Dwelling 1942
000-1548	House, 1047 26th Road, South	1047 S. 26th Road	1936– Single Dwelling 1942
000-1549	House, 1036 26th Road, South	1036 S. 26th Road	1936- Single Dwelling 1942
000-1550	House, 1044 26th Road, South	1044 S. 26th Road	1936- Single Dwelling 1942
000-1551	House, 2651 Fort Scott Drive	2651 Fort Scott Drive	1936- Single Owelling 1942
000-1552 000-1553	House, 1030 26th Road, South House, 2639 Fort Scott Drive	1030 S. 26th Road 2639 Fort Scott Drive	1941 Single Dwelling 1936- Single Dwelling 1942
000-1554	House, 1022 26th Road, South	1022 S. 26th Road	1936 - Single Dwelling 1942
000-1555 000-1556	House, 2633 Fort Scott Drive House, 2645 Fort Scott Drive	2633 Fort Scott Drive 2645 Fort Scott Drive	1940 Single Dwelling 1936- Single Dwelling 1942
000-1557	House, 2612 Joyce Street, South	2612 S. Joyce Street	1936- Single Dwelling 1942
000-1558	House, 2630 Fort Scott Drive	2630 Fort Scott Drive	1936 - Single Dwelling 1942
000-1559 000-1560	House, 2618 Joyce Street, South House, 2606 Joyce Street, South	2618 S. Joyce Street 2606 S. Joyce Street	1930 Single Dwelling 1936- Single Dwelling 1942
000-1561	House, 2619 Lynn Street, South	2619 S. Lynn Street	1936- Single Dwelling 1942
000-1562	House, 2605 Joyce Street, South	2605 S. Joyce Street	1936- Single Dwelling 1942
000-1563	House, 2615 Lynn Street, South	2615 S. Lynn Street	1936 - Single Dwelling 1942
000-1564 000-1565	House, 1102 Oakcrest Road, South House, 2606 Lynn Street, South	1102 S. Oakcrest Road 2606 S. Lynn Street	1936 Single Dwelling 1936- Single Dwelling 1942
000-1566 000-1567	House, 2611 Lynn Street, South House, 1215 26th Road, South	2611 S. Lynn Street 1215 S. 26th Road	1936 Single Dwelling 1936- Single Dwelling 1942
000-1568	House, 2610 Lynn Street, South	2610 S. Lynn Street	1936– Single Dwelling 1942
000-1569 000-1570	House, 1222 26th Road, South House, 2618 Lynn Street, South	1222 S. 26th Road 2618 S. Lynn Street	1937 Single Dwelling 1936- Single Dwelling 1942
000-1571	House, 2712 June Street, South	2712 S. June Street	1936- Single Dwelling 1942
000-1572	House, 1223 26th Road, South	1223 S. 26th Road	1936- Single Dwelling 1942
000-1573	House, 2700 June Street, South	2700 S. June Street	1936- Single Dwelling 1942
000-1574	House, 1218 26th Road, South	1218 S. 26th Road	1936 - Single Dwelling

Page No. 12
ARLINGTON COUNTY SURVEY: ARCHITECTURE THEME REPORT.

VOHR ID #	PROPERTY NAME	ADDRESS	DATE RESOURCE(S)	**
000-1575	House, 2701 June Street, South	2701 S. June Street	1942 1936- Single Dwellin	g
000-1576 000-1577	House, 2708 June Street, South House, 1019 27th Street, South	2708 S. June Street 1019 S. 27th Street	1942 1943 Single Dwellin 1936– Single Dwellin	
000-1578	House, 2648 June Street, South	2648 S. June Street	1942 1936- Single Dwellin 1942	g
000-1579	House, 906 26th Place, South	906 S. 26th Place	1936- Single Dwellin 1942	ıg
000-1580	House, 2707 June Street, South	2707 S. June Street	1930 - Single Dwellin 1936	ıg
000-1581	House, 808 26th Place, South	808 S. 26th Place	1936- Single Dwellin 1942	ıg
000-1582	House, 910 26th Place, South	910 S. 26th Place	1936- Single Dwellin 1942	1 g
000-1583	House, 727 26th Street, South	727 S. 26th Street	1936- Single Dwellin 1942	ıg
000-1584	House, 820 26th Place, South	820 S. 26th Place	1936 - Single Dwellin 1942	ıg
000-1585	House, 1005 27th Street, South	1005 S. 27th Street	1936- Single Dwellir 1942	1g
000-1586	House, 811 26th Street, South	8]] S. 26th Street	1936- Single Dwellir 1942	19
000-1587	House, 2804 Joyce Street, South	2804 S. Joyce Street	1936 - Single Dwellir 1942	ng
000-1588	House, 1009 27th Street, South	1009 S. 27th Street	1936- Single Dwellir 1942	าg
000-1589	House, 2812 Joyce Street, South	2812 S. Joyce Street	1936- Single Dwellir 1942	ng
000-1590	House, 2704 Joyce Street, South	2704 S. Joyce Street	1936- Single Dwellin 1942	ng
000-1591	House, 2816 Joyce Street, South	2816 S. Joyce Street	1936- Single Dwellin 1942	ng
000-1592	House, 2808 Joyce Street, South	2808 S. Joyce Street	1936- Single Dwellin 1942	ng
000-1593	House, 2824 Joyce Street, South	2824 S. Joyce Street	1936- Single Dwellin 1942	ng
000-1594	House, 2820 Joyce Street, South	2820 S. Joyce Street	1936- Single Dwelli	ng
000-1595	House, 2805 Joyce Street, South	2805 S. Joyce Street	1936- Single Dwelli 1942	ng
000-1596	House, 2823 Joyce Street, South	2823 S. Joyce Street	1936 - Single Dwelli 1942	ng
000-1597	House, 927 28th Street, South	927 S. 28th Street	1936- Single Dwelli 1942	ng
000-1598	House, 2809 Joyce Street, South	2809 S. Joyce Street	1936 - Single Dwelli 1942	ng
000-1599	House, 2714 Inge Street, South	2714 S. Inge Street	1936- Single Dwelli 1942	ng
000-1600	House, 2709 Joyce Street, South	2709 S. Joyce Street	1942 1936- Single Dwelli 1942	ng
000-1601	House, 3101 Glebe Road, South	3101 S. Glebe Road	1936- Single Dwelli 1942	ng

VOHR ID #	PROPERTY NAME	ADDRES	SS	DATE	RESOURCE(S)
000-1602	House, 924 28th Street, South	924	S. 28th Street	1936- 1942	Single Dwelling
000-1603	House, 2721 Lang Street, South	2721	S. Lang Street		Single Dwelling
000-1604	House, 2819 Arlington Ridge Road, South	2819 Road	S. Arlington Ridge		Single Dwelling
000-1605	House, 2800 Arlington Ridge Road,	2800 Road	S. Arlington Ridge		Single Dwelling
000-1606	South House, 2811 Arlington Ridge Road,	2811 Road	S. Arlington Ridge		Single Dwelling
000-1607	South House, 1116 28th Street, South	1116	S. 28th Street		Single Dwelling
000-1608	House, 1110 28th Street, South	1110	S. 28th Street		Single Dwelling
000-1609	House, 1119 28th Street, South	1119	S. 28th Street		Single Dwelling
000-1610	House, 1120 28th Street, South	1120	S. 28th Street S. Lang Street	1941	Single Dwelling Single Dwelling
000-1611	House, 2705 Lang Street, South	2705		1936	Single Dwelling
000-1612	House, 1127 28th Street, South	1127	S. 28th Street	1935	
000-1613	House, 2724 Arlington Ridge Road, South	2724 Road	S. Arlington Ridge	1936	Single Dwelling
000-1614	House, 2709 Lang Street, South	2709	S. Lang Street	1936- 1942	Single Dwelling
000-1615	House, 2721 Arlington Ridge Road, South	2721 Road	S. Arlington Ridge		Single Dwelling
000-1616	House, 2728 Arlington Ridge Road, South	2728 Road	S. Arlington Ridge		Single Dwelling
000-1617	House, 2708 Arlington Ridge Road, South	2708 Road	S. Arlington Ridge		Single Dwelling
000-1618	House, 2722 Arlington Ridge Road, South	2722 Road	S. Arlington Ridge		Single Dwelling
000-1619	House, 2707 Arlington Ridge Road,	2707 Road	S. Arlington Ridge		Single Dwelling
000-1620	South House, 2712 Arlington Ridge Road,	2712 Road	S. Arlington Ridge		Single Dwelling
000-1621	South House, 3137 Glebe Road, South	3137	S. Glebe Road		Single Dwelling
000-1622	House, 2710 Arlington Ridge Road,	2710	S. Arlington Ridge	1930 - 1936	Single Dwelling
000-1623	South House, 2808 Ives Street, South	Road 2808	S. Ives Street		Single Dwelling
000-1624	House, 2706 Arlington Ridge Road,	2706 Road	S. Arlington Ridge		Single Dwelling
000-1625	South House, 2815 Ives Street, South	2815	S. Ives Street		Single Dwelling
000-1626	House, 3127 Glebe Road, South	3127	S. Glebe Road		Single Owelling
000-1627	House, 3211 Glebe Road, South	3211	S. Glebe Road		Single Dwelling
000-1628	House, 3141 Glebe Road, South	3141	S. Glebe Road		- Single Dwelling
000-1629	Twin Dwellings, High Street and		S. High and S. Hil		•

Page No. 14

VOHR ID #	PROPERTY NAME	ADDRE	SS		RESOURCE(S)
***	Hill Street. South		streets	1942	
000-1629-001	Twin Dwelling, 3102-3104 High Street, South	3102	S. High Street	1936- 1942	Multiple dwelling
000-1629-002	Twin Dwelling, 3103-3105 Hill	3103	S. Hill Street		Multiplé dwelling
000-1630	Street, South House, 3207 Glebe Road, South	3207	S. Glebe Road		Single Dwelling
000-1631	House, 3111 Grove Street, South	3111	S. Grove Street	1936- 1942	Single Dwelling
000-1632	House, 3215 Glebe Road, South	3215	S. Glebe Road		Single Dwelling
000-1633	House, 600 29th Road, South	600	S. 29th Road	1936- 1942	Single Dwelling
000-1634	Twin Dwellings, High Street, South		S. High Street	1936- 1942	
000-1634-001	Twin Dwelling, 3105-3107 High	3105	S. High Street	1936-	Multiple dwelling
000-1634-002	Street, South Twin Dwelling, 3101-3103 High	3101	S. High Street		Multiple dwelling
000-1634-003	Street, South Twin Dwelling, 3109-3111 High	3109	S. High Street		Multiple
000-1634-004	Street, South Twin Dwelling, 3110-3112 High	3110	S. High Street		Multiple dwelling .
000-1635	Street, South House, 714 22nd Street, South	714	S. 22nd Street		Single Öwelling
000-1636	Twin Dwellings, High Street, South		S. High Street	1936- 1942	
000-1636-001	Twin Dwelling, 3114-3116 High	3114	S. High Street	1936-	Multiple dwelling
000-1636-002	Street, South Twin Dwelling, 3113-3115 High Street, South	3113	S. High Street	1936-	Multiple dwelling
000-1637	House, 539 23rd Street, South Astrology Readings By Flora	539	S. 23rd Street		Single Dwelling
000-1638	House, 3113 Grove Street, South	3113	S. Grove Street		Single Dwelling
000-1639	Store, 523-525 23rd Street, South Bangkok Gourmet Restaurant	523	S. 23rd Street	1925-	Commercial Building
000-1640	Subway House, 605 29th Road, South	605	S. 29th Road	1936- 1942	Single Dwelling
000-1641	Store, 513-515 23rd Street, South China Restaurant	513	S. 23rd Street		- Commercial
000-1642	Taco House Restaurant House, 543 23rd Street, South	543	S. 23rd Street	1925 1935	- Single Dwelling
000-1643	Airport Motors Inc. Used Cars Acme Supermarket	426	S. 23rd Street		- Commercial , Building
000-1644	7-Eleven Convenience Store Commercial Building, 529 23rd Street, South	529	S. 23rd Street		- Commercial
000-1645	Crystal Citý Sports Pub - Annex Young Chow Restaurant	420	S. 23rd Street	1936 1942	- Commercial Building
000-1646	Arlington Fire Department Number 5 Jefferson District Fire Department	507	S. 23rd Street	1928	

Page No. 15

VDHR ID #	PROPERTY NAME	ADDRESS	DATE RESOURCE(S)
000-1647	Zavarella's Music * House, 1001 Rolfe Street, South	1001 S. Rolfe Street	1925- Single Dwelling 1936
000-1648	House, 526 23rd Street, South	526 S. 23rd Street	1930- Single Dwelling
000-1649	Portofino Restaurant House, 1022 Rolfe Street, South	1022 S. Rolfe Street	1936 1920- Single Dwelling 1936
000-1650	House, 1014 Rolfe Street, South	1014 S. Rolfe Street	1925- Single Dwelling
000-1651	House, 1102 Queen Street, South	1102 S. Queen Street	1936 1885- Single Dwelling 1900
000-1652	House, 1026 Rolfe Street, South	1026 S. Rolfe Street	1925- Single Dwelling 1936
000-1653	House, 1006 Queen Street, South	1006 S. Queen Street	1905- Single Dwelling 1920
000-1654	House, 1716 12th Street, South	1716 S. 12th Street	1925- Single Dwelling 1926
000-1655	House, 1541 11th Street, South	1541 S. 11th Street	1885- Single Dwelling 1900
000-1656	House, 1563 11th Street, South	1563 S. 11th Street	1925- Single Dwelling 1936
000-1657	House, 1526 11th Street, South	1526 S. 11th Street	1920 - Single Dwelling 1936 .
000-1658	House, 1533 11th Street, South	1533 S. 11th Street	1890- Single Owelling 1910
000-1659	House, 1606 11th Street, South	1606 S. 11th Street 1606 S. 12th Street	1875 - Single Dwelling 1890
000-1660	House, 1606 12th Street, South Twin Dwelling, 1521-1523 11th Street, South	1521 S. 11th Street	1925- Multiple 1936 dwelling
000-1661	House, 1726 Columbia Pike	1726 Columbia Pike	1920- Single Dwelling 1936
000-1662	House, 1558 12th Street, South	1558 S. 12th Street	1910- Single Dwelling 1925
000-1663	House, 1806 Columbia Pike	1806 Columbia Pike	1925- Single Dwelling 1936
000-1664	House, 1624 12th Street, South	1624 S. 12th Street	1925- Single Owelling 1935
000-1665	Hoffman-Boston School	1415 S. 13th Road	1930- School 1936
000-1666	Carver Community Center House, 1724 Columbia Pike	1724 Columbia Pike	1930 - Single Dwelling 1936
000-1667	House, 1704 14th Street, South	1704 S. 14th Street	1925 - Single Dwelling 1936
000-1668	House, 1829 Columbia Pike	1829 Columbia Pike	1925 - Single Dwelling 1936
000-1669	House, 1724 14th Street, South	1724 S. 14th Street	1920 - Single Dwelling 1936
000-1670	House, 1700 14th Street, South	1700 S. 14th Street	1935 1925 - Single Dwelling 1935
000-1671	House, 1719 14th Street, South	1719 S. 14th Street	1933 1920– Single Dwelling 1936
000-1672	House, 1714 14th Street, South	1714 S. 14th Street	1925 - Single Dwelling 1935
000-1673	House, 1709 14th Street, South	1709 S. 14th Street	1920 - Single Owelling

VDHR ID #	PROPERTY NAME	ADDRESS	DATE RESOURCE(S)
************			1936
000-1674	House, 1721 14th Street, South	1721 S. 14th Street	1925– Single Dwelling 1935
000-1675 000-1676	House, 912 Orme Street, South House, 1705 14th Street, South	912 S. Orme Street 1705 S. 14th Street	1935 Single Dwelling 1925– Single Dwelling 1935
000-1677 000-1678 000-1679	House, 920 Oak Street, South House, 908 Orme Street, South House, 2707 llth Street, South	920 S. Oak Street 908 S. Orme Street 2707 S. llth Street	1935 Single Dwelling 1935 Single Dwelling 1920– Single Dwelling
000-1680 000-1681	House, 921 Oak Street, South House, 2614 11th Street, South	921 S. Oak Street 2614 S. 11th Street	1936 1935 Single Dwelling 1920- Single Dwelling 1936
000-1682 000-1683	House, 2615 11th Street, South House, 2617 12th Street, South	2615 S. 11th Street 2617 S. 12th Street	1938 Single Dwelling 1925– Single Dwelling 1936
000-1684 000-1685	House, 2610 11th Street, South House, 1203 Edgewood Street, South	2610 S. 11th Street 1203 S. Edgewood Street	1922 Single Dwelling
000-1686 000-1687	House, 1621 12th Street, South House, 1100 Edgewood Street, South	1621 S. 12th Street 1100 S. Edgewood Street	1936 Single Dwelling
000-1688	House, 1108 Edgewood Street, South	1108 S. Edgewood Street	
000-1689	House, 1100 Cleveland Street, South	1100 S. Cleveland Stree	
000-1690	Arlington Volunteer Fire Department No. 1	1041 S. Edgewood Street	
000-1691 000-1692	The Uncommon Market House, 2811 12th Street, South House, 2803 12th Street, South	2811 S. 12th Street 2803 S. 12th Street	1905 Single Dwelling 1905- Single Dwelling 1920
000-1693 000-1694 000-1695 000-1696	House, 1315 Edgewood Street, South House, 2823 13th Street, South House, 2705 13th Street, South House, 1301 Edgewood Street, South	1315 S. Edgewood Street 2823 S. 13th Street 2705 S. 13th Street 1301 S. Edgewood Street	1929 Single Dwelling 1925 Single Dwelling
000-1697	House, 1210 Walter Reed Drive, South	1210 S. Walter Reed Drive	1930 1895– Single Dwelling 1910
000-1698	House, 2703 13th Street, South	2703 S. 13th Street	1936- Single Dwelling 1940
000-1699	House, 916 Ode Street, South	916 S. Ode Street	1935- Single Dwelling 1936
000-1700	House, 3007 12th Stmeet, South	3007 S. 12th Street	1895- Single Dwelling 1910
000-1701	House, 903 Ode Street, South	903 S. Ode Street	1935- Single Owelling 1936
000-1702 000-1703	House, 921 Ode Street, South House, 900 Ode Street, South	921 S. Ode Street 900 S. Ode Street	1935 Single Owelling 1935- Single Owelling 1936
000-1704 000-1705	House, 909 Ode Street, South House, 906 Ode Street, South	909 S. Ode Street 906 S. Ode Street	1935 Single Dwelling 1935- Single Dwelling 1936
000-1706	House, 901 Ode Street, South	901 S. Ode Street	1935 Single Dwelling

VDHR ID #	PROPERTY NAME	ADDRESS	DATE RESOURCE(S)
000-1737	House, 1122 Monroe Street, South	1122 S. Monroe Street	1920- Single Dwelling 1935
000-1738 000-1739	House, 1210 Monroe Street, South House, 3701 13th Street, South	1210 S. Monroe Street 3701 S. 13th Street	1935 Single Dwelling 1920– Single Dwelling 1935
000-1740	House, 1110 Monroe Street, South	1110 S. Monroe Street	1930- Single Dwelling 1936
000-1741	House, 3706 14th Street, South	3706 S. 14th Street	1910- Single Dwelling 1925
000-1742 000-1743	House, 3713 13th Street, South House, 3742 14th Street, South	3713 S. 13th Street 3742 S. 14th Street	1929 Single Dwelling 1920- Single Dwelling 1935
000-1744	House, 3614 14th Street, South	3614 S. 14th Street	1895 - Single Dwelling 1910
000-1745	House, 3801 14th Street, South	3801 S. 14th Street	1920 - Single Dwelling 1935
000-1746	House, 3712 14th Street, South	3712 S. 14th Street	1920- Single Dwelling 1935
000-1747	House, 3701 14th Street, South	3701 S. 14th Street	1920 - Single Dwelling 1936
000-1748 000-1749	House, 3815 14th Stmeet, South House, 1418 Nelson Street, South	3815 S. 14th Street 1418 S. Nelson Street	1915 Single Dwelling 1915- Single Dwelling 1930
000-1750	House, 3725 14th Street, South	3725 S. 14 th Street	1920 - Single Dwelling 1935
000-1751 000-1752	House, 1500 Nelson Street, South House, 3721 14th Street, South	1500 S. Nelson Street 3721 S. 14th Street	1922 Single Dwelling 1920- Single Dwelling 1935
000-1753	House, 3500 16th Street, South	3500 S. 16th Street	1920- Single Dwelling 1935
000-1754	House, 1417 Nelson Street, South	1417 S. Nelson Street	1920- Single Dwelling 1935
000-1755 000-1756	House, 3506 16th Street, South House, 3507 16th Street, South	3506 S. 16th Street 3507 S. 16th Street	1918 Single Dwelling 1920- Single Dwelling 1930
000-1758	House, 3511 16th Street, South	3511 S. 16th Street	1920 - Single Dwelling 1930
000-1759	House, 3535 16th Street, South	3535 S. 16th Street	1885- Single Dwelling 1900
000-1760	House, 3517 16th Street, South	35 17 S. 16th Street	1920 - Single Dwelling 1930
000-1761 000-1762	House, 1619 16th Street, South House, 3516 16th Street, South	1619 S. 16th Street 3516 S. 16th Street	1920 Single Dwelling 1930- Single Dwelling 1936
000-1763	House, 1704 Monroe Street, South	1704 S. Monroe Street	1920 - Single Dwelling 1935
000-1764	House, 3532 16th Street, South	3532 S. 16th Street	1920- Single Dwelling 1935
000-1765	Kollmeyer-Corbett House	1708 S. Lincoln Street	1850- Overseer's 1860 House
000-1766	House, 1616 Monroe Street, South	1616 S. Monroe Street	1920- Single Dwelling 1935
000-1767	House, 3606 16th Street, South	3606 S. 16th Street	1920- Single Dwelling 1935

Page No. 19

VOHR ID #	PROPERTY NAME	ADDRESS		OURCE(S)
000-1768	House, 1710 Monroe Street, South	1710 S. Monroe Street		igle Dwelling
000-1769 000-1770 000-1771	House, 3616 16th Street, South House, 3525 17th Street, South House, 3723 16th Street, South	3616 S. 16th Street 3525 S. 17th Street 3723 S. 16th Street	1934 Sin 1927 Sin	ngle Dwelling ngle Dwelling ngle Dwelling
000-1772	House, 3621 16th Street, South	3621 S. 16th Street		ngle Dwelling
000-1773	House, 3706 16th Street, South	3706 S. 16th Street		ngle Dwelling
000-1774	House, 3718 16th Street, South	3718 S. 16th Street		ngle Dwelling
000-1775	House, 3800 16th Street, South	3800 S. 16th Street		ngle Dwelling
000-1776	House, 3722 16th Street, South	3722 S. 16th Street		ngle Dwelling
000-1777	House, 3818 16th Street, South	3818 S. 16th Street		ngle Dwelling
000-1778	House, 3806 16th Street, South	3806 S. 16th Street		ngle Dwelling
000-1779 000-1780 000-1781 000-1782	House, 1616 Oakland Street, South House, 1620 Oakland Street, South House, 1615 Oakland Street, South House, 1621 Oakland Street, South	1616 S. Oakland Street 1620 S. Oakland Street 1615 S. Oakland Street 1621 S. Oakland Street	1935 Sir 1935 Sir 1935 Sir	ngle Dwelling ngle Dwelling ngle Dwelling ngle Dwelling
000-1783	House, 1703 Oakland Street, South	1703 S. Oakland Street		ngle Owelling
000-1784	House, 1707 Oakland Street, South	1707 S. Oakland Street		ngle Dwelling
000-1785	House, 1508 Oakland Street, South	1508 S. Oakland Street		ngle Dwelling
000-1786	House, 1507 Oakland Street, South	1507 S. Oakland Street		ngle Owelling
000-1787	House, 1503 Oakland Street, South	1503 S. Oakland Street		ngle Dwelling
000-1788	House, 1413 Oakland Street, South	1413 S. Oakland Street		ngle Dwelling
000-1789	House, 1700 Nelson Street, South	1700 S. Nelson Street		ngle Dwelling
000-1790	House, 1624 Nelson Street, South	1624 S. Nelson Street	1920- Si 1935	ngle Dwelling
000-1791	House, 1704 Nelson Street, South	1704 S. Nelson Street		ngle Dwelling
000-1792	House, 1625 Nelson Street, South	1625 S. Nelson Street		ngle Dwelling
000-1793	House, 1621 Nelson Street, South	1621 S. Nelson Street		ngle Dwelling
000-1794	House, 1701 Nelson Street, South	1701 S. Nelson Street		ngle Owelling
000-1795	House, 1507 Monroe Street, South	1507 S. Monroe Street		ngle Dwelling
000-1796	House, 1615 Nelson Street, South	1615 S. Nelson Street		ngle Dwelling
000-1797	House, 1418 Monroe Street, South	1418 S. Monroe Street	1905- Si	ngle Owelling

Page No. 20

VOHR ID #	PROPERTY NAME	ADDRESS	DATE RESOURCE(S)
000-1798	House, 1417 Monroe Street, South	1417 S. Monroe Street	1920 1890– Single Dwelling
000-1799	House, 1414 Glebe Road, South	1414 S. Glebe Road	1905 1895- Single Dwelling
000-1800	House, 1322 Glebe Road, South	1322 S. Glebe Road	1910 1920- Single Dwelling 1930
000-1801	House, 1504 Glebe Road, South	1504 S. Glebe Road	1930 1920- Single Dwelling 1935
000-1802	House, 1314 Glebe Road, South	1314 S. Glebe Road	1930 - Single Dwelling 1936
000-1803	House, 3915 16th Street, South	3915 S. 16th Street	1920 - Single Dwelling 1935
000-1804	House, 1420 Glebe Road, South	1420 S. Glebe Road	1890- Single Dwelling 1905
000-1805	House, 4015 16th Street, South	4015 S. 16th Street 4003 S. 16th Street	1925 Single Dwelling 1920– Single Dwelling
000-1806	House, 4003 16th Street, South	4023 S. 16th Street	1930 1920- Single Dwelling
000-1807	House, 4023 16th Street, South	4007 S. 16th Street	1935 1925 Single Dwelling
000-1808 000-1809	House, 4007 16th Stmeet, South House, 4203 16th Street, South	4203 S. 16th Street	1920- Single Dwelling 1935
000-1810	House, 4019 16th Street, South	4019 S. 16th Street	1925– Single Dwelling 1930
000-1811	House, 4122 16th Street, South	4122 S. 16th Street	1920– Single Dwelling 1935
000-1812	House, 4205 16th Street, South	4205 S. 16th Street	1920- Single Dwelling 1930
000-1813	House, 4216 16th Street, South	42 16 S. 16th Street	1930- Single Dwelling 1936
000-1814	House, 4208 16th Street, South	4208 S. 16th Street	1925 - Single Dwelling 1935
000-1815	House, 4223 l6th Street, South	4223 S. 16th Street	1930- Single Dwelling 1936
000-1816	House, 4220 16th Street, South	4220 S. 16th Street	1930- Single Dwelling 1936
000-1817 000-1818	House, 1508 Randolph Street, South House, 4207 16th Street, South	1508 S. Randolph Street 4207 S. 16th Street	
000-1819	House, 1421 Randolph Street, South	1421 S. Randolph Street	
000-1820	House, 1618 Randolph Street, South	1618 S. Randolph Street	1930- Single Dwelling 1936
000-1821	House, 1308 Randolph Street, South	1308 S. Randolph Street	
000-1822 000-1823	House, 1504 Randolph Street, South House, 1415 Quincy Street, South	1504 S. Randolph Street 1415 S. Quincy Street	
000-1824	House, 1310 Randolph Street, South	1310 S. Randolph Street	
000-1825	House, 3917 14th Street, South	3917 S. 14th Street	1915- Single Dwelling 1930
000-1826	House, 3922 14th Street, South	3922 S. 14th Street	1920 - Single Dwelling

ARLINGTON COUNTY SURVEY: ARCHITECTURE THEME REPORT:

# PROP :		MAME	*	***************************************	ADDRE	88		0 :	≪ C }}	RESOURC	(2)
H %	200	5 Quincy	Street	, South	1625	ŝ	Quincy Stre	4 4	0 0 0 0 0 0 0 0 0	Single	Dwelling
House	e. 30ge	8 14th S	بر د د د د د د د د د د د د د د د د د د د	South	99 09 00	i	14th Stree	رسد س	ာင်္ဂ လောင်	Single	Dwelling
Hous	9	38 18 18 18	, , , , , ,	South	4003	vi	18th Stree		, 200 200	Single	Dwelling
House	e, 1620	o Quincy	Street	. South	1620	i	Quincy Str	4 4 4 4 4 4 4 4 4 4 4 4 4 4 4 4 4 4 4 4	, 2 2 3 3 5	Single	Dwelling
Symor	ond's H	House			4100	ŵ	18th Stree		, 2 2 2 2 3 4 4 5 4 7	Single	Dwelling
House	e, 1700	O Quincy	Street	. South	1700	ŝ	Quincy Str	reet t	သင်္က ၁လ ၁လ ၁လ	Single	Dwelling
Hous	323 6	8 18th S	Street,	South	3538	ωň	18th Stree	ديد	, 6 6 6 7	Single	Dwelling
House	e, 401;	2 18th S	treet,	South	4012	ú	18th Stree	ىپ	, 0 0 0 0	Single	Dwelling
House	e, 353	o lath s	treet,	South	3530	ů	18th Stree	3.	ရှိတိုင် ရက်	Single	Dwelling
House	W & & & & & & & & & & & & & & & & & & &	o 13th S ¥ayne S	treet Reet	South South	3730 840 0	ဟံဟဲ	13th Streed Wayne Stree	قىيە دې قىد	, c,	Sing Single	Dwelling Dwelling
House		₩ayne S	Street.	South	8	ŝ	Wayne Stre	eet t	300	Single	Dwelling
House	6 6 000 000	₩ayne ₩ayne	Street, Street,	South	0000	ဟ်ဟံ	Wayne Stree Wayne Stree	نىد دىد	2222	Single Single	Dwelling Dwelling
House	e, 804	¥ietch h	Street,	South	804	ŵ	Vietch St	treet t	, o c	Single	Dwelling
House	e, 721	Wayne S	Street,	South	721	ν'n	Wayne Stree	ئىد	300	Single	Dwelling
House	e, 718	Vietch	Street,	South	8	vi	Vietch St	**************************************	300	Single	Dwelling
HORS	e, 720	Vietch	Street,	South	720	'n	Wietch St	Street ".	2000	Single	Dwelling
Hous	e, 602	Adams	Street,	South	905	ś	Adams Stre	نىپ دە	200 200 400 400 400 400 400 400 400 400	Single	Dwelling
Hous	e, 519	Adams	Street,	South	613	ŝ	Adams Str	ee t	, 6 6 7 8 8 8 8 8 8	Single	Dwelling
Hous	e, 720	Adams	Street,	South	720	ŝ	Adams Str	ىد ش ش		Single	Dwelling
H HOUS	e e	Barton Barton	Street,	South	88 8 12 4	ဟ်ဟံ	Barton Stree Barton Stree	ئىيدنىيە دەر دەر	1000 1000 1000 1000 1000 1000 1000 100	Single Single	Dwelling Dwelling
Š	e, 802	Barton	Street,	South	802	Ś	Barton St	reet	3020	Single	Dwelling
Hous	e, 729	Barton	Street,	South	729	vi	Barton St	treet t	300	Single	Dwelling
Hous	e, 819	Barton	Street,	South	8	vi	Barton St	Street		Single	Dwelling
	. e e	Barton Barton Carton	Street, Street,	% % % % % % % % % % % % % % % % % % %	285	ဟ်ဟံဟံ	Barton St Barton St Barton St			N N N D D D D D D D D	Dwelling Dwelling
									7 7 N		

Page No. 22

VOHR ID #	PROPERTY NAME	ADDRESS	DATE RESOURCE(S)
000-1856 000-1857	House, 717 Barton Street, South House, 635 Barton Street, South	717 S. Barton Street 635 S. Barton Street	1940 Single Dwelling 1920- Single Dwelling 1936
000-1858 000-1859	House, 701 Barton Street, South House, 631 Barton Street, South	701 S. Barton Street 631 S. Barton Street	1930 Single Dwelling 1920- Single Dwelling 1935
000-1860 000-1861	House, 626 Barton Street, South House, 619 Barton Street, South	626 S. Barton Street 619 S. Barton Street	1925 Single Dwelling 1920- Single Dwelling 1935
000-1862	House, 627 Barton Street, South	627 S. Barton Street	1920- Single Dwelling 1930
000-1863	House, 615 Barton Street, South	615 S. Barton Street	1920- Single Dwelling 1935
000-1864	House, 623 Barton Street, South	623 S. Barton Street	1925- Single Dwelling 1935
000-1865	House, 630 Barton Street, South	630 S. Barton Street	1920 - Single Dwelling 1936
000-1866	House, 609 Barton Street, South	609 S. Barton Street	1930 Single Dwelling 1920- Single Dwelling
000-1867	House, 702 Barton Street, South	702 S. Barton Street	1936
000-1868	House, 606 Barton Street, South	606 S. Barton Street	1920- Single Dwelling 1930
000-1869	House, 710 Barton Street, South	710 S. Barton Street	1920- Single Dwelling 1935
000-1870	House, 614 Barton Street, South	614 S. Barton Street	1925 - Single Dwelling 1935
000-1871	House, 504 Adams Street, South	504 S. Adams Street	1920 - Single Dwelling 1935
000-1872	House, 718 Barton Street, South	718 S. Barton Street	1923 - Single Dwelling 1926
000-1873	House, 322 Adams Street, South	322 S. Adams Street	1915 - Single Dwelling 1930
000-1874 000-1875	House, 616 Adams Street, South House, 319 Adams Street, South	616 S. Adams Street 319 S. Adams Street	1934 Single Dwelling 1890- Single Dwelling 1905
000-1876	House, 404 Adams Street, South	404 S. Adams Street	1920- Single Dwelling 1930
000-1877	House, 409 Adams Street, South	409 S. Adams Street	1890 - Single Dwelling 1910
000-1878	House, 301 Adams Street, South	301 S. Adams Street	1910 - Single Dwelling 1925
000-1879	House, 419 Adams Street, South	419 S. Adams Street	1890 - Single Dwelling 1895
000-1880	House, 315 Adams Street, South	315 S. Adams Street	1900- Single Dwelling 1915
000-1881	House, 416 Wayne Street, South	416 S. Wayne Street	1900- Single Dwelling 1915
000-1882	House, 403 Adams Street, South	403 S. Adams Street	1890- Single Dwelling 1905
000-1883	House, 402 Wayne Street, South	402 S. Wayne Street	1900- Single Dwelling 1915
000-1884	House, 415 Adams Street, South	415 S. Adams Street	1905- Single Dwelling 1920
000-1885	House, 307 Adams Street, South	307 S. Adams Street	1885- Single Dwelling

VOHR ID #	PROPERTY NAME	ADDRESS	DATE RESOURCE(S)
000-1886	House, 507 Adams Street, South	507 S. Adams Street	1900 1905– Single Dwelling
000-1887	House, 2321 2nd Street, South	2321 S. 2nd Street	1920 1925- Single Owelling
000-1888	House, 412 Wayne Street, South	412 S. Wayne Street	1935 1920- Single Dwelling
000-1889 000-1890	House, 2417 2nd Street, South House, 300 Wayne Street, South	2417 S. 2nd Street 300 S. Wayne Street	1930 1933 Single Dwelling 1895- Single Dwelling
000-1891	House, 302 Barton Street, South	302 S. Barton Street	1910 1920- Single Dwelling
000-1892	House, 405 Barton Street, South	405 S. Barton Street	1935 1920– Single Dwelling
000-1893	House, 310 Barton Street, South	310 S. Barton Street	1930 1920– Single Dwelling
000-1894	House, 412 Cleveland Street, South	412 S. Cleveland Street	1935 1895- Single Dwelling
000-1895	House, 305 Barton Street, South	305 S. Barton Street	1910 1920– Single Dwelling
000-1896	House, 308 Cleveland Street, South	308 S. Cleveland Street	1936 1915– Single Dwelling
000-1897	House, 409 Barton Street, South	409 S. Barton Street	1930 1921– Single Dwelling
000-1898	House, 210 Cleveland Street, South	210 S. Cleveland Street	1929 1880- Single Dwelling
000-1899	House, 404 Cleveland Street, South	404 S. Cleveland Street	1900 1905- Single Dwelling
000-1900 000-1901	House, 2608 2nd Street, South House, 302 Cleveland Street, South	2608 S. 2nd Street 302 S. Cleveland Street	1920 1910 Single Dwelling 1915- Single Dwelling
000-1902	House, 300 Edgewood Street, South	300 S. Edgewood Street	1930 1925- Single Dwelling
000-1903	House, 204 Cleveland Street, South	204 S. Cleveland Street	
000-1904 000-1905	House, 401 Edgewood Street, South House, 2800 2nd Street, South	401 S. Edgewood Street 2800 S. 2nd Street	1905 1900 Single Dwelling 1920- Single Dwelling
000-1906	House, 419 Edgewood Street, South	419 S. Edgewood Street	1935 1920- Single Dwelling
000-1907	House, 209 Edgewood Street, South	209 S. Edgewood Street	1930 1915- Single Dwelling
000-1908	House, 412 Edgewood Street, South	412 S. Edgewood Street	1930 1920- Single Dwelling
000-1909	House, 302 Edgewood Street, South	302 S. Edgewood Street	1930 1890- Single Dwelling 1905
000-1910	House, 2808 5th Street, South	2808 S. 5th Street	1905 - Single Dwelling 1906
000-1911	House, 420 Edgewood Street, South	420 S. Edgewood Street	1900 1920- Single Dwelling 1936
000-1912	House, 302 Wayne Street, South	302 S. Wayne Street	1890- Single Dwelling 1905
000-1913	House, 406 Edgewood Street, South	406 S. Edgewood Street	1920- Single Dwelling 1935

VOHR ID #	PROPERTY NAME	AODRESS		RESOURCE(S)
000-1914	House, 2317 2nd Street, South	2317 S. 2nd Stree		Single Owelling
000-1915 000-1916	House, 417 Fillmore Street, South Butler House	417 S. Fillmore 2407 S. 2nd Stree	Street 1932	Single Dwelling Single Dwelling
000-1917	House, 203 Fillmore Street, South	203 S. Fillmore		Single Dwelling
000-1918	House, 210 Barton Street, South	210 S. Barton S		Single Dwelling
000-1919	House, 2813 2nd Street, South	2813 S. 2nd Stree	~	Single Dwelling
000-1920	House, 306 Barton Street, South	306 S. Barton S		Single Dwelling
000-1921	House, 2805 2nd Street, South	2805 S. 2nd Stree		Single Dwelling
000-1922 000-1923	House, 316 Barton Street, South Hunter Station Finkelstein Store	316 S. Barton S 2312 S. 2nd Stre	treet 1925	Single Dwelling Depot
000-1924	House, 303 Barton Street, South	303 S. Barton S		Single Dwelling
000-1925	House, 2525 2nd Street, South	2525 S. 2nd Stre		Single Dwelling
000-1926	House, 401 Fillmore Street, South	401 S. Fillmore		Single Dwelling
000-1927	House, 2700 1st Street, South	2700 S. 1st Stre		Single Owelling
000-1928	House, 2808 2nd Street, South	2808 S. 2nd Stre		Single Dwelling
000-1929	House, 2708 1st Street, South	2708 S. 1st Stre		Single Dwelling
000-1930	House, 2701 2nd Street, South	2701 S. 2nd Stre		- Single Dwelling
000-1931	House, 2315 Ist Street, South	2315 S. 1st Stre		- Single Owelling
000-1932	House, 2415 1st Street, South	2415 S. 1st Stre		- Single Dw elling
000-1933	House, 113 Fillmore Street, South	113 S. Fillmore		- Single Dwelling
000-1934	House, 2701 1st Street, South	2701 S. 1st Stre		- Single Dwelling
000-1935	House, 7 Garfield Street, South	7 S. Garfield		- Single Owelling
000-1936 000-1937	House, 2608 1st Street, South House, 19 Garfield Street, South	2608 S. Ist Stre 19 S. Garfield	et 1946	Single Dwelling - Single Dwelling
000-1938	House, 2309 1st Street, South	2309 S. Ist Stre		- Single Dwelling
000-1939	House, 102 Garfield Street, South	102 S. Garfield		- Single Dwelling
000-1940 000-1941 000-1942	Dr. Holmes House House, 119 Garfield Street, South House, 17 Fenwick Street, South	2803 S. 2nd Stre 119 S. Garfield 17 S. Fenwick	et 1918 Street 1927	
000-1943	House, 125 Garfield Street, South	125 S. Garfield		- Single Dwelling

VOHR ID #	PROPERTY NAME	ADDRESS		DATE	RESOURCE(S)
000-1944	House, 101 Garfield Street, South		S. Garfield Street		Single Dwelling
000-1945	House, 3001 2nd Street, South	3001 5	S. 2nd Street		Single Dwelling
000-1946	House, 20 Garfield Street, South	20 5	S. Garfield Street		Single Dwelling
000-1947	House, 127 Highland Street, South	127	S. Highland Street	1936 1895- 1910	Single Dwelling
000-1948	House, 107 Garfield Street, South	107	S. Garfield Street		Single Dwelling
000-1949	House, 138 Garfield Street, South	138	S. Garfield Street		Single Owelling
000-1950	House, 116 Garfield Street, South	116	S. Garfield Street		Single Dwelling
000-1951	House, 2909 2nd Street, South	2909	S. 2nd Street		Single Dwelling
000-1952	House, 3017 2nd Street, South	3017	S. 2nd Street	1910- 1925	Single Dwelling
000-1953	House, 108 Highland Street, South	108	S. Highland Street		Single Dwelling
000-1954 000-1955	House, 111 Highland Street, South House, 18 Highland Street, South	111 3 18 3	S. Highland Street S. Highland Street	1920 1920 - 1935	Single Dwelling Single Dwelling
000-1956 000-1957	House, 132 Garfield Street, South House, 15 Highland Street, South		S. Garfield Street S. Highland Street	1921	Single Dwelling Single Dwelling
000-1958	House, 3103 2nd Street, South	3103	S. 2nd Street		Single Dwelling
000-1959 000-1960	House, 7 Highland Street, South House, 130 Highland Street, South	7 130	S. Highland Street S. Highland Street	1934	Single Dwelling Single Dwelling
000-1961	House, 302 Highland Street, South	302	S. Highland Street		Single Dwelling
000-1962	House, 105 Highland Street, South	105	S. Highland Street		Single Dwelling
000-1963	House, 303 Highland Street, South	303	S. Highland Street		Single Dwelling
000-1964	House, 12 Highland Street, South	12	S. Highland Street		Single Owelling
000-1965	House, 3024 2nd Street, South	3024	S. 2nd Street		Single Dwelling
000-1966	House, 3100 Arlington Boulevard	3100	Arlington Boulevard		Single Dwelling
000-1967	House, 309 Highland Street, South	309	S. Highland Street		Single Dwelling
000-1968	House, 3107 2nd Street, South	3107	S. 2nd Street		Single Dwelling
000-1969	House, 407 Highland Street, South	407	S. Highland Street	1915- 1930	Single Dwelling
000-1970	House, 304 Highland Street, South	304	S. Highland Street	1930- 1935	Single Dwelling
000-1971	House, 504 Highland Street, South	504	S. Highland Street		Single Dwelling

VOHR ID #	PROPERTY NAME	ADDRESS	DATE RESOURCE(S)
000-1972	House, 3102 2nd Street, South	3102 S. 2nd Street	1910– Single Dwelling 1925
000-1973	House, 419 Highland Street, South	419 S. Highland Street	
000-1974	House, 401 Highland Street, South	401 S. Highland Street	
000-1975	House, 601 Highland Street, South	601 S. Highland Street	1920 - Single Dwelling 1935
000-1976	House, 404 Highland Street, South	404 S. Highland Street	
000-1977	House, 3007 6th Street, South	3007 S. 6th Street	1920- Single Dwelling 1935
000-1978	House, 510 Highland Street, South	510 S. Highland Street	
000-1979	House, 2915 6th Street, South	2915 S. 6th Street	1920- Single Owelling 1935
000-1980	House, 509 Highland Street, South	509 S. Highland Street	
000-1981	House, 612 Garfield Street, South	612 S. Garfield Street	1920- Single Dwelling 1935
000-1982	House, 615 Highland Street, South	615 S. Highland Street	1925- Single Dwelling 1935
000-1983	House, 626 Garfield Street, South	626 S. Garfield Street	
000-1984 000-1985	House, 3004 6th Street, South House, 627 Garfield Street, South	3004 S. 6th Street 627 S. Garfield Street	1935 Single Dwelling 1920– Single Dwelling 1936
000-1986	House, 2919 6th Street, South	2919 S. 6th Street	1920- Single Dwelling 1930
000-1987	House, 2915 7th Street, South	2915 S. 7th Street	1947- Single Dwelling 1950
000-1988 000-1989	House, 3000 6th Street, South House, 3115 7th Street, South	3000 S. 6th Street 3115 S. 7th Street	1935 Single Dwelling 1936– Single Dwelling 1942
000-1990	VDOT - Central Control Building	1440 Columbia Pike	1915- Single Dwelling 1930
000-1991	House, 3119 7th Street, South	3119 S. 7th Street	1936- Single Dwelling 1942
000-1992	House, 620 Garfield Street, South	620 S. Garfield Street	
000-1993	House, 3211 7th Street, South	3211 S. 7th Street	1915- Single Dwelling 1930
000-1994	House, 615 Garfield Street, South	615 S. Garfield Street	
000-1995	House, 713 Glebe Road, South	713 S. Glebe Road	1920- Single Dwelling 1935
000-1996	House, 516 Fillmore Street, South	516 S. Fillmore Street	
000-1997	House, 807 Glebe Road, South	807 S. Glebe Street	1920- Single Dwelling 1935
000-1998 000-1999	House, 700 Highland Street, South House, 3414 8th Street, South	700 S. Highland Street 3414 S. 8th Street	
000-2000	House, 3123 7th Street, South	3123 S. 7th Street	1936- Single Dwelling

Page No. 27

VOHR ID #	PROPERTY NAME	ADDRESS	DATE RESOURCE(S)
20, 00, 00, 00, 00, 00, 00, 00, 00, 00			1942
000-2001	House, 3418 8th Street, South	3418 S. 8th Street	1920- Single Owelling 1935
000-2002	House, 3215 7th Street, South	3215 S. 7th Street	1920- Single Dwelling 1935
000-2003	House, 5941 4th Street, South	5941 S. 4th Street	1 <mark>895</mark> - Single Dwelling 1910
000-2004	House, 719 Glebe Road, South	719 S. Glebe Road	1920 - Single Dwelling 1935
000-2005	House, 3513 8th Street, South	3513 S. 8th Street	1920- Single Dwelling 1935
000-2006	House, 801 Glebe Road, South	801 S. Glebe Road	1915- Single Dwelling 1930
000-2007	House, 815 Lincoln Street, South	815 S. Lincoln Street	1920- Single Dwelling 1935
000-2008	House, 802 Glebe Road, South	802 S. Glebe Road	1920- Single Dwelling 1930
000-2009	House, 819 Lincoln Street, South	819 S. Lincoln Street	1920- Single Dwelling 1930
000-2010	House, 3508 8th Street, South	3508 S. 8th Street	1930- Single Dwelling 1936
000-2011	House, 3424 9th Street, South	3424 S. 9th Street	1920- Single Owelling 1935
000-2012 000-2013	House, 3512 8th Street, South House, 2810 Arlington Ridge Road,	3512 S. 8th Street 2810 S. Arlington Ridg Road	1930 Single Dwelling 1936- Single Dwelling 1942
000-2014	South House, 3507 8th Street, South	3507 S. 8th Street	1920 - Single Dwelling 1930
000-2015	House, 2818 Arlington Ridge Road, South	2818 S. Arlington Ridg Road	
000-2016	House, 3511 8th Street, South	3511 S. 8th Street	1936 - Single Dwelling 1942
000-2017	Springhill Farm Alcova	3435 S. 8th Street	1847- Single Dwelling 1860
000-2018	House, 809 Lincoln Street, South	809 S. Lincoln Street	1930– Single Dwelling 1936
000-2019	House, 2000 6th Street, South	2000 S. 6th Street	1920– Single Dwelling 1936
000-2020	House, 2804 Arlington Ridge Road, South	2804 S. Arlington Ridg Road	e 1936- Single Dwelling 1942
000-2021	House, 2033 6th Street, South	2033 S. 6th Street	1920- Single Dwelling 1936
000-2022	House, 2814 Arlington Ridge Road, South	2814 S. Arlington Ridg Road	1942
000-2023	House, 3610 Arlington Boulevard	3610 Arlington Bouleva	rd 1935- Single Dwelling 1940
000-2024	House, 2822 Arlington Ridge Road, South	2822 S. Arlington Ridg Road	1942
000-2025	House, 3602 Arlington Boulevard	3602 Arlington Bouleva	rd 1935- Single Dwelling 1940
000-2026	House, 2807 Arlington Ridge Road, South	2807 S. Arlington Ridg Road	1942
000-2027	House, 3516 Arlington Boulevard	3516 Arlington Bouleva	rd 1935- Single Owelling 1940

VOHR ID #	PROPERTY NAME	ADDRESS	DATE	RESOURCE(S)
000-2028	House, 2020 6th Street, South	2020 S. 6th Street	1935-	Single Dwelling
000-2029	House, 3530 22nd Street, South	3530 S. 22nd Street		Single Dwelling
000-2030	House, 2001 6th Street, South	2001 S. 6th Street	1930 1920- 1935	Single Dwelling
000-2031	House, 3501 7th Street, South	3501 S. 7th Street		Single Dwelling
000-2032	House, 311 Fillmore Street, South	311 S. Fillmore Street		Single Dwelling
000-2033	House, 3511 7th Street, South	3511 S. 7th Street		Single Dwelling
000-2034	House, 3606 Arlington Boulevard	3606 Arlington Boulevard		Single Dwelling
000-2035	House, 3523 7th Street, South	3523 S. 7th Street	~ ~	Single Dwelling
000-2036	House, 3524 Arlington Boulevard	3524 Arlington Boulevard		Single Dwelling
000-2037	House, 3619 7th Street, South	3619 S. 7th Street		Single Dwelling
000-2038	House, 3520 Arlington Boulevard	3520 Arlington Boulevard		Single Dwelling
000-2039 000-2040 000-2041	House, 3616 7th Street, South True Salvation Temple Arlington Baptist Church	3616 S. 7th Street 2116 S. Nelson Street 3600 S. 7th Street	1927 1949 1941-	Single Dwelling Synagogue Church
000-2042	House, 2143 Nelson Street, South	2143 S. Nelson Street	1956 1936- 1942	Single Owelling
000-2043	House, 3528 6th Street, South	3528 S. 6th Street		Single Owelling
000-2044	House, 1919 Monroe Street, South	1919 S. Monroe Street		Single Owelling
000-2045	House, 612 Glebe Road, South	612 S. Glebe Road		Single Dwelling
000-2046	House, 700 Glebe Road, South	700 S. Glebe Road		Single Dwelling
000-2047	House, 3608 8th Street, South	3608 S. 8th Street		Single Dwelling
000-2048 000-2049	House, 3519 7th Street, South House, 3809 8th Street, South	3519 S. 7th Street 3809 S. 8th Street	1932	Single Dwelling Single Dwelling
000-2050	House, 3615 7th Street, South	3615 S. 7th Street		Single Dwelling
000-2051 000-2052 000-2053	House, 3830 8th Street, South House, 3707 7th Street, South House, 3836 8th Street, South	3830 S. 8th Street 3707 S. 7th Street 3836 S. 8th Street	1926 1928 1920-	
000-2054	House, 3704 7th Street, South	3704 S. 7th Street		Single Dwelling
000-2055 000-2056	House, 3915 9th Street, South House, 3526 7th Street, South	3915 S. 9th Street 3526 S. 7th Street	1930 1920 1920- 1935	Single Dwelling Single Dwelling
000-2057	House, 4007 9th Street, South	4007 S. 9th Street		Single Dwelling

Page No. 29

VOHR ID #	PROPERTY NAME	ADDRESS	DATE	RESOURCE(S)
000-2058 000-2059	House, 3606 6th Street, South House, 3423 7th Street, South	3606 S. 6th Street 3423 S. 7th Street	1938	Single Dwelling Single Dwelling
000-2060	House, 3527 6th Street, South	3527 S. 6th Street		Single Owelling
000-2061	House, 3057 7th Street, South	3057 S. 7th Street		Single Dwelling
000-2062	House, 3600 8th Street, South	3600 S. 8th Street		Single Dwelling
000-2063	House, 3531 7th Street, South	3531 S. 7th Street		Single Dwelling
000-2064	House, 3717 8th Street, South	3717 S. 8th Street		Single Dwelling
000-2065	House, 3712 7th Street, South	3712 S. 7th Street		Single Dwelling
000-2066	House, 3704 8th Street, South	3704 S. 8th Street		Single Dwelling
000-2067	House, 3608 7th Street, South	3608 S. 7th Street		Single Dwelling
000-2068	House, 3814 8th Street, South	3814 S. 8th Street		Single Dwelling
000-2069 000-2070	House, 3524 7th Street, South House, 3834 8th Street, South	3524 S. 7th Street 3834 S. 8th Street	1925	Single Dwelling Single Dwelling
000-2071	House, 3514 7th Street, South	3514 S. 7th Street		Single Dwelling
000-2072	House, 3918 8th Street, South	3918 S. 8th Street		Single Dwelling
000-2073	House, 3516 6th Street, South	3516 S. 6th Street		Single Dwelling
000-2074	House, 4001 9th Street, South	4001 S. 9th Street		Single Dwelling
000-2075	House, 3504 6th Street, South	3504 S. 6th Street		Single Dwelling
000-2076	House, 3903 9th Street, South	3903 S. 9th Street		Single Dwelling
000-2077	House, 3517 8th Street, South	3517 S. 8th Street		Single Dwelling
000-2078	House, 903 Quincy Street, South	903 S. Quincy Street		Single Dwelling
000-2079	House, 912 Quincy Street, South	912 S. Quincy Street		Single Dwelling
000-2080	House, 3829 9th Street, South	3829 S. 9th Street		Single Dwelling
000-2081	House, 3914 9th Street, South	3914 S. 9th Street		Single Dwelling
000-2082	House, 3709 9th Street, South	3709 S. 9th Street		Single Dwelling
000-2083	House, 3713 9th Street, South	3713 S. 9th Street		Single Dwelling
000-2084	House, 812 Glebe Road, South	812 S. Glebe Road		Single Dwelling
000-2085	House, 3705 9th Street, South	3705 S. 9th Street		Single Dwelling

VOHR ID #	PROPERTY NAME	ADDRESS	DATE	RESOURCE(S)
000-2086	House, 3818 8th Street, South	3818 S. 8th Street		Single Dwelling
000-2087	House, 816 Glebe Road, South	816 S. Glebe Road		Single Dwelling
000-2088	House, 3908 8th Street, South	3908 S. 8th Street		Single Dwelling
000-2089 000-2090	House, 832 Glebe Road, South House, 3912 8th Street, South	832 S. Glebe Road 3912 S. 8th Street	1925 1920- 1935	Single Dwelling Single Dwelling
000-2091	House, 3417 9th Street, South	3417 S. 9th Street		Single Dwelling
000-2092	House, 827 Quincy Street, South	827 S. Quincy Street		Single Dwelling
000-2093	House, 3515 9th Street, South	3515 S. 9th Street		Single Dwelling
000-2094	House, 3911 9th Street, South	3911 S. 9th Street		Single Dwelling
000-2095	House, 3517 9th Street, South	3517 S. 9th Street		Single Dwelling
000-2096	House, 902 Quincy Street, South	902 S. Quincy Street		Single Dwelling
000-2097	House, 3603 9th Street, South	3603 S. 9th Street		Single Dwelling
000-2098	House, 918 Quincy Street, South	918 S. Quincy Street		Single Dwelling
000-2099	House, 3609 9th Street, South	3609 S. 9th Street		Single Dwelling
000-2100	House, 3832 9th Street, South	3832 S. 9th Street		Single Dwelling
000-2101	House, 3613 9th Street, South	3613 S. 9th Street		Single Dwelling
000-2102	House, 842 Glebe Road, South	842 S. Glebe Road		Single Dwelling
000-2103	House, 3617 9th Street, South	3617 S. 9th Street		Single Dwelling
000-2104	House, 848 Glebe Road, South	848 S. Glebe Road		Single Dwelling
000-2105	House, 3701 9th Street, South	3701 S. 9th Street		Single Dwelling
000-2106	House, 816 Lincoln Street, South	816 S. Lincoln Street		Single Dwelling
000-2107	House, 820 Glebe Road, South	820 S. Glebe Road	1920-	Single Dwelling
000-2108	House, 3508 9th Street, South	3508 S. 9th Street	1936 1920- 1930	Single Owelling
000-2109	House, 824 Glebe Road, South	824 S. Glebe Road		Single Dwelling
000-2110	House, 912 Monroe Street, South	912 S. Monroe Street		Single Dwelling
000-2111	House, 3409 9th Street, South	3409 S. 9th Street		Single Dwelling
000-2112	House, 3520 9th Street, South	3520 S. 9th Street		Single Dwelling
000-2113	House, 3503 9th Street, South	3503 S. 9th Street		Single Dwelling

Page No. 31

VOHR ID #	PROPERTY NAME	ADDRESS	DATE RESOURCE(S)
000-2114	House, 3616 9th Street, South	3616 S. 9th Street	1936 1920– Single Dwelling
000-2115	House, 3516 9th Street, South	3516 S. 9th Street	1930 1910 - Single Dwelling
000-2116	House, 825 Monroe Street, South	825 S. Monroe Street	1925 1910- Single Dwelling 1925
000-2117	House, 918-922 Monroe Street, South	918 S. Monroe Street	1923 1921- Single Dwelling 1929
000-2118	All American Imports House, 3416 9th Street, South	3416 S. 9th Street	1920 - Single Dwelling 1930
000-2119	House, 3612 9th Street, South	3612 S. 9th Street	1930 1920- Single Dwelling 1936
000-2120	House, 904 Glebe Road, South	904 S. Glebe Road	1920 - Single Dwelling 1930
000-2121	House, 3616 8th Street, South	3616 S. 8th Street	1915 - Single Dwelling 1930
000-2122	House, 911 Randolph Street, South	911 S. Randolph Street	1920- Single Dwelling 1935
000-2123	House, 919 Monroe Street, South	919 S. Monroe Street	1936- Single Dwelling 1945
000-2124	House, 5812 1st Street, South	5812 S. 1st Street	1905 - Single Dwelling 1920
000-2125	House, 902 Glebe Road, South	902 S. Glebe Road	1920 - Single Dwelling 1936
000-2126	House, 102 Kensington Street, South	102 S. Kensington Street	1890- Single Dwelling 1905
000-2127	House, 3518 8th Street, South	3518 S. 8th Street	1936 - Single Dwelling 1937
000-2128	House, 103 Kensington Street, South	103 S. Kensington Street	1895 - Single Dwelling 1910
000-2129	House, 5806 Ist Street, South	5806 S. Ist Street	1920 - Single Dwelling 1936
000-2130	The Gables	6 S. Kensington Street	1880 - Single Dwelling 1895
000-2131	House, 16 Lexington Street, South	16 S. Lexington Street	1920 - Single Dwelling 1936
000-2132	Arlington Village Center	2500 Columbia Pike	1936- Shopping Center 1942
000-2133 000-2134	Olcott House Shepherd House	5608 S. Ist Street 5527 S. 3rd Street	1900 Single Dwelling 1914 - Single Dwelling 1925
000-2135 000-2136 000-2137	Schaaf House King-Hilder House * House, 5803 2nd Street, South	5729 S. 2nd Street 5501 S. 3rd Street 5803 S. 2nd Street	1880 Single Dwelling 1891 Single Dwelling 1920- Single Dwelling
000-2138	House, 5833 5th Street, South	5833 S. 5th Street	1936 1920- Single Dwelling
000-2139 000-2140	House, 5520 3rd Street, South House, 418 Carlin Springs Road,	5520 S. 3rd Street 418 S. Carlin Springs	1935 1880 Single Dwelling 1930- Single Dwelling 1936
000-2141	South House, 303 Illinois Street, South	Road 303 S. Illinois Street	1920- Single Dwelling
000-2142	House, 500 Jefferson Street, South	500 S. Jefferson Street	1936 1924 Single Dwelling

VOHR ID #	PROPERTY NAME	ADDRE	SS *******		RESOURCE(S)
000-2143	Jarvo House		S. 5th Street		Single Dwelling
000-2144	House, 4029 Columbia Pike	4029	Columbia Pike		Single Dwelling
000-2145	Deavers House	610 Road	S. Carlin Springs		Single Dwelling
000-2146	House, 5816 1st Street, South	5816	S. 1st Street		Single Dwelling
000-2147	House, 310 4th Street, South House, 310A-B 4th Street, South	310 310A 310B	S. 4th Street S. 4th Street S. 4th Street		Single Dwelling
000-2148	Jones-Boyd House	5740	Arlington Boulevard	1885- 1900	Single Dwelling
000-2149	Binsett House	5907	S. 5th Road		Single Dwelling
000-2150	House, 5629 1st Street, South	5629	S. 1st Street		Single Dwelling
000-2151	House, 4015 7th Street, South	4015	S. 7th Street		Single Dwelling
000-2152	House, 5716 2nd Street, South	5716	S. 2nd Street		Single Dwelling
000-2153	House, 902 Taylor Street, South	902	S. Taylor Street		Single Dwelling
000-2154	House, 201 Lexington Street, South	201	S. Lexington Street		Single Dwelling
000-2155 000-2156	House, 4406 9th Street, South House, 5809 2nd Street, South	4406 5809	S. 9th Street S. 2nd Street	1898	Single Dwelling Single Dwelling
000-2157	House, 819 Wakefield Street, South	819	S. Wakefield Street		Single Dwelling
000-2158	House, 5619 4th Street, South	5619	S. 4th Street		Single Dwelling
000-2159	Malpes House	4508	S. 8th Street		Single Dwelling
000-2160 000-2161	Mitchell House House, 4413 8th Street, South	5516 4413	S. 4th Street S. 8th Street	1888	Single Dwelling Single Dwelling
000-2162 000-2163	Parham-Boster House House, 4318 8th Street, South	5433 4318	S. 3rd Street S. 8th Street	1894	Single Dwelling Single Dwelling
000-2164	House, 4029 8th Street, South	4029	S. 8th Street		Single Dwelling
000-2165 000-2166	House, 4301 8th Street, South House, 920 Taylor Street, South	4301 920	S. 8th Street S. Taylor Street	1927	Single Dwelling Single Dwelling
000-2167	House, 4008 8th Street, South	4008	S. 8th Street		Single Dwelling
000-2168	House, 924 Taylor Street, South	924	S. Taylor Street		Single Dwelling
000-2169	House, 915 Taylor Street, South	915	S. Taylor Street		Single Dwelling
000-2170	House, 4405 9th Street, South	4405	S. 9th Street		Single Dwelling
000-2171	House, 4312 9th Street, South	4312	S. 9th Street	1934	Single Dwelling

Page No. 33

VOHR ID #	PROPERTY NAME	ADDRESS	DATE RESOURCE(S)
000-2172	House, 4413 9th Street, South	4413 S. 9th Street	1925- Single Dwelling 1935
000-2173 000-2174	Davis House House, 912 Taylor Street, South	4516 S. 8th Street 912 S. Taylor Street	1933 1931 Single Owelling 1895- Single Owelling 1910
000-2175	House, 4404 8th Street, South	4404 S. 8th Street	1920- Single Dwelling 1936
000-2176 000-2177	House, 4500 8th Street, South House, 4313 8th Street, South	4500 S. 8th Street 4313 S. 8th Street	1909 Single Dwelling 1920- Single Dwelling 1936
000-2178	House, 4401 8th Street, South	4401 S. 8th Street	1920 - Single Dwelling 1935
000-2179 000-2180	House, 632 Taylor Street, South House, 704 Taylor Street, South	632 S. Taylor Street 704 S. Taylor Street	1927 Single Dwelling 1920- Single Dwelling 1930
000-2181	House, 4316 6th Street, South	4316 S. 6th Street	1920 - Single Dwelling 1936
000-2182	House, 614 Taylor Street, South	614 S. Taylor Street	1895 - Single Dwelling 1910
000-2183	House, 4400 6th Street, South	4400 S. 6th Street	1920- Single Dwelling 1936
000-2184	House, 4401 6th Street, South	4401 S. 6th Street	1920 - Single Dwelling
000-2185	House, 4410 6th Street, South	4410 S. 6th Street	1920 - Single Dwelling 1936
000-2186	House, 4404 6th Street, South	4404 S. 6th Street	1920- Single Dwelling 1930
000-2187	House, 4414 6th Street, South	4414 S. 6th Street	1920- Single Dwelling 1936
000-2188 000-2189	House, 4411 6th Street, South House, 510 Wakefield Street, South	4411 S. 6th Street 510 S. Wakefield Street	1926 Single Dwelling 1920 - Single Dwelling 1936
000-2190	House, 4503 6th Street, South	4503 S. 6th Street	1920 - Single Dwelling 1930
000-2191	House, 506 Wakefield Street, South	506 S. Wakefield Street	1920- Single Dwelling 1930
000-2192	House, 4504 6th Street, South	4504 S. 6th Street	1915 - Single Dwelling 1930
000-2193	House, 412 Wakefield Street, South	412 S. Wakefield Street	1920 - Single Dwelling 1936
000-2194	House, 4508 6th Street, South	4508 S. 6th Street	1929 - Single Dwelling 1930
000-2195	Fillmore Gardens Shopping Center Fillmore Shopping Center Attila's Turkish Restaurant Cecelia's Restaurant & Night Club Comic Book Store Nails For You CVS Pharmacy Sandy's Bloomers, Inc.	2601 Columbia Pike 2601 Columbia Pike 2611 Columbia Pike 2603 Columbia Pike 2607 Columbia Pike 2615 Columbia Pike 2617 Columbia Pike 2619 Columbia Pike 2705 Columbia Pike	1948 Shopping Center
000-2196	House, 624 Taylor Street, South	624 S. Taylor Street	1920 - Single Dwelling 1930
000-2197	Arlington Post Office/Store	2704 Columbia Pike	1925- Commercial

					*
VOHR ID #	PROPERTY NAME	ADDRE		DATE	RESOURCE(S)
000-2198	Ski Chalet House, 4303 6th Street, South	4303	S. 6th Street	1936	Building Single Dwelling
000-2199	Commercial Building, 919-927 Walter Reed Drive, South and 2801	Drive	S. Walter Reed		Commercial Building
000-2200	-2811 Columbia Pike House, 509 Taylor Street, South	2801 509	Columbia Pike S. Taylor Street	1900-	Single Dwelling
000-2201	Old Dominion Bank Bohsali Lebanese Restaurant	2900	Columbia Pike	1915 1900	Commercial Building
000-2202 000-2203	House, 412 Taylor Street, South Arlington Hardware	412 2920	S. Taylor Street Columbia Pike	1927 1920	Single Dwelling Commercial Building
000-2204	House, 408 Taylor Street, South	408	S. Taylor Street	1923 - 1925	Single Dwelling
000-2205	Charles Building Specialty Cleaners Community Insurance	3008	Columbia Pike	1937	Commercial Building
000-2206	Beathz International Hair Salon House, 4313 4th Street, South	4313	S. 4th Street	1920- 1930	Single Dwelling
000-2207 000-2208	Westmont Shopping Center House, 4317 4th Street, South	3233 4317	Columbia Pike S. 4th Street	1940 1920-	Shopping Center Single Dwelling
000-2209	House, 2910 16th Street, South	2910	S. 16th Street		Single Dwelling
000-2210	Arlington Animal Hospital	2624	Columbia Pike	1930 1936- 1942	Commercial Building
000-2211	House, 3136 17th Street, South	3136	S. 17th Street		Single Dwelling
000-2212	Birds 'N Things	2628	Columbia Pike		Commercial Building
000-2213	House, 3126 17th Street, South	3126	S. 17th Street		Single Dwelling
000-2214	Arlington Theater Arlington Cinema and Drafthouse Canton Gourmet Express Venus Stereo Systems Columbia Pike Artist Studio Karin's Hair-Nail Salon Don Alberto's Piza Edgardo's Pizza		Columbia Pike Columbia Pike Columbia Pike Walter Reed Drive Walter Reed Drive Walter Reed Drive Walter Reed Drive	1939	Theatre
000-2215	House, 3112 17th Street, South	3112	S. 17th Street	1905 - 1920	Single Dwelling
000-2216	St. Coletta Thrift Store	2919	Columbia Pike		Commercial Building
000-2217	House, 2918 17th Street, South	2918	S. 17th Street		Single Dwelling
000-2218	A & P Food Store 7-11 Convience Store/El Puerto Restaurant/Pupusas	3003	Columbia Pike	1938	Commercial Building
000-2219 000-2220	Arlington Presbyterian Church House, 2912 16th Street, South		Columbia Pike S. 16th Street	1930 1925- 1935	Church Single Owelling

Historic Architectural Survey of Arlington County, Virginia Traceries, 1997 Page 95

THEME: GOVERNMENT/LAW/POLITICAL RESOURCE TYPES: Public Administrative and Service Buildings

Originally the rural portion of the ten-square-mile parcel of land surveyed in 1791 as the nation's capital, Arlington County was known as "Alexandria County of the District of Columbia," which included what is now the county and part of neighboring Alexandria. Returned in 1846 to the Commonwealth of Virginia by the US Congress, Arlington County officially separated from the City of Alexandria in 1870. Adopting the name Arlington County in 1920, the community began its greatest phase of development.

By the 1920s, the character of the county had dramatically changed with rapid subdivision and development of suburbs such as Ballston, Cherrydale, and Barcroft. This suburban development was coupled by the construction of government-supported programs such as fire stations and post offices. Three such buildings were recorded in the survey -- Arlington Fire Department Number 5 (000-1646), Arlington Volunteer Fire Department Number 1 (000-1690), and the Arlington Post Office (000-2197). Unfortunately, none of these buildings continues to function as a government facility.

A fire department was organized in 1924 in what was then the Virginia Highlands portion of the Jefferson Magisterial district, now Aurora Highlands. The first firehouse in this area was located in the 800 block of South 23rd Street in a temporary building. In 1928, the first purpose-built station was constructed at 507 South 23rd Street. The brick building, laid in six-course American bond, has a L-shaped plan with a three-bay-wide facade.



Figure 61: Arlington Volunteer Fire Department, Number 1 (000-1690)

Another volunteer fire department was organized in the Columbia Pike-Glebe Road area in 1923. The department established numerous fire stations throughout the area, including the building at 2926 Columbia Pike. In 1930, the present Arlington Volunteer Fire Department, Number 1 was constructed at 1041 South Edgewood Street. The one-story brick building is a good example of the commercial/governmental architecture being constructed during the 1920s and 1930s with function determining form. The altered building has three double-wide garage openings with roll-up doors and a single entry opening.

The Arlington Post Office building is located at 2704 Columbia Pike, a significant commercial corridor of Columbia Heights that developed during the 1920s and 1930s. According to the permit records, the building was large enough to support commercial stores in addition to the post office. Traditionally vernacular in design, the building originally had storefront windows, numerous entry openings, and a flat roof with a parapet. The building was substantially altered on the exterior and interior, serving now as a single commercial store.



Figure 62: Arlington Post Office (000-2197)

ARLINGTON COUNTY SURVEY: GOVERNMENT/LAW/POLITICAL THEME

VOHR ID #	PROPERTY NAME	ADDRES:	S	DATE	RESOURCE(S)
000-1646	Arlington Fire Department Number 5 Jefferson District Fire Department Zavarella's Music				Fire Station
000-1690	Arlington Volunteer Fire Department Number 1 The Uncommon Market	1041 :	S. Edgewood Street	1930	Fire Station
000-2197	Arlington Post Office Ski Chalet	2704 (Columbia Pike	1925- 1936	Post Office .

3 RECORDS IN THIS REPORT

THEME: TRANSPORTATION/COMMUNICATION THEME RESOURCE TYPES: Rail-related Buildings

While street railways within the limits of the downtown core of Washington were prevented from adopting the most efficient new trolley technology because of congressional legislation, no such limitation was placed on suburban lines that operated beyond the confines of Florida Avenue. The financial engine driving most of the new suburban rail lines was land development and community growth. Unlike the earliest railways, which were expected to produce profits by providing transportation in heavily settled areas, but in a similar fashion to the second generation of horsecar lines, the new generation of railways was the creation of developers who realized that good transportation was the key to opening up new areas of the District of Columbia and nearby Maryland and Virginia to residential development. The railways themselves were generally not expected to be profitable, as initially many of their routes were through vacant land. In a number of cases, amusement parks or other recreational facilities were erected at the cost of the railway company as attractions to draw people out of the city and past the newly subdivided land.

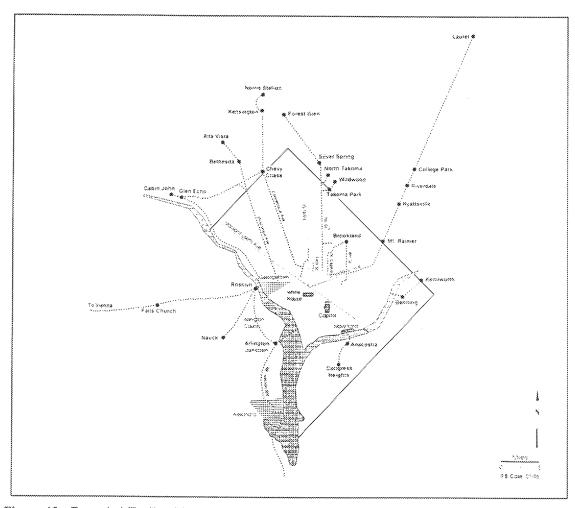


Figure 63: Extended Trolley Lines in 1902

Phase II Architectural Survey Report of Arlington County, Virginia Traceries, 1997 Page 98

By the turn of the 20th century, Washington had 190 miles of streetcar track. These tracks were focused in the downtown business districts, connecting selected suburban areas in Maryland and Virginia to the nation's capital. Washington's street railways were consolidated into two lines with a number of independent railway lines operating and expanding in the Maryland and Virginia suburbs. Often their operations were linked with the Washington lines, having been chartered in the 1890s as real estate ventures. The years before World War I brought some route extensions and improvements in and around Washington, although nothing that compared with the building frenzy of the last years of the 19th century. This period also brought the first intimations of the competition that eventually led to the demise of the streetcar—the automobile.

Presently a dwelling, the building at 2312 South 2nd Street (000-1923) was originally constructed at the turn of the 20th century as the Hunter Trolley Station for the Washington-Virginia Company's streetcar line. The line traveled from Rosslyn to the community of Nauck. Noted as Penrose on historic maps of the 1910s, the community in which the trolley stop was constructed developed as a suburb of Washington, DC. This clustered development was predominately caused by the trolley line and the location of the station at 2312 South 2nd Street. The building's footprint echoes the path of the streetcar rails that ran diagonally from northeast to northwest




Figure 64: Hunter Trolley Station, 2312 South 2nd Street (000-1923)

With the increase of automobile travel and the demise of the trolley lines, the building was rehabilitated for use as a delicatessen. Known as Finklestein's, the two-story building served the crossroads community until the 1970s. Largely devoid of applied ornament, the building was rehabilitated a second time as a single-family dwelling.

Page No. 1

08/31/1997

ARLINGTON COUNTY SURVEY: TRANSPORTATION/COMMUNICATION THEME

VOHR ID #	PROPERTY NAME	ADDRESS	DATE	RESOURCE(S)
000-1923	Hunter Station Finkelstein Store	2312 S. 2nd Street	===== 1890- 1905	Depot

1 RECORD IN THIS REPORT

Historic Architectural Survey Report of Arlington County, Virginia Traceries, 1997 Page 100

THEME: SUBSISTENCE/AGRICULTURE

RESOURCE TYPES: Farmsteads

Historically, farming and agriculture have been one of the most important industries in Arlington County, playing a significant role in defining its character throughout the 19th century. While no agricultural-related resources such as barns, chicken houses, and agricultural fields were recorded during the survey, three properties were documented as being historically associated with the Subsistence/Agriculture Theme. These include Sunnydale Farm (000-1327), the Kollmeyer-Corbett House (000-1765), and the central Control Building of the Virginia Department of Transportation [VDOT] (000-1990).

The properties known as Sunnydale Farm and the Kollmeyer-Corbett House respectively contain the main dwelling and overseer's house of an antebellum plantation. As discussed in the Domestic Theme, the buildings are the only extant remnants of the farmsteads documented in the survey.

Dating from the early part of the 20th century is the Central Control Building of VDOT at 1440 Columbia Pike. The property was listed as a poultry farm on historic maps, consisting of a main dwelling and numerous rectangular chicken houses, although little more is known about the property. It was subsequently purchased by the Virginia Department of Transportation, which razed several of the poultry-associated structures. Extant buildings noted on the historic maps are the main dwelling, designed in the Italian Renaissance style, and the rectangular brick building presently used as a garage.




Figure 65: Garage at the VDOT Complex (000-1990)

Page No. 1

ARLINGTON COUNTY SURVEY: SUBSISTENCE/AGRICULTURE THEME

VDHR ID #	PROPERTY NAME	ADDRESS		ESOURCE(S)
000-1327	Sunnydale Farm	822 S. 20th Street	1840 - Si 1860	ingle Dwelling
000-1765	Kollmeyer-Corbett House	1708 S. Lincoln Street		verseer's ' ouse
000-1990	VDOT - Central Control Building	1440 Columbia Pike	1915- Si 1930	ingle Dwelling

³ RECORDS IN THIS REPORT

RESEARCH DESIGN

Objectives

The goal of the multi-phase project was to gather and evaluate information about the historic properties and their resources located within the Neighborhood Service Areas F, G, and H, and selected Target Areas in the southern portion of Arlington County in an effort to more fully comprehend and support their contribution to the County's heritage. The project was intended to: 1) synthesize and complete documentation of previously identified historic properties into a computerized database format; 2) collect additional information on and survey previously unidentified or unevaluated historic properties and potential historic districts; and 3) heighten public awareness about historic resources in Arlington County to encourage citizen appreciation of their history.

Scope of Work

The project was organized into basic tasks:

- the survey and documentation to the reconnaissance level of approximately 1015 historic resources. Phase I included the identification and survey of 761 resources within Neighborhood Service Area H and the Target Areas of Arna Valley, Nauck, and Columbia Heights West. Phase II completed the survey of Neighborhood Service Areas H and G, Glen Carlyn, and a portion of the Barcroft neighborhood community, all to the 1936 date of construction as based on historic maps and one-site survey; and
- 2) the identification of potential historic districts and individual eligible properties for listing on the Virginia Landmarks Register and the National Register of Historic Places.

Methodology

Approach

Traceries approached this project as a coordinated effort of experienced professional architectural historians working with the Department of Community Planning, Housing and Development and the Virginia Department of Historic Resources (VDHR) in an effort to produce a cost effective survey that would meet VDHR's high standards, as well as provide information needed to Arlington County.

This was accomplished by working closely with Arlington County and its representatives to identify important architectural resources; by taking full advantage of the Integrated

Preservation Software database (IPS) to document and analyze historic properties; by understanding the history and geography to insure that selected cultural resources accurately illustrate the County's historic context through the best-preserved and least-altered examples as subsumed under VDHR's eighteen historic context themes; by utilizing years of sound survey experience to ensure an efficient effort; by employing a management methodology that is designed to result in an on-time performance; and by maximizing the potential of an experienced staff.

To achieve the desired products, Traceries organized a team with the credentials, skills, and successful experience to do the work. The team was composed of four members: a Project Manager/Senior Architectural Historian and three Architectural Historian/Surveyors. The Project Manager/Senior Architectural Historian managed the administration of the survey project, directed the tasks and was responsible for preparing the Final Survey Report. She also functioned as the primary architectural historian, working with the team to evaluate the resources based on the historic context prepared in Phase I. Additionally, the Senior Architectural Historian was responsible for conducting the work involving the assessment of potential historic districts, including the windshield survey, brief historic overview, and preparation of preliminary recommendations regarding these areas. The Architectural Historian/Surveyors managed the information on previously recorded resources --synthesizing, consolidating, undertaking data entry, located the properties and resources, and updated records as appropriate. They worked together in the field, surveying and documenting resources that met the survey criteria.

Basic to the methodology was the determination of a criteria for selecting properties to be surveyed using VDHR standards, historic themes, and requirements. This was a team effort that allowed on-site decision-making. A system was established to select properties for survey by synthesizing the VDHR standards, the eighteen VDHR historic context themes, the basic historic context outline, and VDHR contractual requirements. Next, a plan was developed for managing the information on the previously recorded properties, for updating records as necessary, and for identifying and surveying 1000 new resources for survey at the Reconnaissance Level.

The recordation of the properties to VDHR standards ensured the successful completion of the contract. Implementing the Survey Design, 1015 resources were surveyed to a Reconnaissance Level. All previously recorded properties were located and information brought up to a standard equal to that employed for the new identified resources.

Each Reconnaissance Level Survey Form recorded a single property, including its primary and secondary resources. Each completed form for resources that contained a contributing primary resource included a detailed physical description of that primary resource as well as a brief description of the secondary resources on the property. It also included a brief evaluation of the property as an entity, placing it in its local historical and architectural context. All forms were accompanied by labeled, black-and-white photographs that document the resource. The photographic documentation included a range of two to five views, with an average of four views of the primary resource and a minimum of one

photograph per contributing secondary resource or group of secondary resources if located close together. The photographs sufficiently illustrate the architectural character of the primary resource: at least one photograph was taken at close range. A simple site plan sketch of the property indicating the relationship between primary and secondary resources was completed for each surveyed property. The site plans were prepared neatly in pencil on graph paper. The site plan sketch included the main road and any significant natural features. A copy of the relevant section of the USGS Quadrangle map was submitted with each form.

Representative examples of cultural resources over fifty years old were selected for recordation using our understanding of the history of Arlington County and related architecture. With assistance from the VDHR staff and the Department of Community Planning, Housing and Development of Arlington County, survey priorities were Preference was given to those properties within sections of the county established. identified as the Neighborhood Service Areas F. G and H. Efforts were made to identify the best-preserved and least-altered examples of various resource types subsumed under the eighteen VDHR historic themes. Special attention was paid to early outbuildings and structures, significant buildings in poor condition or threatened by imminent destruction, resources related to ethnic minority cultures, pre-1860 resources, including outbuildings and farm structures, previously surveyed properties that warranted updated or additional information, and significant buildings that may be affected by transportation network improvements (i.e. road or railroad construction). All properties with primary resources more than fifty years of age were surveyed.

To summarize, Traceries approached this project with a commitment to understanding the historic context and development of modern Arlington County before we began the survey, with a sound background in IPS, with a thorough understanding of VDHR's survey requirements, with knowledge of Virginia architecture and its related resources, and with a commitment to preparing a survey that will take advantage of the talents and experience of our staff.

Work Plan

Implementation of the proposed work was based on an incremental process as outlined in the following seven task descriptions.

> TASK 1: Project Organization and Management

Survey Design (including Initial Public Presentation) TASK 2:

TASK 3: Survey **IPS** TASK 4:

TASK 5: **Evaluation of Properties**

TASK 6: Architectural Survey Report

Project Completion TASK 7:

TASK 1: PROJECT ORGANIZATION AND MANAGEMENT

Project organization consisted of the establishment of a work schedule, coordination of the team members and the County staff, establishment of work assignments, arrangement for the necessary materials to undertake the work tasks, and maintenance of the project schedule.

The project manager, largely responsible for organization and management, functioned as liaison between Arlington County, the Department of Historic Resources, and the project team. Activities included regular monitoring of the project's progress, preparation of the monthly progress reports, problem-solving in conjunction with DHR and project staff, and attendance at required progress meetings with the County and DHR representatives.

The project was managed through a system of task-oriented hierarchy. Incremental monitoring was combined with milestone review indicated as "results" for each task listed in the work plan. The monthly progress reports recorded milestone completion for DHR review.

TASK 2: SURVEY DESIGN

Prior to beginning field work, all existing materials relevant to Arlington County contained within the VDHR archives were reviewed. Materials contained within the County's historical collection at the Historical Society, the Library of Congress, the Virginia Room at the Arlington County Library and archives at other repositories in the county, as well as state and federal archives, were reviewed.

Arlington County Planning staff was consulted regarding any newly proposed development projects that may affect the future of the survey areas' historic resources. Documents, including the local comprehensive plan, Virginia Department of Transportation Six-Year Plan, and public utility plans, were reviewed.

In preparation for field work, the reviewed materials, maps and previous survey route were studied to determine the best approach for covering as much of the survey area as possible. As occurred in Phase I, known properties were selected based on the Survey Criteria as stated in the RFP Section III. STATEMENT OF NEED; C. SURVEY CRITERIA. This information was discussed and the potential course of action prepared for the County staff's review and approval. The survey design was revised and up-dated as necessary during the course of the on-site and archival efforts.

During this phase, a public meeting was held to explain the Phase II survey effort to interested Arlington County officials, members of local historical associations, residents and owners. A general presentation introduced the survey team, explained the survey effort and its history, addressed County and DHR preservation goals, and presented the survey design. Attendees were asked to provide information that might aid the effort. The presentation included slides that illustrated the accomplishments of the Phase I survey effort and

discussed the anticipation for Phase II activities, the DHR survey process, and the survey's potential for protecting Arlington County's historic architectural resources.

TASK 3: SURVEY

Upon completion of a survey schedule, the surveyors began the on-site survey work, following assigned routes. All work followed DHR standards and properties selected during the on-site survey met the published Survey Criteria. Selected properties were documented to the reconnaissance level as appropriate, including site plans and photographs of the exterior and interior where appropriate (and possible). Color slides were taken as appropriate throughout the survey effort. The photographs taken on-site were developed as the survey progressed. As the 3-1/2" by 5" black and white photographs were processed, labeling in pencil was conducted. Negative envelopes, negatives and color slides were also labeled to DHR standards. For those properties which were fifty years or older, but not selected for survey, map coding was conducted. All information collected during this task was filed into property file folders.

Concurrent with the on-site survey, archival sources were researched at the local, state and federal level, including primary and secondary sources. The bibliography developed in Phase I was expanded to include the additional sources. As information was gathered, it was synthesized with individual property survey files.

TASK 4: IPS

Information collected and recorded during the on-site field survey was entered into the Virginia Department of Historic Resources-Integrated Preservation Software database (VDHR-IPS). Data on each property surveyed was recorded as a single IPS record, as required by the VDHR survey program. At appropriate intervals throughout the project, each IPS property record was reviewed for accuracy and consistency. Upon review of the database and following corrections, frequency reports and tabular reports were generated. These reports provided organized data for analysis and incorporation into the Architectural Survey Report.

Various computer reports were generated for this project including:

- Arlington County Survey: Inventory of All Properties by VDHR ID Number
- Arlington County Survey: Inventory of All Properties by Name
- Arlington County Survey: Date of Primary Reource with Style
- Arlington County Survey: Wuzit of Primary Resource VDHR ID Number
- Arlington County Survey: Thematic Report by VDHR ID Number

VDHR-IPS was an important component of the survey, and will be a useful planning tool for Arlington County. The information in the database can be updated as needed and used to generate a variety of reports beyond those prepared for this study.

TASK 5: EVALUATION OF PROPERTIES

Reports generated by IPS were analyzed and properties considered potentially eligible as individual landmarks and as historic districts for listing on the National Register were evaluated within the context of the survey database, historic themes and historic context.

TASK 6: ARCHITECTURAL SURVEY REPORT

On-site and archival findings were assembled and synthesized in preparation for review prior to drafting the final report. One set of VDHR survey file envelopes were labeled for VDHR; one set of manila file folders for the County. The appropriate documentation, labeled photographs and negatives, and site plans were placed in the appropriate envelope or file. USGS Quadrangle Maps and County Base Maps were marked to indicate the surveyed properties for both VDHR and the county. All envelopes/files were checked for completion.

The Architectural Survey Report was prepared in conformance with the VDHR Guidelines for survey reports. Historic properties associated with the relevant themes were discussed in the historic context narratives. Illustrations, including photographs, drawings, maps, tables, charts, and other graphics were prepared. The draft document was distributed to the County and VDHR.

TASK 7: PROJECT COMPLETION

All required products were prepared for the County and VDHR. Two copies of the survey data and reports were exported for import into VDHR's master database. Two diskettes containing Arlington County survey data were prepared for submission. Two diskettes holding a copy of the text of the Architectural Survey Report in Word Perfect 6.0 were prepared. Two original unbound and ten (10) bound copies of the Architectural Survey Report were prepared. Two sets of hard-copy survey forms, photographs, maps, and other materials were made ready for submission. One set of negatives was prepared for VDHR. All products were submitted to the appropriate body.

At the completion of the survey, a final presentation was made to a selected official body in the County. This presentation summarized the findings and responded to questions and issues. In addition, a presentation was made to the VDHR National Register Evaluation Team focusing on those properties or districts deemed potentially eligible for the National Register.

Expected Results

As presented in VDHR's Request for Proposal (RFP) and defined in the contract, it was expected that 1000 properties would be surveyed to the Reconnaissance Level. In addition to the Reconnaissance Level Survey, a windshield survey was to be conducted for potential historic districts and appropriate recommendations made to VDHR and Arlington County. The boundaries for the potential historic district located on South Arlington Ridge Road, as defined in Phase I, are expected to be enlarged.

Through the implementation of the survey design, it was anticipated that the survey would provide a comprehensive sampling of architecture and other resources related to the eighteen historic themes established by VDHR. Given the heavy concentration of residential buildings in Arlington County, it was anticipated that the Domestic theme would be the best represented; in addition, it was anticipated that the detached single-family dwelling would be the most prevalent type to be surveyed.

SURVEY FINDINGS

ARLINGTON COUNTY DATABASE HOLDINGS

The survey and documentation of properties in Arlington County was completed to the approved standards of the Virginia Department of Historic Resources. The results of the project survey are as follows:

One Thousand, fifteen (1015) properties were recorded to the Reconnaissance Level. Each Reconnaissance Level Survey Form recorded a single property, including primary and secondary resources.

One Thousand, fifteen (1015) properties were evaluated as Historic and fully surveyed to the Reconnaissance Level. Each form provides a detailed physical description of the primary resource as well as a brief description of the secondary resources on the property. It includes a brief evaluation of the property, placing it in its local historical and architectural context. form is accompanied by labeled, black-and-white photographs that adequately document property's resources. Adequate photographic documentation includes several views of the primary resource and a minimum of one photograph per historic secondary resource or group of secondary resources if they are located close together. Photographs illustrate the architectural character of the resource, with at least one photograph taken at close range. A simple site plan sketch of the property indicating the relationship between primary and secondary resources is included for each surveyed property. The site plan sketch indicates the main road and any significant natural features such as creeks and rivers. A copy of the relevant section of the county base map is filed with each form.

SUMMARY AND ANALYSIS OF SURVEY FINDINGS

Summary

The VDHR-Integrated Preservation Software System (VDHR-IPS) is a computer system developed by the National Park Service and customized to meet VDHR's computer needs and desires. VDHR-IPS contains an individual database for Arlington County, created as part of the Phase I Architectural Survey project. Under Phase II, the database contains a total of 1015 records, all of which were determined to be historic. Together with the historic properties identified during the Phase I Survey of Arlington County, the master database contains approximately 1776 resources.

ARLINGTON COUNTY SURVEY: INVENTORY OF ALL PROPERTIES BY VDHR ID NUMBER

VDHR ID #	PROPERTY NAME	ADDRESS	DATE
UUU-1203	HOUSE, 1245 Vakcrest Road, South	1245 S. Oakcrest Road	1938
000-1264	House, 1239 Oakcrest Road, South	1239 S. Oakcrest Road	1941
000-1265	House, 1233 Oakcrest Road, South	1233 S. Oakcrest Road	1938-1939
000-1266	House, 1227 Oakcrest Road. South	1227 S. Oakcrest Road	1936-1942
000-1267	House, 1221 Oakcrest Road. South	1221 S. Oakcrest Road	1936-1942
000-1268	House, 1217 Oakcrest Road. South	1217 S. Oakcrest Road	1936-1945
000-1269	House, 1209 Oakcrest Road, South	1217 S. Oakcrest Road 1209 S. Oakcrest Road	1936-1942
000-1270	House, 2410 Lynn Street, South	2410 S. Lynn Street	1936-1942
000-1271	House, 2501 Fort Scott Drive	2501 Fort Scott Drive	1936-1942
000-1272	House, 2430 Fort Scott Drive	2430 Fort Scott Drive	1936-1942
000-1273	House, 2421 Fort Scott Drive	2430 Fort Scott Drive 2421 Fort Scott Drive	1941
000-1274 000-1275	House, 1224 Oakcrest Road, South	1227 S. Oakcrest Road	1925-1936
000-1275	House, 2427 Fort Scott Drive	2427 Fort Scott Orive	1941
000-1270	House, 2415 Fort Scott Drive	2415 Fort Scott Drive	1938
000-1278	House, 2401 Fort Scott Drive House, 2409 Fort Scott Drive	2401 LOLF PCOLL OLIVE	1936-1942
000-1279	House, 2301 Fort Scott Drive	2409 Fort Scott Drive	1936-1942
000-1280	House, 2315 Fort Scott Drive	2301 Fort Scott Drive	1936-1942
000-1281	House, 2400 Fort Scott Drive	2315 Fort Scott Drive	1936-1942
000-1282	House, 2316 Fort Scott Drive	2400 Fort Scott Drive 2316 Fort Scott Drive	1936-1942
000-1283	House, 2406 Fort Scott Drive	2406 Fort Scott Drive	1936-1942
000-1284	House, 2322 Fort Scott Drive	2322 Fort Scott Drive	1936-1942
000-1285	House, 2401 Lynn Street, South	2401 S. Lynn Street	1936-1942 1936-1942
000-1286	House, 2402 Fort Scott Drive	2402 Fort Scott Drive	1936-1942
000-1287	House, 2515 Fort Scott Drive	2402 Fort Scott Drive 2515 Fort Scott Drive	1941
000-1288	House, 2412 Fort Scott Drive	2412 Fort Scott Drive	1936-1942
000-1289	House, 1013 26th Street. South	1013 S. 26th Street	1936-1942
000-1290	House, 2506 Fort Scott Orive	2506 Fort Scott Orive	1936-1942
000-1291	House, 1016 26th Street, South	1016 S. 26th Street	1936-1942
000-1292	House, 2518 Fort Scott Drive	2518 Fort Scott Drive	1936-1942
000-1293	House, 1027 26th Street, South	1027 S. 26th Street	1936-1942
000-1294	House, 1009 26th Street, South	1009 S. 26th Street	1936-1942
000-1295 000-1296	House, 1053 26th Street, South	1053 S. 26th Street 1049 S. 26th Street	1936-1942
000-1297	House, 1049 26th Street, South	1049 S. 26th Street	1936-1942
000-1298	House, 1039 26th Street, South	1039 S. 26th Street	1936-1942
000-1299	House, 1045 26th Street, South House, 1030 26th Street, South	1045 S. 26th Street	1936-1942
000-1300	House, 1035 26th Street, South	1030 S. 26th Street 1035 S. 26th Street	1936-1942
000-1301	House, 1006 26th Street, South	1035 S. 26th Street 1006 S. 26th Street	1939-1940
000-1302	House, 1060 26th Road, South		1937
000-1303	House, 2620 Fort Scott Drive	1060 S. 26th Road 2620 Fort Scott Drive	1936-1942
000 - 1304	House, 1057 26th Road, South	1057 S. 26th Road	1936-1942 1936-1942
000-1305	House, 1200 26th Street, South	1200 S. 26th Street	1936-1942
000-1306	House, 1201 26th Street, South	1201 S. 26th Street	1936-1942
000-1307	House, 1212 26th Street, South	1212 S. 26th Street	1936-1942
000-1308	House, 1211 26th Street, South	1211 S. 26th Street	1936-1942
000-1309	House, 710 18th Street. South	710 S. 18th Street	1936-1942
000-1310	House, 1211 25th Street, South	1211 S. 25th Street	1936-1942
000-1311	House, 724 18th Street, South	724 S. 18th Street	1936-1942
000-1312	House, 614 18th Street, South	614 S. 18th Street	1936-1942
000-1313	House, 1004 18th Street, South	1004 S. 18th Street	1936-1942
000-1314 000-1315	House, 732 18th Street, South	732 S. 18th Street	1936-1942
	House, 1027 19th Street, South	1027 S. 19th Street	1936-1942
~~~ "1J1U	House, 736 18th Street, South	736 S. 18th Street	1936-1942

Page No. 2

ARLINGTON COUNTY SURVEY: INVENTORY OF ALL PROPERTIES BY ID#

ARLINGTON CO	NNIA 208AEA: TUAEULOKI OL WEE LVOLEVLIED	24 6 % xc //	**
VOHR ID #	PROPERTY NAME	AODRESS	DATE = ===================================
000-1317	unica 1940 Ivnn Street. SOULD	1940 S. Lynn Street 1008 S. 18th Street 1038 S. 20th Street	1936-1942 1936-1942 1036-1942
000-1318	House, 1008 18th Street, South	1038 S. 20th Street	1936-1942
000-1319	House, 1038 20th Street, South	1120 S. 19th Street	1940-1942
000-1320	House, 1120 19th Street, South	1004 S. 20th Street	1936-1942
000-1321	House, 1004 20th Street, South	1818 S. Lynn Street	1936-1942
000-1322	House, 1818 Lynn Street, South	opy s 20th Street	1936-1942
000-1323	House, 927 20th Street, South	1616 S. Lynn Street	1938
000-1324	House, 1616 Lynn Street, South	836 S. 20th Street	1938
000-1325	Twin Dwelling, 836-838 20th Street,	030 3. 2022 03. 00.	,
	South	1016 S. 20th Street	1936-1942
000-1326	House, 1016 20th Street, South	822 S. 20th Street	1840-1860
000-1327	Sunnydale Farm	2001 S. Joyce Street	1936-1942
000-1328	House, 2001 Joyce Street, South	805 S. 20th Street	1936-1942
000-1329	Store, 805 20th Street, South	928 S. 20th Street	1942
000-1330	House, 928 20th Street, South	624 S. 20th Street	1936-1942
000-1331	House, 624 20th Street, South	832 S. 20th Street	1938
000-1332	Twin Dwelling, 832-834 20th Street,	COL C. WOW, TO THE	
	South Stant South	612 S. 20th Street	1936-1942
000-1333	House, 612 20th Street, South	830 S. 20th Street	1936-1942
000-1334	House, 830 20th Street, South	606 S. 19th Street	1936-1942
000-1335	House, 606 19th Street, South	813 S. 20th Street	1936-1942
000-1336	Twin Dwelling, 813-815 20th Street,		
	South	626 S. 19th Street	1920 - 1930
000-1337	House, 626 19th Street, South	774 S. 20th Street	1936-1942
000-1338	House, 724 20th Street, South	809 S. 19th Street	1936-1942
000-1339	House, 809 19th Street, South House, 718 20th Street, South	718 S. 20th Street	1936-1942
000-1340	House, 629 21st Street, South	629 S. 21st Street	1936-1942
000-1341	House, 619 20th Street, South	ลาด S. 20th Street	1936-1942
000-1342	House, 2000 Grant Street, South	onnn s Grant Street	1936-1942
000-1343	House, 606 20th Street, South	606 S. 20th Street	1936-1942
000-1344	House, 709 21st Street, South	709 S. 21st Street	1936-1942
000-1345	House, 2815 Arlington Ridge Road,	2815 S. Arlington Ridge	1936-1942
000-1346	South	Road	1000 1010
*** ***	House, 916 21st Street, South	916 S. 21st Street	1936-1942
000-1347	House, 722 19th Street, South	722 S. 19th Street	1936-1942
000-1348	House, 928 21st Street, South	928 S. 21st Street	1936-1942
000-1349	House, 717 19th Street, South	717 S. 19th Street	1936-1942
000-1350	House, 935 21st Street, South	935 S. 21st Street	1936-1942
000-1351	House, 715 20th Street, South	715 S. 20th Street	1936-1942
000-1352	House, 2108 Joyce Street, South	2108 S. Joyce Street	1940-1944
000-1353	House, 637 21st Street, South	637 S. 21st Street	1936-1942 1940-1944
000-1354	House, 2110 Joyce Street, South	2110 S. Joyce Street	1936-1942
000-1355	House, 643 21st Street, South	643 S. 21st Street	1930-1944 1940-1944
000-1356	House, 2116 Joyce Street, South	2116 S. Joyce Street	1940-1947
000-1357	House, 835 21st Street, South	835 S. 21st Street	1930-1942
000-1358	House, 2202 Joyce Street, South	2202 S. Joyce Street	1936 - 1942
000-1359	House, 912 21st Street, South	912 S. 21st Street	1930-1942
000-1360	House, 937 17th Street, South	937 S. 17th Street	1942-1940
000-1361 000-1362	House, 921 21st Street, South	921 S. 21st Street	1942-1946
000-1363	House, 923 17th Street, South	923 S. 17th Street	1936-1942
000-1363 000-1364	House, 932 21st Street, South	932 S. 21st Street	1942
000-1365	House 915 17th Street, South	915 S. 17th Street	1940-1944
000-1366	House, 2100 Joyce Street, South	2100 S. Joyce Street	4074 40 1
000-1200	scoromond because		

VDHR ID #	PROPERTY NAME	ADDRE	ESS	DATE
000-1367	House, 907 17th Street, South	907	S. 17th Street	1942-1946
000-1368	House, 2104 Joyce Street, South	2104		1040 1044
000-1369	House, 900 17th Street, South	900	<b></b>	1942-1946
000-1370	House, 2114 Joyce Street, South	2114	S. Joyce Street	1940-1944
000-1371	House, 918 17th Street, South	918	S. 17th Street	
000-1372	House, 931 17th Street, South	931	S. 17th Street	1942-1946
000-1373	House, 926 17th Street, South	926		1942-1946 1942-1946
000-1374	House, 927 17th Street, South	927	S. 17th Street	
000-1375	House, 936 17th Street, South	936	S. 17th Street	1942-1946
000-1376	House, 919 17th Street, South	919		1942-1946 1942-1946
000-1377	House, 1806 Hayes Street, South	1806		
000-1378	House, 911 17th Street, South	911		1925-1936
000-1379	House, 1906 Ives Street, South	1906		1942-1946
000-1380	House, 901 17th Street, South	901		1936-1942
000-1381	House, 2308 Fern Street, South	5308	S. Fern Street	1942-1946
000-1382	House, 906 17th Street, South	2300 906	S. 17th Street	1925-1936
000 - 1383	House, 2306 Eads Street, South	2306		1942-1946
000-1384	House, 910 17th Street, South			1936-1942
000-1385	House, 628 22nd Street, South	910	S. 17th Street	1942-1946
000-1386	House, 922 17th Street, South	628	S. 22nd Street	1936-1942
000-1387	Apartment Building, 702 22nd	922	S. 17th Street	1942-1946
A00.1701	Street, South	702	S. 22nd Street	1936-1942
000-1388	House, 930 17th Street, South	930	S. 17th Street	1942-1946
000-1389	Apartment Building, 710 22nd	710		1936-1942
	Street, South .			
000-1390	House, 810 18th Street, South	810	S. 18th Street	1936-1946
000-1391	House, 2205 Fern Street, South	2205	S. Fern Street	1936-1942
	Realty Company			
000-1392	House, 2321 Fern Street, South	2321	S. Fern Street	1936-1942
000-1393	House, 936 21st Street, South	936	S. 21st Street	1936-1942
000-1394	House, 616 22nd Street, South	616	S. 22nd Street	1936-1942
000-1395	House, 2311 Inge Street, South	2311	S. Inge Street	1939
000-1396	House, 624 22nd Street, South	624		1936-1942
000-1397	House, 1315 20th Street, South	1315		1936-1942
000-1398	House, 636 22nd Street, South	636		1936-1942
000-1399	House, 1318 20th Street, South	1318		1936-1942
000-1400	House, 2206 Grant Street, South	2206		1936-1942
000-1401	House, 1400 20th Street, South	1400		1941
000-1402	House, 2201 Fern Street, South	2201		1936-1942
000-1403	House, 1407 21st Street, South	1407		1936-1942
000-1404	House, 2204 Joyce Street, South	2204		1936-1942
000-1405	House, 1400 21st Street, South	1400		1941
000-1406	House, 1001 23rd Street, South	1001		1936-1942
	House, 1318 21st Street, South	1318	m m m m m m m m m m m m m m m m m m m	1936-1942
000-1408	House, 1323 20th Street, South	1323		1936-1942
000-1409	House, 1312 22nd Street, South	1312		1925-1936
000-1410	House, 1314 20th Street, South	1314		1930-1936
000-1411	House, 1715 Army-Navy Drive	1715		1936-1942
000-1412	House, 1322 20th Street, South	1322		1936-1942
000-1413	House, 1811 Army-Navy Drive	1811		1936-1942
000-1414	House, 1313 21st Street, South	1313		1936-1942
	House, 1908 Arlington Ridge Road,	1908		1920-1935
	South	Road	and the second s	
000-1416	House, 1411 21st Street, South	1411	S. 21st Street	1936-1942

VOHR ID #	PROPERTY NAME	ADDRESS	DATE
000-1417	House, 1922 Arlington Ridge Road, South	1922 S. Arlington Ridge Road	1922
000-1418 000-1419	House, 1406 21st Street, South House, 1806 Arlington Ridge Road, South	1406 S. 21st Street 1806 S. Arlington Ridge Road	1936-1942 1920-1936
000-1420 000-1421	House, 1314 21st Street, South House, 1722 Arlington Ridge Road, South	1314 S. 21st Street 1722 S. Arlington Ridge Road	1936-1942 1936-1942
000-1422 000-1423	House, 1313 22nd Street, South House, 1714 Arlington Ridge Road, South	1313 S. 22nd Street 1714 S. Arlington Ridge Road	1936-1942 1936-1942
000-1424 000-1425	House, 1709 Army-Navy Drive House, 1618 Arlington Ridge Road, South	1709 Army-Navy Drive 1618 S. Arlington Ridge Road	1939 1926-1936
000-1426 000-1427	House, 1805 Army-Navy Drive House, 1706 Arlington Ridge Road, South	1805 Army-Navy Drive 1706 S. Arlington Ridge Road	1936-1942 1936-1942
000-1428	House, 1826 Arlington Ridge Road, South	1826 S. Arlington Ridge Road	1925 - 1936
000-1429	House, 1608 Arlington Ridge Road, South	1608 S. Arlington Ridge Road	1925-1936
000-1430	House, 1914 Arlington Ridge Road, South	1914 S. Arlington Ridge Road	1925-1936
000-1431	House, 1607 Arlington Ridge Road, South	1607 S. Arlington Ridge Road	1936-1942
000-1432 000-1433 000-1434	House, 1611 Army-Navy Drive House, 1800 Lynn Street, South House, 1707 Arlington Ridge Road, South	1611 Army-Navy Drive 1800 S. Lynn Street 1707 S. Arlington Ridge Road	1936-1942 1925-1935 1942
000-1435 000-1436 000-1437 000-1438 000-1439 000-1440 000-1441 000-1442 000-1443	Wythe House House, 1604 Lynn Street, South House, 1312 23rd Street, South House, 1315 23rd Street, South House, 2312 Nash Street, South House, 1308 23rd Street, South House, 2328 Nash Street, South House, 2308 Nash Street, South House, 2019 Arlington Ridge Road, South	1325 S. 23rd Street 1604 S. Lynn Street 1312 S. 23rd Street 1315 S. 23rd Street 2312 S. Nash Street 1308 S. 23rd Street 2328 S. Nash Street 2308 S. Nash Street 2019 S. Arlington Ridge Road	1936 1936-1942 1933 1936 1937 1925-1936 1936 1936-1942 1936-1942
000-1444 000-1445	House, 2318 Nash Street, South House, 2310 Arlington Ridge Road, South	2318 S. Nash Street 2310 S. Arlington Ridge Road	1936 1925-1936
000-1446 000-1447 000-1448 000-1449 000-1451 000-1452 000-1453 000-1454 000-1455 000-1456 000-1457	House, 2336 Nash Street, South House, 2346 Nash Street, South House, 1409 24th Street, South House, 2350 Nash Street, South House, 2347 Nash Street, South House, 2353 Nash Street, South House, 2343 Nash Street, South House, 2327 Nash Street, South House, 2327 Nash Street, South House, 2333 Nash Street, South House, 2315 Nash Street, South House, South House, South	2336 S. Nash Street 2346 S. Nash Street 1409 S. 24th Street 2350 S. Nash Street 2347 S. Nash Street 2353 S. Nash Street 2343 S. Nash Street 2349 S. Nash Street 2327 S. Nash Street 2327 S. Nash Street 2333 S. Nash Street 1307 S. 24th Street 2315 S. Nash Street	1938 1936-1942 1936-1942 1936-1942 1936-1942 1940 1938-1939 1937 1937 1938 1939

Page No. 5

VDHR ID #	PROPERTY NAME	ADDRESS	DATE ======
000-1458	House, 2012 Arlington Ridge Road, South	2012 S. Arlington Ridge Road	1930-1936
000-1459	House, 2316 Arlington Ridge Road,	2316 S. Arlington Ridge Road	1925-1936
000-1460	House, 2300 Arlington Ridge Road, South	2300 S. Arlington Ridge Road	1925-1936
000-1461	House, 2330 Meade Street, South	2330 S. Meade Street	1935
000-1462	House, 2322 Arlington Ridge Road, South	2322 S. Arlington Ridge Road	1933
000-1463	House, 2334 Meade Street, South	2334 S. Meade Street	1925-1936
000-1464	House, 2326 Meade Street, South	2326 S. Meade Street	1935
000-1465	House, 2346 Meade Street, South	2346 S. Meade Street	1935
000-1466	House, 2338 Meade Street, South	2338 S. Meade Street	1935
000-1467	House, 1300 24th Street, South	1300 S. 24th Street	1941 1930-1936
000-1468	House, 2342 Meade Street, South	2342 S. Meade Street	1935-
000-1469	House, 2353 Meade Street, South	2353 S. Meade Street	
000-1470	House, 1232 24th Street, South	1232 S. 24th Street	1941
000-1471	House, 2343 Meade Street, South	2343 S. Meade Street	1935
000-1472	House, 2347 Meade Street, South	2347 S. Meade Street	1935
000-1473	House, 1312 24th Street, South	1312 S. 24th Street	1940
000-1474	House, 2335 Meade Street, South	2335 S. Meade Street	1936-1942
000-1475	House, 1306 24th Street, South	1306 S. 24th Street	1940
000-1476	House, 1318 24th Street, South	1318 S. 24th Street	1936-1942
000-1477	House, 1404 22nd Street, South	1404 S. 22nd Street	1925-1936
000-1478	House, 2305 Pierce Street, South	2305 S. Pierce Street	1930-1936
000-1479	House, 1031 21st Street, South	1031 S. 21st Street	1936-1942
000-1480	House, 1019 21st Street, South	1019 S. 21st Street	1936-1942
000-1481	House, 1017 21st Street, South	1017 S. 21st Street	1936-1942 1936-1942
000-1482	House, 1015 21st Street, South	1015 S. 21st Street	1930-1942
000-1483	House, 1009 21st Street, South	1009 S. 21st Street	1936-1942
000-1484	House, 1011 21st Street, South	1011 S. 21st Street	1936-1942
000-1485	House, 1022 21st Street, South	1022 S. 21st Street	1936-1942
000-1486	House, 1018 21st Street, South	1018 S. 21st Street	1936-1942
000-1487	House, 2308 Inge Street, South	2308 S. Inge Street	1930-1942
000-1488	House, 2306 Inge Street, South	2306 S. Inge Street	1936
000-1489	House, 2313 June Street, South	2313 S. June Street	1936-1942
000-1490	House, 2310 June Street, South	2310 S. June Street	1936-1942
000-1491	House, 1111 23rd Road, South	1111 S. 23rd Road	1936-1942
000-1492	House, 2326 Joyce Street, South	2326 S. Joyce Street	1930-1941
000-1493	House, 1005 26th Street, South	1005 S. 26th Street	1936-1942
000-1494	House, 2320 Joyce Street, South	2320 S. Joyce Street	1936-1942
000-1495	House, 2321 Joyce Street, South	2321 S. Joyce Street	1936-1942
000-1496	House, 2401 Joyce Street, South	2401 S. Joyce Street	1936-1942
000-1497	House, 2405 Joyce Street, South	2405 S. Joyce Street	1936-1942
000-1498	House, 947 26th Street, South	947 S. 26th Street 943 S. 26th Street	1940
000-1499	House, 943 26th Street, South		1940
000-1500	House, 939 26th Street, South	The second secon	1940
000-1501	House, 935 26th Street, South	935 S. 26th Street 942 S. 26th Street	1938
000-1502	House, 942 26th Street, South		1936-1942
000-1503	House, 2410 Inge Street, South	2410 S. Inge Street	1936-1942
000-1504	House, 2324 Inge Street, South	2324 - S. Inge Street	1936-1942
000-1505	House, 2404 Inge Street, South	2404 S. Inge Street	1936-1942
000-1506 000-1507	House, 2409 Inge Street, South House, 2411 Inge Street, South	2409 S. Inge Street 2411 S. Inge Street	1936-1942
000-1501	monday with and account and	<del></del>	

	¥1.	***	**	
South Suth The state	222 223 223 200	THOSE STATES	ottree treet treet	ă ă ă
s Street, South 5 Street, South 5 Street, South	~ ~~ ***		74: 44: 66: 74:	1936-1942 1936-1942
Street, South Place, South	m		2 0 0 0 t	నిద
lace, South		22	000	<u> </u>
Tace, South		<u> </u>	) U (	<u> </u>
ace, South			0 0 0 0 0 0	2000 2000 2000 2000 2000 2000 2000 200
Place, South		<u> </u>	0 0 0 0	<u> </u>
ace, South	,		, 0 0 , 0 0 , 0 0	, 0
ate, Journ Street, South	C.	٠,٨	223	°
Street, South treet, South	~	. Mayes Street	reet	1936-1942 1936-1942
South reet & 26th	S		reet ad, S. Fern	C. C.
21-523 26th Road,	. S	26th Ro	şç	1936-1942
501-503 26th Road,	501 S	. 26th Roa	ĘĊ	1936-1942
0-502 26th Road,	500 S	. 26th Roa	p	1936-1942
0-522 26th Road,	220	. Zeth Roa	ğ	1936-1942
ម្រ ១៥ ១៥ ១៤	900 2616 8	. Soth Street Fern Street	Street Street	1936-1942 1936-1942
-519 26th Road.	~ ~ ~	<u> </u>	2 12	1936-1942
-515 26th Road,	23	. 26th Roa	<u> </u>	1936-1942
9-511 26th Road,	509 S	. 26th Road	72	1936-1942
5-507 26th Road,	505 S	. 26th Road		1936-1942
4-506 26th Road.	504 S	. Zoth Road	72	1936-1942
-510 26th Road,	508	. Z6th Road	ņ	1936-1942
-514 26th Road,	22 2	. 26th Road	Ď	1936-1942
6-518 26th Road,	Š	. 26th Road	Ď	1936-1942
Street, South Street, Street	20020 20122 20124 20124 20124		XXXXX XXXXXX XXXXXXXXXXXXXXXXXXXXXXXXX	1936-1942 1936-1942 1936-1942 1936-1942
เราติดเร	a	? \$ \$ \$	u	* * * * *

VOHR ID #	PROPERTY NAME	ADDRESS	DATE
000-1537	House, 2611 Grant Street, South	2611 S. Grant Street	1944
000-1538	House, 2619 Grant Street, South	2619 S. Grant Street	1936-1942
000-1539	House, 2623 Grant Street, South	LOZO O. Branc Ocieec	1936-1942
000-1540	House, 2627 Grant Street, South	2627 S. Grant Street	1936-1942
000-1541	House, 2631 Grant Street, South	2631 S. Grant Street	1940
000-1542	House, 2700 Grant Street, South	2700 S. Grant Street	1936-1942
000-1543	House, 721 26th Street, South	721 S. 26th Street	1936-1942
000-1544	House, 1025 26th Road, South	1025 S. 26th Road	1936-1942
000-1545	House, 126 Irving Street, South	126 S. Irving Street 1037 S. 26th Road	1920-1935
000-1546	House, 1037 26th Road, South	1001 C 26th Dand	1936-1942
000-1547	House, 1031 26th Road, South	1031 3. 2011 Noad 1047 S. 26th Road	1936-1942
000-1548	House, 1047 26th Road, South House, 1036 26th Road, South	1036 S. 26th Road	1936-1942
000-1549	House, 1044 26th Road, South	1044 S. 26th Road	1936-1942
000-1550 000-1551	House, 2651 Fort Scott Drive	2651 Fort Scott Drive	1936-1942
000-1552	House, 1030 26th Road, South	1030 S. 26th Road	1941
000-1552	House, 2639 Fort Scott Drive	2639 Fort Scott Drive	1936-1942
000-1554	House, 1022 26th Road, South	1022 S. 26th Road	1936-1942
000-1 <b>5</b> 55	House, 2633 Fort Scott Drive	2633 Fort Scott Drive	1940
000-1556	House, 2645 Fort Scott Drive	2645 Fort Scott Drive	1936-1942
000-1557	House, 2612 Joyce Street, South		1936-1942
000-1558	House, 2630 Fort Scott Drive	2630 Fort Scott Drive	1935-1942
000-1559	House, 2618 Joyce Street, South	2618 S. Joyce Street	1930
000-1560	House, 2606 Joyce Street, South	2606 S. Joyce Street 2619 S. Lynn Street	1936-1942
000-1561	House, 2619 Lynn Street, South	2619 S. Lynn Street 2605 S. Joyce Street	1936-1942 1936-1942
000-1562	House, 2605 Joyce Street, South	2605 S. Joyce Street	1936-1942
000-1563	House, 2615 Lynn Street, South	2615 S. Lynn Street	1936
000-1564	House, 1102 Oakcrest Road, South	1102 S. Oakcrest Road 2606 S. Lynn Street	1936-1942
000-1565	House, 2606 Lynn Street, South	2606 S. Lynn Street 2611 S. Lynn Street	1936
000-1566	House, 2611 Lynn Street, South	1215 S. 26th Road	1936-1942
000-1567	House, 1215 26th Road, South House, 2610 Lynn Street, South	2610 S. Lynn Street	1936-1942
000-1568	House, 1222 26th Road, South	1222 S. 26th Road	1937
000-1569 000-1570	House, 2618 Lynn Street, South	2618 S. Lynn Street	1936-1942
000-1571	House, 2712 June Street, South	2712 S. June Street	1936-1942
000-1572	House, 1223 26th Road, South	1223 S. 26th Road	1936-1942
000-1573	House, 2700 June Street, South	2700 S. June Street	
000-1574	House, 1218 26th Road, South	1218 S. 26th Road	1936-1942
000-1575	House, 2701 June Street, South	2701 S. June Street	1936-1942
000-1576	House, 2708 June Street, South	2708 S. June Street	1943
000-1577	House, 1019 27th Street, South	1019 S. 27th Street	1936-1942
000-1578	House, 2648 June Street, South	2648 S. June Street	1936-1942
000-1579	House, 906 26th Place, South	906 S. 26th Place	1936-1942
000-1580	House, 2707 June Street, South	2707 S. June Street	1930-1936
000-1581	House, 808 26th Place, South	808 S. 26th Place	1936-1942
000-1582	House, 910 26th Place, South	910 S. 26th Place	1936-1942 1936-1942
000-1583	House, 727 26th Street, South	727 S. 26th Street	1936-1942
000-1584	House, 820 26th Place, South	820 S. 26th Place 1005 S. 27th Street	1936-1942
000-1585	House, 1005 27th Street, South	811 S. 26th Street	1936-1942
000-1586	House, 811 26th Street, South	2804 S. Joyce Street	1936-1942
000-1587	House, 2804 Joyce Street, South House, 1009 27th Street, South	1009 S. 27th Street	1936-1942
000-1588	House, 2812 Joyce Street, South	2812 S. Joyce Street	1936-1942
000-1589	House, 2012 Joyce Street, South	2704 S. Joyce Street	1936-1942
000-1590	muse, ever velle sereet, serem	**** ** ***** *** *** ***	

VDHR ID #	PROPERTY NAME	ADDRE	ESS	DATE
000-1591	House, 2816 Joyce Street, South	2816	S. Joyce Street	1936-1942
000-1592	House, 2808 Joyce Street, South	2808	S. Joyce Street	1936-1942
000-1593	House, 2824 Joyce Street, South	2824	S. Joyce Street	1936-1942
000-1594	House, 2820 Joyce Street, South	2820	S. Joyce Street	1936-1942
000-1595	House, 2805 Joyce Street, South	2805	S. Joyce Street	1936-1942
000-1596	House, 2823 Joyce Street, South	2823	S. Joyce Street	1936-1942
000-1597	House, 927 28th Street, South	927	S. 28th Street	1936-1942
000-1598	House, 2809 Joyce Street, South	2809	S. Joyce Street	1936-1942
000-1599	House, 2714 Inge Street, South	2714	S. Inge Street	1936-1942
000-1600	House, 2709 Joyce Street, South	2709	S. Joyce Street	1936-1942
000-1601	House, 3101 Glebe Road, South	3101	S. Glebe_Road	1936-1942
000-1602	House, 924 28th Street, South	924	S. 28th Street	1936-1942
000-1603	House, 2721 Lang Street, South	2721	S. Lang Street	1936-1942
000-1604	House, 2819 Arlington Ridge Road, South	2819 Road	S. Arlington Ridge	1936-1942
000-1605	House, 2800 Arlington Ridge Road, South	2800 Road	S. Arlington Ridge	1925-1936
000-1606	House, 2811 Arlington Ridge Road,	2811	S. Arlington Ridge	1936-1942
*** ****	South	Road	/ / //g	
000-1607	House, 1116 28th Street, South	1116	S. 28th Street	1936-1942
000-1608	House, 1110 28th Street, South	1110	S. 28th Street	1935-1936
000-1609	House, 1119 28th Street, South	1119	S. 28th Street	1925-1936
000-1610	House, 1120 28th Street, South	1120	S. 28th Street	1941
000-1611	House, 2705 Lang Street, South	2705	S. Lang Street	1925-1936
000-1612	House, 1127 28th Street, South	1127	S. 28th Street	1925-1935
000-1613	House, 2724 Arlington Ridge Road, South	2724 Road	S. Arlington Ridge	1925-1936
000-1614	House, 2709 Lang Street, South	2709	S. Lang Street	1936-1942
000-1615	House, 2721 Arlington Ridge Road,	2721	S. Arlington Ridge	1925-1936
300 1010	South	Road	~ · / · · · · · · · · · · · · · · · · ·	A ** ** ** A ** ** **
000-1616	House, 2728 Arlington Ridge Road,	2728	S. Arlington Ridge	1925-1935
	South	Road	***************************************	
000-1617	House, 2708 Arlington Ridge Road, South	2708 Road	S. Arlington Ridge	1925-1936
000-1618	House, 2722 Arlington Ridge Road.	2722	S. Arlington Ridge	1925-1935
000 1010	South	Road	C & limitar Dida	1000 1000
000-1619	House, 2707 Arlington Ridge Road, South	2707 Road	S. Arlington Ridge	1925-1936
000-1620	House, 2712 Arlington Ridge Road, South	2712 Road	S. Arlington Ridge	1925-1935
000-1621	House, 3137 Glebe Road, South	3137	S. Glebe Road	1936-1942
000-1622	House, 2710 Arlington Ridge Road,	2710	S. Arlington Ridge	1930-1936
000-1066	South	Road	v. At thing con Kings	***** ****
000-1623	House, 2808 Ives Street, South	2808	S. Ives Street	1936-1942
000-1624	House, 2706 Arlington Ridge Road,	2706	S. Arlington Ridge	1930-1935
	South	Road		
000-1625	House, 2815 Ives Street, South	2815	S. Ives Street	1936-1942
000-1626	House, 3127 Glebe Road, South	3127	S. Glebe Road	1936-1942
000-1627	House, 3211 Glebe Road, South	3211	S. Glebe Road	1936-1942
000-1628	House, 3141 Glebe Road, South	3141	S. Glebe Road	1936-1942
000-1629	Twin Dwellings, High Street and Hill Street, South		S. High and S. Hill streets	
000-1629-001	Twin Dwelling, 3102-3104 High	3102	S. High Street	1936-1942
~4~ ***** ****	Street, South	w w w w	m - 11 - 20 - 1 - 1 - 1 - 1 - 1 - 1 - 1 - 1 - 1 -	

* 2 £	*	ADDRES	رب د	H K
000-1629-002	Twin Dwelling, 3103-3105 Hill 6+455+	3103	S. Hill Street	1936-1
000000000000000000000000000000000000000	3.176EL, Journ 3.3207 Glebe Road, S 3.3215 Glebe Road, S 5.500 29th Road, Sou	33.20 33.20 80.21 80.21		1936-1942 1936-1942 1942 1942
	Dwelling, 1105-3107 High Street, South	<u></u>	ī. E.E.	936-194
1634	Dwelling, 3101-3103 Street, South	3101	£,	936-194
000-1634-003	E .	3109	<b>5</b>	936-194
000-1634-004	Twin Dwelling, 3110-3112 High Street South	3110	S. High Street	1936-1942
000-1635 000-1635	House, 714 22nd Street, South Twin Dwellings, High Street, South	714	S. 22nd Street S. High Street	1936-1942
38	Dwelling, 3114-3116 High Street, South	3]	. High Stree	1936-1942
000-1636-002	Twin Dwelling, 3113-3115 High	23	S. High Street	1936-1942
000-1637	House, 539 23rd Street, South	ලා ආ හ	S. 23rd Street	1920-1936
000-1638 000-1639	Astronogy meadings by Fioral House, 3113 Grove Street, South Store, 523-525 23rd Street, South Bangkok Gourmet Restaurant	22 22 23 24 24 25	S. Grove Street S. 23rd Street	1936-1942
000-1640 000-1641	Subway House, 605 29th Road, South Store, 513-515 23rd Street, South China Restaurant	0 0 0 0	S. 29th Road S. 23rd Street	1936-1942
000-1642		54 8	S. 23rd Street	1925-1935
000-1643	arket	426	S. 23rd Street	1930-1942
000-1644	/-tleven convenience store Commercial Building, 529 23rd Street, South	0 2 5	S. 23rd Street	1936-1942
000~1645 000~1646	Crystal City Sports Pub - Annex Young Chow Restaurant Arlington Fire Department Number 5 Jefferson District Fire Department	<b>4</b> 500	S. 23rd Street S. 23rd Street	1936-1942 1936
000-1647 000-1648	Karecomment Court South House, 526 23rd Street, South Bouts, 526 23rd Street, South	220	S. Rolfe Street S. 23rd Street	1925-1936 1930-1936
000000000000000000000000000000000000000	ു ്രായം വേദദേശ	100102 7002 7002 7002 7002 7002	S. Rolfe Street S. Queen Street S. Queen Street S. Queen Street S. Queen Street	0.000000000000000000000000000000000000
	1541 11th Street, 1553 11th Street, 1556 11th St	, , , , , , , , , , , , , , , , , , ,	IITH Street	885-190 925-193 920-193

VOHR ID #	PROPERTY NAME	ADDRE		DATE
000-1658	House 1533 11th Street South	1533	S. 11th Street	1890-1910
000-1659	House, 1606 11th Street, South House, 1606 12th Street, South		S. 11th Street S. 12th Street	1875-1890
000-1660	Twin Dwelling, 1521-1523 11th Street, South	1521	S. 11th Street	1925-1936
000-1661	House, 1726 Columbia Pike	1726	Columbia Pike	1920-1936
000-1662	House, 1558 12th Street, South	1558	S. 12th Street	1910-1925
000-1663	House, 1806 Columbia Pike	1806	Columbia Pike	1925-1936
000-1664	House, 1624 12th Street, South	1624	S. 12th Street	1925-1935
000-1665	Hoffman-Boston School	1415	S. 13th Road	1930-1936
000 3000	Carver Community Center	1704	Calumbia Dita	1930-1936
000-1666	House, 1724 Columbia Pike House, 1704 14th Street, South	1724 1704	Columbia Pike S. 14th Street	1930-1930
000-1667 000-1668	House, 1829 Columbia Pike	1829	Columbia Pike	1925-1936
000-1008	House, 1724 14th Street, South	1724	S. 14th Street	1920-1936
000-1670	House, 1700 14th Street, South	1700	S. 14th Street	1925-1935
000-1671	House, 1719 14th Street, South	1719	S. 14th Street	1920-1936
000-1672	House, 1714 14th Street, South	1714	S. 14th Street	1925-1935
000-1673	House, 1709 14th Street, South	1709	S. 14th Street	1920-1936
000-1674	House, 1721 14th Street, South	1721	S. 14th Street	1925-1935
000-1675	House, 912 Orme Street, South	912	S. Orme Street	1935
000-1676	House, 1705 14th Street, South	1705	S. 14th Street	1925-1935
000-1677	House, 920 Oak Street, South	920	S. Oak Street	1935 1930-1936
000-1678	House, 908 Orme Street, South House, 2707 11th Street, South	908 2707	S. Orme Street S. 11th Street	1930-1930
000-1679 000-1680	House, 921 Oak Street, South	921	S. Oak Street	1935
000-1681	House, 2614 11th Street, South	2614	S. 11th Street	1920-1936
000-1682	House, 2615 11th Street, South	2615	S. 11th Street	1938
000-1683	House, 2617 12th Street, South	2617	S. 12th Street	1925-1936
000-1684	House, 2610 11th Street, South	2610	S. 11th Street	1922
000-1685	House, 1203 Edgewood Street, South	1203	S. Edgewood Street	1920-1936
000-1686	House, 1621 12th Street, South	1621	S. 12th Street	1936
000-1687	House, 1100 Edgewood Street, South	1100	S. Edgewood Street	1900-1915
000-1688	House, 1108 Edgewood Street, South	1108	S. Edgewood Street	1905-1920
000-1689	House, 1100 Cleveland Street, South	1100 1041	S. Cleveland Street S. Edgewood Street	1920-1936 1930
000-1690	Arlington Volunteer Fire Department Number 1	1041	3. Eugewood street	1330
	Number 1 . The Uncommon Market			
000-1691	House, 2811 12th Street, South	2811	S. 12th Street	1905
000-1692	House, 2803 12th Street, South	2803	S. 12th Street	1905-1920
000-1693	House, 1315 Edgewood Street, South	1315	S. Edgewood Street	1927
000-1694	House, 2823 13th Street, South	2823	S. 13th Street	1929
000-1695	House, 2705 13th Street, South	2705	S. 13th Street	1925
000-1696	House, 1301 Edgewood Street, South	1301	S. Edgewood Street	1930-1936
000-1697	House, 1210 Walter Reed Drive, South	1210	S. Walter Reed Drive	1895-1910
000-1698	House, 2703 13th Street, South	2703	S. 13th Street	1936-1942
000-1699	House, 916 Ode Street, South	916	S. Ode Street	1935-1936
000-1700	House, 3007 12th Street, South	3007	S. 12th Street	1895-1910
000-1701	House, 903 Ode Street, South	903	S. Ode Street	1935-1936 1935
000-1702	House, 921 Ode Street, South House, 900 Ode Street, South	921 900	S. Ode Street S. Ode Street	1935-1936
000-1703 000-1704	House, 900 Ode Street, South	909	S. Ode Street	1935
000-1705	House, 906 Ode Street, South	906	S. Ode Street	1935-1936
~~~ 11WW	, and make you was an area of an area of the sett	~ ~ ~		

DHR 10 *	PROPERTY NAME	AUDRESS		H H
88	House, 901 Ode Street, House, 917 Oak Street,	0.5 7.5 8.5 8.5	Stree Tree	1935 1935-1936
- - - -	Ode Street, Oak Street,		en on See on	036 036 1936
00-17	908 Oak Street	usu	~ * *	
88	. 906 Oak Street.	3 6/3	Stree	7 7 4 7 8
20-171	3 12th Stre	en e m	٣ ٢ ٢	1895-1910 1927-1910
86-171	, 3017 12th Street,	n un m		3 10
00-171	, 3014 12th Street,	() (12th Stree	2-130
96	iis istm street. 008 12tm Street.	n m		20 0-10 0-1
00-171	se, 3127 13th Street,	S .		29.
00-172 00-172		n n		200-1025 1920-1232
00-172	3121 13th Street, Sout	· (/)	13th Street	8
00-172	ouse, 1103 Highland Street ouse, 1036 Highland Street	~ > 173	Highland Street	36
*	pian Development Off	8		8 5 7 6 8
000-1725	, 3233 13th Street, Sout , 3117 12th Street, Sout		. 13th Street .12th Street	1930-1936
77. 00-17.	e, okso Munson	22 22 22 22	a the	350-130 830-130
	Arlington C		3	
22:-0	ouse, 3501 13th Street,	5	ري چي.	26.
		0 0 1 0	9 8 8 8 8 8	1855-1910 1000-1910
3.5	oe, July July Street, July Street. Sout	200		200
0-173	se, 1301 Monroe Street	S S	w w	ر د م
5.5	ebe Road, Sou	ಧ ಕ	Glebe Road Monroo Ctroot	1930-1936 7 7 1936
3.5	e, 1216 Monroe	200	Stree	<u> </u>
2-13	e, 1122 Monroe Street,	122	Stree	0-193
7.73	ouse, 1210 Monroe Street,	0 r	۽ سڏ ۽ سپ ڏ ڪ	ຕິດ
7.176	in Sireel, arno Atroot	3 C	Monros Strast	n 0
72	: 3706 14th Street, South	706	Street	20-0
7.	e, 3713 13th Street, Sout	2	2 th	ന ദ
	Mouse, 3/42 14th Street, South House, 3614 14th Street South	7	45 C C C C C C C C C C C C C C C C C C C	ماد
2	:, 3801 14th Street, Sout		4	0-193
7-174	, 3712 14th Street, Sout	~~ ~~ ~~	ا ا ا ا ا	65.0
- - - - - - - - - - - - - - - - - - -		~ m ~ m		ກ ກ ວັນທ
-17	. 1418 Welson Street,	o ∞	Ison Str	188
27	th Street.	2 2 2 2 3	14th Street Moleon Attoot	ლ
	3721 14th Street So	, ,	th Street	
000	. 350 loth Street, Sc.		th Street	
25	1/ Re 150 05 15th	~ W	o to	າ ກ່ ວ່ວ ວ
i Kr	se, 3507 16th Street, Sout	201	h Stree	1920-1930

VOHR ID #	PROPERTY NAME	ADDRE		DATE
000-1757	Travers Family Cemetery	1309	S. Monroe Street	1837
000-1758	House, 3511 16th Street, South	3511		1920-1930
000-1759	House, 3535 16th Street, South	3535	S. 16th Street	1885-1900
000-1760	House, 3517 16th Street, South	3517	S. 16th Street	1920-1930
000-1761	House, 1619 16th Street, South	1619	S. 16th Street	1920
000-1762	House, 3516 16th Street, South	3516	S. 16th Street	1930-1936
000-1763	House, 1704 Monroe Street, South	1704	S. Monroe Street	1920-1935
000-1764	House, 3532 16th Street, South	3532	S. 16th Street	1920-1935
000-1765	Kollmeyer-Corbett House	1708	S. Lincoln Street	1850-1860
000-1766	House, 1616 Monroe Street, South	1616	S. Monroe Street	1920-1935
000-1767	House, 3606 16th Street, South	3606	S. 16th Street	1920-1935
000-1768	House, 1710 Monroe Street, South	1710	S. Monroe Street	1925-1936
000-1769	House, 3616 16th Street, South	3616	S. 16th Street	1934
000-1770	House, 3525 17th Street, South	3525	S. 17th Street	1927
000-1771	House, 3723 16th Street, South	3723	S. 16th Street	1920-1935
000-1772	House, 3621 16th Street, South	3621	S. 16th Street	1900-1915
000-1773	House, 3706 16th Street, South	3706	S. 16th Street	1920-1936
000-1774	House, 3718 16th Street, South	3718	S. 16th Street	1920-1930
000-1775	House, 3800 16th Street, South	3800	S. 16th Street	1920-1936
000-1776	House, 3722 16th Street, South	3722	S. 16th Street	1920-1935
000-1777	House, 3818 16th Street, South	3818	S. 16th Street	1920-1936
000-1778	House, 3806 16th Street, South	3806	S. 16th Street	1930-1936
000-1779	House, 1616 Oakland Street, South	1616	S. Oakland Street	1935
000-1780	House, 1620 Oakland Street, South	1620	S. Oakland Street	1935
000-1781	House, 1615 Oakland Street, South	1615	S. Oakland Street	1935
000-1782	House, 1621 Oakland Street, South	1621	S. Oakland Street	1930-1935 1885-1900
000-1783	House, 1703 Oakland Street, South	1703	S. Oakland Street	1925-1935
000-1784	House, 1707 Oakland Street, South	1707	S. Oakland Street	1920-1935
000-1785	House, 1508 Oakland Street, South	1508	S. Oakland Street	1920-1935
000 - 1786	House, 1507 Oakland Street, South	1507	S. Oakland Street S. Oakland Street	1920-1935
000-1787	House, 1503 Oakland Street, South	1503	S. Oakland Street	1925-1935
000-1788	House, 1413 Oakland Street, South	1413 1700	S. Nelson Street	1920-1935
000-1789	House, 1700 Nelson Street, South	1624	S. Nelson Street	1920-1935
000-1790	House, 1624 Nelson Street, South	1704	S. Nelson Street	1920-1935
000-1791	House, 1704 Nelson Street, South	1625	S. Nelson Street	1925-1935
000-1792	House, 1625 Nelson Street, South	1621	S. Nelson Street	1915-1930
000-1793	House, 1621 Nelson Street, South House, 1701 Nelson Street, South	1701	S. Nelson Street	1930-1936
000-1794	House, 1507 Monroe Street, South	1507	S. Monroe Street	1890-1905
000-1795 000-1796	House, 1615 Nelson Street, South		S. Nelson Street	1925-1935
000-1797	House, 1418 Monroe Street, South	1418		1895-1910
000-1798	House, 1417 Monroe Street, South	1417	S. Monroe Street	1890-1905
000-1799	House, 1414 Glebe Road, South	1414	S. Glebe Road	1895-1910
000-1/99	House, 1322 Glebe Road, South	1322	S. Glebe Road	1920-1930
000-1801	House, 1504 Glebe Road, South	1504		1920-1935
000-1802	House, 1314 Glebe Road, South	1314		1930-1936
000-1803	House, 3915 16th Street, South	3915	S. 16th Street	1920-1935
000-1804	House, 1420 Glebe Road, South	1420	S. Glebe Road	1890-1905
000-1805	House, 4015 16th Street, South	4015	S. 16th Street	1925
000-1806	House, 4003 16th Street, South	4003		1920-1930
000-1807	House, 4023 16th Street, South	4023	S. 16th Street	1920-1935
000-1808	House, 4007 16th Street, South	4007	S. 16th Street	1925
000-1809	House, 4203 16th Street, South	4203		1920-1936
000-1810	House, 4019 16th Street, South	4019	S. 16th Street	1925-1930

VOHR ID #	PROPERTY NAME	ADDRES		DATE
	House, 4122 16th Street, South	4122	S. 16th Street	1920-1935
000-1811	House, 4205 16th Street, South	4205		1920-1930
000-1812 000-1813	House, 4216 16th Street, South		S. 16th Street	1920-1936
000-1613	House, 4208 16th Street, South		S. 16th Street	1925-1935
000-1815	House, 4223 16th Street, South	4223	S. 16th Street	1930-1936
000-1816	House, 4220 16th Street, South	4220	S. 16th Street	1930-1936
000-1817	House, 1508 Randolph Street, South		S. Randolph Street	1900
000-1818	House, 4207 16th Street, South		S. 16th Street	1925-1935
000-1819	House, 1421 Randolph Street, South	1421	S. Randolph Street	1920-1935
000-1820	House, 1618 Randolph Street, South		S. Randolph Street	1930-1936 1915-1930
000-1821	House, 1308 Randolph Street, South		S. Randolph Street	1850
000-1822	House, 1504 Randolph Street, South		S. Randolph Street	1920-1935
000-1823	House, 1415 Quincy Street, South		S. Quincy Street S. Randolph Street	1920-1930
000-1824	House, 1310 Randolph Street. South		S. 14th Street	1915-1930
000-1825	House, 3917 14th Street, South	3922	S. 14th Street	1920-1930
000-1826	House, 3922 14th Street, South	1625	S. Quincy Street	1895-1910
000-1827	House, 1625 Quincy Street, South House, 3918 14th Street, South		S. 14th Street	1920-1930
000-1828	House, 4003 18th Street, South	4003	S. 18th Street	1920-1935
000-1829 000-1830	House, 1620 Quincy Street, South	1620	S. Quincy Street	1920-1930
000-1030	Symond's House	4100	S. 18th Street	1870-1885
000 - 1832	House, 1700 Quincy Street, South		S. Quincy Street	1925-1935
000-1833	House, 3538 18th Street, South		S. 18th Street	1900-1915
000-1834	House, 4012 18th Street, South	4012	S. 18th Street	1920-1930
000-1835	House, 3530 18th Street, South	3530	S. 18th Street	1915-1930
000-1836	House, 3730 13th Street, South		S. 13th Street	1932 1925-1935
000-1837	House, 840 Wayne Street, South		S. Wayne Street S. Wayne Street	1920-1930
000-1838	House, 817 Wayne Street, South		S. Wayne Street	1925
000-1839	House, 801 Wayne Street, South		S. Wayne Street	1920-1935
000-1840	House, 809 Wayne Street, South House, 804 Vietch Street, South		S. Vietch Street	1910-1925
000-1841	House, 721 Wayne Street, South		S. Wayne Street	1910-1925
000-1842 000-1843	House, 718 Vietch Street, South		S. Vietch Street	1920-1 93 5
000-1043	House, 720 Vietch Street, South	720	S. Vietch Street	1920-1930
000-1845	House, 602 Adams Street, South	602	S. Adams Street	1920-1935
000-1846	House, 619 Adams Street, South	619	S. Adams Street	1930-1936
000-1847	House, 720 Adams Street, South		S. Adams Street	1915-1930
000-1848	House, 803 Barton Street, South	803	S. Barton Street	1924 1920-1 9 35
000-1849	House, 841 Barton Street, South	841	S. Barton Street	1920-1935
000-1850	House, 802 Barton Street, South	802	S. Barton Street S. Barton Street	1920-1935
000-1851	House, 729 Barton Street, South	729 819	S. Barton Street	1930-1936
000-1852	House, 819 Barton Street, South	723	S. Barton Street	1929
000-1853	House, 723 Barton Street, South House, 804 Barton Street, South	804	S. Barton Street	1936
000-1854 000-1855	House, 707 Barton Street, South	707	S. Barton Street	1920-1935
000-1856	House, 717 Barton Street, South	717	S. Barton Street	1940
000-1857	House, 635 Barton Street, South	635	S. Barton Street	1920-1936
000-1858	House, 701 Barton Street, South	701	S. Barton Street	1930
000-1859	House, 631 Barton Street, South	631	S. Barton Street	1920-1935
000-1860	House, 626 Barton Street, South	626	S. Barton Street	1925 1920 - 1935
000-1861	House, 619 Barton Street, South	619	S. Barton Street	1920-1930
000-1862	House, 627 Barton Street, South	627	S. Barton Street S. Barton Street	1920-1935
000-1863	House, 615 Barton Street, South	615 623	S. Barton Street	1925-1935
000-1864	House, 623 Barton Street, South	ಆ೭೨	w. Die bie weste	****

VDHR ID #	PROPERTY NAME	ADDRE:			DATE
000-1865	House, 630 Barton Street, South	630		Barton Street	1920-1935
000-1866	House, 609 Barton Street, South	609		Barton Street	1930
000-1867	House, 702 Barton Street, South	702	S.	Barton Street	1920-1935
000-1868	House, 606 Barton Street, South	606		Barton Street	1920-1930
000-1869	House, 710 Barton Street, South	710		Barton Street	1920-1935
000-1870	House, 614 Barton Street, South	614		Barton Street	1925-1935
000-1871	House, 504 Adams Street, South	504		Adams Street	1920-1935
000-1872	House, 718 Barton Street, South	718		Barton Street	1923-1926
000-1873	House, 322 Adams Street, South	322		Adams Street	1915-1930 1934
000-1874	House, 616 Adams Street, South	616		Adams Street Adams Street	1890-1905
000-1875	House, 319 Adams Street, South	319 404		Adams Street	1920-1930
000-1876	House, 404 Adams Street, South House, 409 Adams Street, South	409		Adams Street	1890-1910
000-1877 000-1878	House, 301 Adams Street, South	301		Adams Street	1910-1925
000-1879	House, 419 Adams Street, South	419		Adams Street	1890-1895
000-1880	House, 315 Adams Street, South	315		Adams Street	1900-1915
000-1881	House, 416 Wayne Street, South	416	S.	Wayne Street	1900-1915
000-1882	House, 403 Adams Street, South	403		Adams Street	1890-1905
000 - 1883	House, 402 Wayne Street, South	402		Wayne Street	1900-1915
000-1884	House, 415 Adams Street, South	415		Adams Street	1905-1920
000-1885	House, 307 Adams Street, South	307		Adams Street	1885-1900
000-1886	House, 507 Adams Street, South	507		Adams Street	1905-1920
000 - 1887	House, 2321 2nd Street, South	2321		2nd Street	1915-1930 1920-1 9 30
000-1888	House, 412 Wayne Street, South	412		Wayne Street 2nd Street	1933
000-1889	House, 2417 2nd Street, South	2417 300		Wayne Street	1895-1910
000-1890	House, 300 Wayne Street, South	302		Barton Street	1920-1935
000-1891	House, 302 Barton Street, South House, 405 Barton Street, South	405		Barton Street	1920-1930
000-1892	House, 310 Barton Street, South	310		Barton Street	1920 - 1935
000-1893 000-1894	House, 412 Cleveland Street, South	412		Cleveland Street	1895-1910
000-1895	House, 305 Barton Street, South	305		Barton Street	1920-1936
000-1896	House, 308 Cleveland Street, South	308		Cleveland Street	1915-1930
000-1897	House, 409 Barton Street, South	409		Barton Street	1921-1929
000-1898	House, 210 Cleveland Street, South	210		Cleveland Street	1880-1900
000-1899	House, 404 Cleveland Street, South	404		Cleveland Street	1905-1920
000-1900	House, 2608 2nd Street, South	2608		2nd Street	1910
000-1901	House, 302 Cleveland Street, South	302		Cleveland Street	1915-1930
000-1902	House, 300 Edgewood Street, South	300		Edgewood Street	1925-1935 1890-1905
000-1903	House, 204 Cleveland Street, South	204		Cleveland Street Edgewood Street	1900
000-1904	House, 401 Edgewood Street, South	401 2800		2nd Street	1920 - 1935
000-1905	House, 2800 2nd Street, South	419		Edgewood Street	1920-1930
000-1906	House, 419 Edgewood Street, South House, 209 Edgewood Street, South	209	Š.		1915-1930
000-1907	House, 412 Edgewood Street, South	412	Š.		1920-1930
000-1908 000-1909	House, 302 Edgewood Street, South	302		Edgewood Street	1890-1905
000-1909	House, 2808 5th Street, South	2808		5th Street	1905-1906
000-1911	House, 420 Edgewood Street, South	420	S.	Edgewood Street	1920-1936
000-1912	House, 302 Wayne Street, South	302		Wayne Street	1890-1905
000-1913	House, 406 Edgewood Street, South	406		Edgewood Street	1920-1935
000-1914	House, 2317 2nd Street, South	2317		2nd Street	1925-1935
000-1915	House, 417 Fillmore Street, South	417		Fillmore Street	1932
000-1916	Butler House	2407		2nd Street	1879-1889 1915-1930
000-1917	House, 203 Fillmore Street, South	203		Fillmore Street	1915-1930
000-1918	House, 210 Barton Street, South	210	S.	Barton Street	エンマシーエンサン

VOHR ID #	PROPERTY NAME	ADDRE			DATE
000-1919 000-1920	House, 2813 2nd Street, South House, 306 Barton Street, South	2813 306	S.		1895-1910
000-1921	House, 2805 2nd Street, South		S.	2nd Street	1915-1930
000-1922	House, 316 Barton Street, South	316			1925
000-1923	Hunter Station	2312	S.	2nd Street	1890-1905
000-1924	Finkelstein Store House, 303 Barton Street, South	303	S.	Barton Street	1920-1930
000-1925	House, 2525 2nd Street, South	2525		2nd Street	1920-1935
000-1926	House, 401 Fillmore Street, South	401		Fillmore Street	1890-1905
000-1927	House, 2700 1st Street, South	2700		1st Street	1915-1930
000-1928	House, 2808 2nd Street, South	2808		2nd Street	1900-1915
000-1929	House, 2708 1st Street, South	2708		1st Street	1915-1930 1925-1935
000-1930	House, 2701 2nd Street, South	2701 2315		2nd Street 1st Street	1910-1925
000-1931	House, 2315 1st Street, South House, 2415 1st Street, South	2415			1870-1925
000-1932 000-1933	House, 113 Fillmore Street, South	113		Fillmore Street	1915-1930
000-1934	House, 2701 1st Street, South	2701	S.	lst Street	1900-1915
000-1935	House, 7 Garfield Street, South	7	S.	Garfield Street	1910-1925
000-1936	House, 2608 1st Street, South	2608	5.	lst Street	1946
000-1937	House, 19 Garfield Street, South	19		Garfield Street	1920-1935
000-1938	House, 2309 1st Street, South	2309		lst Street	1910-1925
000-1939	House, 102 Garfield Street, South	102		Garfield Street	1915-1930
000-1940	Dr. Holmes House	2803 119		2nd Street Garfield Street	1918 1927
000-1941	House, 119 Garfield Street, South	17		Fenwick Street	1925-1935
000-1942 000-1943	House, 17 Fenwick Street, South House, 125 Garfield Street, South	125		Garfield Street	1920-1935
000-1944	House, 101 Garfield Street, South	iõi		Garfield Street	1925-1935
000-1945	House, 3001 2nd Street, South	3001		2nd Street	1920-1936
000-1946	House, 20 Garfield Street, South	20	S.	Garfield Street	1930-1936
000-1947	House, 127 Highland Street, South	127		Highland Street	1895-1910
000-1948	House, 107 Garfield Street, South	107		Garfield Street	1920-1930
000-1949	House, 138 Garfield Street, South	138		Garfield Street	1920-1935
000-1950	House, 116 Garfield Street, South	116			1920-1930 1920-1936
000-1951	House, 2009 2nd Street, South	2909 3017		2nd Street 2nd Street	1915-1930
000-1952 000-1953	House, 3017 2nd Street, South House, 108 Highland Street, South	108	ς.	Highland Street	1917-1919
000-1954	House, 111 Highland Street, South	111	Š.	Highland Street	1920
000-1955	House, 18 Highland Street, South	18	Ŝ.	Highland Street	1920-1935
000-1956	House, 132 Garfield Street, South	132	S.	Garfield Street	1921
000-1957	House, 15 Highland Street, South	15	S.	Highland Street	1920-1936
000-1958	House, 3103 2nd Street, South	3103		2nd Street	1910-1925
000-1959	House, 7 Highland Street, South	7		Highland Street	1934
000-1960	House, 130 Highland Street, South	130		Highland Street	1920-1930
000-1961	House, 302 Highland Street, South	302 105		Highland Street Highland Street	1920-1935 1920-1930
000-1962	House, 105 Highland Street, South House, 303 Highland Street, South	303		Highland Street	1920-1935
000-1963 000-1964	House, 12 Highland Street, South	12		Highland Street	1925 - 1935
000-1965	House, 3024 2nd Street. South	3024		2nd Street	1920-1935
000-1966	House, 3100 Arlington Boulevard	3100		lington Boulevard	1920-1930
000-1967	House, 309 Highland Street, South	309	S.	Highland Street	1920-1935
000-1968	House, 3107 2nd Street, South	3107		2nd Street	1920-1930
000-1969	House, 407 Highland Street, South	407		Highland Street	1915-1930
000-1970	House, 304 Highland Street, South	304		Highland Street	1930-1935 1920-1935
000-1971	House, 504 Highland Street, South	504	٥,	Highland Street	1268-1299

VDHR ID #	PROPERTY NAME	ADDRESS		DATE
000-1972	House, 3102 2nd Street, South	3102 S.	2nd Street	1910-1925
000-1973	House, 419 Highland Street, South		Highland Street	
000-1974	House, 401 Highland Street, South House, 601 Highland Street, South		Highland Street	1915-1925
000-1975 000-1976	House, 404 Highland Street, South		Highland Street Highland Street	1920-1935 1920-1930
000-1977	House, 3007 6th Street, South		6th Street	1920-1935
000-1978	House, 510 Highland Street, South		Highland Street	1895-1910
000-1979	House, 2915 6th Street, South		6th Street	1920-1935
000-1980	House, 509 Highland Street, South		Highland Street	1915-1925
000-1981	House, 612 Garfield Street, South		Garfield Street	1920-1935
000-1982	House, 615 Highland Street, South		Highland Street	1925-1935
000-1983	House, 626 Garfield Street, South		Garfield Street	1920-1935
000-1984	House, 3004 6th Street, South		6th Street	1935
000-1985	House, 627 Garfield Street, South		Garfield Street	1920-1936
000-1986 000-1987	House, 2919 6th Street, South House, 2915 7th Street, South		6th Street 7th Street	1920-1930 1947-1950
000-1907	House, 3000 6th Street, South		6th Street	1935
000-1989	House, 3115 7th Street, South		7th Street	1936-1942
000-1990	VDOT - Central Control Building		olumbia Pike	1915-1930
000-1991	House, 3119 7th Street, South		7th Street	1936-1942
000-1992	House, 620 Garfield Street, South		Garfield Street	1930-1935
000-1993	House, 3211 7th Street, South		7th Street	1915-1930
000-1994	House, 615 Garfield Street, South		Garfield Street	1930-1936
000-1995	House, 713 Glebe Road, South		Glebe Road	1920-1935
000-1996	House, 516 Fillmore Street, South		Fillmore Street	1930-1936
000-1997 000-1998	House, 807 Glebe Road, South		Glebe Street	1920-1935 1916
000-1999	House, 700 Highland Street, South House, 3414 8th Street, South		Highland Street 8th Street	1920-1935
000-2000	House, 3123 7th Street, South		7th Street	1936-1942
000-2001	House, 3418 8th Street, South		8th Street	1920-1935
000-2002	House, 3215 7th Street, South		7th Street	1920-1935
000-2003	House, 5941 4th Street, South		4th Street	1895-1910
000-2004	House, 719 Glebe Road, South		Glebe Road	1920-1935
000-2005	House, 3513 8th Street, South		8th Street	1920-1935
000-2006	House, 801 Glebe Road, South		Glebe Road	1915-1930
000-2007	House, 815 Lincoln Street, South		Lincoln Street Glebe Road	1920-1935 1920-1930
000-2008 000-2009	House, 802 Glebe Road, South House, 819 Lincoln Street, South		Lincoln Street	1920-1930
000-2010	House, 3508 8th Street, South		8th Street	1930-1936
000-2011	House, 3424 9th Street, South		9th Street	1920-1935
000-2012	House, 3512 8th Street, South		8th Street	1930
000-2013	House, 2810 Arlington Ridge Road,		Arlington Ridge	1936-1942
	South	Road	~ ~	
000-2014	House, 3507 8th Street, South		8th Street	1920-1930
000-2015	House, 2818 Arlington Ridge Road,		Arlington Ridge	1936-1942
*** ***	South	Road		
000-2016	House, 3511 8th Street, South		8th Street	1936-1942
000-2017	Springhill Farm	3435 S.	8th Street	1847-1860
000-2018	Alcova House, 809 Lincoln Street, South	809 S.	Lincoln Street	1930-1936
000-2019	House, 2000 6th Street, South		6th Street	1920-1936
000-2020	House, 2804 Arlington Ridge Road,		Arlington Ridge	1936-1942
2	South	Road	e e compara de la compara de l	
000-2021	House, 2033 6th Street, South	2033 S.	6th Street	1920-1936

VOHR ID #	PROPERTY NAME	ADDRESS	DATE
000-2022	House, 2814 Arlington Ridge Road, South	2814 S. Arlington Ridge Road	1936-1942
000-2023 000-2024	House, 3610 Arlington Boulevard House, 2822 Arlington Ridge Road,	3610 Arlington Boulevard 2822 S. Arlington Ridge	1935-1940 1936-1942
000-2025 · 000-2026	South House, 3602 Arlington Boulevard House, 2807 Arlington Ridge Road,	Road 3602 Arlington Boulevard 2807 S. Arlington Ridge	1935-1940 1936-1942
		2807 S. Arlington Ridge Road 3516 Arlington Boulevard 2020 S. 6th Street 3530 S. 22nd Street 2001 S. 6th Street 3501 S. 7th Street 3511 S. 7th Street 3511 S. 7th Street 3606 Arlington Boulevard 3523 S. 7th Street 3524 Arlington Boulevard 3619 S. 7th Street 3520 Arlington Boulevard 3619 S. 7th Street 3520 Arlington Boulevard 3616 S. 7th Street 2116 S. Nelson Street 3600 S. 7th Street 2143 S. Nelson Street 3528 S. 6th Street 2143 S. Nelson Street 3528 S. 6th Street 3528 S. 6th Street 3529 S. 6th Street 3519 S. 7th Street 3519 S. 7th Street 3608 S. 8th Street 3707 S. 7th Street 3830 S. 8th Street 3707 S. 7th Street 3830 S. 8th Street 3707 S. 7th Street 3836 S. 8th Street 3704 S. 7th Street 3707 S. 7th Street 3707 S. 7th Street 3708 S. 7th Street 3709 S. 7th Street 3709 S. 7th Street 3700 S. 8th Street 3700 S. 7th Street	1936-1942 1935-1940 1935-1945 1915-1930 1920-1936 1935-1940 1920-1936 1935-1940 1920-1936 1935-1940 1920-1936 1936-1942 1920-1936 1936-1942 1920-1936 1920-1936 1920-1936 1920-1936 1920-1936 1928 1920-1936 1928 1920-1936 1928 1920-1936
000-2066 000-2067 000-2068 000-2069 000-2070	House, 3704 8th Street, South House, 3608 7th Street, South House, 3814 8th Street, South House, 3524 7th Street, South House, 3834 8th Street, South	3704 S. 8th Street 3608 S. 7th Street 3814 S. 8th Street 3524 S. 7th Street 3834 S. 8th Street	1920-1936 1920-1930 1930-1940 1925 1920-1936
000-2071 000-2072	House, 3514 7th Street, South House, 3918 8th Street, South	3514 S. 7th Street 3918 S. 8th Street	1925-1936 1920-1930

	VOHR ID #	PROPERTY NAME	ADDRESS	DATE
000-2078 House, 9012 Quincy Street, South 902 Street, South 912 Street 1920-1936 000-2080 House, 3829 9th Street, South 3329 S. 9th Street 1920-1936 000-2081 House, 3709 9th Street, South 3709 S. 9th Street 1920-1936 000-2081 House, 3709 9th Street, South 3709 S. 9th Street 1925-1936 000-2084 House, 3709 9th Street, South 3713 S. 9th Street 1920-1936 000-2084 House, 3705 9th Street, South 3713 S. 9th Street 1920-1930 000-2086 House, 3705 9th Street, South 3818 Sth Street, South 3818 Sth Street 1920-1930 000-2086 House, 3818 Bth Street, South 3816 S. 8th Street 1920-1930 000-2087 House, 82 Glebe Road, South 816 S. Glebe Road 1925-1936 000-2089 House, 82 Glebe Road, South 816 S. Glebe Road 1925-1936 000-2091 House, 3212 Sth Street, South 332 S. Glebe Road 1925-1936 000-2092 House, 82 Clebe Road, South 3312 S. Sth Street 1920-1930 000-2093 House, 3912 Sth Street, South 3417 S. 9th Street 1920-1930 000-2094 House, 3911 Sth Street, South 3515 S. 9th Street 1920-1930 000-2095 House, 3613 9th Street,	000-2073	House. 3516 6th Street. South	3516 S. 6th Street	1020 1026
000-2078 House, 9012 (uincy Street, South 902 Street, South 912 Street 1920-1936 000-2080 House, 3829 9th Street, South 329 S. 9th Street 1920-1936 000-2081 House, 3709 9th Street, South 3704 9th Street 1920-1936 000-2084 House, 3709 9th Street, South 3709 S. 9th Street 1925-1936 000-2084 House, 3709 9th Street, South 3713 S. 9th Street 1925-1936 000-2084 House, 3705 9th Street, South 3713 S. 9th Street 1920-1936 000-2085 House, 3705 9th Street, South 3818 Sth Street, South 3818 Sth Street 1920-1930 000-2086 House, 3818 Sth Street, South 3818 Sth Street 1920-1930 000-2087 House, 3908 Sth Street, South 3816 S. 8th Street 1920-1930 000-2089 House, 82 Glebe Road, South 816 S. Glebe Road 1925-1936 000-2091 House, 3417 9th Street, South 332 S. Glebe Road 1925-1936 000-2092 House, 82 Clebe Road, South 3417 S. 9th Street 1920-1930 000-2093 House, 3911 9th Street, South 3417 S. 9th Street 1920-1930 000-2094 House, 3911 9th Street, South 3515 S. 9th Street 1920-1930 000-2095 House, 902 Quincy Street, So	000-2074	House, 4001 9th Street, South	4001 S. 9th Street	1925-1936
000-2078 House, 9012 (uincy Street, South 902 Street, South 912 Street 1920-1936 000-2080 House, 3829 9th Street, South 329 S. 9th Street 1920-1936 000-2081 House, 3709 9th Street, South 3704 9th Street 1920-1936 000-2084 House, 3709 9th Street, South 3709 S. 9th Street 1925-1936 000-2084 House, 3709 9th Street, South 3713 S. 9th Street 1925-1936 000-2084 House, 3705 9th Street, South 3713 S. 9th Street 1920-1936 000-2085 House, 3705 9th Street, South 3818 Sth Street, South 3818 Sth Street 1920-1930 000-2086 House, 3818 Sth Street, South 3818 Sth Street 1920-1930 000-2087 House, 3908 Sth Street, South 3816 S. 8th Street 1920-1930 000-2089 House, 82 Glebe Road, South 816 S. Glebe Road 1925-1936 000-2091 House, 3417 9th Street, South 332 S. Glebe Road 1925-1936 000-2092 House, 82 Clebe Road, South 3417 S. 9th Street 1920-1930 000-2093 House, 3911 9th Street, South 3417 S. 9th Street 1920-1930 000-2094 House, 3911 9th Street, South 3515 S. 9th Street 1920-1930 000-2095 House, 902 Quincy Street, So	000-2075	House, 3504 6th Street, South	3504 S. 6th Street	a water a water to
000-2078 House, 9012 (uincy Street, South 902 Street, South 912 Street 1920-1936 000-2080 House, 3829 9th Street, South 329 S. 9th Street 1920-1936 000-2081 House, 3709 9th Street, South 3704 9th Street 1920-1936 000-2084 House, 3709 9th Street, South 3709 S. 9th Street 1925-1936 000-2084 House, 3709 9th Street, South 3713 S. 9th Street 1925-1936 000-2084 House, 3705 9th Street, South 3713 S. 9th Street 1920-1936 000-2085 House, 3705 9th Street, South 3818 Sth Street, South 3818 Sth Street 1920-1930 000-2086 House, 3818 Sth Street, South 3818 Sth Street 1920-1930 000-2087 House, 3908 Sth Street, South 3816 S. 8th Street 1920-1930 000-2089 House, 82 Glebe Road, South 816 S. Glebe Road 1925-1936 000-2091 House, 3417 9th Street, South 332 S. Glebe Road 1925-1936 000-2092 House, 82 Clebe Road, South 3417 S. 9th Street 1920-1930 000-2093 House, 3911 9th Street, South 3417 S. 9th Street 1920-1930 000-2094 House, 3911 9th Street, South 3515 S. 9th Street 1920-1930 000-2095 House, 902 Quincy Street, So	000-2076	House, 3903 9th Street, South	3903 S. 9th Street	
000-2078 House, 9012 (uincy Street, South 902 Street, South 912 Street 1920-1936 000-2080 House, 3829 9th Street, South 329 S. 9th Street 1920-1936 000-2081 House, 3709 9th Street, South 3704 9th Street 1920-1936 000-2084 House, 3709 9th Street, South 3709 S. 9th Street 1925-1936 000-2084 House, 3709 9th Street, South 3713 S. 9th Street 1925-1936 000-2084 House, 3705 9th Street, South 3713 S. 9th Street 1920-1936 000-2085 House, 3705 9th Street, South 3818 Sth Street, South 3818 Sth Street 1920-1930 000-2086 House, 3818 Sth Street, South 3818 Sth Street 1920-1930 000-2087 House, 3908 Sth Street, South 3816 S. 8th Street 1920-1930 000-2089 House, 82 Glebe Road, South 816 S. Glebe Road 1925-1936 000-2091 House, 3417 9th Street, South 332 S. Glebe Road 1925-1936 000-2092 House, 82 Clebe Road, South 3417 S. 9th Street 1920-1930 000-2093 House, 3911 9th Street, South 3417 S. 9th Street 1920-1930 000-2094 House, 3911 9th Street, South 3515 S. 9th Street 1920-1930 000-2095 House, 902 Quincy Street, So	000-2077	House, 3517 8th Street, South	3517 S. 8th Street	1920-1936
000-2082 House, 3709 9th Street, South 3709 S. 9th Street 1920-1936 000-2084 House, 812 Glebe Road, South 812 S. Glebe Road 1925-1935 000-2085 House, 3705 9th Street, South 3705 S. 9th Street 1920-1930 000-2086 House, 3705 9th Street, South 3818 S. 8th Street 1920-1930 000-2087 House, 816 Glebe Road, South 816 S. Glebe Road 1925-1936 000-2088 House, 3908 8th Street, South 3908 S. 8th Street 1920-1930 000-2089 House, 3912 8th Street, South 3912 Sth Street 1920-1935 000-2090 House, 3417 9th Street, South 3912 Sth Street 1920-1935 000-2091 House, 827 Quincy Street, South 3911 S. 9th Street 1920-1935 000-2093 House, 827 Outney Street, South 3911 S. 9th Street 1920-1935 000-2094 House, 3911 9th Street, South 3911 S. 9th Street 1920-1930 000-2095 House, 3603 9th Street, South 3911 S. 9th Street 1920-1930 000-2096 House, 3603 9th Street, South 3603 S. 9th Street 1920-1930 000-2097	000-2078	House, 903 Quincy Street, South	903 S. Quincy Street	1925-1936
000-2082 House, 3709 9th Street, South 3709 S. 9th Street 1920-1936 000-2084 House, 812 Glebe Road, South 812 S. Glebe Road 1925-1935 000-2085 House, 3705 9th Street, South 3705 S. 9th Street 1920-1930 000-2086 House, 3705 9th Street, South 3818 S. 8th Street 1920-1930 000-2087 House, 816 Glebe Road, South 816 S. Glebe Road 1925-1936 000-2088 House, 3908 8th Street, South 3908 S. 8th Street 1920-1930 000-2089 House, 3912 8th Street, South 3912 Sth Street 1920-1935 000-2090 House, 3417 9th Street, South 3912 Sth Street 1920-1935 000-2091 House, 827 Quincy Street, South 3911 S. 9th Street 1920-1935 000-2093 House, 827 Outney Street, South 3911 S. 9th Street 1920-1935 000-2094 House, 3911 9th Street, South 3911 S. 9th Street 1920-1930 000-2095 House, 3603 9th Street, South 3911 S. 9th Street 1920-1930 000-2096 House, 3603 9th Street, South 3603 S. 9th Street 1920-1930 000-2097	000-2079		912 S. Quincy Street	1920-1936
000-2082 House, 3709 9th Street, South 3709 S. 9th Street 1920-1936 000-2084 House, 812 Glebe Road, South 812 S. Glebe Road 1925-1935 000-2085 House, 3705 9th Street, South 3705 S. 9th Street 1920-1930 000-2086 House, 3705 9th Street, South 3818 S. 8th Street 1920-1930 000-2087 House, 816 Glebe Road, South 816 S. Glebe Road 1925-1936 000-2088 House, 3908 8th Street, South 3908 S. 8th Street 1920-1930 000-2089 House, 3912 8th Street, South 3912 Sth Street 1920-1935 000-2090 House, 3417 9th Street, South 3912 Sth Street 1920-1935 000-2091 House, 827 Quincy Street, South 3911 S. 9th Street 1920-1935 000-2093 House, 827 Outney Street, South 3911 S. 9th Street 1920-1935 000-2094 House, 3911 9th Street, South 3911 S. 9th Street 1920-1930 000-2095 House, 3603 9th Street, South 3911 S. 9th Street 1920-1930 000-2096 House, 3603 9th Street, South 3603 S. 9th Street 1920-1930 000-2097			3829 S. 9th Street	1920-1936
000-2003 House, 3713 9th Street, South 3713 S. 9th Street 1920-1936 000-20084 House, 812 Glebe Road, South 812 S. Glebe Road 1925-1935 000-20086 House, 3705 9th Street, South 3705 S. 9th Street 1920-1930 000-20086 House, 3705 9th Street, South 3818 S. 8th Street 1920-1930 000-20086 House, 3818 8th Street, South 3818 S. 8th Street 1920-1930 000-2088 House, 8308 8th Street, South 3908 S. 8th Street 1920-1930 000-2088 House, 832 Glebe Road, South 82 S. Glebe Road 1925-1936 000-2089 House, 3912 8th Street, South 3912 S. 8th Street 1920-1930 000-2091 House, 3417 9th Street, South 3912 S. 8th Street 1920-1935 000-2091 House, 287 Quincy Street, South 3912 S. 8th Street 1920-1935 000-2093 House, 3515 9th Street, South 3515 S. 9th Street 1920-1935 000-2093 House, 3515 9th Street, South 3515 S. 9th Street 1920-1930 000-2093 House, 3517 9th Street, South 3515 S. 9th Street 1920-1930 000-2095 House, 3613 9th Street, South 3517 S. 9th Street 1920-1930 000-2096 House, 902 Quincy Street, South 3517 S. 9th Street 1920-1930 000-2096 House, 902 Quincy Street, South 3603 S. 9th Street 1920-1930 000-2097 House, 3603 9th Street, South 3603 S. 9th Street 1920-1930 000-2098 House, 3603 9th Street, South 3603 S. 9th Street 1920-1930 000-2098 House, 3609 9th Street, South 3603 S. 9th Street 1920-1930 000-2098 House, 3617 9th Street, South 3609 S. 9th Street 1920-1930 000-2001 House, 842 Glebe Road, South 842 S. Glebe Road 1920-1930 000-2102 House, 842 Glebe Road, South 842 S. Glebe Road 1920-1930 000-2104 House, 846 Freet, South 3617 S. 9th Street 1920-1930 000-2107 House, 842 Glebe Road, South 848 S. Glebe Road 1920-1930 000-2108 House, 3617 9th Street, South 3701 S. 9th Street 1920-1930 000-2109 House, 848 Glebe Road, South 848 S. Glebe Road 1920-1930 000-2101 House, 3616 9th Street, South 3616 S. 9th Street 1920-1930 000-2101 House, 3616 9th Street, South 3616 S. 9th Street 1920-1936 000-211 House, 3609 9th Street, South 360 S. 9th Street 1920-1936 000-211 House, 3609 9th Street, South 360 S. 9th Street 1920-1936 000-211 House, 3610			3914 S. 9th Street	1970-1320
000-2086 House, 3818 8th Street, South 3818 S. 8th Street 1920-1930 000-2087 House, 816 Glebe Road, South 3908 S. 8th Street 1922-1930 000-2088 House, 82 Glebe Road, South 3912 S. 8th Street 1922-1930 000-2090 House, 3912 8th Street, South 3912 S. 8th Street 1920-1930 000-2091 House, 3417 9th Street, South 3417 S. 9th Street 1920-1935 000-2093 House, 827 Quincy Street, South 3515 S. 9th Street 1920-1930 000-2094 House, 3515 9th Street, South 3911 S. 9th Street 1920-1935 000-2095 House, 3911 9th Street, South 3517 S. 9th Street 1920-1930 000-2096 House, 902 Quincy Street, South 3911 S. 9th Street 1920-1930 000-2097 House, 3603 9th Street, South 3911 S. 9th Street 1920-1930 000-2098 House, 902 Quincy Street, South 3603 S. 9th Street 1920-1930 000-2099 House, 3609 9th Street, South 382 S. 9th Street 1920-1930 000-2101 House, 3613 9th Street, South 382 S. 9th Street 1920-1930 000-210			3/U9	
000-2086 House, 3818 8th Street, South 3818 S. 8th Street 1920-1930 000-2087 House, 816 Glebe Road, South 3908 S. 8th Street 1922-1930 000-2088 House, 82 Glebe Road, South 3912 S. 8th Street 1922-1930 000-2090 House, 3912 8th Street, South 3912 S. 8th Street 1920-1930 000-2091 House, 3417 9th Street, South 3417 S. 9th Street 1920-1935 000-2093 House, 827 Quincy Street, South 3515 S. 9th Street 1920-1930 000-2094 House, 3515 9th Street, South 3911 S. 9th Street 1920-1935 000-2095 House, 3911 9th Street, South 3517 S. 9th Street 1920-1930 000-2096 House, 902 Quincy Street, South 3911 S. 9th Street 1920-1930 000-2097 House, 3603 9th Street, South 3911 S. 9th Street 1920-1930 000-2098 House, 902 Quincy Street, South 3603 S. 9th Street 1920-1930 000-2099 House, 3609 9th Street, South 382 S. 9th Street 1920-1930 000-2101 House, 3613 9th Street, South 382 S. 9th Street 1920-1930 000-210			3/13 3. Fin Siree.	1025-1035
000-2086 House, 3818 8th Street, South 3818 S. 8th Street 1920-1930 000-2087 House, 816 Glebe Road, South 3908 S. 8th Street 1922-1930 000-2088 House, 82 Glebe Road, South 3912 S. 8th Street 1922-1930 000-2090 House, 3912 8th Street, South 3912 S. 8th Street 1920-1930 000-2091 House, 3417 9th Street, South 3417 S. 9th Street 1920-1935 000-2093 House, 827 Quincy Street, South 3515 S. 9th Street 1920-1930 000-2094 House, 3515 9th Street, South 3911 S. 9th Street 1920-1935 000-2095 House, 3911 9th Street, South 3517 S. 9th Street 1920-1930 000-2096 House, 902 Quincy Street, South 3911 S. 9th Street 1920-1930 000-2097 House, 3603 9th Street, South 3911 S. 9th Street 1920-1930 000-2098 House, 902 Quincy Street, South 3603 S. 9th Street 1920-1930 000-2099 House, 3609 9th Street, South 382 S. 9th Street 1920-1930 000-2101 House, 3613 9th Street, South 382 S. 9th Street 1920-1930 000-210			270E C Oth Ctreat	1920-1930
000-2090 House, 3912 8th Street, South 3912 St. Street 1920-1930 000-2091 House, 827 Quincy Street, South 827 S. Quincy Street 1920-1930 000-2094 House, 827 Quincy Street, South 3515 S. 9th Street 1920-1930 000-2094 House, 3515 9th Street, South 3517 S. 9th Street 1920-1930 000-2095 House, 3517 9th Street, South 3517 S. 9th Street 1920-1930 000-2096 House, 3603 9th Street, South 3603 S. 9th Street 1920-1930 000-2097 House, 3609 9th Street, South 3603 S. 9th Street 1920-1930 000-2098 House, 3609 9th Street, South 3609 S. 9th Street 1920-1930 000-2099 House, 3613 9th Street, South 3609 S. 9th Street 1920-1930 000-2100 House, 3613 9th Street, South 3609 S. 9th Street 1920-1930 000-2101 House, 3613 9th Street, South 3613 S. 9th Street 1920-1930 000-2102 House, 348 Glebe Road, South 842 S. Glebe Road 1920-1930 000-2103 House, 348 Glebe Road, South 848 S. Glebe Road 1920-1930 000-2105<			3010 C 8th Street	1920-1930
000-2090 House, 3912 8th Street, South 3912 St. Street 1920-1930 000-2091 House, 827 Quincy Street, South 827 S. Quincy Street 1920-1930 000-2094 House, 827 Quincy Street, South 3515 S. 9th Street 1920-1930 000-2094 House, 3515 9th Street, South 3517 S. 9th Street 1920-1930 000-2095 House, 3517 9th Street, South 3517 S. 9th Street 1920-1930 000-2096 House, 3603 9th Street, South 3603 S. 9th Street 1920-1930 000-2097 House, 3609 9th Street, South 3603 S. 9th Street 1920-1930 000-2098 House, 3609 9th Street, South 3609 S. 9th Street 1920-1930 000-2099 House, 3613 9th Street, South 3609 S. 9th Street 1920-1930 000-2100 House, 3613 9th Street, South 3609 S. 9th Street 1920-1930 000-2101 House, 3613 9th Street, South 3613 S. 9th Street 1920-1930 000-2102 House, 348 Glebe Road, South 842 S. Glebe Road 1920-1930 000-2103 House, 348 Glebe Road, South 848 S. Glebe Road 1920-1930 000-2105<			RIA S Glebe Road	1925-1936
000-2090 House, 3912 8th Street, South 3912 St. Street 1920-1930 000-2091 House, 827 Quincy Street, South 827 S. Quincy Street 1920-1930 000-2094 House, 827 Quincy Street, South 3515 S. 9th Street 1920-1930 000-2094 House, 3515 9th Street, South 3517 S. 9th Street 1920-1930 000-2095 House, 3517 9th Street, South 3517 S. 9th Street 1920-1930 000-2096 House, 3603 9th Street, South 3603 S. 9th Street 1920-1930 000-2097 House, 3609 9th Street, South 3603 S. 9th Street 1920-1930 000-2098 House, 3609 9th Street, South 3609 S. 9th Street 1920-1930 000-2099 House, 3613 9th Street, South 3609 S. 9th Street 1920-1930 000-2100 House, 3613 9th Street, South 3609 S. 9th Street 1920-1930 000-2101 House, 3613 9th Street, South 3613 S. 9th Street 1920-1930 000-2102 House, 348 Glebe Road, South 842 S. Glebe Road 1920-1930 000-2103 House, 348 Glebe Road, South 848 S. Glebe Road 1920-1930 000-2105<			3908 S. 8th Street	1920-1930
000-2090 House, 3912 8th Street, South 3912 St. Street 1920-1930 000-2091 House, 827 Quincy Street, South 827 S. Quincy Street 1920-1930 000-2094 House, 827 Quincy Street, South 3515 S. 9th Street 1920-1930 000-2094 House, 3515 9th Street, South 3517 S. 9th Street 1920-1930 000-2095 House, 3517 9th Street, South 3517 S. 9th Street 1920-1930 000-2096 House, 3603 9th Street, South 3603 S. 9th Street 1920-1930 000-2097 House, 3609 9th Street, South 3603 S. 9th Street 1920-1930 000-2098 House, 3609 9th Street, South 3609 S. 9th Street 1920-1930 000-2099 House, 3613 9th Street, South 3609 S. 9th Street 1920-1930 000-2100 House, 3613 9th Street, South 3609 S. 9th Street 1920-1930 000-2101 House, 3613 9th Street, South 3613 S. 9th Street 1920-1930 000-2102 House, 348 Glebe Road, South 842 S. Glebe Road 1920-1930 000-2103 House, 348 Glebe Road, South 848 S. Glebe Road 1920-1930 000-2105<			832 S. Glebe Road	1925
000-2091 House, 3417 9th Street, South 3417 S. 9th Street 1920-1930 000-2092 House, 3515 9th Street, South 3515 S. 9th Street 1920-1930 000-2094 House, 3517 9th Street, South 3515 S. 9th Street 1920-1935 000-2095 House, 3517 9th Street, South 3517 S. 9th Street 1920-1935 000-2096 House, 902 Quincy Street, South 902 S. Quincy Street 1920-1930 000-2097 House, 918 Quincy Street, South 902 S. Quincy Street 1920-1930 000-2098 House, 918 Quincy Street, South 918 S. Quincy Street 1920-1930 000-2099 House, 3609 9th Street, South 3603 S. 9th Street 1920-1930 000-2100 House, 3629 9th Street, South 3609 S. 9th Street 1920-1930 000-2101 House, 3832 9th Street, South 3613 S. 9th Street 1920-1930 000-2101 House, 3617 9th Street, South 3613 S. 9th Street 1920-1930 000-2104 House, 848 Glebe Road, South 842 S. Glebe Road 1920-1930 000-2104 House, 848 Glebe Road, South 848 S. Glebe Road 1920-1936			3912 S. ath Street	1920-1935
000-2092 House, 827 Quincy Street, South 827 S. Quincy Street 1920-1935 000-2094 House, 3515 9th Street, South 3515 S. 9th Street 1920-1935 000-2095 House, 3517 9th Street, South 3517 S. 9th Street 1920-1930 000-2096 House, 3603 9th Street, South 902 S. Quincy Street 1925-1935 000-2097 House, 3603 9th Street, South 3603 S. 9th Street 1920-1930 000-2098 House, 3609 9th Street, South 918 S. Quincy Street 1920-1930 000-2099 House, 3609 9th Street, South 3832 9th Street 1920-1930 000-2100 House, 3613 9th Street, South 3832 S. 9th Street 1920-1930 000-2101 House, 8613 9th Street, South 3832 S. 9th Street 1920-1936 000-2102 House, 842 Glebe Road, South 842 S. Glebe Road 1920-1936 000-2103 House, 3617 9th Street, South 3617 S. 9th Street 1920-1936 000-2104 House, 3617 9th Street, South 3617 S. 9th Street 1920-1936 000-2105 House, 3620 Glebe Road, South 848 S. Glebe Road 1920-1936		House, 3417 9th Street, South	3417 S. 9th Street	
000-2094 House, 3315 9th Street, South 3911 S. 9th Street 1920-1935 000-2095 House, 3517 9th Street, South 3517 S. 9th Street 1920-1930 000-2096 House, 902 Quincy Street, South 902 S. Quincy Street 1920-1930 000-2097 House, 3603 9th Street, South 3603 S. 9th Street 1920-1930 000-2098 House, 3609 9th Street, South 3609 S. 9th Street 1920-1930 000-2099 House, 3609 9th Street, South 3609 S. 9th Street 1920-1930 000-2100 House, 3613 9th Street, South 3613 S. 9th Street 1920-1930 000-2101 House, 3613 9th Street, South 3613 S. 9th Street 1920-1930 000-2101 House, 3617 9th Street, South 3613 S. 9th Street 1920-1936 000-2104 House, 3617 9th Street, South 3617 S. 9th Street 1920-1936 000-2104 House, 3616 1incoln Street, South 3701 S. 9th Street 1920-1930 000-2104 House, 3701 9th Street, South 3701 S. 9th Street 1920-1930 000-2106 House, 316 Street, South 3701 S. 9th Street 1920-1930 000-2		House, 827 Quincy Street, South	827 S. Quincy Street	1920-1935
000-2095 House, 902 Quincy Street, South 3517 S. 9th Street 1920-1930 000-2097 House, 3603 9th Street, South 902 S. Quincy Street 1925-1935 000-2098 House, 318 Quincy Street, South 3603 S. 9th Street 1920-1930 000-2099 House, 3609 9th Street, South 3609 S. 9th Street 1920-1930 000-2100 House, 3832 9th Street, South 3613 S. 9th Street 1920-1930 000-2101 House, 3613 9th Street, South 3613 S. 9th Street 1920-1930 000-2102 House, 842 Glebe Road, South 842 S. Glebe Road 1920-1930 000-2103 House, 3617 9th Street, South 3617 S. 9th Street 1920-1930 000-2104 House, 848 Glebe Road, South 842 S. Glebe Road 1920-1930 000-2104 House, 3701 9th Street, South 3701 S. 9th Street 1920-1936 000-2105 House, 3701 9th Street, South 3701 S. 9th Street 1920-1930 000-2106 House, 3701 9th Street, South 3701 S. 9th Street 1920-1930 000-2107 House, 3508 9th Street, South 386 S. 9th Street 1920-1930 000-210		House, 3515 9th Street, South	3515 S. 9th Street	1920-1930
000-2096 House, 3603 9th Street, South 3603 S. Quincy Street 1925-1935 000-2098 House, 918 Quincy Street, South 3603 S. 9th Street 1920-1935 000-2099 House, 3609 9th Street, South 3609 S. 9th Street 1920-1936 000-2101 House, 3613 9th Street, South 3832 S. 9th Street 1920-1936 000-2101 House, 3613 9th Street, South 3613 S. 9th Street 1920-1936 000-2102 House, 3617 9th Street, South 3617 S. 9th Street 1920-1936 000-2104 House, 848 Glebe Road, South 842 S. Glebe Road 1920-1936 000-2105 House, 816 Lincoln Street, South 3701 S. 9th Street 1920-1936 000-2106 House, 816 Lincoln Street, South 3701 S. 9th Street 1920-1936 000-2107 House, 820 Glebe Road, South 820 S. Glebe Road 1920-1936 000-2108 House, 3508 9th Street, South 3508 S. 9th Street 1920-1936 000-2110 House, 3912 Monroe Street, South 320 S. 9th Street	000-2094	House, 3911 9th Street, South	3911 S. 9th Street	1920-1935
000-2100 House, 3832 9th Street, South 3832 S. 9th Street 1920-1936 000-2101 House, 842 Glebe Road, South 3613 S. 9th Street 1920-1930 000-2103 House, 842 Glebe Road, South 3617 S. 9th Street 1920-1930 000-2104 House, 848 Glebe Road, South 848 S. Glebe Road 1920-1930 000-2105 House, 3701 9th Street, South 3701 S. 9th Street 1920-1936 000-2106 House, 816 Lincoln Street, South 816 S. Lincoln Street 1920-1930 000-2107 House, 820 Glebe Road, South 820 S. Glebe Road 1920-1930 000-2108 House, 3508 9th Street, South 3508 S. 9th Street 1920-1936 000-2109 House, 824 Glebe Road, South 824 S. Glebe Road 1920-1936 000-2110 House, 3409 9th Street, South 3409 S. 9th Street 1920-1935 000-2111 House, 3503 9th Street, South 3503 S. 9th Street 1920-1936 000-2113 House, 3516 9th Street, South 3516 S. 9th Street 1920-19		House, 3517 9th Street, South	3517 S. 9th Street	1920-1930
000-2100 House, 3832 9th Street, South 3832 S. 9th Street 1920-1936 000-2101 House, 842 Glebe Road, South 3613 S. 9th Street 1920-1930 000-2103 House, 842 Glebe Road, South 3617 S. 9th Street 1920-1930 000-2104 House, 848 Glebe Road, South 848 S. Glebe Road 1920-1930 000-2105 House, 3701 9th Street, South 3701 S. 9th Street 1920-1936 000-2106 House, 816 Lincoln Street, South 816 S. Lincoln Street 1920-1930 000-2107 House, 820 Glebe Road, South 820 S. Glebe Road 1920-1930 000-2108 House, 3508 9th Street, South 3508 S. 9th Street 1920-1936 000-2109 House, 824 Glebe Road, South 824 S. Glebe Road 1920-1936 000-2110 House, 3409 9th Street, South 3409 S. 9th Street 1920-1935 000-2111 House, 3503 9th Street, South 3503 S. 9th Street 1920-1936 000-2113 House, 3516 9th Street, South 3516 S. 9th Street 1920-19			902 S. Quincy Street	1000 1000
000-2100 House, 3832 9th Street, South 3832 S. 9th Street 1920-1936 000-2101 House, 842 Glebe Road, South 3613 S. 9th Street 1920-1930 000-2103 House, 842 Glebe Road, South 3617 S. 9th Street 1920-1930 000-2104 House, 848 Glebe Road, South 848 S. Glebe Road 1920-1930 000-2105 House, 3701 9th Street, South 3701 S. 9th Street 1920-1936 000-2106 House, 816 Lincoln Street, South 816 S. Lincoln Street 1920-1930 000-2107 House, 820 Glebe Road, South 820 S. Glebe Road 1920-1930 000-2108 House, 3508 9th Street, South 3508 S. 9th Street 1920-1936 000-2109 House, 824 Glebe Road, South 824 S. Glebe Road 1920-1936 000-2110 House, 3409 9th Street, South 3409 S. 9th Street 1920-1935 000-2111 House, 3503 9th Street, South 3503 S. 9th Street 1920-1936 000-2113 House, 3516 9th Street, South 3516 S. 9th Street 1920-19			3603 S. Ath Street	1920-1936
000-2100 House, 3832 9th Street, South 3832 S. 9th Street 1920-1936 000-2101 House, 842 Glebe Road, South 3613 S. 9th Street 1920-1930 000-2103 House, 842 Glebe Road, South 3617 S. 9th Street 1920-1930 000-2104 House, 848 Glebe Road, South 848 S. Glebe Road 1920-1930 000-2105 House, 3701 9th Street, South 3701 S. 9th Street 1920-1936 000-2106 House, 816 Lincoln Street, South 816 S. Lincoln Street 1920-1930 000-2107 House, 820 Glebe Road, South 820 S. Glebe Road 1920-1930 000-2108 House, 3508 9th Street, South 3508 S. 9th Street 1920-1936 000-2109 House, 824 Glebe Road, South 824 S. Glebe Road 1920-1936 000-2110 House, 3409 9th Street, South 3409 S. 9th Street 1920-1935 000-2111 House, 3503 9th Street, South 3503 S. 9th Street 1920-1936 000-2113 House, 3516 9th Street, South 3516 S. 9th Street 1920-19		House, 918 Quincy Street, South	YIB 3. QUINCY SUPER	1020-1030
000-2101 House, 3613 9th Street, South 3613 S. 9th Street 1920-1936 000-2102 House, 842 Glebe Road, South 842 S. Glebe Road 1920-1930 000-2103 House, 3617 9th Street, South 3617 S. 9th Street 1920-1936 000-2104 House, 848 Glebe Road, South 848 S. Glebe Road 1920-1930 000-2105 House, 3701 9th Street, South 3701 S. 9th Street 1920-1936 000-2106 House, 816 Lincoln Street, South 816 S. Lincoln Street 1920-1936 000-2107 House, 820 Glebe Road, South 820 S. Glebe Road 1920-1936 000-2108 House, 3508 9th Street, South 3508 S. 9th Street 1920-1936 000-2109 House, 824 Glebe Road, South 824 S. Glebe Road 1920-1936 000-2110 House, 3509 9th Street, South 912 S. Monroe Street 1920-1936 000-2111 House, 3520 9th Street, South 3520 S. 9th Street 1920-1936 000-2113 House, 3616 9th Street, South 3503 S. 9th Street 1920-			3003 3. 368 367666 3039 5 Oth Strapt	1920-1930
000-2103 House, 3617 9th Street, South 3617 S. 9th Street 1920-1936 000-2104 House, 848 Glebe Road, South 848 S. Glebe Road 1920-1930 000-2105 House, 3701 9th Street, South 3701 S. 9th Street 1920-1936 000-2106 House, 816 Lincoln Street, South 816 S. Lincoln Street 1920-1930 000-2107 House, 820 Glebe Road, South 820 S. Glebe Road 1920-1936 000-2108 House, 3508 9th Street, South 3508 S. 9th Street 1920-1936 000-2109 House, 824 Glebe Road, South 824 S. Glebe Road 1920-1936 000-2110 House, 3409 9th Street, South 912 S. Monroe Street 1920-1936 000-2111 House, 3409 9th Street, South 3409 S. 9th Street 1920-1936 000-2112 House, 3520 9th Street, South 3520 S. 9th Street 1920-1936 000-2112 House, 3503 9th Street, South 3503 S. 9th Street 1920-1936 000-2113 House, 3516 9th Street, South 3516 S. 9th Street 1920-1930 000-2116 House, 3516 9th Street, South 3516 S. 9th Street 1910-1925 000-21			3613 S 9th Street	1920 - 1936
000-2103 House, 3617 9th Street, South 3617 S. 9th Street 1920-1936 000-2104 House, 848 Glebe Road, South 848 S. Glebe Road 1920-1930 000-2105 House, 3701 9th Street, South 3701 S. 9th Street 1920-1936 000-2106 House, 816 Lincoln Street, South 816 S. Lincoln Street 1920-1930 000-2107 House, 820 Glebe Road, South 820 S. Glebe Road 1920-1936 000-2108 House, 3508 9th Street, South 3508 S. 9th Street 1920-1936 000-2109 House, 824 Glebe Road, South 824 S. Glebe Road 1920-1936 000-2110 House, 3409 9th Street, South 912 S. Monroe Street 1920-1936 000-2111 House, 3409 9th Street, South 3409 S. 9th Street 1920-1936 000-2112 House, 3520 9th Street, South 3520 S. 9th Street 1920-1936 000-2112 House, 3503 9th Street, South 3503 S. 9th Street 1920-1936 000-2113 House, 3516 9th Street, South 3516 S. 9th Street 1920-1930 000-2116 House, 3516 9th Street, South 3516 S. 9th Street 1910-1925 000-21			842 S. Glebe Road	1920-1930
000-2104 House, 848 Glebe Road, South 848 S. Glebe Road 1920-1936 000-2105 House, 3701 9th Street, South 3701 S. 9th Street 1920-1936 000-2106 House, 816 Lincoln Street, South 816 S. Lincoln Street 1920-1930 000-2107 House, 820 Glebe Road, South 820 S. Glebe Road 1920-1936 000-2108 House, 3508 9th Street, South 3508 S. 9th Street 1920-1936 000-2109 House, 824 Glebe Road, South 824 S. Glebe Road 1920-1936 000-2110 House, 912 Monroe Street, South 912 S. Monroe Street 1920-1936 000-2111 House, 3409 9th Street, South 3409 S. 9th Street 1920-1936 000-2112 House, 3520 9th Street, South 3520 S. 9th Street 1920-1936 000-2113 House, 3503 9th Street, South 3503 S. 9th Street 1920-1936 000-2114 House, 3616 9th Street, South 3616 S. 9th Street 1920-1936 000-2115 House, 3516 9th Street, South 3516 S. 9th Street 1910-1925 000-2117 House, 3616 9th Street, South 3616 S. 9th Street 1920-1930			3617 S. 9th Street	1920-1936
000-2105 House, 3701 9th Street, South 3701 S. 9th Street 1920-1936 000-2106 House, 816 Lincoln Street, South 816 S. Lincoln Street 1920-1930 000-2107 House, 820 Glebe Road, South 820 S. Glebe Road 1920-1936 000-2108 House, 3508 9th Street, South 3508 S. 9th Street 1920-1936 000-2109 House, 824 Glebe Road, South 824 S. Glebe Road 1920-1936 000-2110 House, 3409 9th Street, South 3409 S. 9th Street 1920-1935 000-2111 House, 3520 9th Street, South 3520 S. 9th Street 1920-1936 000-2112 House, 3516 9th Street, South 3503 S. 9th Street 1920-1936 000-2113 House, 3616 9th Street, South 3516 S. 9th Street 1920-1936 000-2114 House, 3616 9th Street, South 3516 S. 9th Street 1920-1936 000-2116 House, 325 Monroe Street, South 3516 S. 9th Street 1910-1925 000-2117 House, 3612 9th Street, South 3616 S. 9th Street 1920-1930 000-2118 House, 3612 9th Street, South 3612 S. 9th Street 1920-1936 000-			848 S. Glebe Road	1920-1930
000-2106 House, 816 Lincoln Street, South 816 S. Lincoln Street 1920-1930 000-2107 House, 820 Glebe Road, South 820 S. Glebe Road 1920-1930 000-2108 House, 3508 9th Street, South 3508 S. 9th Street 1920-1930 000-2109 House, 824 Glebe Road, South 824 S. Glebe Road 1920-1936 000-2110 House, 912 Monroe Street, South 912 S. Monroe Street 1920-1936 000-2111 House, 3409 9th Street, South 3409 S. 9th Street 1920-1936 000-2112 House, 3520 9th Street, South 3520 S. 9th Street 1920-1936 000-2113 House, 3503 9th Street, South 3503 S. 9th Street 1920-1936 000-2114 House, 3616 9th Street, South 3616 S. 9th Street 1920-1936 000-2115 House, 3516 9th Street, South 3516 S. 9th Street 1910-1925 000-2116 House, 825 Monroe Street, South 825 Monroe Street 1910-1925 000-2117 House, 918-922 Monroe Street, South 361 S. 9th Street				
000-2108 House, 3508 9th Street, South 3508 S. 9th Street 1920-1930 000-2109 House, 824 Glebe Road, South 824 S. Glebe Road 1920-1936 000-2110 House, 912 Monroe Street, South 912 S. Monroe Street 1920-1936 000-2111 House, 3409 9th Street, South 3409 S. 9th Street 1920-1936 000-2112 House, 3520 9th Street, South 3520 S. 9th Street 1925-1935 000-2113 House, 3503 9th Street, South 3503 S. 9th Street 1920-1936 000-2114 House, 3616 9th Street, South 3616 S. 9th Street 1920-1936 000-2115 House, 3516 9th Street, South 3516 S. 9th Street 1910-1925 000-2116 House, 825 Monroe Street, South 825 S. Monroe Street 1910-1925 000-2116 House, 918-922 Monroe Street, South 918 S. Monroe Street 1921-1929 000-2118 House, 3416 9th Street, South 3616 S. 9th Street 1920-1930 000-2120 House, 3616 8th Street, South 3612 S. 9th Street 1920-1930 000-2121 House, 3616 8th Street, South 3616 S. 8th Street 1915-1930				
000-2109 House, 824 Glebe Road, South 824 S. Glebe Road 1920-1936 000-2110 House, 912 Monroe Street, South 912 S. Monroe Street 1920-1935 000-2111 House, 3409 9th Street, South 3409 S. 9th Street 1920-1936 000-2112 House, 3520 9th Street, South 3520 S. 9th Street 1925-1935 000-2113 House, 3503 9th Street, South 3616 S. 9th Street 1920-1936 000-2114 House, 3616 9th Street, South 3616 S. 9th Street 1920-1936 000-2115 House, 3516 9th Street, South 3516 S. 9th Street 1910-1925 000-2116 House, 825 Monroe Street, South 825 S. Monroe Street 1910-1925 000-2117 House, 918-922 Monroe Street, South 918 S. Monroe Street 1921-1929 000-2118 House, 3416 9th Street, South 3416 S. 9th Street 1920-1930 000-2120 House, 3612 9th Street, South 3612 S. 9th Street 1920-1930 000-2121 House, 3616 8th Street, South 904 S. Glebe Road	000-2107	House, 820 Glebe Road, South	820 S. Glebe Road	1920-1936
000-2110 House, 912 Monroe Street, South 912 S. Monroe Street 1920-1935 000-2111 House, 3409 9th Street, South 3409 S. 9th Street 1920-1936 000-2112 House, 3520 9th Street, South 3520 S. 9th Street 1925-1935 000-2113 House, 3503 9th Street, South 3503 S. 9th Street 1920-1936 000-2114 House, 3616 9th Street, South 3616 S. 9th Street 1920-1936 000-2115 House, 3516 9th Street, South 3516 S. 9th Street 1910-1925 000-2116 House, 825 Monroe Street, South 825 S. Monroe Street 1910-1925 000-2117 House, 918-922 Monroe Street, South 918 S. Monroe Street 1921-1929 000-2118 House, 3416 9th Street, South 3416 S. 9th Street 1920-1930 000-2129 House, 3612 9th Street, South 3612 S. 9th Street 1920-1936 000-2120 House, 3616 8th Street, South 3616 S. 8th Street 1920-1930 000-2122 House, 911 Randolph Street, South 911 S. Randolph Stree	000-2108		3508 S. 9th Street	1920-1930
000-2111 House, 3409 9th Street, South 3409 S. 9th Street 1920-1936 000-2112 House, 3520 9th Street, South 3520 S. 9th Street 1925-1935 000-2113 House, 3503 9th Street, South 3503 S. 9th Street 1920-1936 000-2114 House, 3616 9th Street, South 3616 S. 9th Street 1920-1930 000-2115 House, 3516 9th Street, South 3516 S. 9th Street 1910-1925 000-2116 House, 825 Monroe Street, South 825 S. Monroe Street 1910-1925 000-2117 House, 918-922 Monroe Street, South 918 S. Monroe Street 1921-1929 All American Imports 3416 S. 9th Street 1920-1930 000-2118 House, 3416 9th Street, South 3612 S. 9th Street 1920-1930 000-2120 House, 3612 9th Street, South 3612 S. 9th Street 1920-1936 000-2121 House, 904 Glebe Road, South 904 S. Glebe Road 1920-1930 000-2121 House, 3616 8th Street, South 3616 S. 8th Street 1915-1930 000-2122 House, 911 Randolph Street, South 911 S. Randolph Street 1936-1945 000-2124 House, 5812 1st Street, South 919 S. Monroe Street 1936-1945			824 S. Glebe Koad	1970-1930
000-2112 House, 3520 9th Street, South 3520 S. 9th Street 1925-1935 000-2113 House, 3503 9th Street, South 3503 S. 9th Street 1920-1936 000-2114 House, 3616 9th Street, South 3616 S. 9th Street 1920-1930 000-2115 House, 3516 9th Street, South 3516 S. 9th Street 1910-1925 000-2116 House, 825 Monroe Street, South 825 S. Monroe Street 1910-1925 000-2117 House, 918-922 Monroe Street, South 918 S. Monroe Street 1921-1929 All American Imports 3416 S. 9th Street 1921-1929 000-2118 House, 3612 9th Street, South 3612 S. 9th Street 1920-1930 000-2120 House, 3612 9th Street, South 3612 S. 9th Street 1920-1936 000-2120 House, 904 Glebe Road, South 904 S. Glebe Road 1920-1930 000-2121 House, 3616 8th Street, South 3616 S. 8th Street 1915-1930 000-2122 House, 911 Randolph Street, South 911 S. Randolph Street 1920-1935 000-2123 House, 919 Monroe Street, South 919 S. Monroe Street 1936-1945 000-2124		House, 912 Monroe Street, South		1050 1055
000-2113 House, 3503 9th Street, South 3503 S. 9th Street 1920-1936 000-2114 House, 3616 9th Street, South 3616 S. 9th Street 1920-1930 000-2115 House, 3516 9th Street, South 3516 S. 9th Street 1910-1925 000-2116 House, 825 Monroe Street, South 825 S. Monroe Street 1910-1925 000-2117 House, 918-922 Monroe Street, South 918 S. Monroe Street 1921-1929 All American Imports 3416 S. 9th Street 1920-1930 000-2118 House, 3416 9th Street, South 3612 S. 9th Street 1920-1930 000-2119 House, 3612 9th Street, South 3612 S. 9th Street 1920-1930 000-2120 House, 904 Glebe Road, South 904 S. Glebe Road 1920-1930 000-2121 House, 3616 8th Street, South 3616 S. 8th Street 1915-1930 000-2122 House, 911 Randolph Street, South 911 S. Randolph Street 1920-1935 000-2123 House, 919 Monroe Street, South 919 S. Monroe Street 1936-1945 000-2124 House, 5812 1st Street, South 5812 S. 1st Street 1905-1920			* * * * * * * * * * * * * * * * * * *	
000-2114 House, 3616 9th Street, South 3616 S. 9th Street 1920-1930 000-2115 House, 3516 9th Street, South 3516 S. 9th Street 1910-1925 000-2116 House, 825 Monroe Street, South 825 S. Monroe Street 1910-1925 000-2117 House, 918-922 Monroe Street, South 918 S. Monroe Street 1921-1929 All American Imports 3416 S. 9th Street 1920-1930 000-2118 House, 3416 9th Street, South 3612 S. 9th Street 1920-1930 000-2119 House, 3612 9th Street, South 3612 S. 9th Street 1920-1930 000-2120 House, 904 Glebe Road, South 904 S. Glebe Road 1920-1930 000-2121 House, 3616 8th Street, South 3616 S. 8th Street 1915-1930 000-2122 House, 911 Randolph Street, South 911 S. Randolph Street 1920-1935 000-2123 House, 919 Monroe Street, South 919 S. Monroe Street 1936-1945 000-2124 House, 5812 1st Street, South 5812 S. 1st Street 1905-1920		House, 3520 9th Street, South		1020-1036
000-2115 House, 3516 9th Street, South 3516 S. 9th Street 1910-1925 000-2116 House, 825 Monroe Street, South 825 S. Monroe Street 1910-1925 000-2117 House, 918-922 Monroe Street, South 918 S. Monroe Street 1921-1929 All American Imports 3416 S. 9th Street 1920-1930 000-2118 House, 3416 9th Street, South 3612 S. 9th Street 1920-1930 000-2119 House, 3612 9th Street, South 3612 S. 9th Street 1920-1936 000-2120 House, 904 Glebe Road, South 904 S. Glebe Road 1920-1930 000-2121 House, 3616 8th Street, South 3616 S. 8th Street 1915-1930 000-2122 House, 911 Randolph Street, South 911 S. Randolph Street 1920-1935 000-2123 House, 919 Monroe Street, South 919 S. Monroe Street 1936-1945 000-2124 House, 5812 1st Street, South 5812 S. 1st Street 1905-1926				
000-2116 House, 825 Monroe Street, South 825 S. Monroe Street 1910-1925 000-2117 House, 918-922 Monroe Street, South 918 S. Monroe Street 1921-1929 000-2118 House, 3416 9th Street, South 3416 S. 9th Street 1920-1930 000-2119 House, 3612 9th Street, South 3612 S. 9th Street 1920-1936 000-2120 House, 904 Glebe Road, South 904 S. Glebe Road 1920-1930 000-2121 House, 3616 8th Street, South 3616 S. 8th Street 1915-1930 000-2122 House, 911 Randolph Street, South 911 S. Randolph Street 1920-1935 000-2123 House, 919 Monroe Street, South 919 S. Monroe Street 1936-1945 000-2124 House, 5812 1st Street, South 5812 S. 1st Street 1905-1926				
000-2117 House, 918-922 Monroe Street, South All American Imports 918 S. Monroe Street 1921-1929 000-2118 House, 3416 9th Street, South 000-2119 House, 3612 9th Street, South 3612 S. 9th Street 1920-1930 000-2120 House, 904 Glebe Road, South 904 S. Glebe Road 1920-1930 000-2121 House, 3616 8th Street, South 3616 S. 8th Street 1915-1930 000-2122 House, 911 Randolph Street, South 911 S. Randolph Street 1920-1935 000-2123 House, 919 Monroe Street, South 919 S. Monroe Street 1936-1945 000-2124 House, 5812 1st Street, South 5812 S. 1st Street 1905-1920				
All American Imports 000-2118 House, 3416 9th Street, South				
000-2118 House, 3416 9th Street, South 3416 S. 9th Street 1920-1930 000-2119 House, 3612 9th Street, South 3612 S. 9th Street 1920-1936 000-2120 House, 904 Glebe Road, South 904 S. Glebe Road 1920-1930 000-2121 House, 3616 8th Street, South 3616 S. 8th Street 1915-1930 000-2122 House, 911 Randolph Street, South 911 S. Randolph Street 1920-1935 000-2123 House, 919 Monroe Street, South 919 S. Monroe Street 1936-1945 000-2124 House, 5812 1st Street, South 5812 S. 1st Street 1905-1920	000.011		***	
000-2119 House, 3612 9th Street, South 3612 S. 9th Street 1920-1936 000-2120 House, 904 Glebe Road, South 904 S. Glebe Road 1920-1930 000-2121 House, 3616 8th Street, South 3616 S. 8th Street 1915-1930 000-2122 House, 911 Randolph Street, South 911 S. Randolph Street 1920-1935 000-2123 House, 919 Monroe Street, South 919 S. Monroe Street 1936-1945 000-2124 House, 5812 1st Street, South 5812 S. 1st Street 1905-1920	000-2118			
000-2120 House, 904 Glebe Road, South 904 S. Glebe Road 1920-1930 000-2121 House, 3616 8th Street, South 3616 S. 8th Street 1915-1930 000-2122 House, 911 Randolph Street, South 911 S. Randolph Street 1920-1935 000-2123 House, 919 Monroe Street, South 919 S. Monroe Street 1936-1945 000-2124 House, 5812 1st Street, South 5812 S. 1st Street 1905-1920			3612 S. 9th Street	
000-2121 House, 3616 8th Street, South 3616 S. 8th Street 1915-1930 000-2122 House, 911 Randolph Street, South 911 S. Randolph Street 1920-1935 000-2123 House, 919 Monroe Street, South 919 S. Monroe Street 1936-1945 000-2124 House, 5812 1st Street, South 5812 S. 1st Street 1905-1920 1905-1920 1920-1936			* * *	
000-2122 House, 911 Randolph Street, South 911 S. Randolph Street 1920-1935 000-2123 House, 919 Monroe Street, South 919 S. Monroe Street 1936-1945 000-2124 House, 5812 Ist Street, South 5812 S. 1st Street 1905-1920 1020-1935 1920-1935		House, 3616 8th Street, South		
000-2124 House, 5812 1st Street, South 5812 S. 1st Street 1905-1920				
000-6124 (1003-) Oct. 13: Oct. Co., Oct. 1	000-2123		and the second s	
000-2125 House, 902 Glebe Road, South 902 S. Glebe Road 1920-1930				
	000-2125	House, 902 Glebe Road, South	yur o. Breve Kudu	1366167

VOHR ID #	PROPERTY NAME	ADDRE	SS	DATE
000-2126	House, 102 Kensington Street, South	102	S. Kensington Street	1890-1905
000-2127	House, 3518 8th Street, South	3518	S. 8th Street	1936-1937
000-2128	House, 103 Kensington Street, South	103	S. Kensington Street	1915-1930
000-2129	House, 5806 1st Street, South	5806	S. 1st Street	1920-1936
000-2130	The Gables	6	S. Kensington Street	1880 - 1895
000-2131	House, 16 Lexington Street, South	16	S. Lexington Street	1920-1936
000-2132	Arlington Village Center	2500	Columbia Pike	1936-1942
000-2133	Olcott House	5608	S. 1st Street	1900
000-2134	Shepherd House	5527	S. 3rd Street	1914-1925
000-2135	Schaaf House	5729	S. 2nd Street	1880
000-2136	King-Hilder House	5501 5803	S. 3rd Street S. 2nd Street	1891 1920-1936
000-2137 000-2138	House, 5803 2nd Street, South House, 5833 5th Street, South			1920-1935
000-2139	House, 5520 3rd Street, South	5520	S. 3rd Street	1880
000-2139	House, 418 Carlin Springs Road,	418	S. Carlin Springs Road	
000	South	3.4.0	a, carrie ake unda man	1000 1000
000-2141	House, 303 Illinois Street, South	303	S. Illinois Street	1920-1936
000-2142	House, 500 Jefferson Street, South	500	S. Jefferson Street	1924
000-2143	Jarvo House	5426	S. 5th Street	1915-1930
000-2144	House, 4029 Columbia Pike	4029	Columbia Pike	1920-1936
000-2145	Deavers House	610	S. Carlin Springs Road	1915-1930
000-2146	House, 5816 1st Street, South	5816	S. 1st Street	1905-1920
000-2147	House, 310 4th Street, South	310	S. 4th Street	1912-1921
	House, 310A-B 4th Street, South	310A	S. 4th Street	
000 2140	lance Boud House	310B 5740	S. 4th Street Arlington Boulevard	1885-1900
000-2148 000-2149	Jones-Boyd House Binsett House	5907	S. 5th Road	1880-1890
000-2149	House, 5 629 lst Street, South	5629	S. Ist Street	1920-1935
000-2151	House, 4015 7th Street, South	4015	S. 7th Street	1920 - 1936
000-2152	House, 5716 2nd Street, South	5716	S. 2nd Street	1915-1930
000-2153	House, 902 Taylor Street, South	902	S. Taylor Street	1885-1900
000-2154	House, 201 Lexington Street, South	201	S. Lexington Street	1915-1930
000-2155	House, 4406 9th Street, South	4406	S. 9th Street	1898
000-2156	House, 5809 2nd Street, South	5809	S. 2nd Street	1920-1935
000-2157	House, 819 Wakefield Street, South	819	S. Wakefield Street	1905-1917
000-2158	House, 5619 4th Street, South		S. 4th Street	1895-1910
000-2159	Malpes House		S. 8th Street	1900-1915
000-2160	Mitchell House	5516	S. 4th Street	1888
000-2161	House, 4413 8th Street, South	4413	S. 8th Street	1920-1936
000-2162	Parham-Boster House			1894
000-2163	House, 4318 8th Street, South	4318	S. 8th Street	1920-1935
000-2164	House, 4029 8th Street, South	4029	S. 8th Street	1936-1942
000-2165	House, 4301 8th Street, South	4301	S. 8th Street	1927
000-2166	House, 920 Taylor Street, South	920	S. Taylor Street	1930-1936 1936-1942
000-2167	House, 4008 8th Street, South	4008 924	S. 8th Street S. Taylor Street	1920-1942
000-2168	House, 924 Taylor Street, South	915	S. Taylor Street	1920-1936
000-2169 000-2170	House, 915 Taylor Street, South House, 4405 9th Street, South	4405	S. 9th Street	1895-1910
000-2170	House, 4312 9th Street, South	4312	S. 9th Street	1934
000-2172	House, 4413 9th Street, South	4413	S. 9th Street	1925-1935
000-2173	Davis House	4516	S. 8th Street	1931
000-2174	House, 912 Taylor Street, South	912	S. Taylor Street	1895-1910
000-2175	House, 4404 8th Street, South	4404	S. 8th Street	1920-1936
000-2176	House, 4500 8th Street, South	4500	S. 8th Street	1909
	,			

VOHR ID #	PROPERTY NAME	ADDRESS	DATE
000-2177 000-2178 000-2179 000-2180 000-2181 000-2182 000-2184 000-2185 000-2186 000-2187 000-2188 000-2189 000-2190 000-2191 000-2192 000-2193 000-2194 000-2195	House, 4313 8th Street, South House, 4401 8th Street, South House, 632 Taylor Street, South House, 704 Taylor Street, South House, 4316 6th Street, South House, 614 Taylor Street, South House, 4400 6th Street, South House, 4401 6th Street, South House, 4410 6th Street, South House, 4414 6th Street, South House, 4411 6th Street, South House, 4411 6th Street, South House, 510 Wakefield Street, South House, 4503 6th Street, South House, 4504 6th Street, South House, 4504 6th Street, South House, 4508 6th Street, South Fillmore Gardens Shopping Center Fillmore Shopping Center Attila's Turkish Restaurant Cecelia's Restaurant & Night Club Comic Book Store Nails For You CVS Pharmacy Sandy's Bloomers, Inc.	4313 S. 8th Street 4401 S. 8th Street 632 S. Taylor Street 704 S. Taylor Street 4316 S. 6th Street 614 S. Taylor Street 4400 S. 6th Street 4401 S. 6th Street 4410 S. 6th Street 4414 S. 6th Street 4414 S. 6th Street 4411 S. 6th Street 4411 S. 6th Street 4411 S. 6th Street 4503 S. 6th Street 4504 S. 6th Street 4504 S. 6th Street 4504 S. 6th Street 4508 S. 6th Street 412 S. Wakefield Stree 4508 S. 6th Street 412 S. Wakefield Stree 4508 S. 6th Street 2601 Columbia Pike 2601 Columbia Pike 2603 Columbia Pike 2607 Columbia Pike 2615 Columbia Pike 2617 Columbia Pike 2617 Columbia Pike 2617 Columbia Pike	1920-1936 1920-1935 1927 1920-1930 1920-1936 1895-1910 1920-1936 1920-1936 1920-1936 1920-1936 t 1920-1930 t 1920-1930 t 1920-1930 1915-1930
000-2196 000-2197	House, 624 Taylor Street, South Arlington Post Office	2705 Columbia Pike 624 S. Taylor Street 2704 Columbia Pike	1920-1930 1925-1936
000-2198 000-2199	Ski Chalet House, 4303 6th Street, South Commercial Building, 919-927 Walter Reed Drive, South and 2801 -2811 Columbia Pike	4303 S. 6th Street 919 S. Walter Reed Dri 2801 Columbia Pike	1905-1917 ve 1936-1947
000-2200 000-2201	House, 509 Taylor Street, South Old Dominion Bank	509 S. Taylor Street 2900 Columbia Pike	1900-1915 1900
000-2202 000-2203 000-2204 000-2205	Bohsali Lebanese Restaurant House, 412 Taylor Street, South Arlington Hardware House, 408 Taylor Street, South Charles Building Specialty Cleaners Community Insurance	412 S. Taylor Street 2920 Columbia Pike 408 S. Taylor Street 3008 Columbia Pike	1927 1920 1923-1925 1937
000-2206 000-2207 000-2208 000-2209 000-2210 000-2211 000-2212 000-2213	Beathz International Hair Salon House, 4313 4th Street, South Westmont Shopping Center House, 4317 4th Street, South House, 2910 16th Street, South Arlington Animal Hospital House, 3136 17th Street, South Birds 'N Things House, 3126 17th Street, South Arlington Theater Arlington Cinema and Drafthouse	4313 S. 4th Street 3233 Columbia Pike 4317 S. 4th Street 2910 S. 16th Street 2624 Columbia Pike 3136 S. 17th Street 2628 Columbia Pike 3126 S. 17th Street 2903 Columbia Pike 2911 Columbia Pike	1920-1930 1940 1920-1930 1915-1930 1936-1942 1920-1936 1936-1942 1920-1936 1939

VDHR ID #	PROPERTY NAME	ADDRE		DATE
,	Canton Gourmet Express Venus Stereo Systems Columbia Pike Artist Studio Karin's Hair-Nail Salon Don Alberto's Piza Edgardo's Pizza		Columbia Pike Walter Reed Drive Walter Reed Drive Walter Reed Drive Walter Reed Drive	
000-2215 000-2216 000-2217 000-2218	House, 3112 17th Street, South St. Coletta Thrift Store House, 2918 17th Street, South A & P Food Store 7-11 Convience Store/El Puerto	3112 2919 2918 3003	Columbia Pike	1905-1920 1936-1942 1915-1930 1938
000-2219 000-2220 000-2221 000-2222 000-2223 000-2225 000-2226 000-2227 000-2228 000-2230 000-2231 000-2232 000-2233 000-2234 000-2235 000-2236 000-2237 000-2237	House, 4510 4th Street, South House, 3100 17th Street, South House, 4419 4th Street, South House, 2900 17th Street, South House, 4406 4th Street, South House, 811 Stafford Street, South House, 4418 4th Street, South House, 404 Wakefield Street, South House, 609 Wakefield Street, South House, 616 Wakefield Street, South House, 624 Wakefield Street, South House, 624 Wakefield Street, South House, 400 Wakefield Street, South	3507 2912 716 2804 4503 3134 4414 3120 4510 3100 4419 2900 4406 811 4418 404 609 616 624 400	S. 16th Street S. Glebe Road S. 16th Street S. 4th Street S. 17th Street S. 4th Street S. Wakefield Street	1920-1930 1920-1930 1930-1936 1920-1930 1935 1920-1936
000-2239 000-2240 000-2241 000-2242 000-2243	House, 632 Wakefield Street, South House, 712 Wakefield Street, South	602 620 632 712 915	S. Wakefield Street	1908 1920-1936 1925 1924-1926 1920-1936
000-2252 000-2253 000-2254 000-2255	House, 4838 9th Street, South House, 806 Wakefield Street, South McMahon-Daniels House Doremus-Marye House House, 4713 8th Road, South House, 809 Buchanan Street, South House, 4812 8th Street, South House, 4700 8th Street, South House, 4616 8th Street, South House, 4609 8th Street, South House, 4713 7th Street, South	806 5719 902 4713 809 4812 4700 4616 4609		1920-1936 1940-1945 1922 1892 1900-1917 1900-1915 1890-1910 1895-1910 1905-1920 1920-1936 1915-1930
000-2256 000-2257	Walter Ker Handy House		S. 8th Road S. 8th Street S. 7th Street	1908 1928 1915-1930

Page No. 22

VDHR ID #	PROPERTY NAME	ADDRESS	DATE
*********	*****************************	******************	****
000-2259	House, 4717 7th Street, South	4717 S. 7th Street	1920-1930
000-2260	House, 4705 7th Street, South	4705 S. 7th Street	1920-1935
000-2261	House, 4701 7th Street, South	4701 S. 7th Street	1905-1920
000-2262	House, 701 Wakefield Street, South	701 S. Wakefield Street	1915-1930

1020 RECORDS IN THIS REPORT

Page No. 1

VOHR ID #	PROPERTY NAME	ADDRE		DATE
000-2218	A & P Food Store 7-11 Convience Store/El Puerto Restaurant/Pupusas	3003		1938
000-1643	Acme Supermarket 7-Eleven Convenience Store	426	S. 23rd Street	1930-1942
000-1387	Apartment Building, 702 22nd Street, South	702	S. 22nd Street	1936-1942
000-1389	Apartment Building, 710 22nd Street, South	710	S. 22nd Street	1936-1942
000-2210 000-2041 000-1646	Arlington Animal Hospital Arlington Baptist Church Arlington Fire Department Number 5 Jefferson District Fire Department Zavarella's Music	2624 3600 507	Columbia Pike S. 7th Street S. 23rd Street	1936-1942 1941-1956 1936
000-2203 000-2197	Arlington Hardware Arlington Post Office Ski Chalet	2920 2704	Columbia Pike Columbia Pike	1920 1925-1936
000-2219 000-2214	Arlington Presbyterian Church Arlington Theater Arlington Cinema and Drafthouse Canton Gourmet Express Venus Stereo Systems Columbia Pike Artist Studio Karin's Hair-Nail Salon Don Alberto's Piza Edgardo's Pizza	3507 2903 2911 2901 922 930 928 926	Columbia Pike Columbia Pike Columbia Pike Columbia Pike Walter Reed Drive Walter Reed Drive Walter Reed Drive Walter Reed Drive	1930-1949 1939
000-2221 000-2132 000-1690	Arlington United Methodist Church Arlington Village Center Arlington Volunteer Fire Department Number 1	716 2500 1 04 1	S. Glebe Road Columbia Pike S. Edgewood Street	1945-1947 1936-1942 1930
000-2255	The Uncommon Market Barcroft School Barcroft Elementary School	625	S. Wakefield Street	1925
000-2149 000-2212 000-2243	Binsett House Birds 'N Things Blessed Vietnamese Martyrs Church and Day Care Center	5907 2628 915	S. 5th Road Columbia Pike S. Wakefield Street	1880-1890 1936-1942 1920-1936
000-1916 000-2205	Butler House Charles Building Specialty Cleaners Community Insurance Beathz International Hair Salon	2407 3008	S. 2nd Street Columbia Pike	1879-1889 1937
000-1644	Commercial Building, 529 23rd Street, South	529	S. 23rd Street	1936-1942
000-2199	Crystal City Sports Pub - Annex Commercial Building, 919-927 Walter Reed Drive, South and 2801 -2811 Columbia Pike	919 2801	S. Walter Reed Drive Columbia Pike	1935-1947
000-2173 000-2145 000-2247 000-1940 000-2195	Davis House Deavers House Doremus-Marye House* Dr. Holmes House Fillmore Gardens Shopping Center Fillmore Shopping Center	4516 610 902 2803 2601 2601	S. 8th Street S. Carlin Springs Road S. Buchanan Street S. 2nd Street Columbia Pike Columbia Pike	1931 1915-1930 1892 1918 1948

ARLINGTON COUNTY SURVEY: INVENTORY OF ALL PROPERTIES BY NAME

0HR 1D #	ROPERTY NAME	AUDRES	Š		44 644 646 646 646 646 646 646 646 646	BAE
	Attila's Turkish Restaurant Cecelia's Restaurant & Night Club Comic Book Store Nails For You CVS Pharmacy Sandy's Bloomers, Inc.	20424 00000 00000 00000			00000000 2222222	
000-1665	offman-Boston Sc	2	w.		Road	1930-1936
, .	Carver Community Center House 1001 23rd Street South	Ē	,	23rd S	ئىد ق ق ئىد ئىد	1936-1942
000-1647	1001 Rolfe Street,		i wi	(33	7 7 7 7 7 7 7	500
ا دري دري دري	, 1004 18th Street,	Ž;	¥		100 th	1000 1000 1000 1000
~ ~ ~	, 1004 20th Street,		N.O		# # # # # # # # # # # # # # # # # # #	\$^ * 3
م م	Mouse, 1000 Colff Street, South Homes 1005 27th Ctrost Couth	35	3 6	3 £	1 4 C	36-194
36	. 1006 26th Street.	2000			Street	33
ဒ္က	, 1006 Queen Street,	1006			Street	1905-1920
, (La)	, 1008 iBth Street, S	000		18th	Street	1936-1942
 \$2	, 1009 21st Street,	800	٠		Street	Ž,
<u>م</u>	. 1009 26th Street,	9			77007	Ž Ž
200	, 1009 Z/En Street,	ĝ:	۰		0.7.00.4 0.4.00.4	'nő
* 0 * ~ * ~	1 047 145 01 EEE	<u> </u>		200 21 21 21 21 21 21 21 21 21 21 21 21 21		, , QJ
φα * ~ * ~	1011 25th Atrabat	10			ربر د ربر د ربر د	() ()
ည္	. 1014 Rolfe Street,	s brud		(S)	Street	.193
8	, 1015 21st Street, S	50	٠	23.24	Street	<u>ښ</u> :
23	, 1016 20th Street,	, e	,		, traet	مرد
S	, 1016 26th Street,				1	1430-1447 247
	. 101/ 21st Street,	y-			7 L L L L L L L L L L L L L L L L L L L	'nÖ
χς Σ		9 <i>0</i>		, v , v , v , v , v	street Atropt	7
2 5	1019 27th Street	200			رب د ش د س د س د	Š
90	. 102 Garfield Stree	102		Garfie	تسند	£67
222	, 102 Kensington Street	207		ens i	Kensington Street	85
2	, 1022 21st Street, Sou		,	,, ,,,	ortage and the sect	<u> </u>
in s	, 1022 26t	3°C	٠		KOad ∧†roo†	1920-1946
* ~ ~	Softh Poad Soil	225		3	70 ad (2
Š	, 1026 Rolfe Street,	1026				.193
~	, 1027 19th Street, S	1027	emei i		treet	က္
2	, 1027 Zoth Street, South		٠		: : :	1430 - 1450 1400 - 1400 1400 - 1400
~ ~ ~ ~ ~ ~	House, 103 Rensington Street, south House 1030 26th Doad South	32	e e n vi	i i i	ngion Street Road	
30	1030 26th Street	30		<u>ئ</u> ئ	Street Street	30.
`````````````````````````````````````	. 1031 21st Street.	2		شدد (ارز ا رسم و	Street	 
Š	, 1031 26th Road, So	23		شد	Road	<u>م</u>
30	, 1035 26th Street	m s	٠	£.	Street	ST.
Ž.	. 1036 26th Road, South	9 K	٠	~~	Koad yed Attoot	, y y
~! ~~ ~~	mouse, loso mightano street, south Ethiopian Develonment Office	3	٠		3 3	3
r. Z	1037 26th Road, So	1037	<b>C</b> 31	#	Road	1936-1942
m :	, 1038 20th Street,	86	· ·	<u>۾</u>	* * * * * * * * * * * * * * * * * * *	
7671-000	House, 1039 Zoth Street, South House 1044 26th Doad Kouth	, , , ,	i v	5 to	Solder Solder	
Ö Ö	, 10** Cold Nuad, 2	>	*	i i	22	8 4

M m		est est (a) est (a)
	26th Street 28th Street 28th Street 28th Street 28th Street 26th Street	00000000000000000000000000000000000000
ADDRESS	A 11	20222222222222222222222222222222222222
	1045 26th Street 1053 26th Street 1054 26th Street 1055 26th Street 1055 26th Street 1055 26th Street 1056 26th Road, 1057 26th Road, 1058 26th Street 1058 26th Street 1059 28th Street 1059 26th Street 1059 26t	e, 1221 Oakcrest Ro 2, 1222 26th Road, 2, 1223 26th Road, 3, 1227 Oakcrest Ro 2, 1237 24th Street 3, 1233 Oakcrest Ro 4, 1239 Oakcrest Ro 6, 1245 Oakcrest Ro
* @ ~	# 000000000000000000000000000000000000	000 - 1267 000 - 1569 000 - 1572 000 - 1266 000 - 1265

000-1943 House, 125 Garfield Street, South 125 S. Garfield Street 1920-1 000-1545 House, 126 Irving Street, South 126 S. Irving Street 1920-1	935
	328
- vov-lara - negot, led leaving decome, durin - 120 d. leaving decome 1320-1	3.3.3
000-1947 House, 127 Highland Street, South 127 S. Highland Street 1895-1	910
OOO-1960 House, 130 Highland Street, South 130 S. Highland Street 1920-1	330
000-1467 House, 1300 24th Street, South 1300 S. 24th Street 1941	
000-1696 House, 1301 Edgewood Street, South 1301 S. Edgewood Street 1930-1	936
000-1733 House, 1301 Monroe Street, South 1301 S. Monroe Street 1915	
000-1735 House, 1305 Monroe Street, South 1305 S. Monroe Street 1915	
000-1475 House, 1306 24th Street, South 1306 S. 24th Street 1940	
000-1456 House, 1307 24th Street, South 1307 S. 24th Street 1938	
000-1440 House, 1308 23rd Street, South 1308 S. 23rd Street 1925-1	
000-1821 House, 1308 Randolph Street, South 1308 S. Randolph Street 1915-1	
000-1734 House, 1310 Glebe Road, South 1310 S. Glebe Road 1930-1	
000-1824 House, 1310 Randolph Street, South 1310 S. Randolph Street 1920-1	
000-1409 House, 1312 22nd Street, South 1312 S. 22nd Street 1925-1 000-1437 House, 1312 23rd Street, South 1312 S. 23rd Street 1933	,,O
000-1473       House, 1312 24th Street, South       1312 S. 24th Street       1940         000-1414       House, 1313 21st Street, South       1313 S. 21st Street       1936-1	3.8.2
000-1414 House, 1313 22nd Street, South 1313 S. 22nd Street 1936-1	
000-1410 House, 1314 20th Street, South 1314 S. 20th Street 1930-1	
000-1420 House, 1314 21st Street, South 1314 S. 21st Street 1936-1	
000-1802 House, 1314 Glebe Road, South 1314 S. Glebe Road 1930-1	
000-1397 House, 1315 20th Street, South 1315 S. 20th Street 1936-1	
000-1438 House, 1315 23rd Street, South 1315 S. 23rd Street 1936	e com
000-1693 House, 1315 Edgewood Street, South 1315 S. Edgewood Street 1927	
000-1399 House, 1318 20th Stweet, South 1318 S. 20th Street 1936-1	342
000-1407 House, 1318 21st Street, South 1318 S. 21st Street 1936-1	
000-1476 House, 1318 24th Street, South 1318 S. 24th Street 1936-1	
000-1956 House, 132 Garfield Street, South 132 S. Garfield Street 1921	
000-1412 House, 1322 20th Street, South 1322 S. 20th Street 1936-1	942
O00-1800 House, 1322 Glebe Road, South 1322 S. Glebe Road 1920-1	
000-1408 House, 1323 20th Street, South 1323 S. 20th Street 1936-1	
000-1949 House, 138 Garfield Street, South 138 S. Garfield Street 1920-1	335
000-1401 House, 1400 20th Street, South 1400 S. 20th Street 1941	
000-1405 House, 1400 21st Street, South 1400 S. 21st Street 1941	
000-1477 House, 1404 22nd Street, South 1404 S. 22nd Street 1925-1	
000-1418 House, 1406 21st Street, South 1406 S. 21st Street 1936-1	
000-1403 House, 1407 21st Street, South 1407 S. 21st Street 1936-1	
000-1448 House, 1409 24th Street, South 1409 S. 24th Street 1936-1	
000-1416 House, 1411 21st Street, South 1411 S. 21st Street 1936-1	
000-1788 House, 1413 Oakland Street, South 1413 S. Oakland Street 1925-1	
000-1799 House, 1414 Glebe Road, South 1414 S. Glebe Road 1895-1 000-1823 House, 1415 Quincy Street, South 1415 S. Quincy Street 1920-1	
000-1823         House, 1415 Quincy Street, South         1415 S. Quincy Street         1920-1           000-1798         House, 1417 Monroe Street, South         1417 S. Monroe Street         1890-1	
000-1754 House, 1417 Nelson Street, South 1417 S. Nelson Street 1920-1	
000-1797 House, 1418 Monroe Street, South 1418 S. Monroe Street 1895-1	
000-1749 House, 1418 Nelson Street, South 1418 S. Nelson Street 1915-1	
000-1804 House, 1420 Glebe Road, South 1420 S. Glebe Road 1890-1	
000-1819 House, 1421 Randolph Street, South 1421 S. Randolph Street 1920-1	
000-1957 House, 15 Highland Street, South 15 S. Highland Street 1920-1	
000-1751 House, 1500 Nelson Street, South 1500 S. Nelson Street 1922	-
000-1787 House, 1503 Oakland Street, South 1503 S. Oakland Street 1920-1	935
000-1801 House, 1504 Glebe Road, South 1504 S. Glebe Road 1920-1	
000-1822 House, 1504 Randolph Street, South 1504 S. Randolph Street 1850	

VDHR ID #	PROPERTY NAME	ADDRE		DATE
000-1795	House, 1507 Monroe Street, South House, 1507 Oakland Street, South	1507 1507	S. Monroe Street S. Oakland Street	1890-1905 1920-1935
000-1786 000-1785	House, 1507 Carraing Street, South	1508	S. Oakland Street	1920-1935
000-1763	House, 1508 Randolph Street, South	1508	S. Randolph Street	1900
000-1657	House, 1526 11th Street, South	1526	S. 11th Street	1920-1936
000-1658	House, 1533 11th Street, South	1533	S. 11th Street	1890-1910
000-1655	House, 1541 11th Street, South	1541	S. 11th Street	1885-1900
000-1662	House, 1558 12th Street, South	1558	S. 12th Street	1910-1925
000-1656	House, 1563 11th Street, South	1563	S. 11th Street	1925-1936
000-2131	House, 16 Lexington Street, South	16	S. Lexington Street	1920-1936
000-1436	House, 1604 Lynn Street, South	1604	S. Lynn Street	1936-1942 1875-1890
000-1659	House, 1606 11th Street, South	1606	S. 11th Street	1012-1020
AAA 1491	House, 1606 12th Street, South	1606 1607	S. 12th Street S. Arlington Ridge	1936-1942
000-1431	House, 1607 Arlington Ridge Road,	Road	J. ALLINGCON KIUGE	**** ** **
000-1429	South House, 1608 Arlington Ridge Road,	1608	S. Arlington Ridge	1925-1936
C241-000	South	Road	w,,, g	
000-1432	House, 1611 Army-Navy Drive	1611	Army-Navy Drive	1936-1942
000-1796	House, 1615 Nelson Street, South	1615	S. Nelson Street	1925-1935
000-1781	House, 1615 Oakland Street, South	1615	S. Oakland Street	1935
000-1324	House, 1616 Lynn Street, South	1616	S. Lynn Street	1938
000-1766	House, 1616 Monroe Street, South	1616	S. Monroe Street	1920-1935
000-1779	House, 1616 Oakland Street, South	1616	S. Oakland Street	1935
000-1425	House, 1618 Arlington Ridge Road,	1618	S. Arlington Ridge	1926-1936
	South	Road	c and the chart	1930-1936
000-1820	House, 1618 Randolph Street, South	1618	S. Randolph Street S. 16th Street	1920-1930
000-1761	House, 1619 16th Street, South	1619 1620	S. Oakland Street	1935
000-1780	House, 1620 Oakland Street, South House, 1620 Quincy Street, South	1620	S. Quincy Street	1920-1930
000-1830 000-1686	House, 1621 12th Street, South	1621	S. 12th Street	1936
000-1000	House, 1621 Nelson Street, South	1621	S. Nelson Street	1915-1930
000-1782	House, 1621 Oakland Street, South	1621	S. Oakland Street	1930-1935
000-1664	House, 1624 12th Street, South	1624	S. 12th Street	1925-1935
000-1790	House, 1624 Nelson Street, South	1624	S. Nelson Street	1920-1935
000-1792	House, 1625 Nelson Street, South	1625	S. Nelson Street	1925-1935
000-1827	House, 1625 Quincy Street, South	1625	S. Quincy Street	1895-1910
000-1942	House, 17 Fenwick Street, South	17	S. Fenwick Street	1925-1935 1925-1935
000-1670	House, 1700 14th Street, South	1700 1700	S. 14th Street	1920-1935
000-1789	House, 1700 Nelson Street, South		S. Nelson Street S. Quincy Street	1925-1935
000-1832	House, 1700 Quincy Street, South	1700	S. Nelson Street	1930-1936
000-1794	House, 1701 Nelson Street, South	1703	S. Oakland Street	1885-1900
000-1783	House, 1703 Oakland Street, South House, 1704 14th Street, South	1704	S. 14th Street	1925-1936
000-1667 000-1763	House, 1704 Monroe Street, South	1704	S. Monroe Street	1920-1935
000-1703	House, 1704 Nelson Street, South	1704	S. Nelson Street	1920-1935
000-1676	House, 1705 14th Street, South	1705	S. 14th Street	1925 - 1935
000-1427	House, 1706 Arlington Ridge Road,	1706	S. Arlington Ridge	1936-1942
*** * ***	South	Road		
000-1434	House, 1707 Arlington Ridge Road,	1707	S. Arlington Ridge	1942
	South	Road	~ ~ 331	1075 1075
000-1784	House, 1707 Oakland Street, South	1707	S. Oakland Street	1925-1935 1920-1936
000-1673	House, 1709 14th Street, South	1709	S. 14th Street	1939
000-1424	House, 1709 Army-Navy Drive	1709 1710	Army-Navy Drive S. Monroe Street	1925-1936
000-1768	House, 1710 Monroe Street, South	1/10	J. MONTOS JUISSE	**** ****

VOHR ID #	PROPERTY NAME	ADDRESS	DATE
000-1672 000-1423	House, 1714 14th Street, South House, 1714 Arlington Ridge Road, South	1714 S. 14th Street 1714 S. Arlington Ridge Road	1925-1935 1936-1942
000-1411 000-1654 000-1671 000-1674	House, 1715 Army-Navy Drive House, 1716 12th Street, South House, 1719 14th Street, South House, 1721 14th Street, South	1715 Army-Navy Drive 1716 S. 12th Street 1719 S. 14th Street 1721 S. 14th Street	1936-1942 1925-1926 1920-1936 1925-1935
000-1421	House, 1722 Arlington Ridge Road, South	1722 S. Arlington Ridge Road	1936-1942
000-1669 000-1666 000-1661 000-1955 000-1433 000-1426 000-1419	House, 1724 14th Street, South House, 1724 Columbia Pike House, 1726 Columbia Pike House, 18 Highland Street, South House, 1800 Lynn Street, South House, 1805 Army-Navy Drive House, 1806 Arlington Ridge Road,	1724 S. 14th Street 1724 Columbia Pike 1726 Columbia Pike 18 S. Highland Street 1800 S. Lynn Street 1805 Army-Navy Drive 1806 S. Arlington Ridge	1920-1936 1930-1936 1920-1936 1920-1935 1925-1935 1936-1942 1920-1936
000-1663 000-1377 000-1413 000-1322 000-1428	South House, 1806 Columbia Pike House, 1806 Hayes Street, South House, 1811 Army-Navy Drive House, 1818 Lynn Street, South House, 1826 Arlington Ridge Road, South	Road 1806 Columbia Pike 1806 S. Hayes Street 1811 Army-Navy Drive 1818 S. Lynn Street 1826 S. Arlington Ridge Road	1925-1936 1925-1936 1936-1942 1936-1942 1925-1936
000-1668 000-1937 000-1379 000-1415	House, 1829 Columbia Pike House, 19 Garfield Street, South House, 1906 Ives Street, South House, 1908 Arlington Ridge Road,	1829 Columbia Pike 19 S. Garfield Street 1906 S. Ives Street 1908 S. Arlington Ridge	1925-1936 1920-1935 1936-1942 1920-1935
000-1430	South House, 1914 Arlington Ridge Road, South	Road 1914 S. Arlington Ridge Road	1925-1936
000-2044 000-1417	House, 1919 Monroe Street, South House, 1922 Arlington Ridge Road, South	1919 S. Monroe Street 1922 S. Arlington Ridge Road	1936-1942 1922
000-1317 000-1946 000-2019 000-1343 000-2030 000-1328 000-2154 000-1458	House, 1940 Lynn Street, South House, 20 Garfield Street, South House, 2000 6th Street, South House, 2000 Grant Street, South House, 2001 6th Street, South House, 2001 Joyce Street, South House, 201 Lexington Street, South House, 2012 Arlington Ridge Road, South	1940 S. Lynn Street 20 S. Garfield Street 2000 S. 6th Street 2000 S. Grant Street 2001 S. 6th Street 2001 S. Joyce Street 201 S. Lexington Street 2012 S. Arlington Ridge Road	1936-1942 1930-1936 1920-1936 1936-1942 1920-1935 1936-1942 1915-1930 1930-1936
000-1443	House, 2019 Arlington Ridge Road,	2019 S. Arlington Ridge Road	1936-1942
000-2028 000-1917 000-2021 000-1903 000-1907 000-1918 000-1898 000-1366 000-1368	House, 2020 6th Street, South House, 203 Fillmore Street, South House, 2033 6th Street, South House, 204 Cleveland Street, South House, 209 Edgewood Street, South House, 210 Barton Street, South House, 210 Cleveland Street, South House, 2100 Joyce Street, South House, 2104 Joyce Street, South House, 2108 Joyce Street, South	2020 S. 6th Street 203 S. Fillmore Street 2033 S. 6th Street 204 S. Cleveland Street 209 S. Edgewood Street 210 S. Barton Street 210 S. Cleveland Street 210 S. Joyce Street 2104 S. Joyce Street 2108 S. Joyce Street	1935-1945 1915-1930 1920-1936 1890-1905 1915-1930 1940-1945 1880-1900 1940-1944 1940-1944

VOHR ID #	PROPERTY NAME	ADDRESS	DATE
YUNN IU #			
000-1355	House, 2110 Joyce Street, South	2110 S. Joyce Street	1940-1944
000-1370	House, 2114 Joyce Street, South	2114 S. Joyce Street	1940-1944
000-1357	House, 2116 Joyce Street, South	2116 S. Joyce Street	1940-1944
000-2042	House, 2143 Nelson Street, South	2143 S. Nelson Street	1936-1942
000-1402	House, 2201 Fern Street, South	2201 S. Fern Street	1936-1942
000-1359	House, 2202 Joyce Street, South	2202 S. Joyce Street	1941
000-1404	House, 2204 Joyce Street, South	2204 S. Joyce Street	1936-1942
000-1391	House, 2205 Fern Street, South Realty Company	2205 S. Fern Street	1936-1942
000-1400	House, 2206 Grant Street, South	2206 S. Grant Street	1936-1942
000-1460	House, 2300 Arlington Ridge Road,	2300 S. Arlington Ridge	1925-1936
	Śouth	Road	
000-1279	House, 2301 Fort Scott Drive	2301 Fort Scott Drive	1936-1942
000-1478	House, 2305 Pierce Street, South	2305 S. Pierce Street	1930-1936
000-1383	House, 2306 Eads Street, South	2306 S. Eads Street	1936-1942
000-1488	House, 2306 Inge Street, South	2306 S. Inge Street	1936-1942
000-1381	House, 2308 Fern Street, South	2308 S. Fern Street	1925-1936
000-1487	House, 2308 Inge Street, South	2308 S. Inge Street	1936-1942
000-1442	House, 2308 Nash Street, South	2308 S. Nash Street	1936-1942
000-1938	House, 2309 Ist Street, South	2309 S. lst Street	1910-1925
000-1445	House, 2310 Arlington Ridge Road,	2310 S. Arlington Ridge	1925-1936
	South	Road	1000 1040
000-1490	House, 2310 June Street, South	2310 S. June Street	1936-1942
000-1395	House, 2311 Inge Street, South	2311 S. Inge Street	1939 1937
000-1439	House, 2312 Nash Street, South	2312 S. Nash Street	1936
000-1489	House, 2313 June Street, South	2313 S. June Street	1910-1925
000-1931	House, 2315 1st Street, South	2315 S. 1st Street	1936-1942
000-1280	House, 2315 Fort Scott Drive	2315 Fort Scott Drive 2315 S. Nash Street	1939
000-1457	House, 2315 Nash Street, South	2315 S. Nash Street 2316 S. Arlington Ridge	1925-1936
000-1459	House, 2316 Arlington Ridge Road, South	Road	
000 - 1282	House, 2316 Fort Scott Drive	2316 Fort Scott Drive	1936-1942
000-1914	House, 2317 2nd Street, South	2317 S. 2nd Street	1925-1935
000-1444	House, 2318 Nash Street, South	2318 S. Nash Street	1936
000-1494	House, 2320 Joyce Street, South	2320 S. Joyce Street	1936-1942
000 - 1887	House, 2321 2nd Street, South	2321 S. 2nd Street	1915-1930
000-1392	House, 2321 Fern Street, South	2321 S. Fern Street	1936-1942
000-1495	House, 2321 Joyce Street, South	2321 S. Joyce Street	1936-1942
000-1462	House, 2322 Arlington Ridge Road,	2322 S. Arlington Ridge	1933
	South	Road	1000 1040
000-1284	House, 2322 Fort Scott Drive	2322 Fort Scott Drive	1936-1942
000-1508	House, 2323 Inge Street, South	2323 S. Inge Street	1936-1942
000 - 1504	House, 2324 Inge Street, South	2324 S. Inge Street	1936-1942
000-1492	House, 2326 Joyce Street, South	2326 S. Joyce Street	1936-1942
000-1464	House, 2326 Meade Street, South	2326 S. Meade Street	1935 1936-1942
000-1509	House, 2327 Inge Street, South	2327 S. Inge Street	1930-1942
000-1454	House, 2327 Nash Street, South	2327 S. Nash Street 2328 S. Nash Street	1936
000-1441	House, 2328 Nash Street, South		1935
000-1461	House, 2330 Meade Street, South		1937
000-1455	House, 2333 Nash Street, South		1925-1936
000-1463	House, 2334 Meade Street, South	2334 S. Meade Street 2335 S. Meade Street	1936-1942
000-1474	House, 2335 Meade Street, South	2336 S. Nash Street	1938
000-1446	House, 2336 Nash Street, South	2338 S. Meade Street	1935
000-1466	House, 2338 Meade Street, South	and the second of the second	

VOHR ID #	PROPERTY NAME	ADDRESS	DATE
000-1453			1938-1939
000-1468	House, 2342 Meade Street, South	2342 S. Meade Street	1930-1936
000-1471	House, 2343 Meade Street, South	2343 S. Meade Street	1935
000-1452	House, 2339 Nash Street, South House, 2342 Meade Street, South House, 2343 Meade Street, South House, 2343 Nash Street, South House, 2346 Meade Street, South House, 2346 Nash Street, South	2343 S. Nash Street	1940
000-1465	House, 2346 Meade Street, South	2346 S. Meade Street	1935
000-1447	House, 2346 Nash Street, South	2346 S. Nash Street	1936-1942
000-1472	House, 2347 Meade Street, South	2347 S. Meade Street	1935
000-1450	House, 2347 Nash Street, South	2347 S. Nach Street	1936-1942
000-1449	House, 2350 Nash Street, South	2350 S. Nash Street	1936-1942
000-1469	House, 2353 Meade Street, South	2353 S. Meade Street	1935-
000-1451	House, 2353 Nash Street, South		1936-1942
000-1281	House, 2400 Fort Scott Drive	2400 Fort Scott Drive 2401 Fort Scott Drive	1936-1942
000-1277	House, 2401 Fort Scott Drive	2401 Fort Scott Drive	1936-1942
000-1496	House, 2401 Joyce Street, South		1936-1942
000-1285	House, 2401 Lynn Street, South	2401 S. Lynn Street	1936-1942
000-1286	House, 2402 Fort Scatt Drive	2402 Fort Scott Drive 2404 S. Inge Street 2404 S. Ives Street	1936-1942
000-1505	House, 2404 Inge Street, South	2404 S. Inge Street	1936-1942
000-1510	House, 2404 Ives Street, South	2404 S. Ives Street	1936-1942
000-1497	House, 2405 Joyce Street, South		1936-1942
000-1283	House, 2406 Fort Scott Drive		1936-1942
000-1278	House, 2409 Fort Scott Drive		1936-1942
000-1506	House, 2409 Inge Street, South	2409 S. Inge Street	1936-1942
000-1503	House, 2410 Inge Street, South		1936-1942
000-1511 000-1270	House, 2410 Ives Street, South	2410 S. Ives Street	1930-1942 1936-1942
000-1270	House, 2410 Lynn Street, South House, 2411 Inge Street, South	2410 S. Lynn Street 2411 S. Inge Street	1930-1942
000-1288	House, 2412 Fort Scott Drive	2411 S. Inge Street 2412 Fort Scott Drive 2414 S. Ives Street	1930-1942
000-1200	House, 2414 Ives Street, South	2414 S. Ives Street	1936-1942
000-1932	House, 2415 1st Street, South	2415 S. 1st Street	1870-1885
000-1276	House, 2415 Fort Scott Orive	2415 Fort Scott Drive	1938
000-1889	House, 2417 2nd Street, South	2417 S. 2nd Street	1933
000-1513	House, 2418 Ives Street, South	2418 S. Ives Street	1936-1942
000-1273	House, 2421 Fort Scott Drive	2421 Fort Scott Drive	1941
000-1275	House, 2427 Fort Scott Orive	2427 Fort Scott Drive	1941
000-1272	House, 2430 Fort Scott Drive	2430 Fort Scott Drive	1936-1942
000-1271	House, 2501 Fort Scott Drive	2501 Fort Scott Drive	1936-1942
000-1290	House, 2506 Fort Scott Drive		1936-1942
000-1287	House, 2515 Fort Scott Drive	2515 Fort Scott Drive	1941
000-1292	House, 2518 Fort Scatt Drive	2518 Fort Scott Drive	1936-1942
000-1925	House, 2525 2nd Street, South		1920-1935
000-1525	House, 2600 Hayes Street, South	2600 S. Hayes Street	1936-1942
000-1562	House, 2605 Joyce Street, South	2605 S. Joyce Street	1936-1942
000-1560	House, 2606 Joyce Street, South	2606 S. Joyce Street	1936-1942
000-1565	House, 2606 Lynn Street, South	2606 S. Lynn Street	1936-1942
000-1936	House, 2608 1st Street, South	2608 S. 1st Street	1946
000-1900	House, 2608 2nd Street, South	2608 S. 2nd Street	1910
000-1684	House, 2610 11th Street, South	2610 S. 11th Street	1922
000-1568	House, 2610 Lynn Street, South	2610 S. Lynn Street	1936-1942
000-1537	House, 2611 Lynn Street, South	2611 S. Grant Street	1944
000-1566 000-1533	House, 2611 Lynn Street, South	2611 S. Lynn Street 2612 S. Fern Street	1936 1936-1942
	House, 2612 Fern Street, South House, 2612 Hayes Street, South	2012 3. Ferm Street 2612 S. Hayes Street	1930-1942
000-1524	House, 2612 Joyce Street, South	2612 S. Joyce Street	1936-1942
	House, 2614 11th Street, South	2012 3. Doyce Street 2614 S. 11th Street	1920-1936
~~~ *~~*	Ballie english english saya saya engume	mmar wx sabst wbt CCb	awaw awww

Novel   2615   11th Street   1938   1938   1936   1942   1936   1942   1936   1942   1936   1942   1936   1942   1936   1942   1936   1942   1936   1942   1936   1942   1936   1942   1936   1942   1936   1942   1936   1942   1936   1942   1936   1942   1936   1942   1936   1942   1936   1942   1936   1942   1936   1942   1936   1942   1936   1942   1936   1942   1936   1942   1936   1942   1936   1942   1936   1942   1936   1942   1936   1942   1936   1942   1936   1942   1936   1942   1936   1942   1936   1942   1936   1942   1936   1942   1936   1942   1936   1942   1936   1942   1936   1942   1936   1942   1936   1942   1936   1942   1936   1942   1936   1942   1936   1942   1936   1942   1936   1942   1936   1942   1936   1942   1936   1942   1936   1942   1936   1942   1936   1942   1936   1942   1936   1942   1936   1942   1936   1942   1936   1942   1936   1942   1936   1942   1936   1942   1936   1942   1936   1942   1936   1942   1936   1942   1936   1942   1936   1942   1936   1942   1936   1942   1936   1942   1936   1942   1936   1942   1936   1942   1936   1942   1936   1942   1936   1942   1936   1942   1936   1942   1936   1942   1936   1942   1936   1942   1936   1942   1936   1942   1936   1942   1936   1942   1936   1942   1936   1942   1936   1942   1936   1942   1936   1942   1936   1942   1936   1942   1936   1942   1936   1942   1936   1942   1936   1942   1936   1942   1936   1942   1936   1942   1936   1942   1936   1942   1936   1942   1936   1942   1936   1942   1936   1942   1936   1942   1936   1942   1936   1942   1936   1942   1936   1942   1936   1942   1936   1942   1936   1942   1936   1942   1936   1942   1936   1942   1936   1942   1936   1942   1936   1942   1936   1942   1936   1942   1936   1942   1936   1942   1936   1942   1936   1942   1936   1942   1936   1942   1936   1942   1936   1942   1936   1942   1936   1942   1936   1942   1936   1942   1936   1942   1936   1942   1936   1942   1936   1942   1936   1942   1936   1942   1936   1942   1936   1942   1936   1942	VOHR ID #	PROPERTY NAME	ADDRESS	DATE
1900-1563   House, 2615   Lynn Street, South   2616   S. Lynn Street   1936-1942			2615 S. 11th Street	1938
000-1563         House, 2616 Eyrn Street, South         2616         S. Lynn Street         1936-1942           000-1500         House, 2617 12th Street, South         2616         S. Fern Street         1936-1942           000-1559         House, 2618 Lync Street, South         2618         S. Lynn Street         1930-1942           000-1530         House, 2619 Lynn Street, South         2619         S. Lynn Street         1936-1942           000-1531         House, 2619 Lynn Street, South         2619         S. Carant Street         1936-1942           000-1532         House, 2623 Grant Street, South         2620         Fort Scott Drive         2620         Fort Scott Drive         1936-1942           000-1531         House, 2627 Grant Street, South         2623         S. Grant Street         1936-1942           000-1532         House, 2628 Fern Street, South         2627         S. Grant Street         1936-1942           000-1554         House, 2631 Fort Scott Drive         2631 Fort Scott Drive         2631 Fort Scott Drive         2631 Fort Scott Drive           000-1555         House, 2637 Fort Scott Drive         2633 Fort Scott Drive         2633 Fort Scott Drive         2633 Fort Scott Drive           000-1554         House, 2648 June Street, South         2648 June Street         South         2648 June Street <td>000-1536</td> <td>House, 2615 Grant Street, South</td> <td>2615 S. Grant Street</td> <td></td>	000-1536	House, 2615 Grant Street, South	2615 S. Grant Street	
000-1630			2615 S. Lynn Street	1936-1942
000-1683         House, 2617 12th Street, South         2618 Joyce Street         1930           000-15570         House, 2618 Lynn Street, South         2618 S. Lynn Street         1936-1942           000-1581         House, 2619 Lynn Street, South         2619 S. Lynn Street         1936-1942           000-1501         House, 2619 Lynn Street, South         2619 S. Grant Street         1936-1942           000-1503         House, 2621 Grant Street, South         2620 Fort Scott Drive         2620 Fort Scott Drive         1936-1942           000-1539         House, 2624 Grant Street, South         2623 S. Grant Street         1936-1942           000-1530         House, 2627 Grant Street, South         2627 S. Grant Street         1936-1942           000-1531         House, 2628 Fern Street, South         2628 S. Fern Street         1936-1942           000-1554         House, 2631 Fort Scott Drive         2631 Fort Scott Drive         2631 Fort Scott Drive         2631 Fort Scott Drive           000-1555         House, 2648 June Street, South         2648 S. June Street         1940           000-1556         House, 2648 Fort Scott Drive         2633 Fort Scott Drive         2633 Fort Scott Drive         2633 Fort Scott Drive         2634 Fort Scott Drive         2637 Fort Scott Drive         2637 Fort Scott Drive         2648 Fort Scott Drive         2648 Fort Scott Drive			2616 S. Fern Street	1936-1942
000-1559			2617 S. 12th Street	1925-1936
000-1570         House, 2618 Lyńn Street, South         2618 S. Lynn Street         1936-1942           000-1581         House, 2619 Grant Street, South         2619 S. Lynn Street         1936-1942           000-1503         House, 2620 Fert Scott Drive         2620 Fert Scott Drive         1936-1942           000-1539         House, 2624 Fern Street, South         2627 Grant Street         1936-1942           000-1530         House, 2624 Fern Street, South         2624 S. Fern Street         1936-1942           000-1531         House, 2628 Fern Street, South         2628 S. Fern Street         1936-1942           000-1532         House, 2630 Fort Scott Drive         2630 Fort Scott Drive         2630 Fort Scott Drive         2630 Fort Scott Drive         2631 Fort Scott Drive         2645 Fort Scott Drive         2651 Fort Scott Drive         2651 Fort Scott Drive         2661 Fort Scott Drive			2618 S. Joyce Street	1930
000-1538         House, 2619 Grant Street, South         2619 S. Lynn Street         1936-1942           000-1503         House, 2620 Fort Scott Drive         2620 Fort Scott Drive         1936-1942           000-1539         House, 2624 Fern Street, South         2623 S. Grant Street         1936-1942           000-1535         House, 2627 Grant Street, South         2624 S. Fern Street         1936-1942           000-1530         House, 2627 Grant Street, South         2627 S. Grant Street         1936-1942           000-1531         House, 2628 Fern Street, South         2628 S. Fern Street         1936-1942           000-1540         House, 2630 Fort Scott Drive         2630 Fort Scott Drive         2631 Grant Street         1936-1942           000-1551         House, 2631 Grant Street, South         2631 Grant Street         1940           000-1553         House, 2633 Fort Scott Drive         2633 Fort Scott Drive         2633 Fort Scott Drive         1936-1942           000-1554         House, 2634 Fort Scott Drive         2635 Fort Scott Drive         2637 Fort Scott Drive         1936-1942           000-1555         House, 2637 Fort Scott Drive         2638 Fort Scott Drive         2637 Fort Scott Drive         1936-1942           000-1578         House, 2700 Inst Street, South         2700 S. Ist Street         1936-1942			2618 S. Lynn Street	1936-1942
000-1561         House, 2619 Lynn Street, South         2619         S. Lynn Street         1936-1942           000-1303         House, 2620 Fort Scott Drive         2620 Fort Scott Drive         1936-1942           000-1535         House, 2624 Fern Street, South         2624         S. Fern Street         1936-1942           000-1540         House, 2628 Fern Street, South         2627         S. Grant Street         1936-1942           000-1532         House, 2630 Fort Scott Drive         2630 Fort Scott Drive         1936-1942           000-1541         House, 2631 Grant Street, South         2631         S. Grant Street         1940           000-1555         House, 2633 Fort Scott Drive         2633         Fort Scott Drive         1940           000-1556         House, 2639 Fort Scott Drive         2635         Fort Scott Drive         1940           000-1556         House, 2648 Jone Street, South         2648         Fort Scott Drive         1936-1942           000-1578         House, 2651         Fort Scott Drive         2648         Fort Scott Drive         1936-1942           000-1579         House, 2700         Ist Street, South         2700         S. Ist Street         1936-1942           000-1578         House, 2700         South         2700         S. June Street			2619 S. Grant Street	1936-1942
000-1303         House, 2620 Fort Scott Drive         2620         Fort Scott Drive         1936-1942           000-1535         House, 2624 Fern Street, South         2624         S. Fern Street         1936-1942           000-1530         House, 2627 Grant Street, South         2627         S. Grant Street         1936-1942           000-1531         House, 2628 Fern Street, South         2627         S. Grant Street         1936-1942           000-1550         House, 2628 Fern Street, South         2628         S. Fern Street         1936-1942           000-1551         House, 2631 Grant Street, South         2631         S. Grant Street         1936-1942           000-1553         House, 2631 Grant Street, South         2637         Fort Scott Drive         1940           000-1554         House, 2633 Fort Scott Drive         2638         Fort Scott Drive         1940           000-1558         House, 2648 June Street, South         2648         S. June Street         1936-1942           000-1559         House, 2648 June Street, South         2700         1936-1942           000-1554         House, 2700 Ist Street, South         2700         S. Grant Street         1936-1942           000-1554         House, 2700 June Street, South         2700         S. Grant Street         1936-1942			2619 S. Lynn Street	1936-1942
000-1539         House, 2624 Grant Street, South         2623         S. Grant Street         1936-1942           000-1540         House, 2627 Grant Street, South         2628         S. Fern Street         1936-1942           000-1532         House, 2628 Fern Street, South         2628         S. Fern Street         1936-1942           000-1558         House, 2631 Grant Street, South         2631         Fort Scott Drive         1936-1942           000-1554         House, 2631 Grant Street, South         2631         Fort Scott Drive         1940           000-1555         House, 2639 Fort Scott Drive         2633         Fort Scott Drive         1940           000-1556         House, 2648 June Street, South         2615         Fort Scott Drive         1936-1942           000-1556         House, 2648 June Street, South         2648         Fort Scott Drive         1936-1942           000-1578         House, 2651 Fort Scott Drive         2645         Fort Scott Drive         1936-1942           000-1579         House, 2700 Inst Street, South         2700         S. Ist Street         1936-1942           000-1934         House, 2700 June Street, South         2700         S. Grant Street         1936-1942           000-1934         House, 2701 June Street, South         2701         S. Jane St		House, 2620 Fort Scott Drive	2620 Fort Scott Drive	
000-1535         House, 2624 Fern Street, South         2624         S. Fern Street         1936-1942           000-1530         House, 2628 Fern Street, South         2627         S. Grant Street         1936-1942           000-1532         House, 2628 Fern Street, South         2628         S. Fern Street         1936-1942           000-1554         House, 2631 Grant Street, South         2630         Fort Scott Drive         1936-1942           000-1555         House, 2631 Fort Scott Drive         2633         Fort Scott Drive         1940           000-1555         House, 2639 Fort Scott Drive         2633         Fort Scott Drive         1936-1942           000-1556         House, 2645         Fort Scott Drive         2637         Fort Scott Drive         1936-1942           000-1556         House, 2648         June Street, South         2648         S. June Street         1936-1942           000-1557         House, 2651 Fort Scott Drive         2648         S. June Street         1936-1942           000-1573         House, 2700 Ist Street, South         2700         S. Ist Street         1936-1942           000-1573         House, 2701 Ist Street, South         2700         S. June Street         1936-1942           000-1574         House, 2701 June Street, South         2701 <td></td> <td></td> <td>2623 S. Grant Street</td> <td></td>			2623 S. Grant Street	
000-1540         House, 2627 Grant Street, South         2627 S. Grant Street         1936-1942           000-1558         House, 2628 Fern Street, South         2630 Fort Scott Drive         1936-1942           000-1551         House, 2631 Grant Street, South         2631 Fort Scott Drive         1936-1942           000-1555         House, 2633 Fort Scott Drive         2633 Fort Scott Drive         1940           000-1556         House, 2635 Fort Scott Drive         2635 Fort Scott Drive         1936-1942           000-1556         House, 2645 Fort Scott Drive         2635 Fort Scott Drive         1936-1942           000-1578         House, 2651 Fort Scott Drive         2648 S. June Street         1936-1942           000-1581         House, 2700 Ist Street, South         2700 S. Ist Street         1936-1942           000-1571         House, 2700 Inc Street, South         2700 S. Grant Street         1936-1942           000-1573         House, 2700 Inc Street, South         2700 S. Grant Street         1936-1942           000-1574         House, 2701 Ist Street         2701 S. June Street         1936-1942           000-1575         House, 2701 Ist Street, South         2701 S. June Street         1936-1942           000-1575         House, 2701 June Street, South         2701 S. June Street         1936-1942			2624 S. Fern Street	1936-1942
No.   1532			2627 S. Grant Street	
000-1551         House, 2631 Grant Street, South         2631 S. Grant Street         1940           000-1555         House, 2633 Fort Scott Drive         2633 Fort Scott Drive         1940           000-1555         House, 2633 Fort Scott Drive         2633 Fort Scott Drive         1940           000-1556         House, 2645 Fort Scott Drive         2635 Fort Scott Drive         1936-1942           000-1578         House, 2645 Fort Scott Drive         2645 Fort Scott Drive         1936-1942           000-1571         House, 2700 Ist Street, South         2648 S. June Street         1936-1942           000-1572         House, 2700 Ist Street, South         2700 S. Grant Street         1936-1942           000-1542         House, 2700 Inc Street, South         2700 S. Grant Street         1936-1942           000-1531         House, 2701 Ist Street, South         2700 S. Grant Street         1936-1942           000-1542         House, 2701 Inc Street, South         2700 S. Grant Street         1936-1942           000-1534         House, 2701 Inc Street, South         2701 S. Ist Street         1936-1942           000-1540         House, 2701 Inc Street, South         2701 S. June Street         1925-1936           000-1575         House, 2703 13th Street, South         2701 S. June Street         1936-1942 <td< td=""><td></td><td></td><td>2628 S. Fern Street</td><td>1936-1942</td></td<>			2628 S. Fern Street	1936-1942
000-1541         House, 2631 Grant Street, South         2631 Fort Scott Drive         1940           000-1555         House, 2633 Fort Scott Drive         2639 Fort Scott Drive         1940           000-1556         House, 2648 Fort Scott Drive         2639 Fort Scott Drive         1936-1942           000-1578         House, 2648 June Street, South         2648 S. June Street         1936-1942           000-1511         House, 2651 Fort Scott Drive         2651 Fort Scott Drive         1936-1942           000-1927         House, 2700 Ist Street, South         2700 S. Ist Street         1916-1930           001-1542         House, 2700 June Street, South         2700 S. June Street         1936-1942           000-1573         House, 2700 June Street, South         2700 S. June Street         1936-1942           000-1584         House, 2701 Ist Street, South         2700 S. June Street         1936-1942           000-1573         House, 2701 June Street, South         2701 S. June Street         1900-1915           000-1580         House, 2701 June Street, South         2701 S. June Street         1925-1935           000-1698         House, 2704 Joyce Street, South         2704 S. June Street         1936-1942           000-1699         House, 2705 Lang Street, South         2705 S. Lang Street         1925-1936			2630 Fort Scott Drive	1936-1942
1900-1555   House, 2633 Fort Scott Drive   2633 Fort Scott Drive   1940   1940   1956   1942   1936-1942   1936-1942   1936-1942   1936-1942   1936-1942   1936-1942   1936-1942   1936-1942   1936-1942   1936-1942   1936-1942   1936-1942   1936-1942   1936-1942   1936-1942   1936-1942   1936-1942   1936-1942   1936-1942   1936-1942   1936-1942   1936-1942   1936-1942   1936-1942   1936-1942   1936-1942   1936-1942   1936-1942   1936-1942   1936-1942   1936-1942   1936-1942   1936-1942   1936-1942   1936-1942   1936-1942   1936-1942   1936-1942   1936-1942   1936-1942   1936-1942   1936-1942   1936-1942   1936-1942   1936-1942   1936-1942   1936-1942   1936-1942   1936-1942   1936-1942   1936-1942   1936-1942   1936-1942   1936-1942   1936-1942   1936-1942   1936-1942   1936-1942   1936-1942   1936-1942   1936-1942   1936-1942   1936-1942   1936-1942   1936-1942   1936-1942   1936-1942   1936-1942   1936-1942   1936-1942   1936-1942   1936-1942   1936-1942   1936-1942   1936-1942   1936-1942   1936-1942   1936-1942   1936-1942   1936-1942   1936-1942   1936-1942   1936-1942   1936-1942   1936-1942   1936-1942   1936-1942   1936-1942   1936-1942   1936-1942   1936-1942   1936-1942   1936-1942   1936-1942   1936-1942   1936-1942   1936-1942   1936-1942   1936-1942   1936-1942   1936-1942   1936-1942   1936-1942   1936-1942   1936-1942   1936-1942   1936-1942   1936-1942   1936-1942   1936-1942   1936-1942   1936-1942   1936-1942   1936-1942   1936-1942   1936-1942   1936-1942   1936-1942   1936-1942   1936-1942   1936-1942   1936-1942   1936-1942   1936-1942   1936-1942   1936-1942   1936-1942   1936-1942   1936-1942   1936-1942   1936-1942   1936-1942   1936-1942   1936-1942   1936-1942   1936-1942   1936-1942   1936-1942   1936-1942   1936-1942   1936-1942   1936-1942   1936-1942   1936-1942   1936-1942   1936-1942   1936-1942   1936-1942   1936-1942   1936-1942   1936-1942   1936-1942   1936-1942   1936-1942   1936-1942   1936-1942   1936-1942   1936-1942   1936-1942   1936-1942   1936-1942   1936-1942   1936-			2631 S. Grant Street	1940
000-1553         House, 2649 Fort Scott Drive         2639 Fort Scott Drive         1936-1942           000-1578         House, 2648 June Street, South         2648 S. June Street         1936-1942           000-1578         House, 2651 Fort Scott Drive         2651 Fort Scott Drive         1936-1942           000-1527         House, 2700 Ist Street, South         2700 S. Ist Street         1936-1942           000-1542         House, 2700 Grant Street, South         2700 S. Ist Street         1936-1942           000-1573         House, 2700 June Street, South         2700 S. June Street         1936-1942           000-1934         House, 2701 Ist Street, South         2701 S. Ist Street         1900-1915           000-1930         House, 2701 June Street, South         2701 S. Ist Street         1925-1935           000-1950         House, 2704 Joyce Street, South         2701 S. June Street         1936-1942           000-1698         House, 2704 Joyce Street, South         2703 S. I3th Street         1936-1942           000-1695         House, 2705 Lang Street, South         2705 S. Jath Street         1936-1942           000-1696         House, 2706 Arlington Ridge Road,         2706 S. Arlington Ridge         1930-1935           000-1610         House, 2707 Inth Street, South         2707 S. Arlington Ridge         1930-1936     <			2633 Fort Scott Drive	1940
000-1556         House, 2645         Fort Scott Drive         1936-1942           000-1578         House, 2648         June Street, South         2648         S. June Street         1936-1942           000-1551         House, 2700         Ist Street         1936-1942           000-1542         House, 2700         Grant Street, South         2700         S. 1st Street         1936-1942           000-1573         House, 2700         June Street, South         2700         S. June Street         1936-1942           000-1934         House, 2701         1st Street, South         2701         S. 1st Street         1900-1915           000-1930         House, 2701         2701         South         2701         S. 2nd Street         1925-1935           000-1675         House, 2701         June Street, South         2701         S. June Street         1936-1942           000-1698         House, 2701         June Street, South         2703         S. Jath Street         1936-1942           000-1699         House, 2705         13th Street, South         2704         S. Jayce Street         1936-1942           000-1691         House, 2705         13th Street, South         2705         S. 13th Street         1925-1936           000-1610         House,			2639 Fort Scott Drive	1936-1942
000-1578         House, 2648 June Street, South         2648 S. June Street         1936-1942           000-1597         House, 2651 Fort Scott Drive         2651 Fort Scott Drive         1936-1942           000-1542         House, 2700 Grant Street, South         2700 S. Ist Street         1936-1942           000-1573         House, 2700 June Street, South         2700 S. Grant Street         1936-1942           000-1573         House, 2701 Ist Street, South         2701 S. 1st Street         1936-1942           000-1930         House, 2701 2nd Street, South         2701 S. 1st Street         1900-1915           000-1930         House, 2701 June Street, South         2701 S. June Street         1936-1942           000-1698         House, 2703 13th Street, South         2703 S. 13th Street         1936-1942           000-1698         House, 2704 Joyce Street, South         2703 S. 13th Street         1936-1942           000-1699         House, 2705 Lang Stmeet, South         2705 S. 13th Street         1936-1942           000-1610         House, 2706 Arlington Ridge Road,         2705 S. Lang Street         1925-1936           000-1610         House, 2707 Arlington Ridge Road,         2707 S. 11th Street         1925-1936           000-1610         House, 2707 June Street, South         2707 S. June Street         1930-1936		House, 2645 Fort Scott Orive	2645 Fort Scott Drive	
000-1551         House, 2651         Fort Scott Drive         2651         Fort Scott Drive         1936-1942           000-1927         House, 2700         Ist Street, South         2700         S. Ist Street         1915-1930           000-1573         House, 2700         June Street, South         2700         S. June Street         1936-1942           000-1934         House, 2701         Ist Street, South         2701         S. June Street         1936-1942           000-1930         House, 2701         Int Street, South         2701         S. 1st Street         1925-1935           000-1575         House, 2701         June Street, South         2701         S. June Street         1936-1942           000-1698         House, 2703         13th Street, South         2701         S. June Street         1936-1942           000-1699         House, 2705         13th Street, South         2704         S. June Street         1936-1942           000-1611         House, 2705         13th Street, South         2705         S. 13th Street         1925-1936           000-1619         House, 2705         13th Street, South         2705         S. Arlington Ridge         1930-1935           000-1619         House, 2707         June Street, South         2707         S			2648 S. June Street	
000-1927         House, 2700 Ist Street, South         2700         S. 1st Street         1915-1930           000-1542         House, 2700 Grant Street, South         2700         S. June Street         1936-1942           000-1934         House, 2701 1st Street, South         2701         S. 1st Street         1900-1915           000-1930         House, 2701 2nd Street, South         2701         S. 1st Street         1900-1915           000-1575         House, 2701 June Street, South         2701         S. June Street         1936-1942           000-1698         House, 2704         Joyce Street, South         2703         S. 13th Street         1936-1942           000-1699         House, 2704         Joyce Street, South         2705         S. 13th Street         1936-1942           000-1690         House, 2705         Lang Stweet, South         2705         S. 13th Street         1936-1942           000-1619         House, 2705         Lang Stweet, South         2705         S. 13th Street         1925-1936           000-1614         House, 2705         Lang Stweet, South         2705         S. Lang Street         1925-1936           000-1619         House, 2707         Arlington Ridge Road,         2707         S. Arlington Ridge         1925-1936           000			2651 Fort Scott Drive	
Non-1542   House, 2700 Grant Street, South 2700 S. Grant Street 1936-1942   1936-1942   1936-1942   1936-1942   1936-1942   1936-1942   1936-1942   1936-1942   1936-1942   1936-1942   1936-1942   1936-1942   1936-1942   1936-1942   1936-1942   1936-1942   1936-1942   1936-1942   1936-1942   1936-1942   1936-1942   1936-1942   1936-1942   1936-1942   1936-1942   1936-1942   1936-1942   1936-1942   1936-1942   1936-1942   1936-1942   1936-1942   1936-1942   1936-1942   1936-1942   1936-1942   1936-1942   1936-1942   1936-1942   1936-1942   1936-1942   1936-1942   1936-1942   1936-1942   1936-1942   1936-1942   1936-1942   1936-1942   1936-1942   1936-1942   1936-1942   1936-1942   1936-1942   1936-1942   1936-1942   1936-1942   1936-1942   1936-1942   1936-1942   1936-1942   1936-1942   1936-1942   1936-1942   1936-1942   1936-1942   1936-1942   1936-1942   1936-1942   1936-1942   1936-1942   1936-1942   1936-1942   1936-1942   1936-1942   1936-1942   1936-1942   1936-1942   1936-1942   1936-1942   1936-1942   1936-1942   1936-1942   1936-1942   1936-1942   1936-1942   1936-1942   1936-1942   1936-1942   1936-1942   1936-1942   1936-1942   1936-1942   1936-1942   1936-1942   1936-1942   1936-1942   1936-1942   1936-1942   1936-1942   1936-1942   1936-1942   1936-1942   1936-1942   1936-1942   1936-1942   1936-1942   1936-1942   1936-1942   1936-1942   1936-1942   1936-1942   1936-1942   1936-1942   1936-1942   1936-1942   1936-1942   1936-1942   1936-1942   1936-1942   1936-1942   1936-1942   1936-1942   1936-1942   1936-1942   1936-1942   1936-1942   1936-1942   1936-1942   1936-1942   1936-1942   1936-1942   1936-1942   1936-1942   1936-1942   1936-1942   1936-1942   1936-1942   1936-1942   1936-1942   1936-1942   1936-1942   1936-1942   1936-1942   1936-1942   1936-1942   1936-1942   1936-1942   1936-1942   1936-1942   1936-1942   1936-1942   1936-1942   1936-1942   1936-1942   1936-1942   1936-1942   1936-1942   1936-1942   1936-1942   1936-1942   1936-1942   1936-1942   1936-1942   1936-1942   1936-1942			2700 S. 1st Street	
000-1573         House, 2700 June Street, South         2700 S. June Street         1936-1942           000-1934         House, 2701 lst Street, South         2701 S. lst Street         1900-1915           000-1975         House, 2701 June Street, South         2701 S. June Street         1936-1942           000-1678         House, 2704 Joyce Street, South         2703 S. Jist Street         1936-1942           000-1698         House, 2704 Joyce Street, South         2704 S. Joyce Street         1936-1942           000-1699         House, 2705 lang Street, South         2705 S. lash Street         1936-1942           000-1611         House, 2706 Arlington Ridge Road, South         2705 S. Lang Street         1925-1936           000-1624         House, 2706 Arlington Ridge Road, South         2707 S. Lang Street         1920-1936           000-1619         House, 2707 Arlington Ridge Road, South         2707 S. Arlington Ridge         1920-1936           000-1619         House, 2707 June Street, South 2707 S. June Street         1930-1935           000-1580         House, 2708 Ist Street, South 2708 S. June Street         1931-1936           000-1617         House, 2708 Arlington Ridge Road, South 2708 S. Arlington Ridge         1925-1936           000-1617         House, 2708 June Street, South 2708 S. June Street 1936-1942           000-1600         <			2700 S. Grant Street	
Non-1934		House, 2700 June Street, South	2700 S. June Street	
Non-1930				
000-1575         House, 2701         June Street, South         2701         S. June Street         1936-1942           000-1698         House, 2704         Joyce Street, South         2704         S. Jath Street         1936-1942           000-1590         House, 2704         Joyce Street         1936-1942           000-1695         House, 2705         13th Street, South         2705         S. 13th Street         1925           000-1611         House, 2705         Lang Street, South         2705         S. Lang Street         1925-1936           000-1624         House, 2707         Lang Street, South         2706         S. Arlington Ridge         1930-1935           000-1679         House, 2707         11th Street, South         2707         S. 11th Street         1920-1936           000-1619         House, 2707         Arlington Ridge Road,         2707         S. Arlington Ridge         1925-1936           000-1580         House, 2707         June Street, South         2707         S. June Street         1930-1936           000-1929         House, 2708         Ist Street, South         2708         S. Arlington Ridge         1925-1936           000-1617         House, 2708         June Street, South         2708         S. June Street         1943 <td></td> <td></td> <td>2701 S. 2nd Street</td> <td>1925-1935</td>			2701 S. 2nd Street	1925-1935
None				1936-1942
Non-1590				1936-1942
000-1595         House, 2705 13th Street, South         2705 S. 13th Street         1925           000-1611         House, 2705 Lang Street, South         2705 S. Lang Street         1925-1936           000-1624         House, 2706 Arlington Ridge Road, South         2706 S. Arlington Ridge         1930-1935           000-1679         House, 2707 Ilth Street, South         2707 S. 1lth Street         1920-1936           000-1619         House, 2707 Arlington Ridge Road, South         2707 S. Arlington Ridge         1925-1936           000-1580         House, 2707 June Street, South         2707 S. June Street         1930-1936           000-1580         House, 2708 Ist Street, South         2708 S. 1st Street         1915-1930           000-1570         House, 2708 Arlington Ridge Road, South         2708 S. Arlington Ridge         1925-1936           000-1617         House, 2708 June Street, South Road         2708 S. June Street         1943           000-1600         House, 2709 Joyce Street, South 2709 S. Joyce Street         1936-1942           000-1614         House, 2709 Lang Street, South 2709 S. Lang Street         1936-1942           000-1622         House, 2710 Arlington Ridge Road, South Road         2710 S. Arlington Ridge         1930-1936           000-1620         House, 2712 June Street, South 2712 S. June Street         1936-1942			2704 S. Joyce Street	1936-1942
000-1611         House, 2705         Lang Street, South         2705         S. Lang Street         1925-1936           000-1624         House, 2706         Arlington Ridge Road,         2706         S. Arlington Ridge         1930-1935           000-1679         House, 2707         11th Street, South         2707         S. 11th Street         1920-1936           000-1619         House, 2707         Arlington Ridge Road,         2707         S. Arlington Ridge         1925-1936           000-1580         House, 2707         June Street, South         2707         S. June Street         1930-1936           000-1929         House, 2708         Ist Street, South         2708         S. 1st Street         1915-1930           000-1617         House, 2708         June Street, South         2708         S. Arlington Ridge         1925-1936           South         Road           000-1576         House, 2709         Joyce Street, South         2709         S. June Street         1936-1942           000-1614         House, 2709         Lang Street, South         2709         S. Lang Street         1936-1942           000-1620         House, 2712         Arlington Ridge Road,         2712         S. Arlington Ridge         1925-1935           000-1671 <td< td=""><td></td><td></td><td>2705 S. 13th Street</td><td></td></td<>			2705 S. 13th Street	
Non-1624			2705 S. Lang Street	
South   Continue   C			2706 S. Arlington Ridge	1930-1935
000-1619				
000-1619         House, 2707 Arlington Ridge Road, South         2707 Road         S. Arlington Ridge         1925-1936           000-1580         House, 2707 June Street, South         2707 S. June Street         1930-1936           000-1929         House, 2708 Ist Street, South         2708 S. 1st Street         1915-1930           000-1617         House, 2708 Arlington Ridge Road, South         2708 S. Arlington Ridge         1925-1936           000-1576         House, 2708 June Street, South         2708 S. June Street         1943           000-1600         House, 2709 Joyce Street, South         2709 S. Joyce Street         1936-1942           000-1614         House, 2709 Lang Street, South         2709 S. Lang Street         1936-1942           000-1622         House, 2710 Arlington Ridge Road, South         2710 S. Arlington Ridge         1930-1936           000-1620         House, 2712 Arlington Ridge Road, South South Road         2712 S. June Street         1936-1942           000-1571         House, 2712 June Street, South Arlington Ridge Road, South Road         2712 S. June Street         1936-1942           000-1615         House, 2721 Arlington Ridge Road, Road         2721 S. Arlington Ridge         1925-1936           000-1603         House, 2721 Lang Street, South Road         2721 S. Lang Street         1936-1942           000-1618	000-1679	House, 2707 11th Street, South	2707 S. 11th Street	
South   Continue   C	000-1619		2707 S. Arlington Ridge	1925-1936
000-1929         House, 2708 1st Street, South         2708 S. 1st Street         1915-1930           000-1617         House, 2708 Arlington Ridge Road,         2708 S. Arlington Ridge         1925-1936           000-1576         House, 2708 June Street, South         2708 S. June Street         1943           000-1600         House, 2709 Joyce Street, South         2709 S. Joyce Street         1936-1942           000-1614         House, 2709 Lang Street, South         2709 S. Lang Street         1936-1942           000-1622         House, 2710 Arlington Ridge Road,         2710 S. Arlington Ridge         1930-1936           South         Road           000-1620         House, 2712 Arlington Ridge Road,         2712 S. Arlington Ridge         1925-1935           South         Road           000-1599         House, 2714 Inge Street, South         2712 S. June Street         1936-1942           000-1615         House, 2721 Arlington Ridge Road,         2721 S. Arlington Ridge         1925-1936           South         Road         2721 S. Lang Street         1936-1942           000-1618         House, 2721 Lang Street, South         2721 S. Lang Street         1936-1942           000-1618         House, 2722 Arlington Ridge Road,         2722 S. Arlington Ridge         1925-1935				
000-1929         House, 2708 1st Street, South 000-1617         2708 S. 1st Street 1915-1930 1925-1936 South Road         1925-1936 South Road           000-1576         House, 2708 June Street, South 2708 S. June Street 1943 000-1600 House, 2709 Joyce Street, South 2709 S. Joyce Street 1936-1942 000-1614 House, 2709 Lang Street, South 2709 S. Lang Street 1936-1942 000-1622 House, 2710 Arlington Ridge Road, 2710 S. Arlington Ridge 1930-1936 South Road 1930-1936 South 1930-1936 South 1930-1936 South 1930-1936 Road 1930-1935 Nouth 1930-1936 Nouth 1930-1930 Nouth 19	000-1580	House, 2707 June Street, South		
000-1617         House, 2708 Arlington Ridge Road, South         2708 S. Arlington Ridge Road         1925-1936           000-1576         House, 2708 June Street, South         2708 S. June Street         1943           000-1600         House, 2709 Joyce Street, South         2709 S. Joyce Street         1936-1942           000-1614         House, 2709 Lang Street, South         2709 S. Lang Street         1936-1942           000-1622         House, 2710 Arlington Ridge Road, South         2710 S. Arlington Ridge Road         1930-1936           South         Road         2712 S. Arlington Ridge Road         1925-1935           South         Road         2712 S. June Street         1936-1942           000-1571         House, 2712 June Street, South         2712 S. June Street         1936-1942           000-1599         House, 2714 Inge Street, South         2714 S. Inge Street         1936-1942           000-1615         House, 2721 Arlington Ridge Road,         2721 S. Arlington Ridge         1925-1936           South         Road         2721 S. Lang Street         1936-1942           000-1603         House, 2721 Lang Street, South         2721 S. Lang Street         1936-1942           000-1618         House, 2722 Arlington Ridge Road,         2722 S. Arlington Ridge         1925-1935			2708 S. 1st Street	
South   Road   2708   S. June Street   1943   1945   1945   1945   1945   1945   1945   1945   1945   1945   1945   1945   1945   1945   1945   1945   1945   1945   1945   1945   1945   1945   1945   1945   1945   1945   1945   1945   1945   1945   1945   1945   1945   1945   1945   1945   1945   1945   1945   1945   1945   1945   1945   1945   1945   1945   1945   1945   1945   1945   1945   1945   1945   1945   1945   1945   1945   1945   1945   1945   1945   1945   1945   1945   1945   1945   1945   1945   1945   1945   1945   1945   1945   1945   1945   1945   1945   1945   1945   1945   1945   1945   1945   1945   1945   1945   1945   1945   1945   1945   1945   1945   1945   1945   1945   1945   1945   1945   1945   1945   1945   1945   1945   1945   1945   1945   1945   1945   1945   1945   1945   1945   1945   1945   1945   1945   1945   1945   1945   1945   1945   1945   1945   1945   1945   1945   1945   1945   1945   1945   1945   1945   1945   1945   1945   1945   1945   1945   1945   1945   1945   1945   1945   1945   1945   1945   1945   1945   1945   1945   1945   1945   1945   1945   1945   1945   1945   1945   1945   1945   1945   1945   1945   1945   1945   1945   1945   1945   1945   1945   1945   1945   1945   1945   1945   1945   1945   1945   1945   1945   1945   1945   1945   1945   1945   1945   1945   1945   1945   1945   1945   1945   1945   1945   1945   1945   1945   1945   1945   1945   1945   1945   1945   1945   1945   1945   1945   1945   1945   1945   1945   1945   1945   1945   1945   1945   1945   1945   1945   1945   1945   1945   1945   1945   1945   1945   1945   1945   1945   1945   1945   1945   1945   1945   1945   1945   1945   1945   1945   1945   1945   1945   1945   1945   1945   1945   1945   1945   1945   1945   1945   1945   1945   1945   1945   1945   1945   1945   1945   1945   1945   1945   1945   1945   1945   1945   1945   1945   1945   1945   1945   1945   1945   1945   1945   1945   1945   1945   1945   1945   1945   1945   1945   1945   1945   1945   194		House, 2708 Arlington Ridge Road,		1925-1936
000-1600         House, 2709 Joyce Street, South         2709 S. Joyce Street         1936-1942           000-1614         House, 2709 Lang Street, South         2709 S. Lang Street         1936-1942           000-1622         House, 2710 Arlington Ridge Road,         2710 S. Arlington Ridge         1930-1936           South         Road         1925-1935           000-1620         House, 2712 Arlington Ridge Road,         2712 S. Arlington Ridge         1925-1935           South         Road         2712 S. June Street         1936-1942           000-1571         House, 2712 June Street, South         2714 S. Inge Street         1936-1942           000-1599         House, 2714 Inge Street, South         2714 S. Inge Street         1936-1942           000-1615         House, 2721 Arlington Ridge Road,         2721 S. Arlington Ridge         1925-1936           South         Road           000-1603         House, 2721 Lang Street, South         2721 S. Lang Street         1936-1942           000-1618         House, 2722 Arlington Ridge Road,         2721 S. Arlington Ridge         1936-1942           000-1618         House, 2722 Arlington Ridge Road,         2722 S. Arlington Ridge         1936-1942		South	Road	
000-1600         House, 2709 Joyce Street, South         2709 S. Joyce Street         1936-1942           000-1614         House, 2709 Lang Street, South         2709 S. Lang Street         1936-1942           000-1622         House, 2710 Arlington Ridge Road,         2710 S. Arlington Ridge         1930-1936           South         Road         2712 S. Arlington Ridge         1925-1935           000-1620         House, 2712 Arlington Ridge Road,         2712 S. June Street         1936-1942           000-1571         House, 2712 June Street, South         2712 S. June Street         1936-1942           000-1599         House, 2714 Inge Street, South         2714 S. Inge Street         1936-1942           000-1615         House, 2721 Arlington Ridge Road,         2721 S. Arlington Ridge         1925-1936           South         Road           000-1603         House, 2721 Lang Street, South         2721 S. Lang Street         1936-1942           000-1618         House, 2722 Arlington Ridge Road,         2721 S. Lang Street         1936-1942           000-1618         House, 2722 Arlington Ridge Road,         2722 S. Arlington Ridge         1925-1935	000-1576	House, 2708 June Street, South	2708 S. June Street	
000-1614       House, 2709 Lang Street, South       2709 S. Lang Street       1936-1942         000-1622       House, 2710 Arlington Ridge Road,       2710 S. Arlington Ridge       1930-1936         South       Road         000-1620       House, 2712 Arlington Ridge Road,       2712 S. Arlington Ridge       1925-1935         South       Road         000-1571       House, 2712 June Street, South       2712 S. June Street       1936-1942         000-1599       House, 2714 Inge Street, South       2714 S. Inge Street       1936-1942         000-1615       House, 2721 Arlington Ridge Road,       2721 S. Arlington Ridge       1925-1936         South       Road         000-1603       House, 2721 Lang Street, South       2721 S. Lang Street       1936-1942         000-1618       House, 2722 Arlington Ridge Road,       2722 S. Arlington Ridge       1925-1935			2709 S. Joyce Street	
000-1622         House, 2710 Arlington Ridge Road, South         2710 S. Arlington Ridge Road         1930-1936 Road           000-1620         House, 2712 Arlington Ridge Road, South         2712 S. Arlington Ridge Road         1925-1935 Road           000-1571         House, 2712 June Street, South 2712 S. June Street         1936-1942 Properties           000-1599         House, 2714 Inge Street, South 2714 S. Inge Street         1936-1942 Properties           000-1615         House, 2721 Arlington Ridge Road, South Road         2721 S. Arlington Ridge Road         1925-1936 Properties           000-1603         House, 2721 Lang Street, South Road         2721 S. Lang Street         1936-1942 Properties           000-1618         House, 2722 Arlington Ridge Road, 2722 S. Arlington Ridge         2722 S. Arlington Ridge			2709 S. Lang Street	
South         Road           000-1620         House, 2712 Arlington Ridge Road,         2712 S. Arlington Ridge         1925-1935           South         Road           000-1571         House, 2712 June Street, South         2712 S. June Street         1936-1942           000-1599         House, 2714 Inge Street, South         2714 S. Inge Street         1936-1942           000-1615         House, 2721 Arlington Ridge Road,         2721 S. Arlington Ridge         1925-1936           South         Road           000-1603         House, 2721 Lang Street, South         2721 S. Lang Street         1936-1942           000-1618         House, 2722 Arlington Ridge Road,         2722 S. Arlington Ridge         1925-1935			2710 S. Arlington Ridge	1930-1936
South Road  000-1571 House, 2712 June Street, South 2712 S. June Street 1936-1942  000-1599 House, 2714 Inge Street, South 2714 S. Inge Street 1936-1942  000-1615 House, 2721 Arlington Ridge Road, 2721 S. Arlington Ridge 1925-1936  South Road  000-1603 House, 2721 Lang Street, South 2721 S. Lang Street 1936-1942  000-1618 House, 2722 Arlington Ridge Road, 2722 S. Arlington Ridge 1925-1935				
South Road 000-1571 House, 2712 June Street, South 2712 S. June Street 1936-1942 000-1599 House, 2714 Inge Street, South 2714 S. Inge Street 1936-1942 000-1615 House, 2721 Arlington Ridge Road, 2721 S. Arlington Ridge 1925-1936 South Road 000-1603 House, 2721 Lang Street, South 2721 S. Lang Street 1936-1942 000-1618 House, 2722 Arlington Ridge Road, 2722 S. Arlington Ridge 1925-1935	000-1620	House, 2712 Arlington Ridge Road,	2712 S. Arlington Ridge	1925-1935
000-1599         House, 2714 Inge Street, South 000-1615         2714 S. Inge Street 1936-1942 1925-1936           South 000-1603         Road 1936-1942 1925-1936 1925-1936           House, 2721 Lang Street, South 000-1618         2721 S. Lang Street 1936-1942 1936-1942 1925-1935           House, 2722 Arlington Ridge Road, 1925-1935         2722 S. Arlington Ridge 1925-1935		South		,,,,, ,,,,
000-1599       House, 2714 Inge Street, South       2714 S. Inge Street       1936-1942         000-1615       House, 2721 Arlington Ridge Road,       2721 S. Arlington Ridge       1925-1936         South       Road         000-1603       House, 2721 Lang Street, South       2721 S. Lang Street       1936-1942         000-1618       House, 2722 Arlington Ridge Road,       2722 S. Arlington Ridge       1925-1935	000-1571			
South Road  000-1603 House, 2721 Lang Street, South 2721 S. Lang Street 1936-1942  000-1618 House, 2722 Arlington Ridge Road, 2722 S. Arlington Ridge 1925-1935	000-1599			
000-1603       House, 2721 Lang Street, South       2721 S. Lang Street       1936-1942         000-1618       House, 2722 Arlington Ridge Road,       2722 S. Arlington Ridge       1925-1935	000-1615			1252-1330
000-1608 House, 2722 Arlington Ridge Road, 2722 S. Arlington Ridge 1925-1935				1070 1080
000-1618 House, 2722 Arlington Ridge Road, 2722 S. Arlington Ridge 1925-1935	000-1603			
South • Road	000-1618			1252-1232
		South .	коас	

VOHR ID #	PROPERTY NAME	ADDRESS	DATE
000-1613	House, 2724 Arlington Ridge Road, South	2724 S. Arlington Ridge Road	1925-1936
000-1616	House, 2728 Arlington Ridge Road,	2728 S. Arlington Ridge Road	1925-1935
000-1905	House, 2800 2nd Street, South	2800 S. 2nd Street	1920-1935
000-1605	House, 2800 Arlington Ridge Road, South	2800 S. Arlington Ridge Road	1925-1936
000-1692	House, 2803 12th Street, South	2803 S. 12th Street	1905-1920
000-2222	House, 2804 16th Street, South	2804 S. 16th Street	1920-1930
000-2020	House, 2804 Arlington Ridge Road, South	<b>2804</b> S. Arlington Ridge Road	1936-1942
000-1587	House, 2804 Joyce Street, South	2804 S. Joyce Street	1936-1942
000-1921	House, 2805 2nd Street, South	2805 S. 2nd Street	1915-1930
000-1595	House, 2805 Joyce Street, South	2805 S. Joyce Street	1936-1942
000-2026	House, 2807 Arlington Ridge Road, South	2807 S. Arlington Ridge Road	1936-1942
000-1928	House, 2808 2nd Street, South	2808 S. 2nd Street	1900-1915
000-1910	House, 2808 5th Street, South	2808 S. 5th Street	1905-1906
000-1623	House, 2808 Ives Street, South	2808 S. Ives Street	1936-1942
000-1592	House, 2808 Joyce Street, South	2808 S. Joyce Street	1936-1942 1936-1942
000-1598 000-2013	House, 2809 Joyce Street, South House, 2810 Arlington Ridge Road,	2809 S. Joyce Street 2810 S. Arlington Ridge	
000-5013	South •	Road	1330-1346
000-1691	House, 2811 12th Street, South	28]] S. 12th Street	1905
000-1606	House, 2811 Arlington Ridge Road,	2811 S. Arlington Ridge	1936-1942
*** ***	South	Road	3000 30X0
000-1589	House, 2812 Joyce Street, South	2812 S. Joyce Street	1936-1942 1895-1910
000-1919 000-2022	House, 2813 2nd Street, South	2813 S. 2nd Street 2814 S. Arlington Ridge	1936-1942
000-2022	House, 2814 Arlington Ridge Road, South	Road	1370-1346
000-1346	House, 2815 Arlington Ridge Road, South	2815 S. Arlington Ridge Road	1936-1942
000-1625	House, 2815 Ives Street, South	2815 S. Ives Street	1936-1942
000-1591	House, 2816 Joyce Street, South	2816 S. Joyce Street	1936-1942
000-2015	House, 2818 Arlington Ridge Road, South	2818 S. Arlington Ridge Road	1936-1942
000-1604	House, 2819 Arlington Ridge Road, South	2819 S. Arlington Ridge Road	1936-1942
000-1594	House, 2820 Joyce Street, South	2820 S. Joyce Street	1936-1942
000-2024	House, 2822 Arlington Ridge Road,	2822 S. Arlington Ridge	1936-1942
*** ****	South	Road	1000
000-1694	House, 2823 13th Street, South	2823 S. 13th Street	1929
000-1596	House, 2823 Joyce Street, South	2823 S. Joyce Street 2824 S. Joyce Street	1936-1942 1936-1942
000-1593 000-2230	House, 2824 Joyce Street, South House, 2900 17th Street, South	2024 3. doyce street 2900 S. 17th Street	1905-1920
000-2250	House, 2909 2nd Street, South	2909 S. 2nd Street	1920-1936
000-2209	House, 2910 16th Street, South	2910 S. 16th Street	1915-1930
000-2220	House, 2912 16th Street, South	2912 S. 16th Street	1925-1935
000-1979	House, 2915 6th Street, South	2915 S. 6th Street	1920-1935
000-1987	House, 2915 7th Street, South	2915 S. 7th Street	1947-1950
000-2217	House, 2918 17th Street, South	2918 S. 17th Street	1915-1930
000-1986	House, 2919 6th Street, South	2919 S. 6th Street	1920-1930
000-1902 000-1890	House, 300 Edgewood Street, South House, 300 Wayne Street, South	300 S. Edgewood Street 300 S. Wayne Street	1925-1935 1895-1910
000-1030	manne, and making detable dans	was an united appears	***** ****

VOHR ID #	PROPERTY NAME	ADDRES		DATE
000-1988	House, 3000 6th Street, South	3000	S. 6th Street	1935
000-1900	House, 3001 2nd Street, South	3001	S. 2nd Street	1920-1936
000-1944	House, 3004 6th Street, South	3004	S. 2nd Street S. 6th Street	1935
000-1304	House, 3007 12th Street, South	3007	S. 12th Street	1895-1910
000-1977	House, 3007 6th Street, South	3007	S. 6th Street	1920-1935
000-1718	House, 3008 12th Street, South	3008	S. 12th Street	1915-1925
000-1718	House, 301 Adams Street, South	301	S. Adams Street	1910-1925
000-1720	House, 3011 13th Street, South	3011	S. 13th Street	1900-1915
000-1716	House, 3014 12th Street, South	3014	S. 12th Street	1895-1905
000-1715	House, 3017 12th Street, South	3017	S. 12th Street	1916-1917
000-1952	House, 3017 2nd Street, South	3017	S. 2nd Street	1915-1930
000-1713	House, 3018 12th Street, South	3018	S. 12th Street	1895-1910
000-1891	House, 302 Barton Street, South	302	S. Barton Street	1920-1935
000-1901	House, 302 Cleveland Street, South	302	S. Cleveland Street	1915-1930
000-1909	House, 302 Edgewood Street, South	302	S. Edgewood Street	1890-1905
000-1961	House, 302 Highland Street, South	302	S. Highland Street	1920-1935
000-1912	House, 302 Wayne Street, South	302	S. Wayne Street	1890-1905
000-1965	House, 3024 2nd Street, South	3024	S. 2nd Street	1920-1935
000-1924	House, 303 Barton Street, South	303	S. Barton Street	1920-1930
000-1963	House, 303 Highland Street, South	303	S. Highland Street	1920-1935 1920-1936
000-2141	House, 303 Illinois Street, South	303	S. Illinois Street	1930-1935
000-1970	House, 304 Highland Street, South	304	S. Highland Street	1930-1935
000-1895	House, 305 Barton Street, South	305	S. Barton Street S. 7th Street	1920-1936
000-2061	House, 3057 7th Street, South	3057	S. Barton Street	1921-1925
000-1920	House, 306 Barton Street, South	306	S. Adams Street	1885-1900
000-1885	House, 307 Adams Street, South	307 308	S. Cleveland Street	
000-1896	House, 308 Cleveland Street, South	308 309	S. Highland Street	
000-1967	House, 309 Highland Street, South	310	S. 4th Street	1912-1921
000-2147	House, 310 4th Street, South	310A	S. 4th Street	2000 1000
	House, 310A-B 4th Street, South	3108	S. 4th Street	
AAA 18A3	House, 310 Barton Street, South	310	S. Barton Street	1920-1935
000-1893	House, 3100 l7th Street, South	3100	S. 17th Street	1920-1930
000-2228	House, 3100 Arlington Boulevard	3100	Arlington Boulevard	1920-1930
000-1966 000-1601	House, 3101 Glebe Road, South	3101	C Claha Bhad	1936-1942
000-1001	House, 3102 2nd Street, South	3102	S. 2nd Street	1910-1925
000-1958	House, 3103 2nd Street, South	3103	S. 2nd Street	1910-1925
000-1968	House, 3107 2nd Street, South	3107	S. 2nd Street	1920-1930
000-2032	House, 311 Fillmore Street, South	311		1895-1910
000-1631	House, 3111 Grove Street, South	3111	S. Grove Street	1936-1942
000-2215	House, 3112 17th Street, South	3112	S. 17th Street	1905-1920
000-1638	House, 3113 Grove Street, South		S. Grove Street	1936-1942
000-1717	House, 3115 13th Street, South	3115	S. 13th Street	1920
000-1989	House, 3115 7th Street, South	3115	S. 7th Street	1936-1942
000-1726	House, 3117 12th Street, South	3117	S. 12th Street	1930-1936
000-1991	House, 3119 7th Street, South	3119	S. 7th Street	1936-1942
000-2226	House, 3120 17th Street, South		S. 17th Street	1920-1930
000-1722	House, 3121 13th Street, South	3121	S. 13th Street	1920-1930
000-2000	House, 3123 7th Street, South	3123	S. 7th Street	1936-1942
000-2213	House, 3126 17th Street, South	3126	S. 17th Street	1920-1936
000-1719	House, 3127 13th Street, South	3127	S. 13th Street	1910-1925 1936-1942
000-1626	House, 3127 Glebe Road, South	3127	S. Glebe Road	1922
000-2224	House, 3134 17th Street, South	3134	S. 17th Street	1920-1936
000-2211	House, 3136 17th Street, South	3136	S. 17th Street	1260-1200

VDHR ID # PROPERTY NAME	<b>**</b>
000-1628         House, 3141 Glebe Road, South         3141 S. Glebe Road         1935-1942           000-1880         House, 315 Adams Street, South         315 S. Adams Street         1900-1915           000-1922         House, 316 Barton Street, South         316 S. Barton Street         1925           000-1875         House, 319 Adams Street, South         319 S. Adams Street         1890-1905           000-1630         House, 3207 Glebe Road, South         3207 S. Glebe Road         1936-1942           000-1993         House, 3211 7th Street, South         3211 S. 7th Street         1915-1930           000-1627         House, 3211 Glebe Road, South         3211 S. Glebe Road         1936-1942           000-2002         House, 3215 Glebe Road, South         3215 S. 7th Street         1920-1935           000-1632         House, 3215 Glebe Road, South         3215 S. Glebe Road         1936-1942           000-1873         House, 322 Adams Street, South         322 S. Adams Street         1915-1930           000-1727         House, 3233 13th Street, South         3233 S. 13th Street         1925-1936           000-2111         House, 3409 9th Street, South         3409 S. 9th Street         1920-1935           000-2199         House, 3416 9th Street, South         3416 S. 9th Street         1920-1930           0	12
000-1880         House, 315 Adams Street, South         316 S. Adams Street         1900-1915           000-1922         House, 316 Barton Street, South         316 S. Barton Street         1925           000-1875         House, 319 Adams Street, South         319 S. Adams Street         1890-1905           000-1630         House, 3207 Glebe Road, South         3207 S. Glebe Road         1936-1942           000-1993         House, 3211 7th Street, South         3211 S. 7th Street         1915-1930           000-1627         House, 3211 Glebe Road, South         3211 S. Glebe Road         1936-1942           000-2002         House, 3215 Glebe Road, South         3215 S. Glebe Road         1936-1942           000-1632         House, 3215 Glebe Road, South         3215 S. Glebe Road         1936-1942           000-1873         House, 322 Adams Street, South         322 S. Adams Street         1915-1930           000-1725         House, 3233 13th Street, South         3233 S. 13th Street         1925-1936           000-2111         House, 3409 9th Street, South         3409 S. 9th Street         1920-1935           000-1999         House, 3414 8th Street, South         3414 S. 8th Street         1920-1936           000-2091         House, 3417 9th Street, South         3416 S. 9th Street         1920-1930	}Z
000-1922       House, 316 Barton Street, South       316       S. Barton Street       1925         000-1875       House, 319 Adams Street, South       319       S. Adams Street       1890-1905         000-1630       House, 3207 Glebe Road, South       3207       S. Glebe Road       1936-1942         000-1993       House, 3211 7th Street, South       3211       S. Glebe Road       1936-1942         000-2002       House, 3215 7th Street, South       3215       S. 7th Street       1920-1935         000-1632       House, 3215 Glebe Road, South       3215       S. Glebe Road       1936-1942         000-1873       House, 322 Adams Street, South       322       S. Adams Street       1915-1930         000-1725       House, 3233 13th Street, South       3233       S. 13th Street       1925-1936         000-1727       House, 3235 13th Street, South       3235       S. 13th Street       1925-1936         000-2111       House, 3414 8th Street, South       3409       S. 9th Street       1920-1935         000-218       House, 3416 9th Street, South       3416       S. 9th Street       1920-1930         000-2091       House, 3417 9th Street, South       3417       S. 9th Street       1920-1930	(3
000-1875       House, 319 Adams Street, South       319 S. Adams Street       1090-1905         000-1630       House, 3207 Glebe Road, South       3207 S. Glebe Road       1936-1942         000-1993       House, 3211 7th Street, South       3211 S. 7th Street       1915-1930         000-1627       House, 3211 Glebe Road, South       3211 S. Glebe Road       1936-1942         000-2002       House, 3215 Glebe Road, South       3215 S. 7th Street       1920-1935         000-1632       House, 3215 Glebe Road, South       3215 S. Glebe Road       1936-1942         000-1873       House, 322 Adams Street, South       322 S. Adams Street       1915-1930         000-1725       House, 3233 13th Street, South       3233 S. 13th Street       1925-1936         000-1727       House, 3235 13th Street, South       3235 S. 13th Street       1925-1936         000-2111       House, 3409 9th Street, South       3409 S. 9th Street       1920-1936         000-1999       House, 3414 8th Street, South       3414 S. 8th Street       1920-1935         000-2118       House, 3416 9th Street, South       3416 S. 9th Street       1920-1930         000-2091       House, 3417 9th Street, South       3417 S. 9th Street       1920-1930	35
000-1630         House, 3207         Grebe Road, South         3207         3. Grebe Road         1930-1942           000-1627         House, 3211 Glebe Road, South         3211 S. Glebe Road         1936-1942           000-2002         House, 3215 7th Street, South         3215 S. 7th Street         1920-1935           000-1632         House, 3215 Glebe Road, South         3215 S. Glebe Road         1936-1942           000-1873         House, 322 Adams Street, South         322 S. Adams Street         1915-1930           000-1725         House, 3233 13th Street, South         3233 S. 13th Street         1925-1936           000-1727         House, 3235 13th Street, South         3235 S. 13th Street         1925-1936           000-2111         House, 3409 9th Street, South         3409 S. 9th Street         1920-1936           000-1999         House, 3414 8th Street, South         3414 S. 8th Street         1920-1935           000-2118         House, 3416 9th Street, South         3416 S. 9th Street         1920-1930           000-2091         House, 3417 9th Street, South         3417 S. 9th Street         1920-1930	33 82
000-1933         House, 3211 Glebe Road, South         3211 S. Glebe Road         1936-1942           000-2002         House, 3215 7th Street, South         3215 S. 7th Street         1920-1935           000-1632         House, 3215 Glebe Road, South         3215 S. Glebe Road         1936-1942           000-1873         House, 322 Adams Street, South         322 S. Adams Street         1915-1930           000-1725         House, 3233 13th Street, South         3233 S. 13th Street         1925-1936           000-1727         House, 3235 13th Street, South         3235 S. 13th Street         1925-1936           000-2111         House, 3409 9th Street, South         3409 S. 9th Street         1920-1936           000-1999         House, 3414 8th Street, South         3414 S. 8th Street         1920-1935           000-2118         House, 3416 9th Street, South         3416 S. 9th Street         1920-1930           000-2091         House, 3417 9th Street, South         3417 S. 9th Street         1920-1930	30 30
000-2002       House, 3215 7th Street, South       3215 S. 7th Street       1920-1935         000-1632       House, 3215 Glebe Road, South       3215 S. Glebe Road       1936-1942         000-1873       House, 322 Adams Street, South       322 S. Adams Street       1915-1930         000-1725       House, 3233 13th Street, South       3233 S. 13th Street       1925-1936         000-1727       House, 3235 13th Street, South       3235 S. 13th Street       1925-1936         000-2111       House, 3409 9th Street, South       3409 S. 9th Street       1920-1936         000-1999       House, 3414 8th Street, South       3414 S. 8th Street       1920-1935         000-2118       House, 3416 9th Street, South       3416 S. 9th Street       1920-1930         000-2091       House, 3417 9th Street, South       3417 S. 9th Street       1920-1930	42 42
000-1632       House, 3215 Glebe Road, South       3215 S. Glebe Road       1936-1942         000-1873       House, 322 Adams Street, South       322 S. Adams Street       1915-1930         000-1725       House, 3233 13th Street, South       3233 S. 13th Street       1925-1936         000-1727       House, 3235 13th Street, South       3235 S. 13th Street       1925-1936         000-2111       House, 3409 9th Street, South       3409 S. 9th Street       1920-1936         000-1999       House, 3414 8th Street, South       3414 S. 8th Street       1920-1935         000-2118       House, 3416 9th Street, South       3416 S. 9th Street       1920-1930         000-2091       House, 3417 9th Street, South       3417 S. 9th Street       1920-1930	35
000-1873       House, 322 Adams Street, South       322 S. Adams Street       1915-1930         000-1725       House, 3233 13th Street, South       3233 S. 13th Street       1925-1936         000-1727       House, 3235 13th Street, South       3235 S. 13th Street       1925-1936         000-2111       House, 3409 9th Street, South       3409 S. 9th Street       1920-1936         000-1999       House, 3414 8th Street, South       3414 S. 8th Street       1920-1935         000-2118       House, 3416 9th Street, South       3416 S. 9th Street       1920-1930         000-2091       House, 3417 9th Street, South       3417 S. 9th Street       1920-1930	42
000-1725       House, 3233 l3th Street, South       3233 S. 13th Street       1925-1936         000-1727       House, 3235 l3th Street, South       3235 S. 13th Street       1925-1936         000-2111       House, 3409 9th Street, South       3409 S. 9th Street       1920-1936         000-1999       House, 3414 8th Street, South       3414 S. 8th Street       1920-1935         000-2118       House, 3416 9th Street, South       3416 S. 9th Street       1920-1930         000-2091       House, 3417 9th Street, South       3417 S. 9th Street       1920-1930	30
000-1727       House, 3235 13th Street, South       3235 S. 13th Street       1925-1936         000-2111       House, 3409 9th Street, South       3409 S. 9th Street       1920-1936         000-1999       House, 3414 8th Street, South       3414 S. 8th Street       1920-1935         000-2118       House, 3416 9th Street, South       3416 S. 9th Street       1920-1930         000-2091       House, 3417 9th Street, South       3417 S. 9th Street       1920-1930	36
000-2111       House, 3409 9th Street, South       3409 S. 9th Street       1920-1936         000-1999       House, 3414 8th Street, South       3414 S. 8th Street       1920-1935         000-2118       House, 3416 9th Street, South       3416 S. 9th Street       1920-1930         000-2091       House, 3417 9th Street, South       3417 S. 9th Street       1920-1930	36
000-1999       House, 3414 8th Street, South       3414 S. 8th Street       1920-1935         000-2118       House, 3416 9th Street, South       3416 S. 9th Street       1920-1930         000-2091       House, 3417 9th Street, South       3417 S. 9th Street       1920-1930	36
000-2118 House, 3416 9th Street, South 3416 5. 9th Street 1920-1930 000-2091 House, 3417 9th Street, South 3417 5. 9th Street 1920-1930	dt or
000-2091 House, 341/ 9th Street, South 341/ 5. 9th Street 1920-1930	3V 20
- AAA AAAA	20 20
000-2001 House, 3418 8th Street, South 3418 S. 8th Street 1920-1935	າມ າຂ
000-2059 House, 3423 7th Street, South 3423 S. 7th Street 1920-1935 000-2011 House, 3424 9th Street, South 3424 S. 9th Street 1920-1935	35 35
000-2011 House, 3424 5th Street, South 3500 S. 16th Street 1920-1935	35
000-1729 House, 3501 13th Street, South 3501 S. 13th Street 1910-1925	25 25
000-2031 House, 3501 7th Street, South 3501 S. 7th Street 1920-1936	36
000-1732 House, 3502 13th Street, South 3502 S. 13th Street 1930-1936	36
000-2113 House, 3503 9th Street, South 3503 S. 9th Street 1920-1936	36
000-2075 House, 3504 6th Street, South 3504 S. 6th Street 1925-1936	36
000-1755 House, 3506 16th Street, South 3506 S. 16th Street 1918	
000-1756 House, 3507 16th Street, South 3507 S. 16th Street 1920-1930	30
000-2014 House, 3507 8th Street, South 3507 S. 8th Street 1920-1930	3U
000-2010 House, 3508 8th Street, South 3508 S. 8th Street 1930-1936	30 30
000-2108 House, 3508 9th Street, South 3508 S. 9th Street 1920-1930	3 E 30
000-1731 House, 3510 13th Street, South 3510 S. 13th Street 1920-1935	วก วก
000-1758 House, 3511 16th Street, South 3511 S. 16th Street 1920-1930 000-2033 House, 3511 7th Street, South 3511 S. 7th Street 1920-1936	36
000-2016 House, 3511 8th Street, South 3511 S. 8th Street 1936-1942	42
000-2012 House, 3512 8th Street, South 3512 S. 8th Street 1930	
000-2005 House, 3513 8th Street, South 3513 S. 8th Street 1920-1935	35
000-2071 House, 3514 7th Street, South 3514 S. 7th Street 1925-1936	36
000-2093 House, 3515 9th Street, South 3515 S. 9th Street 1920-1930	30
000-1762 House, 3516 16th Street, South 3516 S. 16th Street 1930-1936	36
000-2073 House, 3516 6th Street, South 3516 S. 6th Street 1920-1936	36
000-2115 House, 3516 9th Street, South 3516 5. 9th Street 1910-1925	23
000-2027 House, 3516 Arlington Boulevard 3516 Arlington Boulevard 1935-1940	
000-1760 House, 3517 16th Street, South 3517 S. 16th Street 1920-1930	
000-2077 House, 3517 8th Street, South 3517 S. 8th Street 1920-1936 000-2095 House, 3517 9th Street, South 3517 S. 9th Street 1920-1930	
*** **** (/****) **** (****) *****	
000-2127       House, 3518 8th Street, South       3518 S. 8th Street       1936-1937         000-2048       House, 3519 7th Street, South       3519 S. 7th Street       1932	~ ·
000-2048 House, 3520 9th Street, South 3520 S. 9th Street 1925-1935	35
000-2038 House, 3520 Arlington Boulevard 3520 Arlington Boulevard 1935-1940	
000-2035 House, 3523 7th Street, South 3523 S. 7th Street 1920-1936	
000-2069 House, 3524 7th Street, South 3524 S. 7th Street 1925	
000-2036 House, 3524 Arlington Boulevard 3524 Arlington Boulevard 1935-1940	40
000-1770 House, 3525 17th Street, South 3525 S. 17th Street 1927	

	PROPERTY NAME	ADDRESS	DATE
000-2056	House, 3526 7th Street, South House, 3527 6th Street, South House, 3528 6th Street, South House, 3530 18th Street, South House, 3530 22nd Street, South House, 3531 7th Street, South House, 3532 16th Street, South House, 3535 16th Street, South House, 3538 18th Street, South	3526 S. 7th Street	1920-1935
000-2060	House, 3527 6th Street, South	3527 S. 6th Street	1920-1930
000-2043	House, 3528 6th Street, South	3528 S. 6th Street	1920-1936
000-1835	House, 3530 18th Street, South	3530 S. 18th Street	1915-1930
000-2029	House, 3530 22nd Street, South	3530 S. 22nd Street	1915-1930
000-2063	House, 3531 7th Street, South	3531 S. 7th Street	1920-1936
000-1764	House, 3532 16th Street, South	3532 S. 16th Street	1920-1935
000-1759	House, 3535 16th Street, South	3535 S. 16th Street	1885-1900
000-1833	House, 3538 18th Street, South	<b>3</b> 538 S. 18th Street	1900-1915
000-2062	House, 3600 8th Street, South	3600 S. 8th Street	1920-1930
000-2025	House, 3602 Arlington Boulevard	3600 S. 8th Street 3602 Arlington Boulevard 3603 S. 9th Street 3606 S. 16th Street 3606 S. 6th Street	1935-1940
000-2097	House, 3603 9th Street, South	3603 S. 9th Street	1920-1930
000-1767	House, 3606 16th Street, South	3606 S. 16th Street	1920-1935
000-2058	House, 3606 6th Street, South	3606 S. 6th Street	1938
000-2034	House, 3606 Arlington Boulevard	RANA ARIBATAN BANIEVARA	1935~1940
000-2067	House, 3608 7th Street, South	3608 S. 7th Street	1920-1930
000-2047	House, 3608 8th Street, South	3608 S. 8th Street	1920-1936
000-2099	House, 3609 9th Street, South	3608 S. 7th Street 3608 S. 8th Street 3609 S. 9th Street	1920-1930
000-2023	House, 3610 Arlington Boulevard	TEIN Arlington Rolliguard	1445-1441
000-2119	House, 3612 9th Street, South	3612 S. 9th Street	1920-1936
000-2101	House, 3613 9th Street, South	3612 S. 9th Street 3613 S. 9th Street 3614 S. 14th Street 3615 S. 7th Street	1920-1936
000-1744	House, 3614 14th Street, South	3614 S. 14th Street	1895-1910
000-2050	House, 3615 7th Street, South	3615 S. 7th Street	1915-1930
000-1769	House, 3616 16th Street, South	JOIO S. IOLA SLEEL	1224
000-2039	House, 3616 7th Street, South	3616 S. 7th Street	192/
000-2121	House, 3616 8th Street, South	3616 S. 7th Street 3616 S. 8th Street 3616 S. 9th Street	1915-1930
000-2114	House, 3616 9th Street, South	3616 S. 9th Street	1920-1930
000-2103	House, 3617 9th Street, South	3617 S. 9th Street	1920-1936
000-2037	House, 3619 7th Street, South		1920-1936
000-1772	House, 3621 16th Street, South	3621 S. <b>16th</b> Street 3701 S. <b>13th</b> Street	1900-1915
000-1739	House, 3701 13th Street, South		1920-1935
000-1747	House, 3701 14th Street, South	3701 S. 14th Street	1920-1930
000-2105	House, 3701 9th Street, South	3701 S. 9th Street	1920-1930
000-2054	House, 3704 7th Street, South	3704 S. 7th Street	1923-1930
000-2066	House, 3704 8th Street, South	3704 S. 8th Street 3705 S. 9th Street	1920-1930
000-2085	House, 3705 9th Street, South	3705 S. 9th Street 3706 S. 14th Street	1920~1930
000-1741	House, 3706 14th Street, South	3706 S. 14th Street 3706 S. 16th Street	1920-1936
000-1773	House, 3706 16th Street, South	3706 S. 16th Street 3707 S. 7th Street	1928
000-2052	House, 3707 7th Street, South	3707 S. 700 Street 3709 S. 9th Street	1925-1936
000-2082	House, 3709 9th Street, South	3712 S. 14th Street	1920-1935
000-1746	House, 3712 14th Street, South	3712 S. 7th Street	1920-1930
000-2065	House, 3712 7th Street, South	3712 3. 7th Street 3713 S. 13th Street	1929
000-1742	House, 3713 13th Street, South House, 3713 9th Street, South	3713 S. 9th Street	1920-1936
000-2083 000-2064	House, 3717 8th Street, South	3717 S. 8th Street	1920-1935
000-2004	House, 3718 16th Street, South	3718 S. 16th Street	1920-1930
000-1752	House, 3721 14th Street, South	3721 S. 14th Street	1920-1935
000-1752	House, 3722 16th Street, South	3722 S. 16th Street	1920-1935
000-1771	House, 3723 16th Street, South	3723 S. 16th Street	1920-1935
000-1771	House, 3725 14th Street, South	3725 S. 14th Street	1920-1935
000-1/30	House, 3730 13th Street, South	3730 S. 13th Street	1932
000-1030	House, 3742 14th Street, South	3742 S. 14th Street	1920-1935
000-1775	House, 3800 16th Street, South	3800 S. 16th Street	1920-1936
000-1745	House, 3801 14th Street, South	3801 S. 14th Street	1920-1935
as 1.00	,		

VOHR ID #		TY NAME	ADDRE			DATE
000-1778		3806 16th Street, South			16th Street	1930-1936
000-2049		3809 8th Street, South				
000-2068		3814 8th Street, South	3814	Š.	8th Street 8th Street	1920-1936 1930-1940
000-1748		3815 14th Street, South	3815	Š.	14th Street	1915
000-1777		3818 16th Street, South				1920-1936
000-2086		3818 8th Street, South	3818		8th Street	1920-1930
000-2080		3829 9th Street, South	3829			1920-1936
000-2051		3830 8th Street, South	3830	ς.	Ath Street	1926
000-2100		3832 9th Street, South	3832	Š.	9th Street	1920-1930
000-2070		3834 8th Street, South	3834	۵,	atn street	1920-1936
000-2053		3836 8th Street, South	3836	S.	8th Street 9th Street 8th Street	1920-1936
000-2076		3903 9th Street, South	3903	S.	9th Street	1920-1936
000-2088		3908 8th Street, South	3908	S.	8th Street	1920-1930
000-2094		3911 9th Street, South	3911	S.	9th Street	1920-1935
000-2090	House,	3912 8th Street, South	3912	S.	8th Street	1920-1935
000-2081	House,	3914 9th Street, South	3914	S.	Oth Street	1020-1036
000-1803		3915 16th Street, South	3915	S.	16th Street	1920-1935
000-2055		3915 9th Street, South			9th Street	1920
000-1825		3917 14th Street, South				1915-1930
000-1828		3918 14th Street, South	3918		14th Street	1920-1930
000-2072		3918 8th Street, South				1920-1930
000-1826		3922 14th Street, South			14th Street	1920-1930
000-2238		400 Wakefield Street, South	400		Wakefield Street	
000-2074		4001 9th Street, South	4001	Ş.	9th Street	1925-1936
000-1806		4003 16th Street, South	4003	5.	16th Street	1920-1930 1920-1935
000-1829		4003 18th Street, South	4003	· ^> .	BEN SERGGE	1850-1832
000-1808		4007 16th Street, South	4007	<u>ک</u> .	16th Street	1920
000-2057		4007 9th Street, South	4007		9th Street	
000-2167		4008 8th Street, South	4008	۵. ۳	8th Street Edgewood Street	1936-1942 1900
000-1904	mouse,	401 Edgewood Street, South	401	.).	Fillmore Street	1890-1905
000-1926		401 Fillmore Street, South	401	ა. წ	Linking Street	1915-1925
000-1974		401 Highland Street, South 4012 18th Street, South	401 4012		Highland Street 18th Street	1920-1930
000-1834		4015 16th Street, South	4015		16th Street	1925
000-1805 000-2151		4015 7th Street, South	4015		7th Street	1920-1936
000-2131		4019 16th Street, South	4019	٠. د	16th Street	1925-1930
000-1883		402 Wayne Street, South	402	Š.	Wayne Street	
000-1807		4023 16th Street, South	4023		16th Street	
000-1607		4029 8th Street, South	4029		8th Street	1936-1942
000-2144		4029 Columbia Pike				1920 - 1936
000-1882		403 Adams Street, South	403		Adams Street	1890-1905
000-1876		404 Adams Street, South	404		Adams Street	1920-1930
000 - 1899		404 Cleveland Street, South	404		Cleveland Street	1905-1920
000-1976		404 Highland Street, South	404		Highland Street	1920-1930
000-2234		404 Wakefield Street, South	404		Wakefield Street	1920-1930
000-1892		405 Barton Street, South	405		Barton Street	1920-1930
000-1913		406 Edgewood Street, South	406	5.	Edgewood Street	1920-1935
000-1969		407 Highland Street, South	407		Hiğhland Street	1915-1930
000-2204		408 Taylor Street, South	408		Taÿlor Street	1923 - 1925
000-1877		409 Adams Street, South	409		Adams Street	1890-1910
000-1897	House,	409 Barton Street, South	409		Barton Street	1921-1929
000-1894		412 Cleveland Street, South	412		Cleveland Street	1895-1910
000-1908		412 Edgewood Street, South	412		Edgewood Street	1920-1930
000-2202	House,	412 Taylor Street, South	412	S.	Taylor Street	1927

VOHR ID #	PROPERTY NAME	ADDRESS		DATE
000-2193	House, 412 Wakefield Street, South	412 S	i. Wakefield Street	1920-1936
000-1888	House, 412 Wayne Street, South			1920-1930
000-1811	House, 4122 16th Street, South	4122 S		1920-1935
000-1884	House, 415 Adams Street, South	415 S		1905-1920
000-1881	House, 416 Wayne Street, South			1900-1915
000-1915	House, 417 Fillmore Street, South	417 S	i. Fillmore Street	1932
000-2140	House, 418 Carlin Springs Road,	418 S	G. Carlin Springs Road	1930-1936
	South			1000 1000
000-1879	House, 419 Adams Street, South		. Adams Street	1890-1895
000-1906	House, 419 Edgewood Street, South		i. Edgewood Street	1920-1930
000-1973	House, 419 Highland Street, South		6. Highland Street	1920-1935 1920-1936
000-1911	House, 420 Edgewood Street, South		i. Edgewood Street	
000-1809	House, 4203 16th Street, South		5. 16th Street	1920-1936
000-1812	House, 4205 16th Street, South		i. 16th Street	1920-1930 1925-1935
000-1818	House, 4207 16th Street, South		5. 16th Street	1925-1935
000-1814	House, 4208 16th Street, South		6. 16th Street	1920-1936
000-1813	House, 4216 16th Street, South		5. 16th Street	1930-1936
000-1816	House, 4220 16th Street, South		6. 16th Street 6. 16th Street	1930-1936
000-1815	House, 4223 16th Street, South			1927
000-2165	House, 4301 8th Street, South		5. 8th Street	1905-1917
000-2198	House, 4303 6th Street, South		6. 6th Street 6. 9th Street	1934
000-2171	House, 4312 9th Street, South			1920-1930
000-2206	House, 4313 4th Street, South		5. 4th Street 5. 8th Street	1920-1936
000-2177	House, 4313 8th Street, South			1920-1936
000-2181	House, 4316 6th Street, South		5. 6th Street	1920-1930
000-2208	House, 4317 4th Street, South		S. 4th Street S. 8th Street	1920-1935
000-2163	House, 4318 8th Street, South		o. oin sireei S. 6th Street	1920-1936
000-2183	House, 4400 6th Street, South		s. 6th Street	1920-1930
000-2184	House, 4401 6th Street, South		5. 8th Street	1920-1935
000-2178	House, 4401 8th Street, South House, 4404 6th Street, South		S. 6th Street	1920-1930
000-2186	House, 4404 8th Street, South		S. 8th Street	1920-1936
000-2175 000-2170	House, 4405 9th Street, South		5. 9th Street	1895-1910
000-2170	House, 4406 4th Street, South		S. 4th Street	1920-1930
000-2155	House, 4406 9th Street, South		5. 9th Street	1898
000-2133	House, 4410 6th Street, South		S. 6th Street	1920-1936
000-2188	House, 4411 6th Street, South		S. 6th Street	1926
000-2161	House, 4413 8th Street, South		S. 8th Street	1920-1936
000-2172	House, 4413 9th Street, South		5. 9th Street	1925-1935
000-2225	House, 4414 4th Street, South		S. 4th Street	1915-1930
000-2225	House, 4414 6th Street, South		S. 6th Street	1920-1936
000-2233	House, 4418 4th Street, South		S. 4th Street	1920-1930
000-2229	House, 4419 4th Street, South		S. 4th Street	1920-1930
000-2176	House, 4500 8th Street, South		S. 8th Street	1909
000-2223	House, 4503 4th Street, South		S. 4th Street	1925-1935
000-2190	House, 4503 6th Street, South		S. 6th Street	1920-1930
000-2192	House, 4504 6th Street, South		S. 6th Street	1915-1930
000-2194	House, 4508 6th Street, South		S. 6th Street	1929-1930
000-2227	House, 4510 4th Street, South		S. 4th Street	1915-1930
000-2253	House, 4609 8th Street, South		S. 8th Street	1920-1936
000-2252	House, 4616 8th Street, South		S. 8th Street	1905-1920
000-2251	House, 4700 8th Street, South		S. 8th Street	1895-1910
000-2261	House, 4701 7th Street, South		S. 7th Street	1905-1920
000-2260	House, 4705 7th Street, South		S. 7th Street	1920-1935

VDHR ID #	PROPERTY NAME	ADDRE			DATE
000-2257	House, 4708 8th Street, South			8th Street	1928
000-2258	House 4709 7th Street South	4709		7th Street	1915-1930
000-2254	House, 4709 7th Street, South House, 4713 7th Street, South	4713	Š.	7th Street	1915-1930
000-2248	House, 4713 8th Road, South	4713		8th Road	1900-1917
000-2259	House, 4717 7th Street, South	4717		7th Street	1920-1930
000-2250	House, 4812 8th Street, South	4812		8th Street	1890-1910
000-2244	House, 4838 9th Street, South	4838		9th Street	1920-1936
000-2142	House, 500 Jefferson Street, South	500		Jefferson Street	1924
000-1871	House, 504 Adams Street, South	504	S.	Adams Street	1920-1935
000-1971	House, 504 Highland Street, South	504	S.	Highland Street	1920-1935
000-2191	House, 506 Wakefield Street, South	506	S.	Wakefield Street	1920-1930
000-1886	House, 507 Adams Street, South	507	S.	Adams Street	1905-1920
000-1980	House, 509 Highland Street, South	509	S.	Highland Street	1915-1925
000-2200	House, 509 Taylor Street, South	509	S.	Taylor Street	1900-1915
000-1978	House, 510 Highland Street, South	510	S.	Highland Street	1895-1910
000-2189	House, 510 Wakefield Street, South	510		Wakefield Street	1920-1936
000-1996	House, 516 Fillmore Street, South	516		Fillmore Street	1930-1936
000-1648	House, 526 23rd Street, South	526	S.	23rd Street	1930-1936
	Portofino Restaurant				
000-1637	House, 539 23rd Street, South	539	S.	23rd Street	1920-1936
	Astrology Readings By Flora				****
000-1642	House, 543 23rd Street, South	543	\$.	23rd Street	1925-1935
	Airport Motors Inc. Used Cars		_		***
000-2139	House, 5520 3rd Street, South	5520		3rd Street	1880
000-2158	House, 5619 4th Street, South	5619		4th Street	1895-1910
000-2150	House, 5629 1st Stréet, South	5629		lst Street	1920-1935
000-2152	House, 5716 2nd Street, South	5716		2nd Street	1915-1930
000-2137	House, 5803 2nd Street, South	5803		2nd Street	1920-1936
000-2129	House, 5806 1st Street, South	5806		1st Street	1920-1936
000-2156	House, 5809 2nd Street, South	5809		2nd Street	1920-1935 1905-1920
000-2124	House, 5812 1st Street, South	5812		1st Street	1905-1920
000-2146	House, 5816 Ist Street, South	5816		1st Street	1920-1935
000-2138	House, 5833 5th Street, South	5833 5941		5th Street 4th Street	1895-1910
000-2003	House, 5941 4th Street, South	600		29th Road	1936-1942
000-1633	House, 600 29th Road, South	601	٠. د	Highland Street	1920-1935
000-1975	House, 601 Highland Street, South	602		Adams Street	1920-1935
000-1845	House, 602 Adams Street, South	602		Wakefield Street	1908
000-2239	House, 602 Wakefield Street, South House, 605 29th Road, South	605		29th Road	1936-1942
000-1640	House, 606 19th Street, South	606		19th Street	1936-1942
000-1335	House, 606 20th Street, South	606		20th Street	1936-1942
000-1344	House, 606 Barton Street, South	606		Barton Street	1920-1930
000-1868	House, 609 Barton Street, South	609		Barton Street	1930
000-1866 000-2235	House, 609 Wakefield Street, South	609		Wakefield Street	1930-1936
000-2233	House, 612 20th Street, South	612		20th Street	1936-1942
000-1333	House, 612 Garfield Street, South	612		Garfield Street	1920-1935
000-1901	House, 612 Glebe Road, South	612		Glebe Road	1920-1936
000-2045	House, 614 18th Street, South	614		18th Street	1936-1942
000-1970	House, 614 Barton Street, South	614		Barton Street	1925-1935
000-1070	House, 614 Taylor Street, South	614		Taylor Street	1895-1910
000-1863	House, 615 Barton Street, South	615		Barton Street	1920-1935
000-1994	House, 615 Garfield Street, South	615	S.	Garfield Street	1930-1936
000-1982	House, 615 Highland Street, South	615	S.	Highland Street	1925-1935
000-1394	House, 616 22nd Street, South	616	S.	22nd Street	1936-1942
	•				

VOHR ID #		TY NAME	ADDRE			DATE
000-1874		616 Adams Street, South	616		Adams Street	1934
000-2236	,	616 Wakefield Street, South	616		Wakefield Street	1920-1930
000-1342		619 20th Street, South	619		20th Street	1936-1942
000-1846		619 Adams Street, South	619	Š.	Adams Street	1930-1936
000-1861		619 Barton Street, South	619	Š.	Barton Street	1920-1935
000-1992		620 Garfield Street, South	620		Garfield Street	1930-1935
000-2240		620 Wakefield Street, South	620		Wakefield Street	1920-1936
000-1864		623 Barton Street, South	623		Barton Street	1925-1935
000-1331		624 20th Street, South	624	Ś.	20th Street	1936-1942
000-1396		624 22nd Street, South	624	S.	22nd Street	1936-1942
000-2196		624 Taylor Street, South	624	S.	Taylor Street	1920-1930
000-2237	House,	624 Wakefield Street, South	624	S.	Wakefield Street	1935
000-1337		626 19th Street, South	626	S.	19th Street	1920-1930
000-1860		626 Barton Street, South	626	S.	Barton Street	1925
000-1983		626 Garfield Street, South	626	S.	Garfield Street	1920-1935
000-1862		627 Barton Street, South	627	S.	Barton Street	1920-1930
000-1985		627 Garfield Street, South	627	S.	Garfield Street	1920-1936
000-1385	House,	628 22nd Street, South	628		22nd Street	1936-1942
000-1341	House,	629 21st Street, South	629		21st Street	1936-1942
000-1865		630 Barton Street, South	630	S.	Barton Street	1920-1935
000-1859	House,	631 Barton Street, South	631	S.	Rarton Street	1920-1935
000-1534	House,	632 26th Street, South	632	S.	26th Street	1936-1942
000-2179	House,	632 Taylor Street, South	632	S.	Taylor Street	1927
000-2241	House,	632 Wakefield Street, South	632		Wakefield Street	1925
000-1857		635 Barton Street, South	635		Barton Street	1920-1936
000-1398	House,	636 22nd Street, South	636	S.	22nd Street	1936-1942
000-1354	House,	637 21st Street, South	637		****	1936-1942
000-1356	House,	643 21st Street, South	643		21st Street	1936-1942
000-1935		7 Garfield Street, South	7		Garfield Street	1910-1925
000-1959		7 Highland Street, South	7		Highland Street	1934
000-2046		700 Glebe Road, South	700		Glebe Road	1920-1930
000-1998		700 Highland Street, South	700		Highland Street	1916
000-1858		701 Barton Street, South	701		Barton Street	1930
000-2262		701 Wakefield Street, South	701		Wakefield Street	1915-1930
000-1867		702 Barton Street, South	702	Š.	Barton Street	1920-1935
000-2180		704 Taylor Street, South	704	5.	Taylor Street	1920-1930
000-1855		707 Barton Street, South	707		Barton Street	1920-1935
000-1345		709 21st Street, South	709			1936-1942
000-1309		710 18th Street, South	710		18th Street	1936-1942
000-1869		710 Barton Street, South	710			1920-1935
000-2242		712 Wakefield Street, South	712		Wakefield Street	1924-1926
000-1995		713 Glebe Road, South	713		Glebe Road	1920-1935
000-1635		714 22nd Street, South	714		22nd Street	1936-1942
000-1352		715 20th Street, South	715		20th Street	1936-1942
000-1350		717 19th Street, South	717		19th Street	1936-1942
000-1856		717 Barton Street, South	717		Barton Street	1940
000-1340		718 20th Street, South	718		20th Street	1936-1942
000-1872		718 Barton Street, South	718		Barton Street Vietch Street	1923-1926 1920-1935
000-1843		718 Vietch Street, South	718		Glebe Road	1920-1935
000-2004		719 Glebe Road, South	719 720		Adams Street	1915-1930
000-1847		720 Adams Street, South	720 720		Vietch Street	1920-1930
000-1844		720 Vietch Street, South	720 721		26th Street	1936-1942
000-1543		721 26th Street, South	721		Wayne Street	1910-1925
000-1842	nouse,	721 Wayne Street, South	16.1	٠.	wayne weren	

VDHR ID #		TY NAME	ADDRE			DATE
000-1348	Hanca	722 19th Stroot South	722	~	19th Street	1936-1942
000-1853	House.	723 Barton Street, South 724 18th Street, South 724 20th Street, South	723	Š.		1929
000-1311	House.	724 18th Street, South	724	Š.	18th Street	1936-1942
000-1338	House.	724 20th Street, South	724	Ŝ.	20th Street	1936-1942
000-1583		727 26th Street, South	727	Š.	26th Street	1936-1942
000-1851		729 Barton Street, South	729	Š.	Barton Street	1920-1935
000-1314		732 18th Street, South	732	S.	18th Street	1936-1942
000-1316		736 18th Street, South	736	S.	18th Street	1936-1942
000-2006		801 Glebe Road, South	801	S.	Glebe Koad	1915-1930
000-1839		801 Wayne Street, South	801	S.	Wayne Street	1925
000-1850	House,	802 Barton Street, South	802	S.	Barton Street	1920-1935
000-2008	House,	802 Glebe Road, South	802		Glebe Road	1920-1930
000-1848		803 Barton Street, South	803	S.	Barton Street	1924
000-1854		804 Barton Street, South	804	S.	Barton Street	1936
000-1841		804 Vietch Street, South	804		Vietch Street	1910-1925
000-2245		806 Wakefield Street, South	806		Wakefield Street	1940-1945
000-1997		807 Glebe Road, South	807		Glebe Street	1920-1935
000-1581		808 26th Place, South	808		26th Place	1936-1942
000-1339		809 19th Street, South	809		19th Street	1936-1942
000-2249		809 Buchanan Street, South	809		Buchanan Street	1900-1915
000-2018		809 Lincoln Street, South	809		Lincoln Street	1930-1936
000-1840		809 Wayne Street, South	809	<u>ک</u> .		1920-1935
000-1390		810 18th Street, South	810			1936-1946
000-1522		811 26th Place, South	811		26th Place	1941 1936-1942
000-1586		811 26th Street, South	811		26th Street	1918-1930
000-2232		811 Stafford Street, South	811 812		Stafford Street Glebe Road	1925-1935
000-2084		812 Glebe Road, South	815			1920-1935
000-2007		815 Lincoln Street, South 816 Glebe Road, South	816		Glebe Road	1925-1936
000-2087 000-2106		816 Lincoln Street, South	816		Lincoln Street	1920-1930
000-2100		817 26th Place, South	817		26th Place	1936-1942
000-1323		817 Wayne Street, South	817	ζ.	Wayne Street	1920-1930
000-1530	House,	818 26th Street, South	818	Š.	26th Street	1936-1942
000-132/		818 Oak Street, South	818		Oak Street	1935 - 1936
000-1852		819 Barton Street, South	819	Š.	Barton Street	1930-1936
000-2009		819 Lincoln Street, South	819	Š.	Lincoln Street	1920-1930
000-2157	House.	819 Wakefield Street, South	819	Š.	Wakefield Street	1905-1917
000-1584		820 26th Place, South	820	Ŝ.	26th Place	1936-1942
000-2107		820 Glebe Road, South	820		Glebe Road	1920-1936
000-1526		822 26th Street, South	822		26th Street	1936-1942
000-1521		823 26th Place, South	823		26th Place	1936-1942
000-2109		824 Glebe Road, South	824	S.	Glebe Road	1920-1936
000-2116		825 Monroe Street, South	825	S.	Monroe Street	1910-1925
000-2092		827 Quincy Street, South	827	S.	Quincy Street	1920-1935
000-1334	House,	830 20th Street, South	830		20th Street	1936-1942
000-2089	House,	832 Glebe Road, South	832		Glebe Road	1925
000-1358		835 21st Street, South	835		21st Street	1936-1942
000-1837		840 Wayne Street, South	840		Wayne Street	1925-1935
000-1849		841 Barton Street, South	841		Barton_Street	1920-1935
000-2102		842 Glebe Road, South	842		Glebe Road	1920-1930
000-2104		848 Glebe Road, South	848		Glebe Road	1920-1930
000-1369		900 17th Street, South	900		17th Street	1942-1946
000-1529		900 26th Street, South	<b>300</b>		26th Street	1936-1942
000-1714	House,	900 Oak Street, South	900	۵.	Oak Street	1935

VOHR ID #	PROPERTY NAME	ADDRE		DATE
000-1703	House, 900 Ode Stre⊛t, South	900	S. Ode Street	1935-1936
000-1380	House, 901 17th Street, South	901	S. 17th Street	
000-1520	House, 901 17th Street, South House, 901 26th Place, South House, 901 Ode Street, South	901	S. 26th Place	1936-1942
000-1706	House, 901 Ode Street, South	901	S. 26th Place S. Ode Street	1935
000-2125	House, 902 Glebe Road, South	902	S. Glebe Road	1920-1936
000-1709	House, 902 Oak Street, South	902	S. Oak Street	1935-1936
000-1708	House, 902 Ode Street, South	902	S. Ode Street	1935
000-2096	House, 902 Quincy Street, South	902	S. Quincy Street S. Taylor Street S. Ode Street	1925-1935
000-2153	House, 902 Taylor Street, South	902	S. Taylor Street	1885-1900
000-1701	House, 903 Ode Street, South	903	S. Ode Street	1935-1936
000-2078	House, 903 Quincy Street, South	903	S. Quincy Street S. Glebe Road	1925-1936
000-2120	House, 904 Glebe Road, South	904	S. Glebe Road	1920-1930
000-1382	House, 906 17th Street, South	906	S. I/th Street	1247~1240
000-1579	House, 906 26th Place, South	906	S. 26th Place	1936-1942
000-1712	House, 906 Oak Street, South	906	S. Oak Street	1935
000-1705	House, 906 Ode Street, South	906	S. Ode Street	1935-1936
000-1367	House, 907 17th Street, South	907	S. 17th Street	1942-1946
000-1518	House, 907 26th Place, South	907	S. 26th Place	1940-1942
000-1710	House, 908 Oak Street, South	908	S. Oak Street	1935
000-1678	House, 908 Orme Street, South	908	S. Orme Street	1930-1936
000-1704	House, 909 Ode Street, South	909	S. Ode Street	1935 1942-1946
000-1384	House, 910 17th Street, South	910	S. 17th Street	
000-1582	House, 910 26th Place, South	910	S. 26th Place S. 17th Street	1936-1942 1942-1946
000-1378	House, 911 17th Strmet, South House, 911 26th Place, South	911	S. 26th Place	1936-1942
000-1519			3. EULH Flace C Dandalah Straat	1020-1035
000-2122	House, 911 Randolph Street, South House, 912 21st Street, South	912	S. Randolph Street	1936-1942
000-1360 000-1516	House, 912 21st Street, South	912	S. 21st Street S. 26th Place	1941
000-1310	House, 912 Monroe Street, South	912	S. Monroe Street	1920-1935
000-1675	House, 912 Orme Street, South	912	S. Orme Street	1935
000-2079	House, 912 Quincy Street, South	912	S. Ouincy Street	1920-1936
000-2174	House, 912 Taylor Street, South	912	S. Quincy Street S. Taylor Street S. 26th Place	1895-1910
000-1517	House, 914 26th Place, South	914	S. 26th Place	1936-1942
000-1365	House, 915 17th Street, South	915	S. 17th Street	1942
000-2169	House, 915 Taylor Street, South	915	S. Taylor Street	1920-1936
000-1347	House, 916 21st Street, South	916	S. 21st Street	1936-1942
000-1699	House, 916 Ode Street, South	916	S. 21st Street S. Ode Street	1935-1936
000-1707	House, 917 Oak Street, South	917	S. Oak Street	1935-1936
000-1371	House, 918 17th Street, South	918	S. 17th Street	1942-1946
000-1514	House, 918 26th Place, South	918	S. 26th Place	1936-1942
000-2098	House, 918 Quincy Street, South	918	S. Quincy Street	1920-1935
000-2117	House, 918-922 Monroe Street, South All American Imports	918	S. Monroe Street	1921-1929
000-1376	House, 919 17th Street, South	919	S. 17th Street	1942-1946
000-2123	House, 919 Monroe Street, South	919	S. Monroe Street	1936-1945
000-1515	House, 920 26th Place, South	920	S. 26th Place	1936-1942
000-1677	House, 920 Oak Streat, South	920	S. Oak Street	1935
000-2166	House, 920 Taylor Street, South	920	S. Taylor Street	1930-1936
000-1362	House, 921 21st Street, South	921	S. 21st Street	1936-1942
000-1680	House, 921 Oak Street, South	921	S. Oak Street	1935
000-1702	House, 921 Ode Street, South	921	S. Ode Street	1935
000-1386	House, 922 17th Street, South	922	S. 17th Street	1942-1946
000-1363	House, 923 17th Street, South	923	S. 17th Street	1942-1946
000-1602	House, 924 28th Street, South	924	S. 28th Street	1936-1942

VDHR ID #	PROPERTY NAME	ADDRI		DATE
000-2168	House, 924 Taylor Street, South	924	S. Taylor Street	1920-1935
000-1373 000-1374	House, 926 17th Street, South	926	S. 17th Street	1942-1946
000-13/4 000-1323	House, 927 17th Street, South House, 927 20th Street, South	927 927	S. 17th Street S. 20th Street	1942-1946
000-1523	House, 927 28th Street, South	927 927	S. 28th Street	1936-1942 1936-1942
000-1330	House, 928 20th Street, South	928	S. 20th Street	1930-1942
000-1349	House, 928 21st Street, South	928	S. 21st Street	1936-1942
000-1388	House, 930 17th Street, South	930	S. 17th Street	1942-1946
000-1372	House, 931 17th Street, South	931	Š. 17th Štreet	1942-1946
000-1364	House, 932 21st Street, South	932	S. 21st Street	1936-1942
000-1351	House, 935 21st Street. South	935	S. 21st Street	1936-1942
000-1501	House, 935 26th Street, South	935	S. 26th Street	1940
000-1375	House, 936 17th Street, South	936	S. 17th Street	1942-1946
000-1393	House, 936 21st Street, South	936	S. 21st Street	1936-1942
000-1361	House, 937 17th Street, South	937	S. 17th Street	1942-1946
000-1500 000-1502	House, 939 26th Street, South	939	S. 26th Street	1940
000-1502 000-1499	House, 942 26th Street, South House, 943 26th Street, South	942 943	S. 26th Street S. 26th Street	1938 1940
000-1498	House, 947 26th Street, South	947	S. 26th Street	1936-1942
000-1923	Hunter Station	2312	S. 2nd Street	1890-1905
****	Finkelstein Store	6. W. J. L.	U. 2010 UC UC C	1020 1200
000-2143	Jarvo House	5426	S. 5th Street	1915-1930
000-2148	Jones-Boyd House	5740	Arlington Boulevard	1885-1900
000-2136	King-Hilder House	5501	S. 3rd Street	1891
000 - 1765	Kollmeyer-Corbett House		S. Lincoln Street	1850-1860
000-2159	Malpes House		S. 8th Street	1900-1915
000-2246	McMahon-Daniels House		S. 3rd Street	1922
000-1728	Miles Munson House	1212	S. Irving Street	1890-1905
	ACRI- Arlington City Community Residences			
000-2160	Residences . Mitchell House	5516	S. 4th Street	1888
000-2133	Olcott House		S. 1st Street	1900
000-2201	Old Dominion Bank	2900	Columbia Pike	1900
	Bohsali Lebanese Restaurant	2000	~~ , ~ , ~ , ~ , ~ , ~ , ~ , ~ , ~ , ~	****
000-2162	Parham-Boster House	5433	S. 3rd Street	1894
000-2135	Schaaf House		S. 2nd Street	1880
000-2134	Shepherd House		S. 3rd Street	1914-1925
000-2017	Springhill Farm	3435	S. 8th Street	1847-1860
000 001C	Alcova *	0010		1000 1010
000-2216	St. Coletta Thrift Store	2919	Columbia Pike	1936-1942
000-1641	Store, 513-515 23rd Street, South China Restaurant	513	S. 23rd Street	1925-1935
	Taco House Restaurant			
000-1639	Store, 523-525 23rd Street, South	523	S. 23rd Street	1925-1936
AAA 4AAA	Bangkok Gourmet Restaurant	જે જિલ્લો	a, eara acrees	1464 1394
	Subway			
000-1329	Store, 805 20th Street, South	805	S. 20th Street	1936-1942
000-1327	Sunnydale Farm	822	S. 20th Street	1840-1860
000-1831	Symond's House	4100	S. 18th Street	1870-1885
000-2130	The Gables	6	S. Kensington Street	1880-1895
000-1757	Travers Family Cemetery		S. Monroe Street	1837
000-2040	True Salvation Temple			1949
000-1660	Twin Owelling, 1521-1523 11th	1521	S. 11th Street	1925-1936
	Street, South			

Page No. 21

VOHR ID #	PROPERTY NAME	ADDRESS	DATE
	Twin Dwelling, 3101-3103 High	3101 S. High Street	1936-1942
000-1629-001	Street, South Twin Dwelling, 3102-3104 High	3102 S. High Street	1936-1942
000-1629-002	Street, South Twin Dwelling, 3103-3105 Hill	3103 S. Hill Street	1936-1942
000-1634-001	Street, South Twin Dwelling, 3105-3107 High	3105 S. High Street	1936-1942
000-1634-003	Street, South Twin Dwelling, 3109-3111 High	3109 S. High Street	1936-1942
000-1634-004	Street, South Twin Dwelling, 3110-3112 High	3110 S. High Street	1936-1942
000-1636-002	Street, South Twin Dwelling, 3113-3115 High	3113 S. High Street	1936-1942
000-1636-001	Street, South Twin Dwelling, 3114-3116 High	3114 S. High Street	1936-1942
	Street, South . Twin Dwelling, 500-502 26th Road,	500 S. 26th Road	1936-1942
	South Twin Dwelling, 501-503 26th Road,	501 S. 26th Road	1936-1942
000-1531-005	South Twin Dwelling, 504-506 26th Road,	504 S. 26th Road	1936-1942
	South Twin Dwelling, 505-507 26th Road,	505 S. 26th Road	1936-1942
	South Twin Dwelling, 508-510 26th Road,	508 S. 26th Road	1936-1942
	South Twin Dwelling, 509-511 26th Road,	509 S. 26th Road	1936-1942
	South		1936-1942
	Twin Dwelling, 512-514 26th Road, South	512 S. 26th Road	
000-1531-002	Twin Dwelling, 513-515 26th Road, South	513 S. 26th Road	1936-1942
000-1531-008	Twin Dwelling, 516-518 26th Road,	516 S. 26th Road	1936-1942
000-1531-001	Twin Dwelling, 517-519 26th Road,	517 S. 26th Road	1936-1942
000-1528-004	South Twin Dwelling, 520-522 26th Road,	520 S. 26th Road	1936-1942
000-1528-001	South Twin Dwelling, 521-523 26th Road,	521 S. 26th Road	1936-1942
000-1336	South Twin Dwelling, 813-815 20th Street,	813 S. 20th Street	1936-1942
000-1332	South Twin Dwelling, 832-834 20th Street,	832 S. 20th Street	1938
000-1325	South Twin Dwelling, 836-838 20th Street,	836 S. 20th Street	1938
000-1531 000-1528 000-1629	South Twin Dwellings, 26th Road, South Twin Dwellings, Fern Street & 26th Road, South Twin Dwellings, High Street and	S. 26th Road S. 26th Road, S. Fern Street S. High and S. Hill	
	Hill Street, South	streēts	
000-1636 000-1634 000-1990	Twin Dwellings, High Street, South Twin Dwellings, High Street, South VDOT - Central Control Building	S. High Street S. High Street 1440 Columbia Pike	1915-1930

Page No. 22

VOHR ID #	PROPERTY NAME	ADDRESS	DATE
******	~~~~~~~~~~~~~~~~~~~~~~~~~~~~~~~~~~~~~~		~~~~~~
000-2256	Walter Ker Handy House	4712 S. 8th Road	1908
000-2207	Westmont Shopping Center	3233 Columbia Pike	1940
000-1435	Wythe House	1325 S. 23rd Street	1936
000-1645	Young Chow Restaurant	420 S. 23rd Street	1936-1942

1020 RECORDS IN THIS REPORT

Phase II Architectural Survey Report of Arlington County, Virginia Traceries, 1997 Page 112

## ARLINGTON COUNTY SURVEY: WUZIT OF PRIMARY RESOURCE BY VDHR ID NUMBER

VOHR ID #	PROPERTY NAME	ADDRESS	DATE RESOURCE(S)
000-1263 000-1264 000-1265	House, 1245 Oakcrest Road, South House, 1239 Oakcrest Road, South House, 1233 Oakcrest Road, South	1245 S. Oakcrest Road 1239 S. Oakcrest Road 1233 S. Oakcrest Road	1938 Single Dwelling 1941 Single Dwelling 1938- Single Dwelling 1939
000-1266	House, 1227 Oakcrest Road, South	1227 S. Oakcrest Road	1936- Single Dwelling 1942
000-1267	House, 1221 Oakcrest Road, South	1221 S. Oakcrest Road	1936 - Single Dwelling
000-1268	House, 1217 Oakcrest Road, South	1217 S. Oakcrest Road	1936 - Single Dwelling 1942
000-1269	House, 1209 Oakcrest Road, South	1209 S. Oakcrest Road	1936- Single Dwelling 1942
000-1270	House, 2410 Lynn Street, South	2410 S. Lynn Street	1936- Single Dwelling 1942
000-1271	House, 2501 Fort Scatt Drive	2501 Fort Scott Drive	1936- Single Dwelling 1942
000-1272	House, 2430 Fort Scott Orive	2430 Fort Scott Drive	1936- Single Dwelling 1942
000-1273 000-1274	House, 2421 Fort Scott Drive House, 1224 Oakcrest Road, South	2421 Fort Scott Drive 1227 S. Oakcrest Road	1941 Single Dwelling 1925- Single Dwelling 1936
000-1275	House, 2427 Fort Scott Drive	2427 Fort Scott Drive	1941 Single Dwelling
000-1276 000-1277	House, 2415 Fort Scott Drive House, 2401 Fort Scott Drive	2415 Fort Scott Drive 2401 Fort Scott Drive	1938 Single Dwelling 1936- Single Dwelling 1942
000-1278	House, 2409 Fort Scott Drive	2409 Fort Scott Orive	1936- Single Dwelling 1942
000-1279	House, 2301 Fort Scott Drive	2301 Fort Scott Drive	1936 - Single Dwelling 1942
000-1280	House, 2315 Fort Scott Drive	2315 Fort Scott Drive	1936 - Single Dwelling 1942
000-1281	House, 2400 Fort Scott Drive	2400 Fort Scott Drive	1936 - Single Dwelling 1942
000-1282	House, 2316 Fort Scott Drive	2316 Fort Scott Drive	1936 - Single Dwelling 1942
000-1283	House, 2406 Fort Scott Drive	2406 Fort Scott Drive	1936 - Single Dwelling 1942
000-1284	House, 2322 Fort Scatt Drive	2322 Fort Scott Drive	1936- Single Dwelling 1942
000-1285	House, 2401 Lynn Street, South	2401 S. Lynn Street	1936 - Single Dwelling 1942
000-1286	House, 2402 Fort Scott Drive	2402 Fort Scott Drive	1936 - Single Owelling 1942
000-1287 000-1288	House, 2515 Fort Scott Drive House, 2412 Fort Scott Drive	2515 Fort Scott Drive 2412 Fort Scott Drive	1941 Single Dwelling 1936- Single Dwelling 1942
000-1289	House, 1013 26th Street, South	1013 S. 26th Street	1936 - Single Dwelling 1942
000-1290	House, 2506 Fort Scott Drive	2506 Fort Scott Drive	1936 - Single Owelling 1942
000-1291	House, 1016 26th Street, South	1016 S. 26th Street	1936 - Single Dwelling 1942
000-1292	House, 2518 Fort Scott Drive	2518 Fort Scott Drive	1936- Single Dwelling 1942

Page No. 2

VDHR ID #	PROPERTY NAME	ADDRESS		ESOURCE(S)
000-1293	House, 1027 26th Street, South	1027 S. 26th Street		ingle Owelling
000-1294	House, 1009 26th Street, South	1009 S. 26th Street		ingle Owelling
000-1295	House, 1053 26th Street, South	1053 S. 26th Street		ingle Dwelling
000-1296	House, 1049 26th Street, South	1049 S. 26th Street		ingle Dwelling
000-1297	House, 1039 26th Street, South	1039 S. 26th Street		ingle Dwelling
000-1298	House, 1045 26th Street, South	1045 S. 26th Street		ingle Dwelling
000-1299	House, 1030 26th Street, South	1030 S. 26th Street		ingle Dwelling
000-1300	House, 1035 26th Stmeet, South	1035 S. 26th Street		ingle Dwellinģ
000-1301 000-1302	House, 1006 26th Street, South House, 1060 26th Road, South	1006 S. 26th Street 1060 S. 26th Road	1937 Si	ingle Dwelling ingle Dwelling
000-1303	House, 2620 Fort Scott Drive	2620 Fort Scott Drive		ingle Dwelling
000-1304	House, 1057 26th Road, South	1057 S. 26th Road		ingle Dwelling
000-1305	House, 1200 26th Street, South	1 <b>20</b> 0 S. 26th Street		ingle Dwelling
000-1306	House, 1201 26th Street, South	1201 S. 26th Street		ingle Dwelling
000-1307	House, 1212 26th Street, South	1212 S. 26th Street		ingle Dwelling
000-1308	House, 1211 26th Street, South	1211 S. 26th Street		ingle Dwelling
000-1309	House, 710 18th Street, South	710 S. 18th Street		ingle Dwelling
000-1310	House, 1211 25th Street, South	1211 S. 25th Street		ingle Dwelling
000-1311	House, 724 18th Street, South	724 S. 18th Street		ingle Dwelling
000-1312	House, 614 18th Struet, South	614 S. 18th Street		ingle Dwelling
000-1313	House, 1004 18th Street, South	1004 S. 18th Street		ingle Dwelling
000-1314	House, 732 18th Street, South	732 S. 18th Street		ingle Dwelling
000-1315	House, 1027 19th Street, South	1027 S. 19th Street		ingle Dwelling
000-1316	House, 736 18th Street, South	736 S. 18th Street		ingle Dwelling
000-1317	House, 1940 Lynn Street, South	1940 S. Lynn Street		ingle Owelling
000-1318	House, 1008 18th Street, South	1008 S. 18th Street		ingle Owelling
000-1319	House, 1038 20th Street, South	1038 S. 20th Street		ingle Owelling
000-1320	House, 1120 19th Street, South	1120 S. 19th Street		ingle Owelling

ARLINGIUN CU	CHANGE TANNETT MOTE AT LEASE AFFICIAL		£			
* OHR HOV	PROPERTY NAME	ADDRE	: S		DATE	RESOURCE(S)
000-1321	House, 1004 20th Street, South	004	Ś	20th Street		Single Dwelling
000-1322	House, 1818 Lynn Street, South	8	'n	Lynn Street	೭೮೭	Single Dwelling
000-1323	House, 927 20th Street, South	927	Ś	20th Street	ఖబఞ	Single Dwelling
000-132 <b>4</b> 000-1325		900	'nΫ	Lynn Street 20th Street	မာမ တတ်:	Single Dwelling
000-1326	House, 1016 20th Street, South	1016	Š	20th Street	200	Single Dwelling
000-1327	Sunnydale Farm	82 22 22	'n	20th Street	n co y	Single Dwelling
000-1328	House, 2001 Joyce Street, South	2001	, CO	Joyce Street	000	Single Dwelling
000-1329	Store, 805 20th Street, South	805	S	20th Street	2001	Commercial
000-1330 000-1331	House, 928 20th Street, South House, 624 20th Street, South	0000 0000 0000 0000 0000 0000 0000 0000 0000	SS	20th Street 20th Street		Single Dwelling
000-1332	\$	832	Š	20th Street	(C) 4 (C) 7	Multiple
000-1333	House, 612 20th Street, South	612	'n	20th Street	0 0 0 0	Single Dwelling
000-1334	House, 830 20th Street, South	830	Ś	20th Street	ဥ္ဆင္	Single Dwelling
000-1335	House, 606 19th Street, South	606	Ś	19th Street	ည္ဆည္း	Single Dwelling
000-1336	Twin Dwelling, 813-815 20th Street,	<u>ω</u> ω	Ś	20th Street	2001 1001	A Miltiple
000-1337		62 6	Ç	19th Street	282	Single Dwelling
000-1338	House, 724 20th Street, South	724	Ś	20th Street		Single Dwelling
000-1339	House, 809 19th Street, South	809	Ç	19th Street	200	Single Dwelling
000-1340	House, 718 20th Straet, South	718	Ç.	20th Street	200	Single Dwelling
000-1341	House, 629 21st Street, South	629	Š	21st Street	المناسكة محاكم	Single Dwelling
000-1342	House, 619 20th Street, South	<u>0</u>	ŝ	20th Street	ဥယ္သ	Single Dwelling
000-1343	House, 2000 Grant Street, South	2000	Ś	Grant Street	၀ယ္ မ	Single Dwelling
000-1344	House, 606 20th Street, South	606	Š	20th Street	ဥ္မေႏ	Single Dwelling
000-1345	House, 709 21st Street, South	709	Š	21st Street	ဥ္မောင္း	Single Dwelling
000-1346	* CO -	7 2 2 8 2 8 2 8	Ś	Arlington Ridge	ဥ္ကမ	Single Dwelling
000-1347		- ೮೫ ೮	Ś	21st Street	౭ట:	Single Dwelling
000-1348	House, 722 19th Street, South	722	Ś	19th Street	<b>£</b> 5.	Single Dwelling

Page No. 4

ARLINGTON COUNTY SURVEY: WUZIT OF PRIMARY RESOURCE.BY ID#

Non-1349	VOHR ID #	PROPERTY NAME	ADDRESS	DATE	RESOURCE(S)
000-1350         House, 717 19th Street, South         717         S. 19th Street         1942 1942 1942 1942 1942 1942 1942 1942	****				<b>***</b>
000-1350         House, 717 19th Street, South         717         S. 19th Street         1936- Single Dwelling 1942           000-1351         House, 935 21st Street, South         935         S. 21st Street         1936- Single Dwelling 1942           000-1352         House, 715 20th Street, South         715         S. 20th Street         1936- Single Dwelling 1942           000-1353         House, 2108 Joyce Street, South         2108         S. Joyce Street         1940- Single Dwelling 1942           000-1354         House, 637 21st Street, South         2110         S. Joyce Street         1936- Single Dwelling 1942           000-1355         House, 2110 Joyce Street, South         2110         S. Joyce Street         1936- Single Dwelling 1942           000-1356         House, 643 21st Street, South         2116         S. Joyce Street         1940- Single Dwelling 1940           000-1357         House, 2116 Joyce Street, South         2116         S. Joyce Street         1940- Single Dwelling 1940           000-1358         House, 2202 Joyce Street, South         212         S. Joyce Street         1940- Single Dwelling 1940           000-1361         House, 912 21st Street, South         912         S. 21st Street         1936- Single Dwelling 1942           000-1362         House, 921 17th Street, South         921         S. 21st Street	000-1349	House, 928 21st Street, South	928 S. 21st Street		Single Dwelling
000-1351         House, 935 21st Street, South         935         S. 21st Street         1936- Single Dwelling 1942           000-1352         House, 715 20th Street, South         715         S. 20th Street         1936- Single Dwelling 1942           000-1353         House, 2108 Joyce Street, South         2108         S. Joyce Street         1940- Single Dwelling 1944           000-1354         House, 637 21st Street, South         2110         S. 21st Street         1940- Single Dwelling 1940           000-1355         House, 2110 Joyce Street, South         643         S. 21st Street         1936- Single Dwelling 1940           000-1356         House, 643 21st Street, South         643         S. 21st Street         1936- Single Dwelling 1940           000-1357         House, 835 21st Street, South         2116         S. Joyce Street         1940- Single Dwelling 1942           000-1358         House, 835 21st Street, South         2202         Joyce Street         1940- Single Dwelling 1942           000-1360         House, 912 21st Street, South         2202         S. Joyce Street         1940- Single Dwelling 1942           000-1361         House, 921 21st Street, South         921         S. 21st Street         1936- Single Dwelling 1942           000-1363         House, 921 7th Street, South         923         S. 17th Street <t< td=""><td>000-1350</td><td>House, 717 19th Street, South</td><td>717 S. 19th Street</td><td>1936-</td><td>Single Dwelling</td></t<>	000-1350	House, 717 19th Street, South	717 S. 19th Street	1936-	Single Dwelling
000-1352         House, 715 20th Street, South         715         S. 20th Street         1936-1942-1942-1942-1942-1942-1942-1942-1942	000-1351	House, 935 21st Street, South	935 S. 21st Street	1936-	Single Dwelling
000-1353         House, 2108 Joyce Street, South         2108         S. Joyce Street         1940- Single Dwelling 1944- 1936- Single Dwelling 1944- Single Dwelling 1944- Single Dwelling 1942- Single Dwelling 1942- Single Dwelling 1942- Single Dwelling 1944- Single Dwelling 1945- Single Dwelling 1945- Single Dwelling 1945- Single Dwelling 1946- Single Dwel	000-1352	House, 715 20th Street, South	715 S. 20th Street	1936-	Single Dwelling
000-1354         House, 637 21st Street, South         637         S. 21st Street         1936- Single Dwelling 1942           000-1355         House, 2110 Joyce Street, South         2110         S. Joyce Street         1940- Single Dwelling 1942           000-1356         House, 643 21st Street, South         643         S. 21st Street         1936- Single Dwelling 1942           000-1357         House, 2116 Joyce Street, South         2116         S. Joyce Street         1940- Single Dwelling 1942           000-1358         House, 835 21st Street, South         835         S. 21st Street         1936- Single Dwelling 1944           000-1359         House, 2202 Joyce Street, South         2202         S. Joyce Street         1941 Single Dwelling 1942           000-1360         House, 912 21st Street, South         912         S. 21st Street         1936- Single Dwelling 1942           000-1361         House, 937 17th Street, South         937         S. 17th Street         1942- Single Dwelling 1946           000-1362         House, 921 21st Street, South         921         S. 21st Street         1936- Single Dwelling 1946           000-1363         House, 921 17th Street, South         922         S. 17th Street         1942- Single Dwelling 1942           000-1364         House, 915 17th Street, South         915         S. 17th Street	000-1353	House, 2108 Joyce Street, South	2108 S. Joyce Street	1940-	Single Dwelling
000-1355         House, 2110 Joyce Street, South         2110         S. Joyce Street         1940- Single Dwelling 1944           000-1356         House, 643 21st Street, South         643         S. 21st Street         1936- Single Dwelling 1942           000-1357         House, 2116 Joyce Street, South         2116         S. Joyce Street         1940- Single Dwelling 1944           000-1358         House, 835 21st Street, South         2202         S. Joyce Street         1936- Single Dwelling 1942           000-1359         House, 2202 Joyce Street, South         2202         S. Joyce Street         1941- Single Dwelling 1942           000-1360         House, 912 21st Street, South         912         S. 21st Street         1936- Single Dwelling 1942           000-1361         House, 937 17th Street, South         921         S. 21st Street         1936- Single Dwelling 1942           000-1362         House, 921 21st Street, South         921         S. 21st Street         1936- Single Dwelling 1942           000-1363         House, 922 17th Street, South         923         S. 17th Street         1942- Single Dwelling 1942           000-1364         House, 915 17th Street, South         915         S. 17th Street         1936- Single Dwelling 1942           000-1367         House, 915 17th Street, South         915         S. 17th Street	000-1354	House, 637 21st Street, South	637 S. 21st Street	1936-	Single Dwelling
000-1356         House, 643 21st Street, South         643         S. 21st Street         1936- Single Dwelling 1942           000-1357         House, 2116 Joyce Street, South         2116         S. Joyce Street         1940- Single Dwelling 1944           000-1358         House, 835 21st Street, South         835         S. 21st Street         1936- Single Dwelling 1942           000-1359         House, 2202 Joyce Street, South         2202         S. Joyce Street         1941- Single Dwelling 1942           000-1360         House, 912 21st Street, South         912         S. 21st Street         1936- Single Dwelling 1942           000-1361         House, 937 17th Street, South         921         S. 21st Street         1936- Single Dwelling 1946           000-1362         House, 921 21st Street, South         921         S. 21st Street         1936- Single Dwelling 1946           000-1363         House, 923 17th Street, South         923         S. 17th Street         1936- Single Dwelling 1942           000-1364         House, 932 21st Street, South         932         S. 21st Street         1936- Single Dwelling 1942           000-1365         House, 915 17th Street, South         915         S. 17th Street         1942- Single Dwelling 1940           000-1367         House, 907 17th Street, South         907         S. 17th Street <td< td=""><td>000-1355</td><td>House, 2110 Joyce Street, South</td><td>2110 S. Joyce Street</td><td>1940-</td><td>Single Owelling</td></td<>	000-1355	House, 2110 Joyce Street, South	2110 S. Joyce Street	1940-	Single Owelling
000-1357         House, 2116 Joyce Street, South         2116         S. Joyce Street         1940 1944 1944 1946         Single Dwelling 1944 1936 1946           000-1358         House, 835 21st Street, South         835         S. 21st Street         1936 1942 1942 1942 1942         Single Dwelling 1942 1942 1942 1942 1942 1942 1942 1942	000-1356	House, 643 21st Street, South	643 S. 21st Street	1936-	Single Dwelling
000-1358         House, 835 21st Street, South         835         S. 21st Street         1936- Single Dwelling 1942           000-1360         House, 2202 Jayce Street, South         2202         S. Jayce Street         1941         Single Dwelling Dwelling 1946           000-1361         House, 937 17th Street, South         937         S. 17th Street         1942- Single Dwelling 1946           000-1362         House, 921 21st Street, South         921         S. 21st Street         1936- Single Dwelling 1946           000-1363         House, 923 17th Street, South         923         S. 17th Street         1942- Single Dwelling 1942           000-1364         House, 932 21st Street, South         932         S. 21st Street         1936- Single Dwelling 1946           000-1365         House, 915 17th Street, South         932         S. 21st Street         1936- Single Dwelling 1946           000-1366         House, 915 17th Street, South         915         S. 17th Street         1942- Single Dwelling 1940- Single Dwelling 1940- Single Dwelling 1940- Single Dwelling 1946           000-1367         House, 907 17th Street, South         907         S. 17th Street         1942- Single Dwelling 1946           000-1369         House, 900 17th Street, South         90         S. 17th Street         1942- Single Dwelling 1946           000-1370         House, 917th	000-1357	House, 2116 Joyce Street, South	2116 S. Joyce Street	1940-	Single Dwelling
000-1359 000-1360         House, 912 21st Street, South House, 912 21st Street, South 912 S. 21st Street         2202 S. Joyce Street 1941 Single Dwelling 1942 Single Dwelling 1946 Single Dwelling 1942 Single Dwelling 1942 Single Dwelling 1942 Single Dwelling 1942 Single Dwelling 1944 Single Dwelling 1946 Single Dwelling 19	000-1358	House, 835 21st Street, South	835 S. 21st Street	1936-	Single Dwelling
1942   1942   1942   1945   1946   1946   1946   1946   1946   1946   1946   1946   1946   1946   1946   1946   1946   1946   1946   1946   1946   1946   1946   1946   1946   1946   1946   1946   1946   1946   1946   1946   1946   1946   1946   1946   1946   1946   1946   1946   1946   1946   1946   1946   1946   1946   1946   1946   1946   1946   1946   1946   1946   1946   1946   1946   1946   1946   1946   1946   1946   1946   1946   1946   1946   1946   1946   1946   1946   1946   1946   1946   1946   1946   1946   1946   1946   1946   1946   1946   1946   1946   1946   1946   1946   1946   1946   1946   1946   1946   1946   1946   1946   1946   1946   1946   1946   1946   1946   1946   1946   1946   1946   1946   1946   1946   1946   1946   1946   1946   1946   1946   1946   1946   1946   1946   1946   1946   1946   1946   1946   1946   1946   1946   1946   1946   1946   1946   1946   1946   1946   1946   1946   1946   1946   1946   1946   1946   1946   1946   1946   1946   1946   1946   1946   1946   1946   1946   1946   1946   1946   1946   1946   1946   1946   1946   1946   1946   1946   1946   1946   1946   1946   1946   1946   1946   1946   1946   1946   1946   1946   1946   1946   1946   1946   1946   1946   1946   1946   1946   1946   1946   1946   1946   1946   1946   1946   1946   1946   1946   1946   1946   1946   1946   1946   1946   1946   1946   1946   1946   1946   1946   1946   1946   1946   1946   1946   1946   1946   1946   1946   1946   1946   1946   1946   1946   1946   1946   1946   1946   1946   1946   1946   1946   1946   1946   1946   1946   1946   1946   1946   1946   1946   1946   1946   1946   1946   1946   1946   1946   1946   1946   1946   1946   1946   1946   1946   1946   1946   1946   1946   1946   1946   1946   1946   1946   1946   1946   1946   1946   1946   1946   1946   1946   1946   1946   1946   1946   1946   1946   1946   1946   1946   1946   1946   1946   1946   1946   1946   1946   1946   1946   1946   1946   1946   1946   1946   1946   1946   1946   1946   1946				1941	
1946   1936   1936   1946   1942   1948   1942   1948   1942   1948   1948   1948   1948   1948   1948   1948   1948   1948   1948   1948   1948   1948   1948   1948   1948   1948   1948   1948   1948   1948   1948   1948   1948   1948   1948   1948   1948   1948   1948   1948   1948   1948   1948   1948   1948   1948   1948   1948   1948   1948   1948   1948   1948   1948   1948   1948   1948   1948   1948   1948   1948   1948   1948   1948   1948   1948   1948   1948   1948   1948   1948   1948   1948   1948   1948   1948   1948   1948   1948   1948   1948   1948   1948   1948   1948   1948   1948   1948   1948   1948   1948   1948   1948   1948   1948   1948   1948   1948   1948   1948   1948   1948   1948   1948   1948   1948   1948   1948   1948   1948   1948   1948   1948   1948   1948   1948   1948   1948   1948   1948   1948   1948   1948   1948   1948   1948   1948   1948   1948   1948   1948   1948   1948   1948   1948   1948   1948   1948   1948   1948   1948   1948   1948   1948   1948   1948   1948   1948   1948   1948   1948   1948   1948   1948   1948   1948   1948   1948   1948   1948   1948   1948   1948   1948   1948   1948   1948   1948   1948   1948   1948   1948   1948   1948   1948   1948   1948   1948   1948   1948   1948   1948   1948   1948   1948   1948   1948   1948   1948   1948   1948   1948   1948   1948   1948   1948   1948   1948   1948   1948   1948   1948   1948   1948   1948   1948   1948   1948   1948   1948   1948   1948   1948   1948   1948   1948   1948   1948   1948   1948   1948   1948   1948   1948   1948   1948   1948   1948   1948   1948   1948   1948   1948   1948   1948   1948   1948   1948   1948   1948   1948   1948   1948   1948   1948   1948   1948   1948   1948   1948   1948   1948   1948   1948   1948   1948   1948   1948   1948   1948   1948   1948   1948   1948   1948   1948   1948   1948   1948   1948   1948   1948   1948   1948   1948   1948   1948   1948   1948   1948   1948   1948   1948   1948   1948   1948   1948   1948   1948   1948   1948   1948				1942	*
1942   1942   1942   1942   1942   1942   1942   1942   1943   1944   1945   1945   1945   1945   1945   1945   1945   1945   1945   1945   1945   1945   1945   1945   1945   1945   1945   1945   1945   1945   1945   1945   1945   1945   1945   1945   1945   1945   1945   1945   1945   1945   1945   1945   1945   1945   1945   1945   1945   1945   1945   1945   1945   1945   1945   1945   1945   1945   1945   1945   1945   1945   1945   1945   1945   1945   1945   1945   1945   1945   1945   1945   1945   1945   1945   1945   1945   1945   1945   1945   1945   1945   1945   1945   1945   1945   1945   1945   1945   1945   1945   1945   1945   1945   1945   1945   1945   1945   1945   1945   1945   1945   1945   1945   1945   1945   1945   1945   1945   1945   1945   1945   1945   1945   1945   1945   1945   1945   1945   1945   1945   1945   1945   1945   1945   1945   1945   1945   1945   1945   1945   1945   1945   1945   1945   1945   1945   1945   1945   1945   1945   1945   1945   1945   1945   1945   1945   1945   1945   1945   1945   1945   1945   1945   1945   1945   1945   1945   1945   1945   1945   1945   1945   1945   1945   1945   1945   1945   1945   1945   1945   1945   1945   1945   1945   1945   1945   1945   1945   1945   1945   1945   1945   1945   1945   1945   1945   1945   1945   1945   1945   1945   1945   1945   1945   1945   1945   1945   1945   1945   1945   1945   1945   1945   1945   1945   1945   1945   1945   1945   1945   1945   1945   1945   1945   1945   1945   1945   1945   1945   1945   1945   1945   1945   1945   1945   1945   1945   1945   1945   1945   1945   1945   1945   1945   1945   1945   1945   1945   1945   1945   1945   1945   1945   1945   1945   1945   1945   1945   1945   1945   1945   1945   1945   1945   1945   1945   1945   1945   1945   1945   1945   1945   1945   1945   1945   1945   1945   1945   1945   1945   1945   1945   1945   1945   1945   1945   1945   1945   1945   1945   1945   1945   1945   1945   1945   1945   1945   1945   1945   1945   1945	000-1361	House, 937 17th Street, South			Single Owelling
000-1364         House, 932 21st Street, South         932         S. 21st Street         1936- Single Dwelling 1942- 1936- 1942           000-1365         House, 915 17th Street, South 2100 S. Joyce Street         1942- 1942- 1942- 1942- 1942- 1942- 1942- 1942- 1942- 1942- 1942- 1942- 1942- 1944- 1942- 1944- 1944- 1944- 1944- 1944- 1944- 1944- 1944- 1944- 1944- 1944- 1944- 1944- 1944- 1944- 1944- 1944- 1944- 1944- 1944- 1944- 1944- 1944- 1944- 1944- 1944- 1944- 1944- 1944- 1944- 1944- 1944- 1944- 1944- 1944- 1944- 1944- 1944- 1944- 1944- 1944- 1944- 1944- 1944- 1944- 1944- 1944- 1944- 1944- 1944- 1944- 1944- 1944- 1944- 1944- 1944- 1944- 1944- 1944- 1944- 1944- 1944- 1944- 1944- 1944- 1944- 1944- 1944- 1944- 1944- 1944- 1944- 1944- 1944- 1944- 1944- 1944- 1944- 1944- 1944- 1944- 1944- 1944- 1944- 1944- 1944- 1944- 1944- 1944- 1944- 1944- 1944- 1944- 1944- 1944- 1944- 1944- 1944- 1944- 1944- 1944- 1944- 1944- 1944- 1944- 1944- 1944- 1944- 1944- 1944- 1944- 1944- 1944- 1944- 1944- 1944- 1944- 1944- 1944- 1944- 1944- 1944- 1944- 1944- 1944- 1944- 1944- 1944- 1944- 1944- 1944- 1944- 1944- 1944- 1944- 1944- 1944- 1944- 1944- 1944- 1944- 1944- 1944- 1944- 1944- 1944- 1944- 1944- 1944- 1944- 1944- 1944- 1944- 1944- 1944- 1944- 1944- 1944- 1944- 1944- 1944- 1944- 1944- 1944- 1944- 1944- 1944- 1944- 1944- 1944- 1944- 1944- 1944- 1944- 1944- 1944- 1944- 1944- 1944- 1944- 1944- 1944- 1944- 1944- 1944- 1944- 1944- 1944- 1944- 1944- 1944- 1944- 1944- 1944- 1944- 1944- 1944- 1944- 1944- 1944- 1944- 1944- 1944- 1944- 1944- 1944- 1944- 1944- 1944- 1944- 1944- 1944- 1944- 1944- 1944- 1944- 1944- 1944- 1944- 1944- 1944- 1944- 1944- 1944- 1944- 1944- 1944- 1944- 1944- 1944- 1944- 1944- 1944- 1944- 1944- 1944- 1944- 1944- 1944- 1944- 1944- 1944- 1944- 1944- 1944- 1944- 1944- 1944- 1944- 1944- 1944- 1944- 1944- 1944- 1944- 1944- 1944- 1944- 1944- 1944- 1944- 1944- 1944- 1944- 1944- 1944- 1944- 1944- 1944- 1944- 1944- 1944- 1944-	000-1362	House, 921 21st Street, South	921 S. 21st Street		Single Owelling
000-1364         House, 932 21st Street, South         932         S. 21st Street         1936- Single Dwelling 1942           000-1365         House, 915 17th Street, South 2100 S. Joyce Street         1942 Single Dwelling 1946           000-1366         House, 2100 Joyce Street, South 2100 S. Joyce Street         1940- Single Dwelling 1944           000-1367         House, 907 17th Street, South 907 S. 17th Street 1942- Single Dwelling 1946         1946- Single Dwelling 1946           000-1368         House, 2104 Joyce Street, South 900 S. 17th Street 1942- Single Dwelling 1946         1944- Single Dwelling 1946           000-1370         House, 2114 Joyce Street, South 2114 S. Joyce Street 1940- Single Dwelling 1946         1940- Single Dwelling 1946           000-1371         House, 918 17th Street, South 918 S. 17th Street 1942- Single Dwelling 1946         1942- Single Dwelling 1946           000-1372         House, 926 17th Street, South 926 S. 17th Street 1942- Single Dwelling 1946         1942- Single Dwelling 1946           000-1374         House, 927 17th Street, South 927 S. 17th Street 1942- Single Dwelling 1946         1942- Single Dwelling 1946           000-1375         House, 936 17th Street, South 936 S. 17th Street 1942- Single Dwelling 1946	000-1363	House, 923 17th Street, South	923 S. 17th Street		Single Dwelling
000-1365         House, 915 17th Street, South House, 2100 Joyce Street, South House, 2100 Joyce Street, South         915 S. 17th Street 1940 Single Dwelling 1944 Single Dwelling 1944           000-1367         House, 907 17th Street, South 907 S. 17th Street 1942 Single Dwelling 1946           000-1368         House, 2104 Joyce Street, South 2104 S. Joyce Street 1940 Single Dwelling 1944           000-1369         House, 900 17th Street, South 900 S. 17th Street 1942 Single Dwelling 1946           000-1370         House, 2114 Joyce Street, South 2114 S. Joyce Street 1940 Single Dwelling 1946           000-1371         House, 918 17th Street, South 918 S. 17th Street 1942 Single Dwelling 1946           000-1372         House, 931 17th Street, South 931 S. 17th Street 1942 Single Dwelling 1946           000-1373         House, 926 17th Street, South 926 S. 17th Street 1942 Single Dwelling 1946           000-1374         House, 927 17th Street, South 927 S. 17th Street 1942 Single Dwelling 1946           000-1375         House, 936 17th Street, South 936 S. 17th Street 1942 Single Dwelling 1946	000-1364	House, 932 21st Street, South	932 S. 21st Street	1936-	Single Owelling
000-1367       House, 907 17th Street, South       907       S. 17th Street       1944 1942 1946 1946 1946         000-1368       House, 2104 Joyce Street, South       2104       S. Joyce Street       1940 Single Dwelling 1944         000-1369       House, 900 17th Street, South       900       S. 17th Street       1942 Single Dwelling 1946         000-1370       House, 2114 Joyce Street, South       2114       S. Joyce Street       1940 Single Dwelling 1946         000-1371       House, 918 17th Street, South       918       S. 17th Street       1942 Single Dwelling 1946         000-1372       House, 931 17th Street, South       931       S. 17th Street       1942 Single Dwelling 1946         000-1373       House, 926 17th Street, South       926       S. 17th Street       1942 Single Dwelling 1946         000-1374       House, 927 17th Street, South       927       S. 17th Street       1942 Single Dwelling 1946         000-1375       House, 936 17th Street, South       936       S. 17th Street       1942 Single Dwelling 1946				1942	
000-1368       House, 2104 Joyce Street, South       2104 S. Joyce Street       1946 1940 Single Dwelling 1944         000-1369       House, 900 17th Street, South       900 S. 17th Street       1942 Single Dwelling 1946         000-1370       House, 2114 Joyce Street, South       2114 S. Joyce Street       1940 Single Dwelling 1940         000-1371       House, 918 17th Street, South       918 S. 17th Street       1942 Single Dwelling 1946         000-1372       House, 931 17th Street, South       931 S. 17th Street       1942 Single Dwelling 1946         000-1373       House, 926 17th Street, South       926 S. 17th Street       1942 Single Dwelling 1946         000-1374       House, 927 17th Street, South       927 S. 17th Street       1942 Single Dwelling 1946         000-1375       House, 936 17th Street, South       936 S. 17th Street       1942 Single Dwelling 1946	UUU-1300	House, 2100 Joyce Street, South	·	1944	
000-1368         House, 2104 Joyce Street, South         2104         S. Joyce Street         1940- Single Dwelling 1944           000-1369         House, 900 17th Street, South         900         S. 17th Street         1942- Single Dwelling 1946           000-1370         House, 2114 Joyce Street, South         2114         S. Joyce Street         1940- Single Dwelling 1946           000-1371         House, 918 17th Street, South         918         S. 17th Street         1942- Single Dwelling 1946           000-1372         House, 931 17th Street, South         931         S. 17th Street         1942- Single Dwelling 1946           000-1373         House, 926 17th Street, South         926         S. 17th Street         1942- Single Dwelling 1946           000-1374         House, 927 17th Street, South         927         S. 17th Street         1942- Single Dwelling 1946           000-1375         House, 936 17th Street, South         936         S. 17th Street         1942- Single Dwelling 1946	000-1367	House, 907 17th Street, South	907 S. 17th Street		Single Owelling
000-1369       House, 900 17th Street, South       900 S. 17th Street       1942- Single Dwelling 1946         000-1370       House, 2114 Joyce Street, South       2114 S. Joyce Street       1940- Single Dwelling 1944         000-1371       House, 918 17th Street, South       918 S. 17th Street       1942- Single Dwelling 1946         000-1372       House, 931 17th Street, South       931 S. 17th Street       1942- Single Dwelling 1946         000-1373       House, 926 17th Street, South       926 S. 17th Street       1942- Single Dwelling 1946         000-1374       House, 927 17th Street, South       927 S. 17th Street       1942- Single Dwelling 1946         000-1375       House, 936 17th Street, South       936 S. 17th Street       1942- Single Dwelling 1946	000-1368	House, 2104 Joyce Street, South	2104 S. Joyce Street	1940-	Single Dwelling
000-1370       House, 2114 Joyce Street, South       2114 S. Joyce Street       1940- Single Dwelling 1944         000-1371       House, 918 17th Street, South       918 S. 17th Street       1942- Single Dwelling 1946         000-1372       House, 931 17th Street, South       931 S. 17th Street       1942- Single Dwelling 1946         000-1373       House, 926 17th Street, South       926 S. 17th Street       1942- Single Dwelling 1946         000-1374       House, 927 17th Street, South       927 S. 17th Street       1942- Single Dwelling 1946         000-1375       House, 936 17th Street, South       936 S. 17th Street       1942- Single Dwelling 1946	000-1369	House, 900 17th Street, South	900 S. 17th Street	1942-	Single Dwelling
000-1371       House, 918 17th Street, South       918       S. 17th Street       1942- Single Dwelling 1946         000-1372       House, 931 17th Street, South       931       S. 17th Street       1942- Single Dwelling 1946         000-1373       House, 926 17th Street, South       926       S. 17th Street       1942- Single Dwelling 1946         000-1374       House, 927 17th Street, South       927       S. 17th Street       1942- Single Dwelling 1946         000-1375       House, 936 17th Street, South       936       S. 17th Street       1942- Single Dwelling 1946	000-1370	House, 2114 Joyce Street, South	2114 S. Joyce Street	1940-	Single Dwelling
000-1372       House, 931 17th Street, South       931 S. 17th Street       1942- Single Dwelling 1946         000-1373       House, 926 17th Street, South       926 S. 17th Street       1942- Single Dwelling 1946         000-1374       House, 927 17th Street, South       927 S. 17th Street       1942- Single Dwelling 1946         000-1375       House, 936 17th Street, South       936 S. 17th Street       1942- Single Dwelling 1946         1946       1947- Single Dwelling 1946	000-1371	House, 918 17th Street, South	918 S. 17th Street	1942-	Single Dwelling
000-1373       House, 926 17th Street, South       926 S. 17th Street       1942- Single Dwelling 1946         000-1374       House, 927 17th Street, South       927 S. 17th Street       1942- Single Dwelling 1946         000-1375       House, 936 17th Street, South       936 S. 17th Street       1942- Single Dwelling 1946	000-1372	House, 931 17th Street, South	931 S. 17th Street	1942-	Single Dwelling
000-1374       House, 927 17th Street, South       927       S. 17th Street       1942- Single Dwelling         000-1375       House, 936 17th Street, South       936       S. 17th Street       1942- Single Dwelling         1946       1946	000-1373	House, 926 17th Street, South	926 S. 17th Street	1942-	Single Dwelling
000-1375 House, 936 17th Street, South 936 S. 17th Street 1942- Single Dwelling 1946	000-1374	House, 927 17th Street, South	927 S. 17th Street	1942-	Single Dwelling
	000-1375	House, 936 17th Street, South	936 S. 17th Street	1942-	Single Dwelling
	000-1376	House, 919 17th Street, South	919 S. 17th Street		Single Dwelling

Page No. 5

VOHR ID #	PROPERTY NAME	ADDRESS		ESOURCE(S)
000-1377	House, 1806 Hayes Street, South	1806 S. Hayes Street	1946 1925- Si	ingle <b>Dwel</b> ling
000-1378	House, 911 17th Street, South	911 S. 17th Street		ingle Dwelling
000-1379	House, 1906 Ives Street, South	1906 S. Ives Street		ingle Dwelling
000-1380	House, 901 17th Street, South	901 S. 17th Street	1942 1942 - St 1946	ingle Dwelling
000-1381	House, 2308 Fern Street, South	2308 S. Fern Street		ingle Dwelling
000-1382	House, 906 17th Street, South	906 S. 17th Street		ingle Dwelling
000-1383	House, 2306 Eads Street, South	2306 S. Eads Street		ingle Dwelling
000-1384	House, 910 17th Street, South	910 S. 17th Street		ingle Dwelling
000-1385	House, 628 22nd Street, South	628 S. 22nd Street		ingle Dwelling
000-1386	House, 922 17th Street, South	922 S. 17th Street		ingle Dwelling
000-1387	Apartment Building, 702 22nd Street, South	702 S. 22nd Street	1936 - M	ultiple welling
000-1388	House, 930 17th Street, South	930 S. 17th Street		ingle Dwelling
000-1389	Apartment Building, 710 22nd Street, South	710 S. 22nd Street	1936- M	ultiple welling
000-1390	House, 810 18th Street, South	810 S. 18th Street		ingle Dwelling
000-1391	House, 2205 Fern Street, South Realty Company	2205 S. Fern Street		ingle Dwelling
000-1392	House, 2321 Fern Street, South	2321 S. Fern Street		ingle Dwelling
000-1393	House, 936 21st Street, South	936 S. 21st Street		ingle Dwelling
000-1394	House, 616 22nd Street, South	616 S. 22nd Street		ingle Dwelling
000-1395 000-1396	House, 2311 Inge Stmeet, South House, 624 22nd Street, South	2311 S. Inge Street 624 S. 22nd Street	1939 S	ingle Dwelling ingle Dwelling
000-1397	House, 1315 20th Street, South	1315 S. 20th Street		ingle Dwelling
000-1398	House, 636 22nd Street, South	636 S. 22nd Street		ingle Dwelling
000-1399	House, 1318 20th Street, South	1318 S. 20th Street		ingle Dwelling
000-1400	House, 2206 Grant Street, South	2206 S. Grant Street		ingle Owelling
000-1401 000-1402	House, 1400 20th Street, South House, 2201 Fern Street, South	1400 S. 20th Street 2201 S. Fern Street	1941 S	ingle Owelling ingle Owelling
000-1403	House, 1407 21st Street, South	1407 S. 21st Street		ingle Owelling
000-1404	House, 2204 Joyce Street, South	2204 S. Joyce Street		ingle Owelling

VOHR ID #	PROPERTY NAME	ADDRESS	DATE RESOURCE(S)
000-1405 000-1406	House, 1400 21st Street, South House, 1001 23rd Street, South	1400 S. 21st Street 1001 S. 23rd Street	1942 1941 Single Dwelling 1936- Single Dwelling 1942
000-1407	House, 1318 21st Street, South	1318 S. 21st Street	1942 1936- Single Dwelling 1942
000-1408	House, 1323 20th Street, South	1323 S. 20th Street	1936- Single Owelling 1942
000-1409	House, 1312 22nd Street, South	1312 S. 22nd Street	1925- Single Dwelling 1936
000-1410	House, 1314 20th Street, South	1314 S. 20th Street	1930- Single Dwelling 1936
000-1411	House, 1715 Army-Navy Drive	1715 Army-Navy Drive	1936- Single Dwelling 1942
000-1412	House, 1322 20th Stmeet, South	1322 S. 20th Street	1936- Single Dwelling 1942
000-1413	House, 1811 Army-Navy Drive	1811 Army-Navy Drive	1936- Single Dwelling 1942
000-1414	House, 1313 21st Street, South	1313 S. 21st Street	1936- Single Dwelling 1942
000-1415	House, 1908 Arlington Ridge Road, South	1908 S. Arlington Ridge Road	1920 - Single Dwelling 1935
000-1416	House, 1411 21st Street, South	1411 S. 21st Street	1936- Single Dwelling 1942
000-1417	House, 1922 Arlington Ridge Road, South	1922 S. Arlington Ridge Road	1922 Single Dwelling
000-1418	House, 1406 21st Street, South	1406 S. 21st Street	1936- Single Dwelling 1942
000-1419	House, 1806 Arlington Ridge Road, South	1806 S. Arlington Ridge Road	1920- Single Dwelling 1936
000-1420	House, 1314 21st Street, South	1314 S. 21st Street	1936 - Single Dwelling 1942
000-1421	House, 1722 Arlington Ridge Road, South	1722 S. Arlington Ridge Road	1936 - Single Dwelling 1942
000-1422	House, 1313 22nd Street, South	1313 S. 22nd Street	1936- Single Dwelling 1942
000-1423	House, 1714 Arlington Ridge Road, South	1714 S. Arlington Ridge Road	1936- Single Dwelling 1942
000-1424 000-1425	House, 1709 Army-Navy Drive House, 1618 Arlington Ridge Road, South	1709 Army-Navy Drive 1618 S. Arlington Ridge Road	1939 Single Dwelling 1926 - Single Dwelling 1936
000-1426	House, 1805 Army-Navy Drive	1805 Army-Navy Drive	1936- Single Dwelling 1942
000-1427	House, 1706 Arlington Ridge Road, South	1706 S. Arlington Ridge Road	1936- Single Dwelling 1942
000-1428	House, 1826 Arlington Ridge Road, South	1826 S. Arlington Ridge	1925- Single Dwelling 1936
000-1429	House, 1608 Arlington Ridge Road, South	Road 1608 S. Arlington Ridge Road	1936 1925– Single Dwelling 1936
000-1430	House, 1914 Arlington Ridge Road, South	1914 S. Arlington Ridge Road	1925- Single Dwelling 1936
000-1431	House, 1607 Arlington Ridge Road, South	1607 S. Arlington Ridge Road	1936- Single Dwelling 1942
000-1432	House, 1611 Army-Navy Drive	1611 Army-Navy Drive	1936 - Single Dwelling

VDHR ID #	PROPERTY NAME	ADDRESS	DATE RESOURCE(S)
			1942
000-1433	House, 1800 Lynn Street, South	1800 S. Lynn Street	1925– Single Dwelling 1935
000-1434	House, 1707 Arlington Ridge Road, South	1707 S. Arlington Ridge Road	
000-1435 000-1436	Wythe House House, 1604 Lynn Street, South	1325 S. 23rd Street 1604 S. Lynn Street	1936 Single Dwelling 1936– Single Dwelling 1942
000-1437 000-1438 000-1439 000-1440	House, 1312 23rd Street, South House, 1315 23rd Street, South House, 2312 Nash Street, South House, 1308 23rd Street, South	1312 S. 23rd Street 1315 S. 23rd Street 2312 S. Nash Street 1308 S. 23rd Street	1933 Single Dwelling 1936 Single Dwelling 1937 Single Dwelling 1925- Single Dwelling 1936
000-1441 000-1442	House, 2328 Nash Street, South House, 2308 Nash Street, South	2328 S. Nash Street 2308 S. Nash Street	1936 Single Dwelling 1936– Single Dwelling 1942
000-1443	House, 2019 Arlington Ridge Road, South	2019 S. Arlington Ridge Road	
000-1444 000-1445	House, 2318 Nash Street, South House, 2310 Arlington Ridge Road, South	2318 S. Nash Street 2310 S. Arlington Ridge Road	1936 Single Dwelling 1925- Single Dwelling 1936
000-1446 000-1447	House, 2336 Nash Street, South House, 2346 Nash Street, South	2336 S. Nash Street 2346 S. Nash Street	1938 Single Dwelling 1936- Single Dwelling
000-1448	House, 1409 24th Street, South	1409 S. 24th Street	1942 1936- Single Dwelling
000-1449	House, 2350 Nash Street, South	2350 S. Nash Street	1942 1936- Single Dwelling 1942
000-1450	House, 2347 Nash Street, South	2347 S. Nash Street	1936 - Single Dwelling 1942
000-1451	House, 2353 Nash Street, South	2353 S. Nash Street	1936- Single Dwelling 1942
000-1452 000-1453	House, 2343 Nash Street, South House, 2339 Nash Street, South	2343 S. Nash Street 2339 S. Nash Street	1940 Single Dwelling 1938- Single Dwelling 1939
000-1454 000-1455 000-1456 000-1457 000-1458	House, 2327 Nash Street, South House, 2333 Nash Street, South House, 1307 24th Street, South House, 2315 Nash Street, South House, 2012 Arlington Ridge Road,	2327 S. Nash Street 2333 S. Nash Street 1307 S. 24th Street 2315 S. Nash Street 2012 S. Arlington Ridge	1937 Single Dwelling 1937 Single Dwelling 1938 Single Dwelling 1939 Single Dwelling 1930- Single Dwelling
000-1459	South House, 2316 Arlington Ridge Road, South	Road 2316 S. Arlington Ridge Road	1936 1925- Single Dwelling 1936
000-1460	House, 2300 Arlington Ridge Road, South	2300 S. Arlington Ridge Road	1925- Single Dwelling 1936
000-1461 000-1462	House, 2330 Meade Street, South House, 2322 Arlington Ridge Road, South	2330 S. Meade Street 2322 S. Arlington Ridge Road	1935 Single Dwelling 1933 Single Dwelling
000-1463	House, 2334 Meade Street, South	2334 S. Meade Street	1925– Single Dwelling 1936
000-1464 000-1465 000-1466 000-1467	House, 2326 Meade Street, South House, 2346 Meade Street, South House, 2338 Meade Street, South House, 1300 24th Street, South	2326 S. Meade Street 2346 S. Meade Street 2338 S. Meade Street 1300 S. 24th Street	1935 Single Dwelling 1935 Single Dwelling 1935 Single Dwelling 1941 Single Dwelling

Page No. 8

VOHR ID #	PROPERTY NAME	ADDRESS	DATE RESOURCE(S)
000-1468	House, 2342 Meade Street, South	2342 S. Meade Street	1930– Single Dwelling 1936
000-1469 000-1470 000-1471 000-1472 000-1473 000-1474	House, 2353 Meade Street, South House, 1232 24th Street, South House, 2343 Meade Street, South House, 2347 Meade Street, South House, 1312 24th Street, South House, 2335 Meade Street, South	2353 S. Meade Street 1232 S. 24th Street 2343 S. Meade Street 2347 S. Meade Street 1312 S. 24th Street 2335 S. Meade Street	1935 Single Dwelling 1941 Single Dwelling 1940 Single Dwelling 1935 Single Dwelling 1940 Single Dwelling 1936- Single Dwelling 1942
000-1475 000-1476	House, 1306 24th Street, South House, 1318 24th Street, South	1306 S. 24th Street 1318 S. 24th Street	1940 Single Dwelling 1936- Single Dwelling 1942
000-1477	House, 1404 22nd Street, South	1404 S. 22nd Street	1925- Single Dwelling 1936
000-1478	House, 2305 Pierce Street, South	2305 S. Pierce Street	1930- Single Dwelling 1936
000-1479	House, 1031 21st Street, South	1031 S. 21st Street	1936- Single Dwelling 1942
000-1480	House, 1019 21st Street, South	1019 S. 21st Street	1936 - Single Dwelling 1942
000-1481	House, 1017 21st Street, South	1017 S. 21st Street	1936 - Single Dwelling
000-1482	House, 1015 21st Street, South	1015 S. 21st Street	1936 - Single Dwelling 1942
000-1483	House, 1009 21st Street, South	1009 S. 21st Street	1936- Single Dwelling 1942
000-1484	House, 1011 21st Street, South	1011 S. 21st Street	1936- Single Dwelling 1942
000-1485	House, 1022 21st Street, South	1022 S. 21st Street	1936- Single Dwelling 1942
000-1486	House, 1018 21st Street, South	1018 S. 21st Street	1936 - Single Dwelling 1942
000-1487	House, 2308 Inge Street, South	2308 S. Inge Street	1936- Single Dwelling 1942
000-1488	House, 2306 Inge Street, South	2306 S. Inge Street	1936- Single Dwelling 1942
000-1489 000-1490	House, 2313 June Street, South House, 2310 June Street, South	2313 S. June Street 2310 S. June Street	1936 Single Dwelling 1936 Single Dwelling 1942
000-1491	House, 1111 23rd Road, South	1111 S. 23rd Road	1936- Single Dwelling
000-1492	House, 2326 Joyce Street, South	2326 S. Joyce Street	1942 1936- Single Owelling
000-1493	House, 1005 26th Street, South	1005 S. 26th Street	1942 1940- Single Owelling
000-1494	House, 2320 Joyce Street, South	2320 S. Joyce Street	1941 1936- Single Owelling
000-1495	House, 2321 Joyce Street, South	2321 S. Joyce Street	1942 1936- Single Dwelling 1942
000-1496	House, 2401 Joyce Street, South	2401 S. Joyce Street	1936- Single Dwelling 1942
000-1497	House, 2405 Joyce Street, South	2405 S. Joyce Street	1936- Single Dwelling 1942
000-1498	House, 947 26th Street, South	947 S. 26th Street	1936- Single Dwelling

Page No. 9

VOHR ID #	PROPERTY NAME	ADDRESS	DATE RESOURCE(S)
000-1499 000-1500 000-1501 000-1502 000-1503	House, 943 26th Street, South House, 939 26th Street, South House, 935 26th Street, South House, 942 26th Street, South House, 2410 Inge Street, South	943 S. 26th Street 939 S. 26th Street 935 S. 26th Street 942 S. 26th Street 2410 S. Inge Street	1942 1940 Single Dwelling 1940 Single Dwelling 1940 Single Dwelling 1938 Single Dwelling 1936- Single Dwelling
000-1504	House, 2324 Inge Street, South	2324 S. Inge Street	1942 1936- Single Dwelling 1942
000-1505	House, 2404 Inge Street, South	2404 S. Inge Street	1936- Single Dwelling
000-1506	House, 2409 Inge Street, South	2409 S. Inge Street	1942 1936– Single Dwelling 1942
000-1507	House, 2411 Inge Street, South	2411 S. Inge Street	1936- Single Dwelling 1942
000-1508	House, 2323 Inge Street, South	2323 S. Inge Street	1936- Single Dwelling
000-1509	House, 2327 Inge Street, South	2327 S. Inge Street	1942 1936- Single Dwelling
000-1510	House, 2404 Ives Street, South	2404 S. Ives Street	1942 1936- Single Dwelling
000-1511	House, 2410 Ives Street, South	2410 S. Ives Street	1942 1936- Single Dwelling
000-1512	House, 2414 Ives Street, South	2414 S. Ives Street	1942 1936- Single Dwelling
000-1513	House, 2418 Ives Street, South	2418 S. Ives Street	1942 1936- Single Dwelling
000-1514	House, 918 26th Place, South	918 S. 26th Place	1942 1936- Single Dwelling
000-1515	House, 920 26th Place, South	920 S. 26th Place	1942 1936- Single Dwelling
000-1516 000-1517	House, 912 26th Place, South House, 914 26th Place, South	912 S. 26th Place 914 S. 26th Place	1942 1941 Single Dwelling 1936- Single Dwelling 1942
000-1518	House, 907 26th Plage, South	907 S. 26th Place	1940- Single Dwelling 1942
000-1519	House, 911 26th Place, South	911 S. 26th Place	1936- Single Dwelling
000-1520	House, 901 26th Place, South	901 S. 26th Place	1942 1936- Single Dwelling
000-1521	House, 823 26th Place, South	823 S. 26th Place	1942 1936- Single Dwelling
000-1522 000-1523	House, 811 26th Place, South House, 817 26th Place, South	811 S. 26th Place 817 S. 26th Place	1942 1941 Single Dwelling 1936- Single Dwelling
000-1524 000-1525	House, 2612 Hayes Street, South House, 2600 Hayes Street, South	2612 S. Hayes Street 2600 S. Hayes Street	1942 1942 Single Dwelling 1936- Single Dwelling
000-1526	House, 822 26th Street, South	822 S. 26th Street	1942 1936- Single Dwelling
000-1527	House, 818 26th Street, South	818 S. 26th Street	1942 1936- Single Dwelling
000-1528	Twin Dwellings, Fern Street & 26th Road, South	S. 26th Road, S. Fern	1942 1936- 1942

8	00-1543	000-1541 000-1542	000-1540	000-1539	000-153 <i>7</i> 000-1538	000-1536	000-1535	000-1534	000-1533	000-1532	000-1531-008	000-1531-007	000-1531-006	000-1531-005	000-1531-004	000-1531-003	000-1531-002	000-1531-001	000-1531	000-1530	000-1529	000-1528-004	000-1528-003	000-1528-002	528-00	*DHR ID *
e 1075 76th Road. So	House, 721 26th Street, South	House, 2631 Grant Street, South House, 2700 Grant Street, South	House, 2627 Grant Street, South	House, 2623 Grant Street, South	House, 2611 Grant Street, South House, 2619 Grant Street, South	House, 2615 Grant Street, South	House, 2624 Fern Street, South	House, 632 26th Street, South	House, 2612 Fern Street, South	House, 2628 Fern Street, South				Twin Dwelling, 504-506 26th Road,				Twin Dwe	Twin Dwellings, 26th Road, South	House, 2616 Fern Street, South	House, 900 26th Street, South	ž S			lling, 521-523 26th Road,	PROPERTY NAME
C 1	Z	2631 2700	2627	2623	22 00 00 00 00 00 00 00 00 00 00 00 00 0	2615	2624	632	2612	2628	<u>ب</u> ص	<u>5</u> 2	808	Ş	S	509	హ్	Z Z		2616	900	520	8	Ş		ADDRE
٠	'n	'n'n	<i>(</i> )	Ś	'nν	Ň	'n	Š	'n	'n	'n	Ś	Ś	'n	'n	'n	Ś	'n	Ś	Ś	'n	Š	'n	ŝ	SS	
n (	<u> </u>	G G an an an an	Grant	Grant	Grant ent	Grant	mern n	26th	rern	rern	26th	26th	26 th	26th	26th	26th	\ \ \ \ \ \ \ \ \ \ \ \ \ \ \ \ \ \ \	26 th	26th	Fern	26th	S S S	200	26th	C+ 10	* * *
) , , ,	Street	Street	Street	Street	Street	Street	Street	Street	Street	Street	Road	Road	Road	Road	Road	Road	Road	Road	Road	Street	Street	Road	Road	Road	ά.	~ ~ ~ ~ ~ ~ ~ ~ ~ ~ ~ ~ ~ ~ ~ ~ ~ ~ ~
200	బబ		သက္သ	စ္တပ္	2 0 0 0 2 4 0 6 3 4 0 6				- W - W - W - W - W - W - W - W - W - W						- W W	2 00 00 4 00 00 2 00 00	1	2 L 2 L 2 L 2 L 2 L 2 L 2 L 2 L 2 L 2 L		2 5 5 2 5 6 3 6 3 6 3 6	5 6 4 5 6 4 5 6 6	: W K	, , , , ,	; ; ; ; ; ; ; ; ; ; ; ; ; ; ; ; ; ; ;	,	
		Single Dwelling Single Dwelling	Single Dwelling	Single Dwelling	Single Dwelling Single Dwelling	Single Dwelling	Single Dwelling	Single Dwelling	Single Dwelling	v::: ~	wy fush m		~~ ~~~	~ (ny ~		~ (~~ ~	~ ~~~	∽ Suda		Single Dwelling	Single Owelling			*	î Di	RESOURCE(S)

ARLINGTON COUNTY SURVEY: WUZIT OF PRIMARY RESOURCE BY ID#

# Q # # Q	a.	Z	ADDRES	U	H H	RESOURCE(S)
000-1545	House, 1	126 Irving Street, South	92	S. Irving Street	20 C	Single Dwelling
000-1546	House,	1037 26th Road, South	1037	S. 26th Road	ကယ် ဘူတိုင် ဘူတိုင်	Single Dwelling
000-1547	House,	1031 26th Road, South	1031	S. 26th Road	ž Č Ž	Single Dwelling
000-1548	House,	1047 26th Road, South	1047	S. 26th Road	မယ်င ကြင်	Single Dwelling
000-1549	House	1036 26th Road, South	1036	S. 26th Road	10°	Single Dwelling
000-1550	House,	1044 26th Road, South	1044	S. 26th Road	100 100 100 100 100 100 100 100 100 100	Single Dwelling
000-1551	House,	2651 Fort Scott Drive	2651	Fort Scott Drive	100 100 100 100 100	Single Dwelling
000-1552 000-1553	House,	1030 26th Road, South 2639 Fort Scott Drive	1030	S. 26th Road Fort Scott Drive	1000 1000 1000 1000	Single Dwelling Single Dwelling
000-1554	House,	1022 26th Road, South	1022	S. 26th Road	4 60 c	Single Dwelling
000-1555 000-1556	House,	2633 Fort Scott Drive 2645 Fort Scott Drive	2633 2643	Fort Scott Drive Fort Scott Drive	,	Single Dwelling Single Dwelling
000-1557	House,	2612 Joyce Street, South	2612	S. Joyce Street	1 00 0 1 00 0 1 00 0	Single Dwelling
000-1558	House,	2630 Fort Scott Drive	2630	Fort Scott Drive	1000	Single Dwelling
000-1559 000-1560	House,	2618 Joyce Street, South 2606 Joyce Street, South	2618 2606	S. Joyce Street S. Joyce Street		Single Dwelling Single Dwelling
000-1561	House,	2619 Lynn Street, South	2619	S. Lynn Street	, , , , , , , , ,	Single Dwelling
000-1562	House,	2605 Joyce Street, South	2605	S. Joyce Street	1000 1000 1000 1000	Single Dwelling
000-1563	House,	2615 Lynn Street, South	2615	S. Lynn Street	, 00 0 100 0 100 0	Single Dwelling
000-1564 000-1565	House, House,	1102 Dakcrest Road, South 2606 Lynn Street, South	102	S. Oakcrest Road S. Lynn Street		Single Dwelling Single Dwelling
000-1566 000-1567	House, House,	2611 Lynn Street, South 1215 26th Road, South	22	S. Lynn Street S. 26th Road		Single Dwelling Single Dwelling
000-1568	House,	2610 Lynn Street, South	2610	S. Lynn Street	, 000 1000 1000	Single Dwelling
000-1569 000-1570	House, House,	1222 26th Road, South 2618 Lynn Street, South	1222	S. 26th Road S. Lynn Street		Single Dwelling Single Dwelling
000-1271	House,	2712 June Street, South	2712	S. June Street	, 60 100 100 100 100 100	Single Dwelling
000-1572	House	1223 26th Road, South	1223	S. 26th Road	100 200 200 200 200 200 200 200 200 200	Single Dwelling
000-1573	House,	2700 June Street, South	2700	S. June Street	, 2, 2 , 2, 2 1, 0, 0	Single Dwelling
000-1574	House,	1218 26th Road, South	<u> </u>	S. 26th Road	200	Single Dwelling

VOHR ID #	PROPERTY NAME	ADDRESS	DATE	RESOURCE(S)
000-1575	House, 2701 June Street, South	2701 S. June Street	1942	Single Dwelling
000-1576 000-1577	House, 2708 June Street, South House, 1019 27th Street, South	2708 S. June Street 1019 S. 27th Street	1943 1943 1936- 1942	Single Dwelling Single Dwelling
000-1578	House, 2648 June Street, South	2648 S. June Street		Single Dwelling
000-1579	House, 906 26th Place, South	906 S. 26th Place		Single Dwelling
000-1580	House, 2707 June Street, South	2707 S. June Street		Single Dwelling
000-1581	House, 808 26th Place, South	808 S. 26th Place		Single Dwelling
000-1582	House, 910 26th Place, South	910 S. 26th Place		Single Dwelling
000-1583	House, 727 26th Street, South	727 S. 26th Street		Single Dwelling
000-1584	House, 820 26th Place, South	820 S. 26th Place		Single Dwelling
000-1585	House, 1005 27th Street, South	1005 S. 27th Street		Single Dwelling
000-1586	House, 811 26th Street, South	811 S. 26th Street		Single Dwelling
000-1587	House, 2804 Joyce Street, South	2804 S. Joyce Street		Single Dwelling
000-1588	House, 1009 27th Street, South	1009 S. 27th Street		Single Owelling
000-1589	House, 2812 Joyce Street, South	2812 S. Joyce Street		Single Dwelling
000-1590	House, 2704 Joyce Street, South	2704 S. Joyce Street		Single Owelling
000-1591	House, 2816 Joyce Street, South	2816 S. Joyce Street		Single Dwelling
000-1592	House, 2808 Joyce Street, South	2808 S. Joyce Street		Single Dwelling
000-1593	House, 2824 Joyce Street, South	2824 S. Joyce Street		Single Dwelling
000-1594	House, 2820 Joyce Street, South	2820 S. Joyce Street	1936-	Single Dwelling
000-1595	House, 2805 Joyce Street, South	2805 S. Joyce Street		Single Dwelling
000-1596	House, 2823 Joyce Street, South	2823 S. Joyce Street		Single Dwelling
000-1597	House, 927 28th Street, South	927 S. 28th Street		Single Dwelling
000-1598	House, 2809 Joyce Street, South	2809 S. Joyce Street		Single Dwelling
000-1599	House, 2714 Inge Street, South	2714 S. Inge Street		Single Dwelling
000-1600	House, 2709 Joyce Street, South	2709 S. Joyce Street		Single Dwelling
000-1601	House, 3101 Glebe Road, South	3101 S. Glebe Road	1942 1936- 1942	Single Dwelling

VOHR ID #	PROPERTY NAME	ADDRESS	DATE RESOURCE(S)
000-1602	House, 924 28th Street, South	924 S. 28th Street	1936- Single Dwelling 1942
000-1603	House, 2721 Lang Street, South	2721 S. Lang Street	1936- Single Dwelling 1942
000-1604	House, 2819 Arlington Ridge Road, South	2819 S. Arlington Ridge Road	1936- Single Dwelling 1942
000-1605	House, 2800 Arlington Ridge Road, South	2800 S. Arlington Ridge Road	1925 - Single Dwelling 1936
000-1606	House, 2811 Arlington Ridge Road, South	2811 S. Arlington Ridge Road	1936- Single Dwelling 1942
000-1607	House, 1116 28th Street, South	1116 S. 28th Street	1936 - Single Dwelling 1942
000-1608	House, 1110 28th Street, South	1110 S. 28th Street	1935 - Single Dwelling 1936
000-1609	House, 1119 28th Street, South	1119 S. 28th Street	1925- Single Dwelling 1936
000-1610	House, 1120 28th Street, South	1120 S. 28th Street 2705 S. Lang Street	1941 Single Dwelling 1925- Single Dwelling
000-1611	House, 2705 Lang Street, South	2705 S. Lang Street	1936
000-1612	House, 1127 28th Street, South	1127 S. 28th Street	1925- Single Dwelling 1935
000-1613	House, 2724 Arlington Ridge Road, South	2724 S. Arlington Ridge Road	1925– Single Dwelling 1936
000-1614	House, 2709 Lang Street, South	2709 S. Lang Street	1936 - Single Dwelling 1942
000-1615	House, 2721 Arlington Ridge Road, South	2721 S. Arlington Ridge Road	1925 - Single Dwelling 1936
000-1616	House, 2728 Arlington Ridge Road,	2728 S. Arlington Ridge Road	1925- Single Dwelling 1935
000-1617	House, 2708 Arlington Ridge Road, South	2708 S. Arlington Ridge Road	1925- Single Dwelling 1936
000-1618	House, 2722 Arlington Ridge Road,	2722 S. Arlington Ridge Road	1925 - Single Dwelling 1935
000-1619	House, 2707 Arlington Ridge Road,	2707 S. Arlington Ridge Road	1925 - Single Dwelling 1936
000-1620	House, 2712 Arlington Ridge Road, South	2712 S. Arlington Ridge Road	1925 - Single Dwelling 1935
000-1621	House, 3137 Glebe Road, South	3137 S. Glebe Road	1936 - Single Dwelling 1942
000-1622	House, 2710 Arlington Ridge Road,	2710 S. Arlington Ridge	1930– Single Dwelling
000-1623	South House, 2808 Ives Street, South	Road 2808 S. Ives Street	1936 1936- Single Dwelling
000-1624	House, 2706 Arlington Ridge Road, South	2706 S. Arlington Ridge	1942 1930– Single Dwelling 1935
000-1625	House, 2815 Ives Street, South	Road 2815 S. Ives Street	1936- Single Dwelling 1942
000-1626	House, 3127 Glebe Road, South	3127 S. Glebe Road	1936- Single Dwelling 1942
000-1627	House, 3211 Glebe Road, South	3211 S. Glebe Road	1936- Single Dwelling 1942
000-1628	House, 3141 Glebe Road, South	3141 S. Glebe Road	1936- Single Dwelling 1942
000-1629	Twin Dwellings, High Street and	S. High and S. Hil	

VOHR ID #	PROPERTY NAME	ADDRE		DATE	RESOURCE(S)
000-1629-001	Hill Street, South Twin Dwelling, 3102-3104 High		streets S. High Street	1942 1936-	Multiple
000-1629-002	Street, South Twin Dwelling, 3103–3105 Hill	3103	S. Hill Street	1936-	dwelling Multiple
000-1630	Street, South House, 3207 Glebe Road, South	3207	S. Glebe Road		dwelling Single Owelling
000-1631	House, 3111 Grove Street, South	3111	S. Grove Street	1942 1936- 1942	Single Owelling
000-1632	House, 3215 Glebe Road, South	3215	S. Glebe Road		Single Owelling
000-1633	House, 600 29th Road, South	600	S. 29th Road		Single Dwelling
000-1634	Twin Dwellings, High Street, South		S. High Street	1936- 1942	
000-1634-001	Twin Dwelling, 3105-3107 High Street, South	3105	S. High Street	1936-	Multiple dwelling
000-1634-002	Twin Dwelling, 3101-3103 High Street, South	3101	S. High Street		Multiple dwelling
000-1634-003	Twin Dwelling, 3109-3111 High Street, South	3109	S. High Street	1936-	Multiple dwelling
000-1634-004	Twin Dwelling, 3110-3112 High Street, South	3110	S. High Street	1936-	Multiple dwelling
000-1635	House, 714 22nd Street, South	714	S. 22nd Street		Single Dwelling
000-1636	Twin Dwellings, High Street, South		S. High Street	1936- 1942	
000-1636-001	Twin Dwelling, 3114-3116 High Street, South	3114	S. High Street		Multiple dwelling
000-1636-002	Twin Dwelling, 3113-3115 High Street, South	3113	S. High Street		Multiple dwelling
000-1637	House, 539 23rd Street, South Astrology Readings By Flora	539	S. 23rd Street		Single Dwelling
000-1638	House, 3113 Grove Street, South	3113	S. Grove Street		Single Dwelling
000-1639	Store, 523-525 23rd Street, South Bangkok Gourmet Restaurant Subway	523	S. 23rd Street	1925 -	Commercial Building
000-1640	House, 605 29th Road, South	605	S. 29th Road	1936- 1942	Single Dwelling
000-1641	Store, 513-515 23rd Street, South China Restaurant Taco House Restaurant	513	S. 23rd Street		Commercial Building
000-1642	House, 543 23rd Street, South Airport Motors Inc. Used Cars	543	S. 23rd Street	1925 - 1935	Single Dwelling
000-1643	Acme Supermarket 7-Eleven Convenience Store	426	S. 23rd Street		Commercial Building
000-1644	Commercial Building, 529 23rd Street, South	529	S. 23rd Street		Commercial Building
000-1645	Crystal City Sports Pub - Annex Young Chow Restaurant	420	S. 23rd Street	1936- 1942	Commercial Building
000-1646	Arlington Fire Department Number 5 Jefferson District Fire Department	507	S. 23rd Street	1928	Fire Station

VDHR ID #	PROPERTY NAME	ADDRESS	DATE RESOURCE(S)
000-1647	Zavarella's Music House, 1001 Rolfe Street, South	1001 S. Rolfe Street	1925– Single Dwelling
000-1648	•		1936 1930- Single Dwelling
	House, 526 23rd Street, South Portofino Restaurant		1936
000-1649	House, 1022 Rolfe Street, South	1022 S. Rolfe Street	1920- Single Owelling 1936
000-1650	House, 1014 Rolfe Street, South	1014 S. Rolfe Street	1925 - Single Dwelling 1936
000-1651	House, 1102 Queen Street, South	1102 S. Queen Street	1885 - Single Dwelling 1900
0 <b>00</b> -1652	House, 1026 Rolfe Street, South	1026 S. Rolfe Street	1925– Single Dwelling 1936
000-1653	House, 1006 Queen Street, South	1006 S. Queen Street	1905- Single Owelling 1920
000-1654	House, 1716 12th Street, South	1716 S. 12th Street	1925 - Single Owelling
000-1655	House, 1541 11th Street, South	1541 S. 11th Street	1926 1885- Single Dwelling
000-1656	House, 1563 11th Street, South	1563 S. 11th Street	1900 1925- Single Dwelling
000-1657	House, 1526 11th Street, South	1526 S. 11th Street	1936 1920– Single Dwelling
000-1658	House, 1533 11th Street, South	1533 S. 11th Street	1936 1890– Single Dwelling
			1910
000-1659	House, 1606 11th Street, South House, 1606 12th Street, South	1606 S. 11th Street 1606 S. 12th Street	1875- Single Dwelling 1890
000-1660	Twin Dwelling, 1521-1523 11th Street, South	1521 S. 11th Street	1925- Multiple 1936 dwelling
000-1661	House, 1726 Columbia Pike	1726 Columbia Pike	1920– Single Öwelling
000-1662	House, 1558 12th Street, South	1558 S. 12th Street	1936 1910 - Single Dwelling 1925
000-1663	House, 1806 Columbia Pike	1806 Columbia Pike	1925 - Single Dwelling
000-1664	House, 1624 12th Street, South	1624 S. 12th Street	1936 1925- Single Dwelling 1935
000-1665	Hoffman-Boston School	1415 S. 13th Road	1930- School
000-1666	Carver Community Center House, 1724 Columbia Pike	1724 Columbia Pike	1936 1930- Single Dwelling
000-1667	House, 1704 14th Street, South	1704 S. 14th Street	1936 1925- Single Dwelling
000-1668	House, 1829 Columbia Pike	1829 Columbia Pike	1936 1925- Single Dwelling
000-1669	House, 1724 14th Street, South	1724 S. 14th Street	1936 1920– Single Dwelling
000-1670	House, 1700 14th Street, South	1700 S. 14th Street	1936 1925 - Single Dwelling
000-1671	House, 1719 14th Street, South	1719 S. 14th Street	1935 1920 - Single Dwelling
000-1672	House, 1714 14th Street, South	1714 S. 14th Street	1936 1925- Single Dwelling
000-1673	House, 1709 14th Street, South	1709 S. 14th Street	1935 1920– Single Dwelling

VOHR ID #	PROPERTY NAME	AODRESS	DATE RESOURCE(S)
000-1674	House, 1721 14th Street, South	1721 S. 14th Street	1936 1925- Single Dwelling 1935
000-1675 000-1676	House, 912 Orme Street, South House, 1705 14th Street, South	912 S. Orme Street 1705 S. 14th Street	1935 Single Dwelling 1925- Single Dwelling 1935
000-1677 000-1678 000-1679	House, 920 Oak Street, South House, 908 Orme Street, South House, 2707 11th Street, South	920 S. Oak Street 908 S. Orme Street 2707 S. 11th Street	1935 Single Dwelling 1935 Single Dwelling 1920- Single Dwelling 1936
000-1680 000-1681	House, 921 Oak Street, South House, 2614 11th Stmeet, South	921 S. Oak Street 2614 S. 11th Street	1936 1935 Single Dwelling 1920- Single Dwelling 1936
000-1682 000-1683	House, 2615 11th Street, South House, 2617 12th Street, South	2615 S. 11th Street 2617 S. 12th Street	1938 Single Dwelling 1925- Single Dwelling 1936
000-1684 000-1685	House, 2610 11th Street, South House, 1203 Edgewood Street, South	2610 S. 11th Street 1203 S. Edgewood Street	1922 Single Dwelling 1920- Single Dwelling 1936
000-1686 000-1687	House, 1621 12th Street, South House, 1100 Edgewood Street, South	1621 S. 12th Street 1100 S. Edgewood Street	1936 Single Dwelling 1900- Single Dwelling 1915
000-1688	House, 1108 Edgewood Street, South	1108 S. Edgewood Street	1905 - Single Dwelling 1920
000-1689	House, 1100 Cleveland Street, South	1100 S. Cleveland Street	
000-1690	Arlington Volunteer Fire Department Number 1	1041 S. Edgewood Street	1930 Fire Station
000-1691 000-1692	The Uncommon Market House, 2811 12th Street, South House, 2803 12th Street, South	2811 S. 12th Street 2803 S. 12th Street	1905 Single Dwelling 1905- Single Dwelling 1920
000-1693 000-1694 000-1695 000-1696	House, 1315 Edgewood Street, South House, 2823 13th Street, South House, 2705 13th Street, South House, 1301 Edgewood Street, South	1315 S. Edgewood Street 2823 S. 13th Street 2705 S. 13th Street 1301 S. Edgewood Street	1927 Single Dwelling 1929 Single Dwelling 1925 Single Dwelling 1930- Single Dwelling 1936
000-1697	House, 1210 Walter Reed Drive, South	1210 S. Walter Reed Drive	1895- Single Dwelling 1910
000-1698	House, 2703 13th Street, South	2703 S. 13th Street	1936- Single Dwelling 1940
000-1699	House, 916 Ode Street, South	916 S. Ode Street	1935 - Single Dwelling
000-1700	House, 3007 12th Street, South	3007 S. 12th Street	1936 1895- Single Dwelling 1910
000-1701	House, 903 Ode Street, South	903 S. Ode Street	1935- Single Dwelling 1936
000-1702 000-1703	House, 921 Ode Street, South House, 900 Ode Street, South	921 S. Ode Street 900 S. Ode Street	1935 Single Dwelling 1935- Single Dwelling 1936
000-1704 000-1705	House, 909 Ode Street, South House, 906 Ode Street, South	909 S. Ode Street 906 S. Ode Street	1935 Single Dwelling 1935 Single Dwelling 1936
000-1706	House, 901 Ode Street, South	901 S. Ode Street	1935 Single Dwelling

Page No. 17

VOHR ID #	PROPERTY NAME	ADDRESS	DATE	* *
000-1707	House, 917 Oak Street, South	917 S. Oak Street		Single Dwelling
000-1708 000-1709	House, 902 Ode Street, South House, 902 Oak Street, South	902 S. Ode Street 902 S. Oak Street	1935	Single Dwelling Single Owelling
000-1710 000-1711	House, 908 Oak Street, South House, 818 Oak Street, South	908 S. Oak Street 818 S. Oak Street	1935 1935- 1936	Single Dwelling Single Dwelling
000-1712 000-1713	House, 906 Oak Street, South House, 3018 12th Street, South	906 S. Oak Street 3018 S. 12th Street	1935	Single Dwelling Single Dwelling
000-171 <b>4</b> 000-1715	House, 900 Oak Street, South House, 3017 12th Street, South	900 S. Oak Street 3017 S. 12th Street	1935	Single Dwelling Single Dwelling
000-1716	House, 3014 12th Street, South	3014 S. 12th Street		Single Dwelling
000-1717 000-1718	House, 3115 13th Street, South House, 3008 12th Street, South	3115 S. 13th Street 3008 S. 12th Street	1920	Single Dwelling Single Dwelling
000-1719	House, 3127 13th Street, South	3127 S. 13th Street		Single Dwelling
000-1720	House, 3011 13th Street, South	3011 S. 13th Street		Single Dwelling
000-1721	House, 1107 Highland Street, South	1107 S. Highland Street		Single Dwelling
000-1722	House, 3121 13th Street, South	3121 S. 13th Street		Single Dwelling
000-1723	House, 1103 Highland Street, South	1103 S. Highland Street		Single Dwelling
000-1724	House, 1036 Highland Street, South Ethiopian Development Office	1036 S. Highland Street		Single Dwelling
000-1725	House, 3233 13th Street, South	3233 S. 13th Street		Single Owelling
000-1726	House, 3117 12th Street, South	3117 S. 12th Street		Single Owelling
000-1727	House, 3235 13th Street, South	3235 S. 13th Street		Single Dwelling
000-1728	Miles Munson House ACRI- Arlington City Community	1212 S. Irving Street		Single Dwelling
000-1729	Residences House, 3501 13th Street, South	3501 S. 13th Street	1910- 1925	Single Dwelling
000-1730	House, 1216 Glebe Road, South	1216 S. Glebe Road		Single Dwelling
000-1731	House, 3510 13th Street, South	3510 S. 13th Street		Single Dwelling
000-1732	House, 3502 13th Street, South	3502 S. 13th Street		Single Dwelling
000-1733 000-1734	House, 1301 Monroe Street, South House, 1310 Glebe Road, South	1301 S. Monroe Street 1310 S. Glebe Road	1915 1930 - 1936	Single Dwelling Single Dwelling
000-1735 000-1736	House, 1305 Monroe Street, South House, 1216 Monroe Street, South	1305 S. Monroe Street 1216 S. Monroe Street	1915	Single Dwelling Single Dwelling

VDHR ID #	PROPERTY NAME	ADDRESS	DATE RESOURCE(S)
000-1737	House, 1122 Monroe Street, South	1122 S. Monroe Street	1920- Single Dwelling 1935
000-1738 000-1739	House, 1210 Monroe Street, South House, 3701 13th Street, South	1210 S. Monroe Street 3701 S. 13th Street	1935 Single Dwelling 1920- Single Dwelling 1935
000-1740	House, 1110 Monroe Street, South	1110 S. Monroe Street	1930 - Single Dwelling 1936
000-1741	House, 3706 14th Street, South	3706 S. 14th Street	1910- Single Dwelling 1925
000-1742 000-1743	House, 3713 13th Street, South House, 3742 14th Street, South	3713 S. 13th Street 3742 S. 14th Street	1929 Single Dwelling 1920- Single Dwelling 1935
000-1744	House, 3614 14th Street, South	3614 S. 14th Street	1895 - Single Dwelling 1910
000-1745	House, 3801 14th Street, South	3801 S. 14th Street	1920- Single Dwelling 1935
000-1746	House, 3712 14th Street, South	3712 S. 14th Street	1920- Single Dwelling 1935
000-1747	House, 3701 14th Street, South	3701 S. 14th Street	1920 - Single Dwelling 1936
000-1748 000-1749	House, 3815 14th Street, South House, 1418 Nelson Street, South	3815 S. 14th Street 1418 S. Nelson Street	1915 Single Owelling 1915- Single Owelling 1930
000-1750	House, 3725 14th Street, South	3725 S. 14th Street	1920- Single Dwelling 1935
000-1751 000-1752	House, 1500 Nelson Street, South House, 3721 14th Street, South	1500 S. Nelson Street 3721 S. 14th Street	1922 Single Dwelling 1920- Single Dwelling 1935
000-1753	House, 3500 16th Street, South	3500 S. 16th Street	1920 - Single Dwelling 1935
000-1754	House, 1417 Nelson Street, South	1417 S. Nelson Street	1920- Single Dwelling 1935
000-1755 000-1756	House, 3506 16th Street, South House, 3507 16th Street, South	3506 S. 16th Street 3507 S. 16th Street	1918 Single Owelling 1920 - Single Dwelling 1930
000-1757 000-1758	Travers Family Cemetery House, 3511 16th Street, South	1309 S. Monroe Street 3511 S. 16th Street	1837 Cemetery 1920- Single Dwelling 1930
000-1759	House, 3535 16th Street, South	3535 S. 16th Street	1885- Single Dwelling 1900
000-1760	House, 3517 16th Street, South	3517 S. 16th Street	1920 - Single Dwelling 1930
000-1761 000-1762	House, 1619 16th Street, South House, 3516 16th Street, South	1619 S. 16th Street 3516 S. 16th Street	1920 Single Dwelling 1930 Single Dwelling 1936
000-1763	House, 1704 Monroe Street, South	1704 S. Monroe Street	1920- Single Dwelling 1935
000-1764	House, 3532 16th Street, South	3532 S. 16th Street	1920- Single Dwelling 1935
000-1765	Kollmeyer-Corbett House	1708 S. Lincoln Street	1850- Overseer's 1860 House
000-1766	House, 1616 Monroe Street, South	1616 S. Monroe Street	1920 - Single Owelling 1935
000-1767	House, 3606 16th Street, South	3606 S. 16th Street	1920- Single Owelling

VOHR ID #	PROPERTY NAME	ADDRESS	DATE RESOURCE(S)
000-1768	House, 1710 Monroe Street, South	1710 S. Monroe Street	1935 1925– Single Dwelling
000-1769 000-1770 000-1771	House, 3616 16th Street, South House, 3525 17th Street, South House, 3723 16th Street, South	3616 S. 16th Street 3525 S. 17th Street 3723 S. 16th Street	1936 1934 Single Dwelling 1927 Single Dwelling 1920- Single Owelling 1935
000-1772	House, 3621 16th Street, South	3621 S. 16th Street	1900- Single Dwelling 1915
000-1773	House, 3706 16th Street, South	3706 S. 16th Street	1920 - Single Dwelling 1936
000-1774	House, 3718 16th Street, South	3718 S. 16th Street	1920 - Single Owelling 1930
000-1775	House, 3800 16th Street, South	3800 S. 16th Street	1920- Single Owelling 1936
000-1776	House, 3722 16th Street, South	3722 S. 16th Street	1920 - Single Dwelling 1935
000-1777	House, 3818 16th Street, South	3818 S. 16th Street	1920 - Single Dwelling 1936
000-1778	House, 3806 16th Street, South	3806 S. 16th Street	1930 - Single Dwelling 1936
000-1779 000-1780 000-1781 000-1782	House, 1616 Oakland Street, South House, 1620 Oakland Street, South House, 1615 Oakland Street, South House, 1621 Oakland Street, South	1616 S. Oakland Street 1620 S. Oakland Street 1615 S. Oakland Street 1621 S. Oakland Street	1935 Single Dwelling 1935 Single Dwelling 1935 Single Dwelling 1930- Single Dwelling
000-1783	House, 1703 Oakland Street, South	1703 S. Oakland Street	1935 1885- Single Dwelling
000-1784	House, 1707 Oakland Street, South	1707 S. Oakland Street	1900 1925– Single Dwelling
000-1785	House, 1508 Oakland Street, South	1508 S. Oakland Street	1935 1920– Single Dwelling
000-1786	House, 1507 Oakland Street, South	1507 S. Oakland Street	1935 1920 - Single Dwelling
000-1787	House, 1503 Oakland Street, South	1503 S. Oakland Street	1935 1920- Single Dwelling
000-1788	House, 1413 Oakland Street, South	1413 S. Oakland Street	1935 1925- Single Dwelling
000-1789	House, 1700 Nelson Street, South	1700 S. Nelson Street	1935 1920- Single Dwelling
000-1790	House, 1624 Nelson Street, South	1624 S. Nelson Street	1935 1920- Single Dwelling
000-1791	House, 1704 Nelson Street, South	1704 S. Nelson Street	1935 1920- Single Owelling
000-1792	House, 1625 Nelson Street, South	1625 S. Nelson Street	1935 1925- Single Owelling
000-1793	House, 1621 Nelson Street, South	1621 S. Nelson Street	1935 1915- Single Owelling
000-1794	House, 1701 Nelson Street, South	1701 S. Nelson Street	1930 1930- Single Owelling
000-1795	House, 1507 Monroe Street, South	1507 S. Monroe Street	1936 1890- Single Dwelling 1905
000-1796	House, 1615 Nelson Street, South	1615 S. Nelson Street	1905 1925 - Single Dwelling 1935

VOHR ID #	PROPERTY NAME	ADDRESS		(ESOURCE(S)
000-1797	House, 1418 Monroe Street, South	1418 S. Monroe Street		ingle Dwelling
000-1798	House, 1417 Monroe Street, South	1417 S. Monroe Street		Single Dwelling
000-1799	House, 1414 Glebe Road, South	1414 S. Glebe Road		Single Dwelling
000-1800	House, 1322 Glebe Road, South	1322 S. Glebe Road		ingle Dwelling
000-1801	House, 1504 Glebe Road, South	1504 S. Glebe Road		Single Dwelling
000-1802	House, 1314 Glebe Road, South	1314 S. Glebe Road		Single Owelling
000-1803	House, 3915 16th Street, South	<b>39</b> 15 S. 16th Street		Single Dwelling
000-1804	House, 1420 Glebe Road, South	1420 S. Glebe Road		Single Dwelling
000-1805 000-1806	House, 4015 16th Street, South House, 4003 16th Street, South	<b>40</b> 15 S. 16th Street <b>40</b> 03 S. 16th Street	1925 S	Single Dwelling Single Dwelling
000-1807	House, 4023 16th Street, South	4023 S. 16th Street	1930	Single Dwelling
000-1808	House, 4007 16th Street, South	4007 S. 16th Street	1935	Single Dwelling
000-1000	House, 4203 16th Street, South	4203 S. 16th Street		Single Dwelling
000-1810	House, 4019 16th Street, South	4019 S. 16th Street		Single Dwelling
000-1811	House, 4122 16th Street, South	4122 S. 16th Street		Single Dwelling
000-1812	House, 4205 16th Street, South	4205 S. 16th Street		Single Dwelling
000-1813	House, 4216 16th Street, South	<b>42</b> 16 S. 16th Street		Single Dwelling
000-1814	House, 4208 16th Street, South	4208 S. 16th Street		Single Dwelling
000-1815	House, 4223 16th Street, South	<b>4223</b> S. 16th Street		Single Dwelling
000-1816	House, 4220 16th Street, South	4220 S. 16th Street		Single Dwelling
000-1817 000-1818	House, 1508 Randolph Street, South House, 4207 16th Street, South	1508 S. Randolph Street 4207 S. 16th Street	1900 5	Single Dwelling Single Dwelling
000-1819	House, 1421 Randolph Street, South	1421 S. Randolph Street		Single Dwelling
000-1820	House, 1618 Randolph Street, South	1618 S. Randolph Street		Single Dwelling
000-1821	House, 1308 Randolph Street, South	1308 S. Randolph Street		Single Dwelling
000-1822 000-1823	House, 1504 Randolph Street, South House, 1415 Quincy Street, South	1504 S. Randolph Street 1415 S. Quincy Street	1850	Single Dwelling Single Dwelling
000-1824	House, 1310 Randolph Street, South	1310 S. Randolph Street		Single Dwelling
000-1825	House, 3917 14th Street, South	3917 S. 14th Street		Single Dwelling

Page No. 21

VDHR ID #	PROPERTY NAME	ADDRESS	DATE	RESOURCE(S)
000-1826	House, 3922 14th Street, South	3922 S. 14th Street		Single Dwelling
000-1827	House, 1625 Quincy Street, South	1625 S. Quincy Street		Single Dwelling
000-1828	House, 3918 14th Street, South	3918 S. 14th Street		Single Dwelling
000-1829	House, 4003 18th Street, South	4003 S. 18th Street		Single Dwelling
000-1830	House, 1620 Quincy Street, South	1620 S. Quincy Street		Single Dwelling
000-1831	Symond's House	4100 S. 18th Street		Single Dwelling
000-1832	House, 1700 Quincy Street, South	1700 S. Quincy Street		Single Dwelling
000-1833	House, 3538 18th Street, South	3538 S. 18th Street		Single Dwelling
000-1834	House, 4012 18th Street, South	4012 S. 18th Street		Single Dwelling
000-1835	House, 3530 18th Street, South	3530 S. 18th Street		Single Dwelling
000-1836 000-1837	House, 3730 13th Street, South House, 840 Wayne Street, South	3730 S. 13th Street 840 S. Wayne Street	1932 1925-	Single Dwelling Single Dwelling
000-1838	House, 817 Wayne Street, South	817 S. Wayne Street	1935 1920- 1930	Single Dwelling
000-1839 000-1840	House, 801 Wayne Street, South House, 809 Wayne Street, South	801 S. Wayne Street 809 S. Wayne Street	1925 1920-	Single Dwelling Single Dwelling
000-1841	House, 804 Vietch Street, South	804 S. Vietch Street		Single Dwelling
000-1842	House, 721 Wayne Street, South	721 S. Wayne Street	1925 1910- 1925	Single Dwelling
000-1843	House, 718 Vietch Street, South	718 S. Vietch Street		Single Dwelling
000-1844	House, 720 Vietch Street, South	720 S. Vietch Street		Single Dwelling
000-1845	House, 602 Adams Street, South	602 S. Adams Street		Single Dwelling
000-1846	House, 619 Adams Street, South	619 S. Adams Street		Single Dwelling
000-1847	House, 720 Adams Street, South	720 S. Adams Street		Single Dwelling
000-1848 000-1849	House, 803 Barton Street, South House, 841 Barton Street, South	803 S. Barton Street 841 S. Barton Street	1924 1920-	Single Dwelling Single Dwelling
000-1850	House, 802 Barton Street, South	802 S. Barton Street		Single Dwelling
000-1851	House, 729 Barton Street, South	729 S. Barton Street	1935 1920- 1935	Single Dwelling
000-1852	House, 819 Barton Street, South	819 S. Barton Street		Single Dwelling
000-1853 000-1854 000-1855	House, 723 Barton Street, South House, 804 Barton Street, South House, 707 Barton Street, South	723 S. Barton Street 804 S. Barton Street 707 S. Barton Street	1929 1936	Single Owelling Single Dwelling Single Owelling

Page No. 22

VOHR ID #	PROPERTY NAME	ADDRESS	DATE RESOURCE(S)
000-1856 000-1857	House, 717 Barton Street, South House, 635 Barton Street, South	717 S. Barton Street 635 S. Barton Street	1935 1940 Single Dwelling 1920- Single Dwelling
000-1858 000-1859	House, 701 Barton Street, South House, 631 Barton Street, South	701 S. Barton Street 631 S. Barton Street	1936 1930 Single Dwelling 1920- Single Dwelling 1935
000-1860 000-1861	House, 626 Barton Street, South House, 619 Barton Street, South	626 S. Barton Street 619 S. Barton Street	1925 Single Dwelling 1920- Single Dwelling 1935
000-1862	House, 627 Barton Street, South	627 S. Barton Street	1920- Single Dwelling 1930
000-1863	House, 615 Barton Street, South	615 S. Barton Street	1930 1920- Single Dwelling 1935
000-1864	House, 623 Barton Street, South	623 S. Barton Street	1935 1925- Single Dwelling 1935
000-1865	House, 630 Barton Street, South	630 S. Barton Street	1920 - Single Dwelling 1936
000-1866 000-1867	House, 609 Barton Street, South House, 702 Barton Street, South	609 S. Barton Street 702 S. Barton Street	1930 Single Dwelling 1920 - Single Dwelling 1936
000-1868	House, 606 Barton Street, South	606 S. Barton Street	1930 1920 - Single Dwelling 1930
000-1869	House, 710 Barton Street, South	710 S. Barton Street	1930 1920 - Single Dwelling 1935
000-1870	House, 614 Barton Street, South	614 S. Barton Street	1935 1925- Single Owelling 1935
000-1871	House, 504 Adams Street, South	504 S. Adams Street	1935 1920- Single Dwelling 1935
000-1872	House, 718 Barton Street, South	718 S. Barton Street	1923 - Single Dwelling 1926
000-1873	House, 322 Adams Street, South	322 S. Adams Street	1915- Single Dwelling 1930
000-1874	House, 616 Adams Street, South	616 S. Adams Street	1934 Single Dwelling
000-1875	House, 319 Adams Street, South	319 S. Adams Street	1890- Single Dwelling 1905
000-1876	House, 404 Adams Street, South	404 S. Adams Street	1920- Single Dwelling 1930
000-1877	House, 409 Adams Street, South	409 S. Adams Street	1890- Single Dwelling 1910
000-1878	House, 301 Adams Street, South	301 S. Adams Street	1910- Single Dwelling 1925
000-1879	House, 419 Adams Street, South	419 S. Adams Street	1890- Single Dwelling 1895
000-1880	House, 315 Adams Street, South	315 S. Adams Street	1900- Single Dwelling
000-1881	House, 416 Wayne Street, South	416 S. Wayne Street	1915 1900- Single Dwelling
000-1882	House, 403 Adams Street, South	403 S. Adams Street	1915 1890- Single Dwelling
000-1883	House, 402 Wayne Street, South	402 S. Wayne Street	1905 1900- Single Dwelling
000-1884	House, 415 Adams Street, South	415 S. Adams Street	1915 1905- Single Dwelling 1920

VOHR ID #	PROPERTY NAME	ADDRESS	DATE RESOURCE(S)
000-1885	House, 307 Adams Street, South	307 S. Adams Street	1885- Single Owelling 1900
000-1886	House, 507 Adams Street, South	507 S. Adams Street	1905 - Single Dwelling 1920
000-1887	House, 2321 2nd Street, South	2321 S. 2nd Street	1925- Single Dwelling 1935
000-1888	House, 412 Wayne Street, South	412 S. Wayne Street	1920- Single Dwelling 1930
000-1889 <b>0</b> 00-1890	House, 2417 2nd Street, South House, 300 Wayne Street, South	2417 S. 2nd Street 300 S. Wayne Street	1933 Single Dwelling 1895- Single Dwelling 1910
000-1891	House, 302 Barton Street, South	302 S. Barton Street	1910 1920- Single Dwelling 1935
000-1892	House, 405 Barton Street, South	405 S. Barton Street	1920- Single Dwelling 1930
000-1893	House, 310 Barton Street, South	310 S. Barton Street	1920- Single Dwelling 1935
000-1894	House, 412 Cleveland Street, South	412 S. Cleveland Stree	t 1895– Single Dwelling
000-1895	House, 305 Barton Street, South	305 S. Barton Street	1910 1920- Single Dwelling
000-1896	House, 308 Cleveland Street, South	308 S. Cleveland Stree	1936 t 1915- Single Dwelling
000-1897	House, 409 Barton Street, South	409 S. Barton Street	1930 1921– Single Dwelling 1929
000-1898	House, 210 Cleveland Street, South	210 S. Cleveland Stree	t 1880– Single Dwelling 1900
000-1899	House, 404 Cleveland Street, South	404 S. Cleveland Stree	t 1905 - Single Dwelling 1920
000-1900 000-1901	House, 2608 2nd Street, South House, 302 Cleveland Street, South	2608 S. 2nd Street 302 S. Cleveland Stree	1910 Single Dwelling t 1915- Single Dwelling 1930
000-1902	House, 300 Edgewood Street, South	300 S. Edgewood Street	
000-1903	House, 204 Cleveland Street, South	204 S. Cleveland Stree	t 1890- Single Dwelling 1905
000-1904 000-1905	House, 401 Edgewood Street, South House, 2800 2nd Street, South	401 S. Edgewood Street 2800 S. 2nd Street	
000-1906	House, 419 Edgewood Street, South	419 S. Edgewood Street	
000-1907	House, 209 Edgewood Street, South	209 S. Edgewood Street	1915- Single Dwelling 1930
000-1908	House, 412 Edgewood Street, South	412 S. Edgewood Street	1930 1920- Single Dwelling 1930
000-1909	House, 302 Edgewood Street, South	302 S. Edgewood Street	1890- Single Dwelling 1905
000-1910	House, 2808 5th Street, South	2808 S. 5th Street	1905- Single Dwelling 1906
000-1911	House, 420 Edgewood Street, South	420 S. Edgewood Street	
000-1912	House, 302 Wayne Street, South	302 S. Wayne Street	1890- Single Dwelling
000-1913	House, 406 Edgewood Street, South	406 S. Edgewood Street	1905 1920- Single Dwelling

Page No. 24

VOHR ID #	PROPERTY NAME	ADDRESS		DATE	RESOURCE(S)
000-1914	House, 2317 2nd Street, South		. 2nd Street	1935 1925-	Single Dwelling
000-1915 000-1916	House, 417 Fillmore Street, South Butler House		. Fillmore Street . 2nd Street		Single Dwelling Single Dwelling
000-1917	House, 203 Fillmore Street, South	203 S	. Fillmore Street		Single Dwelling
000-1918	House, 210 Barton Street, South	210 S	. Barton Street	1930 1940- 1945	Single Dwelling
000-1919	House, 2813 2nd Street, South	2813 S	. 2nd Street		Single Dwelling
000-1920	House, 306 Barton Street, South	306 S	. Barton Street		Single Dwelling
000-1921	House, 2805 2nd Street, South	2805 S	. 2nd Street		Single Dwelling
000-1922 000-1923	House, 316 Barton Street, South Hunter Station Finkelstein Store		. Barton Street . 2nd Street	1925	Single Dwelling Depot
000-1924	House, 303 Barton Street, South	303 S	. Barton Street		Single Dwelling
000-1925	House, 2525 2nd Street, South	<b>25</b> 25 S	. 2nd Street		Single Dwelling
000-1926	House, 401 Fillmore Street, South	401 S	. Fillmore Street		Single Dwelling
000-1927	House, 2700 1st Street, South	2700 S	. 1st Street		Single Owelling
000-1928	House, 2808 2nd Street, South	2808 S	. 2nd Street		Single Dwelling
000-1929	House, 2708 Ist Street, South	2708 S	. Ist Street		Single Dwelling
000-1930	House, 2701 2nd Street, South	2701 S	2nd Street		Single Dwelling
000-1931	House, 2315 1st Street, South	2315 S	. Ist Street		Single Dwelling
000-1932	House, 2415 1st Street, South	2415 S	. lst Street		Single Dwelling
000-1933	House, 113 Fillmore Street, South	113 S.	Fillmore Street		Single Dwelling
000-1934	House, 2701 1st Street, South	2701 S.	lst Street		Single Dwelling
000-1935	House, 7 Garfield Street, South	7 S.	Garfield Street	1910-	Single Dwelling
000-1936 000-1937	House, 2608 1st Street, South House, 19 Garfield Street, South		lst Street Garfield Street		Single Dwelling Single Owelling
000-1938	House, 2309 1st Street, South	2309 S.	lst Street	1910-	Single Dwelling
000-1939	House, 102 Garfield Street, South	102 S.	Garfield Street	1925 1915- 1930	Single Dwelling
000-1940 000-1941 000-1942	Dr. Holmes House House, 119 Garfield Street, South House, 17 Fenwick Street, South	119 S.	2nd Street Garfield Street Fenwick Street	1918 1927	Single Dwelling Single Dwelling Single Dwelling

VOHR ID #	PROPERTY NAME	ADDRESS	DATE RESOURCE(S)
000-1943	House, 125 Garfield Street, South	125 S. Garfield Street	1920- Single Owelling
000-1944	House, 101 Garfield Street, South	101 S. Garfield Street	1935 1925- Single Dwelling
000-1945	House, 3001 2nd Street, South	3001 S. 2nd Street	1935 1920- Single Dwelling
000-1946	House, 20 Garfield Street, South	20 S. Garfield Street	1936 1930 - Single Dwelling 1936
000-1947	House, 127 Highland Street, South	127 S. Highland Street	1895 - Single Dwelling 1910
000-1948	House, 107 Garfield Street, South	107 S. Garfield Street	1920 - Single Dwelling 1930
000-1949	House, 138 Garfield Street, South	138 S. Garfield Street	1930 1920- Single Dwelling 1935
000-1950	House, 116 Garfield Street, South	116 S. Garfield Street	1935 1920- Single Dwelling 1930
000-1951	House, 2909 2nd Street, South	2909 S. 2nd Street	1930 1920- Single Dwelling 1936
000-1952	House, 3017 2nd Street, South	3017 S. 2nd Street	1910- Single Dwelling 1925
000-1953	House, 108 Highland Street, South	108 S. Highland Street	1917 - Single Dwelling 1919
000-1954 000-1955	House, 111 Highland Street, South House, 18 Highland Street, South	<pre>111 S. Highland Street 18 S. Highland Street</pre>	1920 Single Dwelling 1920- Single Dwelling 1935
000-1956 000-1957	House, 132 Garfield Street, South House, 15 Highland Street, South	<ul><li>132 S. Garfield Street</li><li>15 S. Highland Street</li></ul>	1921 Single Dwelling 1920- Single Dwelling 1936
000-1958	House, 3103 2nd Street, South	3103 S. 2nd Street	1930 1910- Single Dwelling 1925
000-1959 0 <b>0</b> 0-1960	House, 7 Highland Street, South House, 130 Highland Street, South	7 S. Highland Street 130 S. Highland Street	1923 1934 Single Dwelling 1920- Single Dwelling 1930
000-1961	House, 302 Highland Street, South	302 S. Highland Street	1920- Single Dwelling
000-1962	House, 105 Highland Street, South	105 S. Highland Street	1935 1920- Single Dwelling
000-1963	House, 303 Highland Street, South	303 S. Highland Street	1930 1920- Single Dwelling 1935
000-1964	House, 12 Highland Street, South	12 S. Highland Street	1925 - Single Dwelling
000-1965	House, 3024 2nd Street, South	3024 S. 2nd Street	1935 1920- Single Dwelling
000-1966	House, 3100 Arlington Boulevard	3100 Arlington Boulevard	1935 1920- Single Dwelling
000-1967	House, 309 Highland Street, South	309 S. Highland Street	1930 1920- Single Dwelling
000-1968	House, 3107 2nd Street, South	3107 S. 2nd Street	1935 1920- Single Dwelling
000-1969	House, 407 Highland Street, South	407 S. Highland Street	1930 1915- Single Dwelling 1930
000-1970	House, 304 Highland Street, South	304 S. Highland Street	1930 - Single Owelling
000-1971	House, 504 Highland Street, South	504 S. Highland Street	1935 1920– Single Dwelling

VOHR ID #	PROPERTY NAME	ADDRESS	DATE RESOURCE(S)
000-1972	House, 3102 2nd Street, South	3102 S. 2nd Street	1935 1910- Single Dwelling
000-1973	House, 419 Highland Street, South	419 S. Highland Street	1925 1920- Single Dwelling
000-1974	House, 401 Highland Street, South	401 S. Highland Street	1935 1915– Single Dwelling
000-1975	House, 601 Highland Street, South	601 S. Highland Street	1925 1920– Single Dwelling
000-1976	House, 404 Highland Street, South	404 S. Highland Street	1935 1920 - Single Dwelling
000-1977	House, 3007 6th Street, South	3007 S. 6th Street	1930 1920- Single Dwelling
000-1978	House, 510 Highland Street, South	510 S. Highland Street	1935 1895- Single Dwelling
000-1979	House, 2915 6th Street, South	2915 S. 6th Street	1910 1920- Single Dwelling 1935
000-1980	House, 509 Highland Street, South	509 S. Highland Street	1935 1915- Single Dwelling 1925
000-1981	House, 612 Garfield Street, South	612 S. Garfield Street	1920- Single Dwelling 1935
000-1982	House, 615 Highland Street, South	615 S. Highland Street	1925- Single Dwelling 1935
000-1983	House, 626 Garfield Street, South	626 S. Garfield Street	1920- Single Dwelling 1935
000-1984 000-1985	House, 3004 6th Street, South House, 627 Garfield Street, South	3004 S. 6th Street 627 S. Garfield Street	1935 Single Dwelling 1920- Single Dwelling
000-1986	House, 2919 6th Street, South	2919 S. 6th Street	1936 1920- Single Dwelling
000-1987	House, 2915 7th Street, South	2915 S. 7th Street	1930 1947- Single Dwelling
000-1988	House, 3000 6th Street, South	3000 S. 6th Street	1950 1935 Single Dwelling
000-1989	House, 3115 7th Street, South	3115 S. 7th Street	1936- Single Dwelling 1942
000-1990	VDOT - Central Control Building	1440 Columbia Pike	1915- Single Dwelling 1930
000-1991	House, 3119 7th Street, South	3119 S. 7th Street	1936- Single Dwelling 1942
000-1992	House, 620 Garfield Street, South	620 S. Garfield Street	1930- Single Dwelling 1935
000-1993	House, 3211 7th Street, South	3211 S. 7th Street	1915- Single Dwelling 1930
000-1994	House, 615 Garfield Street, South	615 S. Garfield Street	1930- Single Dwelling 1936
000-1995	House, 713 Glebe Road, South	713 S. Glebe Road	1920- Single Dwelling 1935
000-1996	House, 516 Fillmore Street, South	516 S. Fillmore Street	1930 - Single Dwelling
000-1997	House, 807 Glebe Road, South	807 S. Glebe Street	1920- Single Dwelling 1935
000-1998 000-1999	House, 700 Highland Street, South House, 3414 8th Street, South	700 S. Highland Street 3414 S. 8th Street	1916 Single Dwelling 1920- Single Dwelling 1935

ARLINGTON COUNTY SURVEY: WUZIT OF PRIMARY RESOURCE, BY ID#

* OHW 10 *	ERTY MAME	ADORE	SS	H S	RCE(S)
000-5000	House, 3123 7th Street, South		S. 7th Street	920	Single Owelling
000-5001	House, 3418 8th Street, South	<b>%</b>	S. 8th Street	i i i i i i i i i i i i i i i i i i i	Single Dwelling
2002-000	House, 3215 7th Street, South	323	S. 7th Street	n ch n ch n ch n ch n ch n ch n ch n ch	Single Dwelling
000-2003	House, 5941 4th Street, South	598	S. 4th Street	က်တိုင် ကိုတိုင်	Single Dwelling
000-2004	House, 719 Glebe Road, South	on	S. Glebe Road		Single Dwelling
000-2005	House, 3513 8th Street, South	3213	S. 8th Street	2 2 2 2 2 2 2 2 2 2 2 2 2 2 2 2 2 2 2	Single Dwelling
000-5008	House, 801 Glebe Road, South	80	S. Glebe Road	ကယ် င ဘီတီင ဘီတီင	Single Dwelling
000-5007	House, 815 Lincoln Street, South	တ	S. Lincoln Street	, , , , , ,	Single Dwelling
000-2008	House, 802 Glebe Road, South	802	S. Glebe Road		Single Dwelling
000-5000	House, 819 Lincoln Street, South	8	S. Lincoln Street		Single Owelling
000-5010	House, 3508 8th Street, South	3508	S. 8th Street	200	Single Dwelling
000-2011	House, 3424 9th Street, South	3424	S. 9th Street	200	Single Dwelling
000-2012 000-2013	House, 2810 Arlington Ridge Road,	207 200 200 200 200 200 200 200 200 200	S. 8th Street S. Arlington Ridge		Single Dwelling Single Dwelling
000-2014	House, 3507 8th Street, South	350 350 20	S. 8th Street	, 2005 2005	Single Dwelling
000-2015	House, 2818 Arlington Ridge Road,	00 7 00 00 00 00	S. Arlington Ridge	100 100 100 100 100 100 100 100 100 100	Single Dwelling
000-2016	House, 3511 8th Street, South		S. 8th Street	105 105 105	Single Dwelling
000-2017	\$2.5	3435	S. 8th Street		Single Dwelling
000-2018	House, 809 Lincoln Street, South	808	S. Lincoln Street	3 5 5 6 4	Single Dwelling
000-2019	House, 2000 6th Street, South	2000	S. 6th Street	200 c	Single Dwelling
0707-000	House, 2804 Arlington Ridge Road,	2802	S. Arlington Ridge	1 0 0 0 0 0 0 0 0	Single Dwelling
000-2021	House, 2033 6th Street, South	203 203 203 203 203	S. 6th Street	, c 200 200 200 200 200 200 200 200 200 20	Single Dwelling
000-2022	House, 2814 Arlington Ridge Road,	\\\\\\\\\\\\\\\\\\\\\\\\\\\\\\\\\\\\\\	S. Arlington Ridge		Single Dwelling
000-2023	House, 3610 Arlington Boulevard	3610	Arlington Boulevard	i in c	Single Dwelling
000-2024	House, 2822 Arlington Ridge Road,	22 20 20 20 20	S. Arlington Ridge	200 200 200 200 200 200 200 200 200 200	Single Dwelling
000-5025	House, 3602 Arlington Boulevard	3602	Arlington Boulevard	in c	Single Dwelling
000-2026	House, 2807 Arlington Ridge Road,	7807	S. Arlington Ridge		Single Dwelling
000-2027	House, 3516 Arlington Boulevard	5 KM 5 KM 5 KM 5 KM	Arlington Boulevard	1 kg 1 kg	Single Dwelling

VOHR ID #	PROPERTY NAME	ADDRESS		RESOURCE(S)
*****			1940	******
000-2028	House, 2020 6th Street, South	2020 S. 6th Street	1935- 1945	Single Owelling
000-2029	House, 3530 22nd Street, South	3530 S. 22nd Street	1915- 1930	Single Dwelling
000-2030	House, 2001 6th Street, South	2001 S. 6th Street		Single Owelling
000-2031	House, 3501 7th Street, South	3501 S. 7th Street		Single Owelling
000-2032	House, 311 Fillmore Street, South	311 S. Fillmore Street		Single Dwelling
000-2033	House, 3511 7th Street, South	3511 S. 7th Street		Single Dwelling
000-2034	House, 3606 Arlington Boulevard	3606 Arlington Boulevard		Single Owelling
000-2035	House, 3523 7th Street, South	3523 S. 7th Street		Single Owelling
000-2036	House, 3524 Arlington Boulevard	3524 Arlington Boulevard		Single Owelling
000-2037	House, 3619 7th Street, South	3619 S. 7th Street		Single Owelling
000-2038	House, 3520 Arlington Boulevard	3520 Arlington Boulevard		Single Dwelling
000-2039	House, 3616 7th Street, South	3616 S. 7th Street 2116 S. Nelson Street	1927	Single Dwelling
000-2040 000-2041	True Salvation Temple Arlington Baptist Church	2116 S. Nelson Street 3600 S. 7th Street		Synagogue Church
000-2042	House, 2143 Nelson Street, South	2143 S. Nelson Street		Single Dwelling
000-2043	House, 3528 6th Street, South	3528 S. 6th Street		Single Dwelling
000-2044	House, 1919 Monroe Street, South	1919 S. Monroe Street		Single Dwelling
000-2045	House, 612 Glebe Road, South	612 S. Glebe Road		Single Dwelling
000-2046	House, 700 Glebe Road, South	700 S. Glebe Road		Single Dwelling
000-2047	House, 3608 8th Street, South	3608 S. 8th Street		Single Dwelling
000-2048	House, 3519 7th Street, South	3519 S. 7th Street	1932	Single Dwelling
000-2049	House, 3809 8th Street, South	3809 S. 8th Street	1936	Single Dwelling
000-2050	House, 3615 7th Street, South	3615 S. 7th Street	1915- 1930	Single Dwelling
000-2051	House, 3830 8th Street, South	3830 S. 8th Street	1926 1928	Single Dwelling Single Dwelling
000-2052 <b>0</b> 00-2053	House, 3707 7th Street, South House, 3836 8th Street, South	3707 S. 7th Street 3836 S. 8th Street	1920-	Single Dwelling
000-2054	House, 3704 7th Street, South	3704 S. 7th Street	1936 1925- 1930	Single Dwelling
000-2055	House, 3915 9th Street, South	3915 S. 9th Street	1920	Single Dwelling
000-2056	House, 3526 7th Street, South	3526 S. 7th Street	1920- 1935	Single Dwelling
000-2057	House, 4007 9th Street, South	4007 S. 9th Street		Single Dwelling

Page No. 29

ARLINGTON COUNTY SURVEY: WUZIT OF PRIMARY RESOURCE BY ID#

VDHR ID #	PROPERTY NAME	ADDRESS	DATE RESOURCE(S)
000-2058 000-2059	House, 3606 6th Street, South House, 3423 7th Street, South	3606 S. 6th Street 3423 S. 7th Street	1936 1938 Single Dwelling 1920– Single Dwelling
000-2060	House, 3527 6th Street, South	3527 S. 6th Street	1936 1920– Single Dwelling 1930
000-2061	House, 3057 7th Street, South	3057 S. 7th Street	1930 1920– Single Dwelling 1936
000-2062	House, 3600 8th Street, South	3600 S. 8th Street	1920- Single Dwelling 1930
000-2063	House, 3531 7th Street, South	3531 S. 7th Street	1920- Single Dwelling 1936
000-2064	House, 3717 8th Street, South	3717 S. 8th Street	1920 - Single Dwelling 1935
000-2065	House, 3712 7th Street, South	3712 S. 7th Street	1920 - Single Dwelling 1930
000-2066	House, 3704 8th Street, South	3704 S. 8th Street	1920 - Single Dwelling 1936
000-2067	House, 3608 7th Street, South	3608 S. 7th Street	1920 - Single Dwelling 1930
000-2068	House, 3814 8th Street, South	<b>38</b> 14 S. 8th Street	1930- Single Dwelling 1940
000-2069 000-2070	House, 3524 7th Street, South House, 3834 8th Street, South	3524 S. 7th Street 3834 S. 8th Street	1925 Single Dwelling 1920– Single Dwelling 1936
000-2071	House, 3514 7th Street, South	3514 S. 7th Street	1925- Single Dwelling 1936
000-2072	House, 3918 8th Street, South	3918 S. 8th Street	1920 - Single Dwelling 1930
000-2073	House, 3516 6th Street, South	3516 S. 6th Street	1920- Single Dwelling 1936
000-2074	House, 4001 9th Street, South	4001 S. 9th Street	1925- Single Dwelling 1936
000-2075	House, 3504 6th Street, South	3504 S. 6th Street	1925 - Single Dwelling 1936
000-2076	House, 3903 9th Street, South	<b>390</b> 3 S. <b>9</b> th Street	1920 - Single Dwelling 1936
000-2077	House, 3517 8th Street, South	<b>35</b> 17 S. 8th Street	1920- Single Dwelling 1936
000-2078	House, 903 Quincy Street, South	903 S. Quincy Street	1925 - Single Dwelling 1936
000-2079	House, 912 Quincy Street, South	912 S. Quincy Street	1920 - Single Dwelling 1936
000-2080	House, 3829 9th Street, South	3829 S. 9th Street	1920 - Single Dwelling 1936
000-2081	House, 3914 9th Street, South	3914 S. 9th Street	1920 - Single Dwelling 1936
000-2082	House, 3709 9th Street, South	3709 S. 9th Street	1925- Single Dwelling 1936
000-2083	House, 3713 9th Street, South	3713 S. 9th Street	1920 - Single Dwelling 1936
000-2084	House, 812 Glebe Road, South	812 S. Glebe Road	1925 - Single Dwelling 1935
000-2085	House, 3705 9th Street, South	3705 S. 9th Street	1920 - Single Owelling

Page No. 30

VOHR ID #	PROPERTY NAME	ADDRESS	DATE RESOURCE(S)
000-2086	House, 3818 8th Street, South	3818 S. 8th Street	1930 1920– Single Dwelling
000-2087	House, 816 Glebe Road, South	816 S. Glebe Road	1930 1925- Single Dwelling
000-2088	House, 3908 8th Street, South	3908 S. 8th Street	1936 1920- Single Dwelling
000-2089 000-2090	House, 832 Glebe Road, South House, 3912 8th Street, South	832 S. Glebe Road 3912 S. 8th Street	1930 1925 Single Dwelling 1920– Single Dwelling 1935
000-2091	House, 3417 9th Street, South	3417 S. 9th Street	1920- Single Dwelling 1930
000-2092	House, 827 Quincy Street, South	827 S. Quincy Street	1920- Single Dwelling 1935
000-2093	House, 3515 9th Street, South	3515 S. 9th Street	1920- Single Dwelling 1930
000-2094	House, 3911 9th Street, South	3911 S. 9th Street	1920- Single Dwelling 1935
000-2095	House, 3517 9th Street, South	3517 S. 9th Street	1920- Single Dwelling 1930
000-2096	House, 902 Quincy Street, South	902 S. Quincy Street	1925- Single Dwelling 1935
000-2097	House, 3603 9th Street, South	3603 S. 9th Street	1920- Single Dwelling 1930
000-2098	House, 918 Quincy Street, South	918 S. Quincy Street	1920- Single Dwelling 1935
000-2099	House, 3609 9th Street, South	3609 S. 9th Street	1920- Single Dwelling 1930
000-2100	House, 3832 9th Street, South	3832 S. 9th Street	1920 - Single Dwelling 1930
000-2101	House, 3613 9th Street, South	3613 S. 9th Street	1920- Single Dwelling 1936
000-2102	House, 842 Glebe Road, South	842 S. Glebe Road	1920- Single Dwelling 1930
000-2103	House, 3617 9th Street, South	3617 S. 9th Street	1920- Single Dwelling 1936
000-2104	House, 848 Glebe Road, South	848 S. Glebe Road	1920 - Single Dwelling 1930
000-2105	House, 3701 9th Street, South	3701 S. 9th Street	1920- Single Dwelling 1936
000-2106	House, 816 Lincoln Street, South	816 S. Lincoln Street	1920- Single Dwelling 1930
000-2107	House, 820 Glebe Road, South	820 S. Glebe Road	1920- Single Dwelling 1936
000-2108	House, 3508 9th Street, South	3508 S. 9th Street	1920- Single Dwelling 1930
000-2109	House, 824 Glebe Road, South	824 S. Glebe Road	1920- Single Dwelling 1936
000-2110	House, 912 Monroe Street, South	912 S. Monroe Street	1920 - Single Dwelling 1935
000-2111	House, 3409 9th Street, South	3409 S. 9th Street	1920- Single Dwelling 1936
000-2112	House, 3520 9th Street, South	3520 S. 9th Street	1925- Single Dwelling 1935

VDHR ID #	PROPERTY NAME	ADDRESS	DATE RESOURCE(S)	. 602 600
000-2113	House, 3503 9th Street, South	3503 S. 9th Street	1920- Single Dwelli 1936	
000-2114	House, 3616 9th Street, South	3616 S. 9th Street	1920- Single Dwelli 1930	ng
000-2115	House, 3516 9th Street, South	3516 S. 9th Street	1910- Single Dwelli 1925	ng
000-2116	House, 825 Monroe Street, South	825 S. Monroe Street	1910- Single Dwelli 1925	ng
000-2117	House, 918-922 Monroe Street, South All American Imports	918 S. Monroe Street	1921 - Single Dwelli 1929	ng
000-2118	House, 3416 9th Street, South	3416 S. 9th Street	1920 - Single Dwelli 1930	ng
000-2119	House, 3612 9th Street, South	3612 S. 9th Street	1920- Single Dwelli 1936	ng
000-2120	House, 904 Glebe Road, South	904 S. Glebe Road	1920- Single Dwelli 1930	ng
000-2121	House, 3616 8th Street, South	3616 S. 8th Street	1915- Single Dwelli 1930	ng
000-2122	House, 911 Randolph Street, South	911 S. Randolph Street	1920 - Single Dwelli 1935	ng
000-2123	House, 919 Monroe Street, South	919 S. Monroe Street	1936 - Single Dwelli 1945	ng
000-2124	House, 5812 1st Street, South	5812 S. 1st Street	1905- Single Dwelli 1920	ng
000-2125	House, 902 Glebe Road, South	902 S. Glebe Road	1920- Single Dwelli 1936	ng
000-2126	House, 102 Kensington Street, South	102 S. Kensington Street	1890- Single Dwelli 1905	ng
000-2127	House, 3518 8th Street, South	3518 S. 8th Street	1936- Single Dwelli 1937	ng
000-2128	House, 103 Kensington Street, South	103 S. Kensington Street	1895- Single Dwelli 1910	ng
000-2129	House, 5806 1st Street, South	5806 S. 1st Street	1920- Single Dwelli 1936	ing
000-2130	The Gables •	6 S. Kensington Street	1880- Single Dwelli 1895	inģ
000-2131	House, 16 Lexington Street, South		. 1920- Single Dwelli . 1936	ing
000-2132	Arlington Village Center	2500 Columbia Pike	1936- Shopping Cent 1942	ter
000-2133 000-2134	Olcott House Shepherd House	5608 S. Ist Street 5527 S. 3rd Street	1900 Single Dwelli 1914- Single Dwelli	
000-2135	Schaaf House	5729 S. 2nd Street	1925 1880 Single Dwelli 1891 Single Dwelli	
000-2136 000-2137	King-Hilder House House, 5803 2nd Street, South	5501 S. 3rd Street 5803 S. 2nd Street	1920- Single Dwelli 1936	
000-2138	House, 5833 5th Street, South	5833 S. 5th Street	1920- Single Owelli 1935	ing
000-2139 000-2140	House, 5520 3rd Street, South House, 418 Carlin Springs Road, South	5520 S. 3rd Street 418 S. Carlin Springs Road	1880 Single Dwelli 1930- Single Dwelli 1936	
000-2141	House, 303 Illinois Street, South	303 S. Illinois Street	1920- Single Dwelli 1936	ing

VOHR IO #	PROPERTY NAME	ADDRESS	DATE RESOURCE(S)
000-2142 000-2143	House, 500 Jefferson Street, South Jarvo House		
000-2144	House, 4029 Columbia Pike	4029 Columbia Pike	1920 - Single Dwelling
000-2145	Deavers House	610 S. Carlin Springs Road	1915- Single Dwelling 1930
000-2146	House, 5816 1st Street, South	5816 S. 1st Street	1905- Single Dwelling 1920
000-2147	House, 310 4th Street, South House, 310A-B 4th Street, South	310 S. 4th Street 310A S. 4th Street 310B S. 4th Street	1900- Single Dwelling 1915
000-2148	Jones-Boyd House	5740 Arlington Boulevar	d 1885- Single Dwelling 1900
000-2149	Binsett House	5907 S. 5th Road	1880- Single Dwelling 1890
000-2150	House, 5629 1st Street, South	5629 S. 1st Street	1920 - Single Dwelling 1935
000-2151	House, 4015 7th Street, South	4015 S. 7th Street	1920- Single Dwelling 1936
000-2152	House, 5716 2nd Street, South	5716 S. 2nd Street	1915- Single Owelling 1930
000-2153	House, 902 Taylor Street, South	902 S. Taylor Street	1885 - Single Dwelling 1900
000-2154	House, 201 Lexington Street, South	201 S. Lexington Stree	t 1915- Single Dwelling 1930
000-2155 000-2156	House, 4406 9th Street, South House, 5809 2nd Street, South	4406 S. 9th Street 5809 S. 2nd Street	1898 Single Dwelling 1920– Single Dwelling 1935
000-2157	House, 819 Wakefield Street, South	819 S. Wakefield Stree	t 1905- Single Dwelling 1917
000-2158	House, 5619 4th Street, South	5619 S. 4th Street	1895 - Single Dwelling 1910
000-2159	Malpes House	4508 S. 8th Street	1900– Single Dwelling 1915
000-2160 000-2161	Mitchell House House, 4413 8th Street, South	5516 S. 4th Street 4413 S. 8th Street	1888 Single Dwelling 1920– Single Dwelling 1936
000-2162 000-2163	Parham-Boster House House, <b>4318</b> 8th Street, South	5433 S. 3rd Street 4318 S. 8th Street	1894 Single Dwelling 1920 - Single Dwelling 1936
000-2164	House, 4029 8th Street, South	4029 S. 8th Street	1936- Single Dwelling 1942
000-2165 000-2166	House, 4301 8th Street, South House, 920 Taylor Street, South	4301 S. 8th Street 920 S. Taylor Street	1927 Single Dwelling 1930- Single Dwelling 1936
000-2167	House, 4008 8th Street, South	4008 S. 8th Street	1936- Single Dwelling 1942
000-2168	House, 924 Taylor Street, South	924 S. Taylor Street	1920- Single Dwelling 1935
000-2169	House, 915 Taylor Street, South	915 S. Taylor Street	1920- Single Dwelling 1936
000-2170	House, 4405 9th Street, South	4405 S. 9th Street	1895- Single Dwelling 1910

VDHR ID #	PROPERTY NAME	ADDRESS	DATE	7 7
000-2171 000-2172	House, 4312 9th Street, South House, 4413 9th Street, South	4312 S. 9th Street 4413 S. 9th Street	1934	Single Dwelling Single Dwelling
000-2173 000-2174	Davis House House, 912 Taylor Street, South	4516 S. 8th Street 912 S. Taylor Street	1931	Single Dwelling Single Dwelling
000-2175	House, 4404 8th Street, South	4404 S. 8th Street		Single Dwelling
000-2176 000-2177	House, 4500 8th Street, South House, 4313 8th Street, South	4500 S. 8th Street 4313 S. 8th Street	1909	Single Owelling Single Owelling
000-2178	House, 4401 8th Street, South	4401 S. 8th Street		Single Dwelling
000-2179 000-2180	House, 632 Taylor Street, South House, 704 Taylor Street, South	632 S. Taylor Street 704 S. Taylor Street	1927 1920 - 1930	Single Dwelling Single Dwelling
000-2181	House, 4316 6th Street, South	4316 S. 6th Street		Single Dwelling
000-2182	House, 614 Taylor Street, South	614 S. Taylor Street		Single Dwelling
000-2183	House, 4400 6th Street, South	4400 S. 6th Street		Single Dwelling
000-2184	House, 4401 6th Street, South	4401 S. 6th Street		Single Dwelling
000-2185	House, 4410 6th Street, South	4410 S. 6th Street		Single Dwelling
000-2186	House, 4404 6th Street, South	4404 S. 6th Street		Single Dwelling
000-2187	House, 4414 6th Street, South	4414 S. 6th Street		Single Dwelling
000-2188 000-2189	House, 4411 6th Street, South House, 510 Wakefield Street, South	4411 S. 6th Street 510 S. Wakefield Stree	1926	Single Dwelling Single Dwelling
000-2190	House, 4503 6th Street, South	4503 S. 6th Street		Single Dwelling
000-2191	House, 506 Wakefield Street, South	506 S. Wakefield Street		Single Dwelling
000-2192	House, 4504 6th Street, South	4504 S. 6th Street		Single Dwelling
000-2193	House, 412 Wakefield Street, South	412 S. Wakefield Street	1920- 1936	Single Dwelling
000-2194	House, 4508 6th Street, South	4508 S. 6th Street		Single Dwelling
000-2195	Fillmore Gardens Shopping Center Fillmore Shopping Center Attila's Turkish Restaurant Cecelia's Restaurant & Night Club Comic Book Store Nails For You CVS Pharmacy Sandy's Bloomers, Inc.	2601 Columbia Pike 2601 Columbia Pike 2611 Columbia Pike 2603 Columbia Pike 2607 Columbia Pike 2615 Columbia Pike 2617 Columbia Pike 2619 Columbia Pike 2705 Columbia Pike	1948	Shopping Center
000-2196	House, 624 Taylor Street, South	624 S. Taylor Street	1920- 1930	Single Dwelling

VOHR ID #	PROPERTY NAME	ADDRE	SS	DATE	RESOURCE(S)
000-2197	Arlington Post Office Ski Chalet		Columbia Pike		Post Office
000-2198	House, 4303 6th Street, South	4303	S. 6th Street		Single Dwelling
000-2199	Commercial Building, 919-927 Walter Reed Drive, South and 2801	Orive			Commercial Building
000-2200	-2811 Columbia Pike House, 509 Taylor Street, South	2801 509	Columbia Pike S. Taylor Street	1900- 1915	Single Dwelling
000-2201	Old Dominion Bank Bohsali Lebanese Restaurant	2900	Columbia Pike	1900	Commercial Building
000-2202 000-2203	House, 412 Taylor Street, South Arlington Hardware	412 2920	S. Taylor Street Columbia Pike	1927 1920	Single Dwelling Commercial Building
000-2204	House, 408 Taylor Street, South	408	S. Taylor Street	1923- 1925	Single Öwelling
000-2205	Charles Building Specialty Cleaners Community Insurance	3008	Columbia Pike	1937	Commercial Building
000-2206	Beathz International Hair Salon House, 4313 4th Street, South	4313	S. 4th Street	1920- 1930	Single Dwelling
000-2207 000-2208	Westmont Shopping Center House, 4317 4th Street, South	3233 4317	Columbia Pike S. 4th Street	1940	Shopping Center Single Dwelling
000-2209	House, 2910 16th Street, South	2910	S. 16th Street		Single Owelling
000-2210	Arlington Animal Hospital	2624	Columbia Pike		Commercial Building
000-2211	House, 3136 17th Street, South	3136	S. 17th Street		Single Dwelling
000-2212	Birds 'N Things	2628	Columbia Pike		Commercial Building
000-2213	House, 3126 17th Street, South	3126	S. 17th Street		Single Ďwelling
000-2214	Arlington Theater Arlington Cinema and Drafthouse Canton Gourmet Express Venus Stereo Systems Columbia Pike Artist Studio Karin's Hair-Nail Salon Don Alberto's Piza Edgardo's Pizza	2903 2911 2901 922 930 928 926	Columbia Pike Columbia Pike Columbia Pike Walter Reed Drive Walter Reed Drive Walter Reed Drive Walter Reed Drive	1939	Theatre
000-2215	House, 3112 17th Street, South	3112	S. 17th Street	1905- 1920	Single Owelling
000-2216	St. Coletta Thrift Store	2919	Columbia Pike		Commercial Building
000-2217	House, 2918 17th Street, South	2918	S. 17th Street		Single Dwelling
000-2218	A & P. Food Store 7-11 Convience Store/El Puerto Restaurant/Pupusas	3003	Columbia Pike	1938	Commercial Building
000-2219 <b>00</b> 0-2220	Arlington Presbyterian Church House, 2912 16th Street, South	3507 2912	Columbia Pike S. 16th Street	1930 1925-	Church Single Owelling

VDHR ID #	PROPERTY NAME	ADDRESS	DATE RESOURCE(S)		*
000-2221	Arlington United Methodist Church	716 S. Glebe Road	1935 1945- Church 1947	1945-	
000-2222	House, 2804 16th Street, South	2804 S. 16th Street	1920- Single Dwelling 1930	1920-	ř.
000-2223	House, 4503 4th Street, South	4503 S. 4th Street	1925- Single Dwelling 1935	1925-	a a
000-2224 000-2225	House, 3134 17th Street, South House, 4414 4th Street, South	3134 S. 17th Street 4414 S. 4th Street	1922 Single Dwelling 1915- Single Dwelling 1930	1922 1915-	
000-2226	House, 3120 17th Street, South	3120 S. 17th Street	1920 - Single Dwelling 1930	1920-	3
000-2227	House, 4510 4th Street, South	4510 S. 4th Street	1915- Single Dwelling 1930	1915-	3
000-2228	House, 3100 17th Street, South	3100 S. 17th Street	1920- Single Dwelling 1930	1920-	), deve
000-2229	House, 4419 4th Street, South	4419 S. 4th Street	1920 - Single Dwelling 1930	1920-	ļ
000-2230	House, 2900 17th Street, South	2900 S. 17th Street	1905- Single Dwelling	1905-	3
000-2231	House, 4406 4th Street, South	4406 S. 4th Street	1920- Single Owelling	1920-	]
000-2232	House, 811 Stafford Street, South	811 S. Stafford Street	1918- Single Dwelling	1918-	J
000-2233	House, 4418 4th Street. South	4418 S. 4th Street	1920- Single Dwelling	1920-	j
000-2234	House, 404 Wakefield Street, South	404 S. Wakefield Street	. 1920 - Single Dwelling - 1930	1920-	3
000-2235	House, 609 Wakefield Street, South	609 S. Wakefield Street	: 1930- Single Dwelling - 1936	1930-	3
000-2236	House, 616 Wakefield Street, South	616 S. Wakefield Street	: 1920- Single Owelling 1930	1920-	3
000-2237 000-2238	House, 624 Wakefield Street, South House, 400 Wakefield Street, South	624 S. Wakefield Street 400 S. Wakefield Street	: 1935 Single Dwellin	1935 1920-	
000-2239 000-2240	House, 602 Wakefield Street, South House, 620 Wakefield Street, South	602 S. Wakefield Street 620 S. Wakefield Street		1908 1920-	
000-2241 000-2242	House, 632 Wakefield Street, South House, 712 Wakefield Street, South	632 S. Wakefield Street 712 S. Wakefield Street		1925 1924-	
000-2243	Blessed Vietnamese Martyrs Church	915 S. Wakefield Street		1920-	
000-2244	and Day Care Center House, 4838 9th Street, South	<b>483</b> 8 S. 9th <b>S</b> treet	1920- Single Dwellin	1920-	ĝ
000-2245	House, 806 Wakefield Street, South	806 S. Wakefield Stree	: 1940 - Single Dwellin 1945	1940-	g
000-2246 000-2247 000-2248	McMahon-Daniels House Doremus-Marye House House, 4713 8th Road, South	5719 S. 3rd Street 902 S. Buchanan Street 4713 S. 8th Road	1922 Single Dwellin 1892 Single Dwellin 1900- Single Dwellin	1922 1892 1900-	g
000-2249	House, 809 Buchanan Street, South	809 S. Buchanan Street	1917 1900- Single Dwellin	1900-	g
000-2250	House, 4812 8th Street, South	<b>48</b> 12 S. 8th Street	1915 1890- Single Dwellin		g

ARLINGTON COUNTY SURVEY: WUZIT OF PRIMARY RESOURCE BY ID#

VOHR ID #	PROPERTY NAME	ADDRESS	DATE RESOURCE(S)
	#		1910
000-2251	House, 4700 8th Street, South	4700 S. 8th Street	1895- Single Dwelling
000-2252	House, 4616 8th Street, South	4616 S. 8th Street	1910 1905– Single Dwelling 1920
000-2253	House, 4609 8th Street, South	4609 S. 8th Street	1920 - Single Dwelling 1936
000-2254	House, 4713 7th Street, South	4713 S. 7th Street	1915- Single Dwelling 1930
000-2255	Barcroft School Barcroft Elementary School	625 S. Wakefield Street	
000-2256	Walter Ker Handy House	4712 S. 8th Road	1908 Single Dwelling
000-2257	House, 4708 8th Street, South	4708 S. 8th Street	1928 Single Dwelling
000-2258	House, 4709 7th Street, South	4709 S. 7th Street	1915- Single Dwelling 1930
000-2259	House, 4717 7th Street, South	4717 S. 7th Street	1920 - Single Owelling 1930
000-2260	House, 4705 7th Street, South	4705 S. 7th Street	1920- Single Dwelling 1935
000-2261	House, 4701 7th Street, South	4701 S. 7th Street	1905 - Single Dwelling 1920
000-2262	House, 701 Wakefield Street, South	701 S. Wakefield Street	1915 - Single Owelling 1930

1020 RECORDS IN THIS REPORT

Phase II Architectural Survey Report of Arlington County, Virginia Traceries, 1997 Page 113

# ARLINGTON COUNTY SURVEY: INVENTORY OF ALL PROPERTIES BY DATE WITH STYLE

VOHR ID #	PROPERTY NAME	DATE	ARCHITECTURAL STYLE
000-1757 000-1327	Travers Family Cemetery Sunnydale Farm	1837	No Style Listed Gothic Revival Queen Anne
000-2017	Springhill Farm Alcova	1847-1860	Classical Revival Greek Revival
000-1765 000-1822	Kollmeyer-Corbett House House, 1504 Randolph Street, South	1850-1860 1850	Colonial Revival Other
000-1932 000-1659	House, 2415 1st Street, South House, 1606 11th Street, South House, 1606 12th Street, South		Italianate Greek Revival
000-1916 000-1831	Butler House Symond's House		Queen Anne Gothic Revival
000-1898 000-2130	House, 210 Cleveland Street, South The Gables	1880-1900	Colonial Revival Queen Anne
000-2135 000-2139	Schaaf House House, 5520 3rd Street, South	1880 1880	Italianate
000-2149	Binsett House House, 1102 Queen Street, South	1880-1890	Colonial Revival Italianate
000-1651 000-1655	House, 1541 11th Street, South House, 3535 16th Street, South	1885-1900	Queen Anne Queen Anne
000-1759 000-1783	House, 1703 Oakland Street, South	1885-1900	Greek Revival Queen Anne
000-1885 000-2148	House, 307 Adams Street, South Jones-Boyd House	1885-1900	Queen Anne Colonial Revival
000-2153 000-2160	House, 902 Taylor Street, South Mitchell House	1888	Queen Anne Greek Revival
000-1658 000-1728	House, 1533 llth Street, South Miles Munson House ACRI- Arlington City Community Residences		Colonial Revival
000-1795 000-1798	House, 1507 Monroe Street, South House, 1417 Monroe Street, South		Queen Anne Queen Anne
000-1804	House, 1420 Glebe Road, South House, 319 Adams Street, South	1890-1905	Queen Anne Queen Anne
000-1875 000-1877	House, 409 Adams Street, South	1890-1910	Queen Anne Queen Anne
000-1879 000-1882	House, 419 Adams Street, South House, 403 Adams Street, South	1890-1905	Queen Anne Queen Anne
000-1903 000-1909	House, 204 Cleveland Street, South House, 302 Edgewood Street, South	1890-1905	Queen Anne Colonial Revival
000-1912 000-1923	House, 302 Wayne Stmeet, South Hunter Station Finkelstein Store	1890-1905	Other
000-1926 <b>0</b> 00-2126	House, 401 Fillmore Street, South House, 102 Kensington Street, South	1890-1905	Queen Anne Queen Anne
000-2250 000-2136	House, 4812 8th Street, South King-Hilder House	1890-1910 1891	Gothic Revival Queen Anne
000-2247 000-2162	Doremus-Marye House Parham-Boster House	1892 1894	Queen Anne Queen Anne
000-2102	House, 1210 Walter Reed Drive, South		Queen Anne
000-1700 000-1713 000-1716 000-1730 000-1744	House, 3007 12th Street, South House, 3018 12th Street, South House, 3014 12th Street, South House, 1216 Glebe Road, South House, 3614 14th Street, South	1895-1910 1895-1905 1895-1910	Queen Anne Queen Anne Queen Anne Queen Anne Queen Anne

VOHR ID #	PROPERTY NAME	DATE	ARCHITECTURAL STYLE
000-1799	Harris 1818 Claba Bood Court	1005 1010	Ougan Anna
000-1827	House, 1625 Ouincy Street, South	1895-1910	Queen Anne
000-1890	House, 300 Wayne Street, South	1895-1910	Queen Anne
000-1894	House, 412 Cleveland Street, South	1895-1910	Other
000-1919	House, 2813 2nd Street, South	1895-1910	Queen Anne
000-1947	House, 1414 Grebe Road, South House, 1625 Quincy Street, South House, 300 Wayne Street, South House, 412 Cleveland Street, South House, 2813 2nd Street, South House, 127 Highland Street, South	1895-1910	Queen Anne
000-1978	House, 510 Highland Street, South	1892-1910	COLOURAL INCARAGE
*** ***	Illiano FOA3 AAA CAranaa Farrah	1005 1010	Queen Anne
000-2003	House, 5941 4th Street, South House, 311 Fillmore Street, South	1895-1910	Queen Anne
000-2032 000-2128	House, 103 Kensington Street, South		Colonial Revival
000-2120	House, 5619 4th Street, South		
000-2170	House, 4405 9th Street, South	1895-1910	Oueen Anne
000-2174	House, 912 Taylor Street, South	1895-1910	Queen Anne
000-2182	House, 912 Taylor Street, South House, 614 Taylor Street, South	1895-1910	Queen Anne
000-2251	House, 4/00 8th Street, South	1882-1810	bunga:ow/traitsman
000-2155		2000	Queen mme
000-1687		1900-1915	
000-1720		1900-1915	Queen Anne
000-1772	House, 3621 16th Street, South	1900-1915	Other Othor
000-1817 000-1833	NOUSE, 1300 Kandulph Street, 300th	1900	Nucen Anno
000-1833	House, 2000 form Street, South	1900-1915	Nueen Anne
000-1000	House, 416 Wayne Street, South	1900-1915	Öther
000-1883	House, 402 Wayne Street, South	1900-1915	Other
000-1904	House, 401 Edgewood Street, South	1900	Queen Anne
000-1928	House, 1508 Randolph Street, South House, 3538 18th Street, South House, 315 Adams Street, South House, 416 Wayne Street, South House, 402 Wayne Street, South House, 401 Edgewood Street, South House, 2808 2nd Street, South House, 2701 1st Street, South	1900-1915	Queen Anne
000-1934	House, 2701 Ist Street, South	1900-1915	Colonial Revival
000-2133	# 1 0 0 0 0 1 1 m m m m		
000-2147	(,,,,,,,,,,,,,,,,,,,,,,,,,,,,,,,,,,,,,,	1815-1851	Colonial Revival
000 01F0	House, 310A-B 4th Street, South	1000 1015	Queen Anne
000-2159	Malpes House	1900-1919	Colonial Revival
000-2200 000-2201	House, 509 Taylor Street, South Old Dominion Bank	1900-1313	Colonial Revival
000.ren1	Rohesli Lahanaca Raetaurant		
000-2248	House, 4713 8th Road, South House, 809 Buchanan Street, South	1900-1917	Colonial Revival
000-2249	House, 809 Buchanan Street, South	1900-1915	Queen Anne
000-1653	House, 1006 Queen Street, South	1905-1920	Greek Kevival
000-1688	House, 1108 Edgewood Street, South		Colonial Revival
000-1691			Queen Anne
000-1692	House, 2803 12th Street, South		Queen Anne
000-1797	House, 1418 Monroe Street, South		Colonial Revival Bungalow/Craftsman
000-1884	House, 415 Adams Street, South House, 507 Adams Street, South		Bungalow/Craftsman
000 - 1886 000 - 1899	House, 404 Cleveland Street, South	1905-1920	
000-1033	House, 2808 5th Street, South		Queen Anne
000-2124	House, 5812 1st Street, South		Bungalow/Craftsman
000-2146	House, 5816 1st Street, South	1905-1920	Queen Anne
000-2157	House, 819 Wakefield Street, South		Bungalow/Craftsman
000-2198	House, 4303 6th Street, South		Bungalow/Craftsman
000-2215	House, 3112 17th Street, South	1905-1920	
000-2230	House, 2900 17th Street, South		Colonial Revival
000-2252	House, 4616 8th Street, South		Bungalow/Craftsman Bungalow/Craftsman
000-2261	House, 4701 7th Street, South	1207_1260	sandaroul or ar comen

VDHR ID #	PROPERTY NAME	DATE	ARCHITECTURAL STYLE
******			********
000-2239	House, 602 Wakefield Street, South	1908	Bungalow/Craftsman
000-2256	Walter Ker Handy House	1908	Queen Anne
000-2176	House, 4500 8th Street, South	1909	Queen Anne
000-1662	House, 1558 12th Street, South		Colonial Revival
000-1729	House, 3501 13th Street, South		Bungalow/Craftsman
000-1741	House, 3706 14th Street, South	1010-1028	Bungalow/Craftsman Colonial Revival
000-1841	House, 804 Vietch Street, South House, 721 Wayne Street, South	1310-1323	
000-1842	MOUSE, /21 Wayne Street, South	1910-1925	Bungalow/Craftsman
000-1878 000-1900	House, 301 Adams Street, South House, 2608 2nd Street, South House, 2315 1st Street, South	1910	Queen Anne
000-1900	House, 2315 1st Street, South		Colonial Revival
000.1221	ssydwn a marka rac socional and an		Queen Anne
000-1935	House, 7 Garfield Street, South	1910-1925	Colonial Revival
000-1938	House, 2309 1st Street, South	1910-1925	Bungalow/Craftsman
000-1952	CONTRACTOR CALLERY CONTRACTOR	1915-1930	Colonial Revival
000-1958	House, 3103 2nd Street, South	1910-1925	Colonial Revival
000-1972	House, 3102 2nd Street, South	1910-1925	Bungalow/Craftsman
000-2115	House, 3102 2nd Street, South House, 3516 9th Street, South	1910-1925	Bungalow/Craftsman
000-2116	House, 825 Monroe Street, South	1310-1352	Colonial Kevival
000-2134	Shepherd House	1914-1925	
000-1718	House, 3008 12th Street, South	1915-1925	Bungalow/Craftsman
000-1719	House, 3127 13th Street, South	1910-1920	Bungalow/Craftsman Queen Anne
000-1733	House, 1301 Monroe Street, South	1915	
000-1735	House, 1305 Monroe Street, South House, 3815 14th Street, South	1915	Bungalow/Craftsman
000-1748 000-1749	House, 1418 Nelson Street, South		Bungalow/Craftsman
000-1793	House, 1621 Nelson Street, South	1915-1930	Bungalow/Craftsman
000-1821	House, 1308 Randolph Street, South		Bungalow/Craftsman
000-1825	House, 3917 14th Street, South		Bungalow/Craftsman
000-1835	House, 3530 18th Street, South	1915-1930	Bungalow/Craftsman
000-1847	House, 720 Adams Street, South	1915-1930	Bungalow/Craftsman
000-1873	House, 322 Adams Street, South		Bungalow/Craftsman
000-1896	House, 308 Cleveland Street, South		Bungalow/Craftsman
000-1901	House, 302 Cleveland Street, South	1912-1930	Bungalow/Craftsman
000-1907	House, 209 Edgewood Street, South	1012"1030	Bungalow/Craftsman Bungalow/Craftsman
000-1917	House, 203 Fillmore Street, South House, 2805 2nd Street, South	1015-1930	Bungalow/Craftsman
000-1921 000-1927	House, 2700 Ist Street, South	1915-1930	Bungalow/Craftsman
000-1929	House, 2708 1st Street, South	1915-1930	Bungalow/Craftsman
000-1933	House, 113 Fillmore Street, South		Bungalow/Craftsman
000-1939	House, 102 Garfield Street, South	1915-1930	Bungalow/Craftsman
000-1969	House, 407 Highland Street, South	1915-1930	Bungalow/Craftsman
000-1974	House, 401 Highland Street, South		Colonial Revival
000-1980	House, 509 Highland Street, South	1915-1925	Bungalow/Craftsman
000-1990	VDOT - Central Control Building	1915-1930	) <del>Colonia Ravival</del> Independ   Bungalow/Craftsman     Rebassary 67
000-1993	House, 3211 7th Street, South	1915-1930	
000-2006	House, 801 Glebe Road, South		) Bungalow/Craftsman ) Colonial Revival
000-2029	House, 3530 22nd Street, South		Bungalow/Craftsman
000-2050	House, 3615 7th Street, South House, 3616 8th Street, South		Bungalow/Craftsman
000-2121 000-2143	Jarvo House	1915-1930	Other
000-2143 000-2145	Deavers House	<u> </u>	Colonial Revival
000-2152	House, 5716 2nd Street, South	1915-1930	) Bungalow/Craftsman
000-2154	House, 201 Lexington Street, South		) Bungalow/Craftsman
~ ~ ~ ~ ~ ~ ~ ~ ~ ~ ~ ~ ~ ~ ~ ~ ~ ~ ~	· • • • • • • • • • • • • • • • • • • •		

VOHR ID #	PROPERTY NAME	DATE	ARCHITECTURAL STYLE
000-2192 000-2209 000-2217	House, 4504 6th Street, South House, 2910 16th Street, South House, 2918 17th Street, South	1915-1930 1915-1930 1915-1930	Bungalow/Craftsman Bungalow/Craftsman Other
000-2225 000-2227 000-2254 000-2258	House, 4414 4th Street, South House, 4510 4th Street, South House, 4713 7th Street, South House, 4709 7th Street, South	1915-1930 1915-1930 1915-1930	Bungalow/Craftsman Bungalow/Craftsman Bungalow/Craftsman Bungalow/Craftsman
000-2262 000-1715 000-1998 000-1953	House, 701 Wakefield Street, South House, 3017 12th Street, South House, 700 Highland Street, South House, 108 Highland Street, South	1916-1917 1916	Bungalow/Craftsman Bungalow/Craftsman Bungalow/Craftsman Colonial Revival
000-1755 000-1940 000-2232	House, 3506 lõth Street, South Dr. Holmes House House, 811 Stafford Street, South	1918 1918 1918-1930	Bungalow/Craftsman Bungalow/Craftsman Bungalow/Craftsman Bungalow/Craftsman
000-1337 000-1415 000-1419	House, 626 19th Street, South House, 1908 Arlington Ridge Road, South House, 1806 Arlington Ridge Road,	1920-1935	Bungalow/Craftsman  Colonial Revival
000-1545 000-1637	South House, 126 Irving Street, South House, 539 23rd Street, South Astrology Readings By Flora		Bungalow/Craftsman Bungalow/Craftsman
000-1649 000-1657 000-1661	House, 1022 Rolfe Street, South House, 1526 11th Street, South House, 1726 Columbia Pike	1920-1936 1920-1936	Bungalow/Craftsman Bungalow/Craftsman Bungalow/Craftsman
000-1669 000-1671 000-1673 000-1679	House, 1724 14th Street, South House, 1719 14th Street, South House, 1709 14th Street, South House, 2707 11th Street, South	1920-1936 1920-1936	Bungalow/Craftsman Bungalow/Craftsman Bungalow/Craftsman Bungalow/Craftsman
000-1681 000-1685 000-1689	House, 2614 11th Street, South House, 1203 Edgewood Street, South House, 1100 Cleveland Street, South	1920-1936 1920-1936 1920-1936	Bungalow/Craftsman Bungalow/Craftsman Bungalow/Craftsman
000-1717 000-1721 000-1722 000-1723	House, 3115 13th Street, South House, 1107 Highland Street, South House, 3121 13th Street, South House, 1103 Highland Street, South	1920-1930	Bungalow/Craftsman Bungalow/Craftsman Bungalow/Craftsman Bungalow/Craftsman
000-1724 000-1731	House, 1036 Highland Street, South Ethiopian Development Office House, 3510 13th Street, South	1920-1930 1920-1935	Mission/Spanish Colonial Revival Bungalow/Craftsman
000-1736 000-1737 000-1739 000-1743	House, 1216 Monroe Street, South House, 1122 Monroe Street, South House, 3701 13th Street, South House, 3742 14th Street, South	1920-1935 1920-1935 1920-1935	Bungalow/Craftsman Bungalow/Craftsman Bungalow/Craftsman Bungalow/Craftsman
000-1745 000-1746 000-1747 000-1750	House, 3801 14th Street, South House, 3712 14th Street, South House, 3701 14th Street, South House, 3725 14th Street, South	1920-1935 1920-1936	Bungalow/Craftsman Bungalow/Craftsman Colonial Revival Bungalow/Craftsman
000-1752 000-1753 000-1754	House, 3721 14th Street, South House, 3500 16th Street, South House, 1417 Nelson Street, South	1920-1935 1920-1935 1920-1935	Bungalow/Craftsman Bungalow/Craftsman Bungalow/Craftsman
000-1756 000-1758 000-1760 000-1761	House, 3507 16th Street, South House, 3511 16th Street, South House, 3517 16th Street, South House, 1619 16th Street, South	1920-1930	Bungalow/Craftsman Bungalow/Craftsman Bungalow/Craftsman Bungalow/Craftsman

VOHR ID #	PROPERTY NAME	DATE	ARCHITECTURAL STYLE
000-1763	House, 1704 Monroe Street, South		Tudor Revival
000-1764	House, 3532 16th Street, South		Bungalow/Craftsman
000-1766	House, 1616 Monroe Street, South		Bungalow/Craftsman
000-1767	House, 3606 16th Street, South		Bungalow/Craftsman
000-1771	House, 3723 16th Street, South		Bungalow/Craftsman
000-1773	House, 3706 16th Street, South		Bungalow/Craftsman
000-1774	House, 3718 16th Street, South		Bungalow/Craftsman
000-1775	House, 3800 16th Street, South	1920-1936	Bungalow/Craftsman
000-1776	House, 3722 16th Street, South	1920-1935	Bungalow/Craftsman
000-1777	House, 3818 16th Street, South		Bungalow/Craftsman
000-1785	House, 1508 Oakland Street, South	1920-1935	Bungalow/Craftsman
000-1786	House, 1507 Oakland Street, South	1920-1935	Bungalow/Craftsman
000-1787	House, 1503 Oakland Street, South	1920-1935	Bungalow/Craftsman
000-1789	House, 1700 Nelson Street, South		Bungalow/Craftsman
000-1790	House, 1624 Nelson Street, South		Bungalow/Craftsman
000-1791	House, 1704 Nelson Street, South		Colonial Revival
000-1800	House, 1322 Glebe Road, South		Bungalow/Craftsman
000-1801	House, 1504 Glebe Road, South		Colonial Revival Bungalow/Craftsman
000-1803	House, 3915 16th Street, South House, 4003 16th Street, South		Bungalow/Craftsman
000-1806 000-1807	House, 4003 16th Street, South		Bungalow/Craftsman
000-1809	House, 4203 16th Street, South	1920-1936	Bungalow/Craftsman
000-1811	House, 4122 16th Street, South		Colonial Revival
000-1812	House, 4205 16th Street, South		Bungalow/Craftsman
000-1819	House, 1421 Randolph Street, South		Bungalow/Craftsman
000-1823	House, 1415 Quincy Street, South		Bungalow/Craftsman
000-1824	House, 1310 Randolph Street, South		Bungalow/Craftsman
000-1826	House, 3922 14th Street, South	1920-1930	Bungalow/Craftsman
000-1828	House, 3918 14th Street, South		Bungalow/Craftsman
000-1829	House, 4003 18th Street, South		Bungalow/Craftsman
000-1830	House, 1620 Quincy Street, South	1920-1930	Bungalow/Craftsman
000-1834	House, 4012 18th Street, South	1920-1930	Bungalow/Craftsman
000-1838	House, 817 Wayne Street, South		Bungalow/Craftsman
000-1840	House, 809 Wayne Street, South		Colonial Revival
000-1843	House, 718 Vietch Street, South		Bungalow/Craftsman Bungalow/Craftsman
000-1844	House, 720 Vietch Street, South		Bungalow/Craftsman
000-1845	House, 602 Adams Street, South House, 841 Barton Street, South		Colonial Revival
000-1849 000-1850	House, 802 Barton Street, South		Bungalow/Craftsman
000-1851	House, 729 Barton Street, South	1920-1935	
000-1051	House, 707 Barton Street, South		Bungalow/Craftsman
000-1857	House, 635 Barton Street, South		Tudor Revival
000-1859	House, 631 Barton Street, South		Bungalow/Craftsman
000-1861	House, 619 Barton Street, South	1920-1935	
000-1862	House, 627 Barton Street, South		Bungalow/Craftsman
000-1863	House, 615 Barton Street, South		Bungalow/Craftsman
000-1865	House, 630 Barton Street, South		Bungalow/Craftsman
000-1867	House, 702 Barton Street, South		Bungalow/Craftsman
000-1868	House, 606 Barton Street, South		Bungalow/Craftsman
000-1869	House, 710 Barton Street, South		Bungalow/Craftsman
000-1871	House, 504 Adams Street, South	1920-1935	
000-1876	House, 404 Adams Street, South		Bungalow/Craftsman
000-1888	House, 412 Wayne Street, South		Bungalow/Craftsman
000-1891	House, 302 Barton Street, South	1250-1232	Bungalow/Craftsman

VOHR ID #	PROPERTY NAME	DATE	ARCHITECTURAL STYLE
000-1892	House, 405 Barton Street, South	1920-1930	Bungalow/Craftsman
000-1893	House, 310 Barton Street, South		Bungalow/Craftsman
000-1895	House, 305 Barton Street, South		Bungalow/Craftsman
000-1905	House, 2800 2nd Street, South		Bungalow/Craftsman
000-1906	House, 419 Edgewood Street, South	1920-1930	Bungalow/Craftsman
000-1908	House, 412 Edgewood Street, South	1920-1930	Bungalow/Craftsman
000-1911	House, 420 Edgewood Street, South		Bungalow/Craftsman
000-1913	House, 406 Edgewood Street, South	1920-1935	
000-1924	House, 303 Barton Street, South		Bungalow/Craftsman
000-1925	House, 2525 2nd Street, South		Colonial Revival
000-1937	House, 19 Garfield Street, South		Bungalow/Craftsman
000-1943	House, 125 Garfield Street, South		Bungalow/Craftsman
000-1945	House, 3001 2nd Street, South		Bungalow/Craftsman
000-1948	House, 107 Garfield Street, South		Bungalow/Craftsman
000-1949	House, 138 Garfield Street, South		Bungalow/Craftsman Bungalow/Craftsman
000-1950	House, 116 Garfield Street, South		Bungalow/Craftsman
000-1951	House, 2909 2nd Street, South House, 111 Highland Street, South	1920-1930	Bungalow/Craftsman
000-1954 000-1955	House, 18 Highland Street, South		Bungalow/Craftsman
000-1955	House, 15 Highland Street, South		Colonial Revival
000-1957	House, 130 Highland Street, South		Bungalow/Craftsman
000-1961	House, 302 Highland Street, South		Bungalow/Craftsman
000-1962	House, 105 Highland Street, South		Bungalow/Craftsman
000-1963	House, 303 Highland Street, South		Bungalow/Craftsman
000-1965	House, 3024 2nd Street, South		Bungalow/Craftsman
000-1966	House, 3100 Arlington Boulevard		Bungalow/Craftsman
000-1967	House, 309 Highland Street, South		Colonial Revival
000-1968	House, 3107 2nd Street, South		Colonial Revival
000-1971	House, 504 Highland Street, South		Bungalow/Craftsman
000-1973	House, 419 Highland Street, South		Bungalow/Craftsman
000-1975	House, 601 Highland Street, South		Bungalow/Craftsman
000-1976	House, 404 Highland Street, South		Bungalow/Craftsman
000-1977	House, 3007 6th Street, South		Bungalow/Craftsman
000-1979	House, 2915 6th Street, South	1920-1930	Bungalow/Craftsman
000-1981	House, 612 Garfield Street, South		Colonial Revival Tudor Revival
000-1983	House, 626 Garfield Street, South		Colonial Revival
000-1985	House, 627 Garfield *Street, South House, 2919 6th Street, South		Bungalow/Craftsman
000-1986 000-1995	House, 713 Glebe Road, South		Colonial Revival
000-1993	House, 807 Glebe Road, South		Bungalow/Craftsman
000-1999	House, 3414 8th Street, South		Colonial Revival
000-1999	House, 3418 8th Street, South		Colonial Revival
000 - 2002	House, 3215 7th Street, South		Bungalow/Craftsman
000-2004	House, 719 Glebe Road, South		Colonial Revival
000-2005	House, 3513 8th Street, South	1920-1935	Bungalow/Craftsman
000-2007	House, 815 Lincoln Street, South	1920-1935	Bungalow/Craftsman
000-2008	House, 802 Glebe Road, South		Bungalow/Craftsman
000-2009	House, 819 Lincoln Street, South		Bungalow/Craftsman
000-2011	House, 3424 9th Street, South		Bungalow/Craftsman
000-2014	House, 3507 8th Street, South		Tudor Revival
000-2019	House, 2000 6th Street, South		Bungalow/Craftsman
000-2021	House, 2033 6th Street, South		Bungalow/Craftsman
000-2030	House, 2001 6th Street, South		Bungalow/Craftsman
000-2031	House, 3501 7th Street, South	1270-1236	i Tudor Revival

VDHR ID #		TY NAME	DATE	ARCHITECTURAL STYLE
000-2033		3511 7th Street, South		Bungalow/Craftsman
000-2035	House,	3523 7th Street, South		Bungalow/Craftsman
000-2037	House,	3619 7th Street, South		Bungalow/Craftsman
000-2043	House,	3528 6th Street, South		Tudor Revival
000-2045		612 Glebe Road, South		Bungalow/Craftsman
000-2046		700 Glebe Road, South		Bungalow/Craftsman
000-2047		3608 8th Street, South		Bungalow/Craftsman
000-2049	House,	3809 8th Street, South		Bungalow/Craftsman
000-2053		3836 8th Street, South		Bungalow/Craftsman
000-2055		3915 9th Street, South	1920	Bungalow/Craftsman
000-2056		3526 7th Street, South		Colonial Revival
000-2057		4007 9th Street, South	1920-1936	Bungalow/Craftsman
000-2059		3423 7th Street, South		Bungalow/Craftsman
000-2060		3527 6th Street, South		Bungalow/Craftsman
000-2061		3057 7th Street, South	1920-1930	Bungalow/Craftsman
000-2062		3600 8th Street, South		Bungalow/Craftsman
000-2063		3531 7th Street, South		Bungalow/Craftsman
000-2064		3717 8th Street, South		Bungalow/Craftsman
000-2065		3712 7th Street, South		Bungalow/Craftsman
000-2066		3704 8th Street, South		Tudor Revival
000-2067		3608 7th Street, South	1250-1230	Bungalow/Craftsman
000-2070		3834 8th Street, South		Bungalow/Craftsman
000-2072		3918 8th Street, South		Bungalow/Craftsman
000-2073				Colonial Revival Bungalow/Craftsman
000-2076		3903 9th Street, South	1920-1936	
000-2077		3517 8th Street, South		Tudor Revival
000-2079		912 Quincy Street, South		Colonial Revival
000-2080		3829 9th Street, South		Bungalow/Craftsman
000-2081		3914 9th Street, South 3713 9th Street, South		Bungalow/Craftsman
000-2083 000-2085		3705 9th Street, South		Bungalow/Craftsman
000-2086		3818 8th Street, South		Bungalow/Craftsman
000-2088		3908 8th Street, South		Bungalow/Craftsman
000-2090		3912 8th Street, South		Bungalow/Craftsman
000-2091		3417 9th Street, South		Bungalow/Craftsman
000-2092		827 Quincy Street, South		Bungalow/Craftsman
000-2093	House,	3515 9th Street, South		Bungalow/Craftsman
000-2094		3911 9th Street, South		Bungalow/Craftsman
000-2095	Hause,	3517 9th Street, South		Bungalow/Craftsman
000-2097	House,	3603 9th Street, South		Bungalow/Craftsman
000-2098		918 Quincy Street, South		Bungalow/Craftsman
000-2099		3609 9th Street. South		Bungalow/Craftsman
000-2100		3832 9th Street, South		Bungalow/Craftsman
000-2101		3613 9th Street, South		Bungalow/Craftsman
000-2102		842 Glebe Road, South		Bungalow/Craftsman
000-2103		3617 9th Street. South		Bungalow/Craftsman
000-2104		848 Glebe Road, South		Bungalow/Craftsman
000-2105		3701 9th Street. South		Bungalow/Craftsman
000-2106		816 Lincoln Street, South		Bungalow/Craftsman
000-2107		820 Glebe Road, South	1920-1936	Colonial Revival
000-2108		3508 9th Street, South		Bungalow/Craftsman
000-2109		824 Glebe Road, South		Bungalow/Craftsman
000-2110		912 Monroe Street, South		Bungalow/Craftsman
000-2111		3409 9th Street, South		Bungalow/Craftsman

VOHR ID #	PROPERTY NAME	DATE	ARCHITECTURAL STYLE
000-2113	House, 3503 9th Street. South		Bungalow/Craftsman
000-2114	House, 3616 9th Street, South		Bungalow/Craftsman
000-2118	House, 3416 9th Street, South		Bungalow/Craftsman
000-2119	House, 3612 9th Street, South		Bungalow/Craftsman
000-2120	House, 904 Glebe Road, South		Bungalow/Craftsman
000-2122	House, 911 Randolph Street, South		Bungalow/Craftsman
000-2125	House, 902 Glebe Road, South		Tudor Revival
000-2129	House, 5806 1st Street, South		Bungalow/Craftsman
000-2131	House, 16 Lexington Street, South		Bungalow/Craftsman
000-2137	House, 5803 2nd Street, South		Bungalow/Craftsman
000-2138	House, 5833 5th Street, South		Bungalow/Craftsman
000-2141	House, 303 Illinois Street, South		Bungalow/Craftsman
000-2144	House, 4029 Columbia Pike		Bungalow/Craftsman
000-2150	House, 5629 1st Street, South		Bungalow/Craftsman
000-2151	House, 4015 7th Street, South House, 5809 2nd Street, South		Bungalow/Craftsman Bungalow/Craftsman
000-2156 000-2161	House, 4413 8th Street, South		Bungalow/Craftsman
000-2101	House, 4318 8th Street, South	1020-1220	Bungalow/Craftsman
000-2168	House, 924 Taylor Street, South		Bungalow/Craftsman
000-2169	House, 915 Taylor Street, South		Colonial Revival
000-2175	House, 4404 8th Street, South		Bungalow/Craftsman
000-2177	House, 4313 8th Street, South		Bungalow/Craftsman
000-2178	House, 4401 8th Street, South	1920-1935	Colonial Revival
000-2180	House, 704 Taylor Street, South		Bungalow/Craftsman
000-2181	House, 4316 6th Street, South		Bungalow/Craftsman
000-2183	House, 4400 6th Street, South		Bungalow/Craftsman
000-2184	House, 4401 6th Street, South		Bungalow/Craftsman
000-2185	House, 4410 6th Street, South		Colonial Revival
000-2186	House, 4404 6th Street, South		Bungalow/Craftsman
000-2187	House, 4414 6th Street. South		Bungalow/Craftsman
000-2189	House, 510 Wakefield Street, South		Bungalow/Craftsman
000-2190	House, 4503 6th Street, South		Bungalow/Craftsman
000-2191 000-2193	House, 506 Wakefield Street, South House, 412 Wakefield Street, South		Bungalow/Craftsman Bungalow/Craftsman
000-2196	House, 624 Taylor Street, South		Bungalow/Craftsman
000-2190	Arlington Hardware	1920	Art Deco
000-2206	House, 4313 4th Street, South		Bungalow/Craftsman
000-2208	House, 4317 4th Street, South		Bungalow/Craftsman
000-2211	House, 3136 17th Street, South		Bungalow/Craftsman
000-2213	House, 3126 17th Street, South		Bungalow/Craftsman
000-2222	House, 2804 16th Street, South		Bungalow/Craftsman
000-2226	House, 3120 17th Street, South	1920-1930	Bungalow/Craftsman
000-2228	House, 3100 17th Street, South		Bungalow/Craftsman
000-2229	House, 4419 4th Street, South		Bungalow/Craftsman
000-2231	House, 4406 4th Street, South		Colonial Revival
000-2233	House, 4418 4th Street, South		Bungalow/Craftsman
000-2234	House, 404 Wakefield Street, South		Bungalow/Craftsman
000-2236	House, 616 Wakefield Street, South		Bungalow/Craftsman
000-2238	House, 400 Wakefield Street, South		Bungalow/Craftsman Colonial Revival
000-2240 000-2243	House, 620 Wakefield Street, South Blessed Vietnamese Martyrs Church		Gothic Revival
VVV~££*3	and Day Care Center	1350-1300	MANASSE NEAS ARE
000-2244	House, 4838 9th Street, South	1920-1936	Bungalow/Craftsman
000-2253	House, 4609 8th Street, South		Bungalow/Craftsman
	· · · · · · · · · · · · · · · · · · ·		*

VOHR IO #	PROPERTY NAME	DATE	ARCHITECTURAL STYLE
000-2259	House, 4717 7th Street, South	1920-1930	Bungalow/Craftsman
000-2260	House, 4705 7th Street, South	1920-1935	Bungalow/Craftsman
000-1897	House, 409 Barton Street, South	1921-1929	Bungalow/Craftsman
000-1920	House, 306 Barton Street, South	1921-1925	Bungalow/Craftsman
000-1956	House, 132 Garfield Street, South	1921	Bungalow/Craftsman
000-2117	House, 918-922 Monroe Street, South		Bungalow/Craftsman
VVV "	All American Imports		
000-1417	House, 1922 Arlington Ridge Road, South	1922	Colonial Revival
000-1684	House, 2610 11th Street, South	1922	Bungalow/Craftsman
000-1751	House, 1500 Nelson Street, South	1922	Bungalow/Craftsman
000-2224	House, 3134 17th Street, South	1922	Bungalow/Craftsman
000-2246	McMahon-Daniels House	1922	Other
000-1872	House, 718 Barton Street, South		Bungalow/Craftsman
000-2204	House, 408 Taylor Street, South		Bungalow/Craftsman
000-1848	House, 803 Barton Street, South	1924	Bungalow/Craftsman
000-2142	House, 500 Jefferson Street, South	1924	Bungalow/Craftsman
uvu-2242	House, 712 Wakefield Street, South		Bungalow/Craftsman
000-1274	House, 1224 Oakcrest Road, South		Mission/Spanish Colonial Revival
000-1377	House, 1806 Hayes Street, South	1925-1936	Bungalow/Craftsman
000-1381	House, 2308 Fern Street, South	1925-1936	Bungalow/Craftsman
000-1409	House, 1312 22nd Street, South	1925-1936	Colonial Revival
000-1428	House, 1826 Arlington Ridge Road,	1925-1936	Colonial Revival
000-1400	South		
000-1429	House, 1608 Arlington Ridge Road, South		Colonial Revival
000-1430	House, 1914 Arlington Ridge Road, South	1925-1936	Bungalow/Craftsman
000-1433	House, 1800 Lynn Street, South	1925-1935	Tudor Revival
000-1440	House, 1308 23rd Street, South	1925-1936	Tudor Revival
000-1445	House, 2310 Arlington Ridge Road, South		Bungalow/Craftsman Tudor Revival
000-1459	House, 2316 Arlington Ridge Road, South		Colonial Revival
000-1460	House, 2300 Arlington Ridge Road, South		Colonial Revival
000-1463	House, 2334 Meade Street, South		Colonial Revival
000-1477	House, 1404 22nd Street, South		Tudor Reviva]
000-1605	House, 2800 Arlington Ridge Road, South		Tudor Revival
000-1609	House, 1119 28th Street, South	1925-1936	
000-1611	House, 2705 Lang Street, South		Colonial Revival
000-1612	House, 1127 28th Street, South		Colonial Revival
000-1613	House, 2724 Arlington Ridge Road,	1925-1936	Colonial Revival
*** ***	South		
000-1615	House, 2721 Arlington Ridge Road, South		Tudor Revival
000-1616	House, 2728 Arlington Ridge Road, South		Tudor Revival
000-1617	House, 2708 Arlington Ridge Road, South		Tudor Revival
000-1618	House, 2722 Arlington Ridge Road, South	1925-1935	i Colonial Revival

VOHR ID #	PROPERTY NAME	DATE	ARCHITECTURAL STYLE
000-1619	House, 2707 Arlington Ridge Road, South		Tudor Revival
000-1620	House, 2712 Arlington Ridge Road, South	1925-1935	Tudor Revival
000-1639	Store, 523-525 23rd Street, South Bangkok Gourmet Restaurant Subway	1925-1936	Commercial Style
000-1641	Store, 513-515 23rd Street, South China Restaurant Taco House Restaurant	1925-1935	Modern Movement
000-1642	House, 543 23rd Street, South Airport Motors Inc. Used Cars		Bungalow/Craftsman
000-1647	House, 1001 Rolfe Street, South	1925-1936	Bungalow/Craftsman
000-1650	House, 1014 Rolfe Street, South	1925-1936	Bungalow/Craftsman
000-1652	House, 1026 Rolfe Street, South		Bungalow/Craftsman
000-1654	House, 1716 12th Street, South		Bungalow/Craftsman
000-1656	House, 1563 11th Street, South		Bungalow/Craftsman
000-1660	Twin Dwelling, 1521-1523 lith Street, South		Bungalow/Craftsman
000-1663	House, 1806 Columbia Pike		Colonial Revival
000-1664	House, 1624 12th Street, South	1925-1935	
000-1667	House, 1704 14th Street, South	1925-1936	Bungalow/Craftsman
000-1668	House, 1829 Columbia Pike	1925-1930	Bungalow/Craftsman
000-1670	House, 1700 14th Street, South		Bungalow/Craftsman
000-1672	House, 1714 14th Street, South		Bungalow/Craftsman
000-1674	House, 1721 14th Street, South		Bungalow/Craftsman
000-1676	House, 1705 14th Street, South House, 2617 12th Street, South		Bungalow/Craftsman Colonial Revival
000-1683 000-1695	House, 2705 13th Street, South	1925	Bungalow/Craftsman
000-1095	House, 3233 13th Street, South		Colonial Revival
000-1727	House, 3235 13th Street, South		Colonial Revival
000-1768	House, 1710 Monroe Street, South		Bungalow/Craftsman
000-1784	House, 1707 Oakland Street, South		Bungalow/Craftsman
000-1788	House, 1413 Oakland Street, South		Bungalow/Craftsman
000-1792	House, 1625 Nelson Street, South		Bungalow/Craftsman
000-1796	House, 1615 Nelson Street, South	1925-1935	Bungalow/Craftsman
000-1805	House, 4015 16th Street, South	1925	Bungalow/Craftsman
000-1808	House, 4007 16th Street, South	1925	Bungalow/Craftsman
000-1810	House, 4019 16th Street, South	1925-1930	Bungalow/Craftsman
000-1814	House, 4208 16th Street, South		Colonial Revival
000-1818	House, 4207 16th Street, South	1925-1935	Bungalow/Craftsman
000-1832	House, 1700 Quincy Street, South		Bungalow/Craftsman
000-1837	House, 840 Wayne Street, South		Colonial Revival
000-1839	House, 801 Wayne Street, South	1925	Bungalow/Craftsman
000-1860	House, 626 Barton Street, South	1925	Bungalow/Craftsman
000-1864	House, 623 Barton Street, South		Tudor Revival
000-1870	House, 614 Barton Street, South		Bungalow/Craftsman
000-1887	House, 2321 2nd Street, South		Colonial Revival
000-1902	House, 300 Edgewood Street, South		Bungalow/Craftsman
000-1914	House, 2317 2nd Street, South		Colonial Revival
000-1922	House, 316 Barton Street, South	1925	Bungalow/Craftsman Colonial Revival
000-1930	House, 2701 2nd Street, South		
000-1942	House, 17 Fenwick Street, South		Bungalow/Craftsman Bungalow/Craftsman
000-1944	House, 101 Garfield Street, South	*2559.1399	nama and or as comme

VOHR ID #	PROPERTY NAME	DATE	ARCHITECTURAL STYLE
000-1964 000-1982 000-2054 000-2069 000-2071 000-2075 000-2078 000-2082 000-2082 000-2084 000-2087 000-2089 000-2096 000-2112	House, 12 Highland Street, South House, 615 Highland Street, South House, 3704 7th Street, South House, 3524 7th Street, South House, 3514 7th Street, South House, 4001 9th Street, South House, 3504 6th Street, South House, 903 Quincy Street, South House, 3709 9th Street, South House, 812 Glebe Road, South House, 812 Glebe Road, South House, 832 Glebe Road, South House, 902 Quincy Street, South House, 902 Quincy Street, South House, 902 Quincy Street, South House, 3520 9th Street, South	1925-1935 1925-1930 1925-1936 1925-1936 1925-1936 1925-1936 1925-1935 1925-1935 1925-1935	Bungalow/Craftsman Tudor Revival Bungalow/Craftsman Bungalow/Craftsman Bungalow/Craftsman Bungalow/Craftsman Bungalow/Craftsman Bungalow/Craftsman Colonial Revival Tudor Revival Colonial Revival Bungalow/Craftsman Bungalow/Craftsman Bungalow/Craftsman Bungalow/Craftsman Bungalow/Craftsman Bungalow/Craftsman
000-2172 000-2197	House, 4413 9th Street, South Arlington Post Office Ski Chalet		Colonial Revival
000-2220 000-2223 000-2241 000-2255	House, 2912 16th Street, South House, 4503 4th Street, South House, 632 Wakefield Street, South Barcroft School		Colonial Revival Bungalow/Craftsman Bungalow/Craftsman Colonial Revival
000-1425	Barcroft Elementary School House, 1618 Arlington Ridge Road, South	1926-1936	Bungalow/Craftsman
000-2051 000-2188 000-1693 000-1770 000-1941 000-2039 000-2165 000-2179 000-2202 000-1646	House, 3830 8th Street, South House, 4411 6th Street, South House, 1315 Edgewood Street, South House, 3525 17th Street, South House, 119 Garfield Street, South House, 3616 7th Street, South House, 4301 8th Street, South House, 632 Taylor Street, South House, 412 Taylor Street, South Arlington Fire Department Number 5 Jefferson District Fire Department Zavarella's Music	1926 1926 1927 1927 1927 1927 1927 1927 1927	Colonial Revival Bungalow/Craftsman Bungalow/Craftsman Bungalow/Craftsman Bungalow/Craftsman Bungalow/Craftsman Colonial Revival Bungalow/Craftsman Bungalow/Craftsman Commercial Style
000-2052 000-2257 000-1694 000-1742 000-1853 000-2194 000-1410 000-1458	House, 3707 7th Street, South House, 4708 8th Street, South House, 2823 13th Street, South House, 3713 13th Street, South House, 723 Barton Street, South House, 4508 6th Street, South House, 1314 20th Street, South House, 2012 Arlington Ridge Road, South	1930-1936	Bungalow/Craftsman Bungalow/Craftsman Bungalow/Craftsman Bungalow/Craftsman Bungalow/Craftsman Bungalow/Craftsman Tudor Revival Colonial Revival
000-1468 000-1478 000-1559 000-1580 000-1622	House, 2342 Meade Street, South House, 2305 Pierce Street, South House, 2618 Joyce Street, South House, 2707 June Street, South House, 2710 Arlington Ridge Road, South	1930-1936 1930 1930-1936 1930-1936	Tudor Revival
000-1624	House, 2706 Arlington Ridge Road, South		Colonial Revival
000-1643	Acme Supermarket	1930-1942	Art Deco

VDHR ID #	PROPERTY NAME	DATE	ARCHITECTURAL STYLE
********			
	7-Eleven Convenience Store		
000 1640		1020 1026	Bungalow/Craftsman
000-1648	House, 526 23rd Street, South	1330-1330	bunya i ow/ crar coman
	Portofino Restaurant	1890 1892	8 - 4 - 5 · · ·
000-1665	Hoffman-Boston School	1930-1936	Art Deco
	Carver Community Center		
000-1666	House, 1724 Columbia Pike	1930-1936	Colonial Revival
000-1690	Arlington Volunteer Fire Department	1930	Other
	Number 1		
	The Uncommon Market		
000-1696	House, 1301 Edgewood Street, South	1930-1936	Colonial Revival
000-1726	House, 3117 12th Street, South		Colonial Revival
000-1732	House, 3502 13th Street, South		Colonial Revival
000-1732	House, 1310 Glebe Road, South		Colonial Revival
			Colonial Revival
000-1740	House, 1110 Monroe Street, South		
000-1762	House, 3516 16th Street, South		Bungalow/Craftsman
000-1778	House, 3806 16th Street, South		Bungalow/Craftsman
000-1782	House, 1621 Oakland Street, South		Bungalow/Craftsman
000-1794	House, 1701 Nelson Street, South	1930-1936	Bungalow/Craftsman
000-1802	House, 1314 Glebe Road, South	1930-1936	Bungalow/Craftsman
000-1813	House, 4216 16th Street, South	1920-1936	Bungalow/Craftsman
000-1815	House, 4223 16th Street, South		Colonial Revival
000-1816	House, 4220 16th Street, South		International Style
000-1820	House, 1618 Randolph Street, South		Tudor Revival
000-1020			Tudor Revival
	House, 619 Adams Street, South		Colonial Revival
000 - 1852	House, 819 Barton Street, South		
000-1858	House, 701 Barton Street, South	1930	Bungalow/Craftsman
000-1866	House, 609 Barton Street, South	1930	
000-1946	House, 20 Garfield Street, South		Colonial Revival
000-1970	House, 304 Highland Street, South		Bungalow/Craftsman
000-1992	House, 620 Garfield Street, South	1930-1935	Colonial Revival
000-1994	House, 615 Garfield Street, South	1930-1936	Colonial Revival
000-1996	House, 516 Fillmore Street, South	1930-1936	Tudor Revival
000-2010	House, 3508 8th Street, South		Bungalow/Craftsman
000-2012	House, 3512 8th Street, South	1930	Bungalow/Craftsman
000-2018	House, 809 Lincoln Street, South		Colonial Revival
			Bungalow/Craftsman
000-2068	House, 3814 8th Street, South	1220-1240	Colonial Revival
000-2140	House, 418 Carlin Springs Road,	1320-1320	COTOUTAL REALVAL
*** ***	South	1000 100C	"···*··· "
000-2166	House, 920 Taylor Street, South		Tudor Revival
000-2219	Arlington Presbyterian Church		Colonial Revival
000-2235	House, 609 Wakefield Street. South	1930-1936	Bungalow/Craftsman
000-2173	Davis House	1931	Bungalow/Craftsman
000-1836	House, 3730 13th Street, South	1932	Bungalow/Craftsman
000-1915	House, 417 Fillmore Street, South	1932	Bungalow/Craftsman
000-2048	House, 3519 7th Street, South	1932	Bungalow/Craftsman
000-2040	House, 1312 23rd Street, South	1933	Colonial Revival
		1933	
000-1462	House, 2322 Arlington Ridge Road,	1200	Colonial Revival
AMA XM44	South	1000	8,,,,,,,,,,,,,,,,,,,,,,,,,,,,,,,,,,,,,,
000-1889	House, 2417 2nd Street, South	1933	Bungalow/Craftsman
000-1769	House, 3616 16th Street, South	1934	Bungalow/Craftsman
000-1874	House, 616 Adams Street, South	1934	Colonial Revival
000-1959	House, 7 Highland Street, South	1934	Other
000-2171	House, 4312 9th Street, South	1934	Colonial Revival
000-1461	House, 2330 Meade Street, South	1935	Colonial Revival
*** * ***	timatoma de monta a rando a marina per de la papa per c		

۳ کار کار
<b>#</b>
RESOURCE
PRIMARY
뜽
DATE
SURVEY:
COUNTY
ARL INGTON

# 01 #H0A	PROPERTY NAME	H	TECTUR
~~~~~~~~~~~	<b>化物质 医医疗性 化苯酚磺胺 医阿拉拉氏 医拉拉拉氏 医阿拉拉氏 医阿拉拉氏 医阿拉拉氏 医阿拉拉氏 医阿拉拉氏 医阿拉克氏 医阿拉克氏 医阿拉克氏氏征 医克勒氏征 医克勒氏征 医克勒氏征 医克勒氏征 医克勒氏征 医克勒氏征 医克勒氏征 医克勒氏征 医克勒氏征 医二甲基乙酰胺 医二甲基甲基甲基甲基甲基甲基甲基甲基甲基甲基甲基甲基甲基甲基甲基甲基甲基甲基甲基</b>	***************************************	reservation Revival
22.000	House, 2326 Meade Street, South	in m	,
000	. 2346 Meade Street. S	က တ က	 203
200	2338 Meade Street.	1935	Colonial Revival
000-1459	2353 Meade Street,	00 00 00	, 103
000-1472	2347 Meade Street,		al Reviv
000-1608	1110 28th Street,	1935-1936	ow/Cratt
000-1675	12 Orme Street,	in i	> . > . > .
000-1677	, 920 Oak Street, S	8	>
000-1678	08 Orme Street,	930-1830	S X X X X X X X X X X X X X X X X X X X
000-1680	Oak Street,	:	Colonial Kevi
000-1699	Ode Street,	1935-1936	Colonial Kevi
000-1701	Ode Street,	9	Colonial Reviv
000-1702	21 Ode Street,	8	E Ker
000-1703	, 900 Ode Street,	022-222	
000-1704	Ode Street, Sout	6	COLONIAL XEV
000-1705	, 906 Ode Street,	958-556	Colomnal Kevi
000-1706	Ode Street,	\$	COTONIAT XEVI
000-1707	Oak Street,	1935-1936	
000-1708	, 902 Ode Street,	8	
000-1709	Oak Street,	1935-1936	Colonial.
000-1710	Oak Street,	9	Colonial
000-1711	Oak Street,	1935-1936	Colonial
000-1712	Street	ಜ ಕ್ರಾ	ma,
000-1714	S.	1033 1033 1033	 .rg
000-1738	Monroe Street, S	m o o	`X
000-1779	Dakland Street,	8 8 8 8	`* **
000-1780	, 1620 Oakland Street, Sout	, 100, 100, 100, 100, 100, 100, 100, 10	`**
000-1781	, 1615 Oakland Street,	333	) }
000-1984	ä	 233 23	~~ % % %
000-1988	, 3000 6th Street,		Colonial Revi
000-2023	8	1935-1940	Colonial Revi
000-2025	38	1935-1940	Colonial
000-2027	m	1935-1940	Colonial Revi
000-2028	2	1935-1945	Colonial Revi
000-2034	House, 3606 Arlington Boulevard	1935-1940	Colonial Revi
000-2036	House, 3524 Arlington Boulevard	1935-1940	Colonial Kevi
000-2038	Arlington Bouleve	1935	Colonial Revi
000-2237	House, 624 Wakefield Street, South	4	Colonial xevi
000-1266	House, 1227 Oakcrest Road, South		Colonia: Kevi
000-1267	1221 Oakcrest Road, S	37 (	Colonial Kevi
000-1268	1217 Oakcrest Road,	d s	Colonial Reviv
000-1269	1209 Dakcrest Koad		
000-1270	Z410 Lynn Street		
000-1271	2501 Fort Scott Url		7.20 DEC 20 TO 1
000-1272	, 2430 Fort Scott Ura		rador ace
7/71-080	2401 rort Scott Uri		
27. 000 77. 77.	24UY FOFT SCOTT UT		
77.77	222		Colonial Reviv
000-1280		1030-101	Tudor Revival
200.1.000 000.1.000	2316 Fort Scott Drive		Colonial
eng ger ≀	220 For Cott Bri		Colonial Reviv
8 3	. 2322 Fort Scott Brize		Colonial Revi
<b>~</b> \$ }	· · · · · · · · · · · · · · · · · · ·		

VOHR ID #	House, 2401 Lynn Street, South House, 2402 Fort Scott Drive House, 2412 Fort Scott Drive House, 1013 26th Street, South House, 2506 Fort Scott Drive House, 1016 26th Street, South House, 2518 Fort Scott Drive House, 1027 26th Street, South House, 1029 26th Street, South House, 1039 26th Street, South House, 1049 26th Street, South House, 1049 26th Street, South House, 1045 26th Street, South House, 1030 26th Street, South House, 1045 26th Street, South House, 1057 26th Road, South House, 1200 26th Street, South House, 1201 26th Street, South House, 1211 26th Street, South House, 1212 26th Street, South House, 710 18th Street, South House, 710 18th Street, South House, 724 18th Street, South House, 732 18th Street, South House, 1004 18th Street, South House, 1008 18th Street, South House, 1017 19th Street, South House, 1038 20th Street, South House, 1048 18th Street, South House, 1058 18th Street, South House, 1059 18th Street, South House, 1050 18th Street, South House, 1051 18th Street, South House, 1052 18th Street, South House, 1054 18th Street, South House, 1057 18th Street, South House, 1058 18th Street, South House, 1059 18th Street, South House, 1050 18th Street, South House, 1051 20th Street, South House, 1051 20th Street, South House, 2051 20th Street, South	DATE	ARCHITECTURAL STYLE
000-1285	House, 2401 Lynn Street, South	1936-1942	Colonial Revival
000-1286	House, 2402 Fort Scott Drive	1936-1942	Colonial Revival
000-1288	House, 2412 Fort Scott Drive	1936-1942	Tudor Revival
000-1289	House, 1013 26th Street, South	1936-1942	Colonial Revival
000-1290	House, 2506 Fort Scott Drive	1936-1942	Colonial Kevival
000-1291	nouse, luib Zoin Street, South	1930-1942	Colonial Kevival
000-1292 000-1293	Nouse, 2010 fort 300tt orive	1930-1945	Colonial Kevival
000-1293	House, 1027 20th Street, 30uth	1930-1946	Colonial nevival
000-1295	House 1053 26th Street South	1930-1942	Colonial Revival
000-1296	House, 1049 26th Street, South	1936-1942	Colonial Revival
000-1297	House, 1039 26th Street, South	1936-1942	Colonial Revival
000-1298	House, 1045 26th Street, South	1936-1942	Colonial Revival
000-1299	House, 1030 26th Street, South	1936-1942	Classical Revival
			Modern Movement
000-1302	House, 1060 26th Road, South	1936-1942	Colonial Revival
000-1303	House, 2620 Fort Scott Drive	1936-1942	Tudor Revival
000-1304	House, 1057 Zoth Road, South	1936-1942	Colonial Revival
000-1305	House, 1200 26th Street, South	1936-1942	Colonial Kevival
000-1306	House, 1201 Zoth Street, South	1936-1942	ludor Kevival
000-1307 000-1308	mouse, 1212 Zoth Street, South	1930-1942	Colonial Kevival
000-1306	Manca 710 10th Ctmost Couth	1930-1942	Dunaslam/Crafteman
000-1309	House, 710 10th Street, Julii House 1211 25th Street South	1930-1942	Colonial Revival
000-1311	House 774 18th Street South	1936-1942	Tudor Revival
000-1312	House, 614 18th Street, South	1936-1942	Colonial Revival
000-1313	House, 1004 18th Street, South	1936-1942	Colonial Revival
000-1314	House, 732 18th Street, South	1936-1942	Other
000-1315	House, 1027 19th Street, South	1936-1942	Colonial Revival
000-1316	House, 736 18th Street, South	1936-1942	Other
000-1317	House, 1940 Lynn Street, South	1936 - 1942	Colonial Revival
000-1318	House, 1008 18th Street, South	1936-1942	Colonial Kevival
000-1319	House, 1038 Zuth Street, South	1936-1942	bungalow/trartsman
000-1321	nouse, 1004 ZUIN Street, South	1930-1942	Colonial Kevival
000-1322 000-1323	nouse, idio Lynn Street, South	1036 1045	Other
000-1325	House, Jer Louis Junger, Journ	1036_1042	Colonial Pavival
000-1328	House, 2001 Jove Street, South	1936-1942	Bungalow/Craftsman
000-1329	Store. 805 20th Street. South	1936-1942	Commercial Style
000-1331	House, 624 20th Street, South	1936-1942	Colonial Revival
000-1333	House, 612 20th Street, South	1936-1942	Colonial Revival
000-1334	House, 830 20th Street, South	1936-1942	Colonial Revival
000-1335	House, 606 19th Street, South	1936-1942	
000-1336	Twin Dwelling, 813-815 20th Street, South	1936-1942	Colonial Revival
000-1338	House, 724 20th Street, South	1936-1942	Colonial Revival
000-1339	House, 809 19th Street, South		Colonial Revival
000-1340	House, 718 20th Street, South		Colonial Revival
000-1341	House, 629 21st Street, South	1936-1942	Modern Movement
000-1342	House, 619 20th Street, South		Colonial Revival
000-1343		1936-1942	
000-1344			Colonial Revival
000-1345	House, 709 21st Street, South		Colonial Revival
000-1346	House, 2815 Arlington Ridge Road,	1220-1245	Colonial Revival

VDHR ID #	PROPERTY NAME	DATE	ARCHITECTURAL STYLE
*********	South		
000-1347	House, 916 21st Street, South	1936-1942	Athar
000-1348	House, 722 19th Street, South		Colonial Revival
000-1349	House, 928 21st Street, South	1936-1942	
000-1349	House, 717 19th Street, South		Colonial Revival
000-1351	House, 935 21st Street, South		Tudor Revival
000-1352	House, 715 20th Street, South	1936-1942	
000-1354	House, 637 21st Street, South		Colonial Revival
000-1356	House, 643 21st Street, South		Colonial Revival
000-1358	House, 835 21st Street, South		Colonial Revival
000-1360	House, 912 21st Street, South	1936-1942	
000-1362	House, 921 21st Street, South	1936-1942	
000-1364	House, 932 21st Street, South	1936-1942	
000-1379	House, 1906 Ives Street, South		Colonial Revival
000-13/3	House, 2306 Eads Street, South		Colonial Revival
000-1305	House, 628 22nd Street, South		Colonial Revival
000-1303	Apartment Building, 702 22nd		Colonial Revival
VVV~130/	Street, South	1200 127	A. C.
000-1389	Apartment Building, 710 22nd	1036-1042	Colonial Revival
000-1303	Street, South	7770 133E	00:01:(W) 1/2:(7W)
000-1390	House, 810 18th Street, South	1936-1946	Bungalow/Craftsman
000-1391	House, 2205 Fern Street, South		Colonial Revival
000-1231	Realty Company	7 % % % % % % % % % % % % % % % % % % %	V V X W W W W W W W W W W W W W W W W W
000-1392	House, 2321 Fern Street, South	1036_1042	Colonial Revival
	House, 936 21st Street, South		Colonial Revival
000-1393			Colonial Revival
000-1394	House, 616 22nd Street, South		Colonial Revival
000-1396	House, 624 22nd Street, South		Colonial Revival
000-1397	House, 1315 20th Street, South	1936-1942	
000-1398	House, 636 22nd Street, South		Colonial Revival
000-1399	House, 1318 20th Street, South		
000-1400	House, 2206 Grant Street, South		Bungalow/Craftsman
000-1402	House, 2201 Fern Street, South		Colonial Revival
000-1403	House, 1407 21st Street, South		Colonial Revival
000-1404	House, 2204 Joyce Street, South		Colonial Revival
000-1406	House, 1001 23rd Street, South		Colonial Revival
000-1407	House, 1318 21st Street, South		Colonial Revival
000-1408	House, 1323 20th Street, South		Colonial Revival
000-1411	House, 1715 Army-Navy Drive		Colonial Revival
000-1412	House, 1322 20th Street, South		Tudor Revival
000-1413	House, 1811 Army-Navy Drive	1936-1942	
000-1414	House, 1313 21st Street, South		Colonial Revival
000-1416	House, 1411 21st Street, South		Colonial Revival
000-1418	House, 1406 21st Street, South		Colonial Revival
000-1420	House, 1314 21st Street, South		Colonial Revival
000-1421	House, 1722 Arlington Ridge Road,	1936-1942	Bungalow/Craftsman
	South		
000-1422	House, 1313 22nd Street, South		Tudor Revival
000-1423	House, 1714 Arlington Ridge Road,	1936-1942	Colonial Revival
	South		
000-1426	House, 1805 Army-Navy Drive	1936-1942	Colonial Revival
000-1427	House, 1706 Arlington Ridge Road,	1936-1942	Classical Revival
	South		
000-1431	House, 1607 Arlington Ridge Road,	1936-1942	Classical Revival
	South		

ARLINGTON COUNTY SURVEY: DATE OF PRIMARY RESOURCE WITH STYLE

* 2	PROPERTY NAME		S
000-1432		1 & C	
000-1435	nouse 1604 Lynn Street,	1942	Colonial Revival
000	Jana 23rd Arrest,		86<;< 00<;< 00<;<
000-1441	, 2308 Mash Street, Soi	1936-1942 Tudor	
000-1443	Arlington R	25 25 27	Kevival
000~1444	23.00		Sec.
000-1447	, 2346 Nash Street,	ر ا ا	%e<
	, 1409 24th Street,		× 0
	. 2000 Mass officel,	ง c * รู้	> > > > 0 0 0 0 0 0 0 0 0 0 0 0 0 0 0 0
200			> C > C > C
2000-1-200 0000-1-200 0000-1-200	Mass offer, Mosso offer	40	
	1318 24th Street S	18	200
000-1479	. 1031 21st Street,	200	
	, 1019 21st Street,	942	
	, 1017 21st Street,	942 Co.	z Revival
000-1482	, 1015 21st Street,	242	
2000	21st Street, 21st Street,	1930-1942 CO:OMIR 1935-1942 CO:OMIR 1935-1942 CO:OMIR	
000 1404 1404	, 1011 F13 1022 21 25	100	
	018 21st Street.	2	 }751 }
000-1487	, 2308 Inge Street,	942	, Ori
	, 2306 Inge Street,	1942 Co]	me
	. 2313 June Street,	··· · · · · · · · · · · · · · · · · ·	
	. 2310 June Street	1936-1942 C010N1;	
000-1401	, 1111 K3fG KGAG, J	700	
2000	doyce street,	100	
	. 2321 Joyce Street.	2	?eviva]
	, 2401 Joyce Street,	942	ಣ
	. 2405 Joyce Street,	1942 Col	al Reviv
	, 947 Zoth Street, S	<u>ر</u> م	
	. 2410 inge Street,		05 C
000-1504	, 2324 inge	* ×	
	INGE OFFICET,	4 6	
000-1203	. 2411 Inde Street.	942	Q.
000-1508	, 2323 Inge Street,	1942 C	Reviv
	, 2327 Inge Street,	24 24 24 24	<u>&gt;</u>
m,	. 2404 [ves Street,	24. 25.	~ %e< ; <
000-121	Mouse, 2410 lves Street, South House 2414 Type Street Courth	1930-1946 tolomia 1936-1927 Tedor p	70
	. 7418 lves street.	200	, 
000-1214	, 918 26th Place, So	242	. ,
200	, 920 Zeth Place, S	200	\\\\\\\\\\\\\\\\\\\\\\\\\\\\\\\\\\\\\\
m,	y Sit Your Pare, y	\ \ \ \ \ \ \ \ \ \ \ \ \ \ \ \ \ \ \	
500 500 500 500 500 500	House, 911 Zorn Place, South House, 901 26th Place, South	1936-1942 Colonia	ial Revival
0	000	35.10å2 /	<u>~</u>
788	House, 623 Zoun Mace, South House, 817 26th Place, South	1936-1942 Colonial	Š

8md	ROPERTY NAME	H H	ECTURAL STYLL	
000-1526 000-1527 000-1527		0336-1998 036-1998 036-1998 038-1998 038-1998	Colonial Revival	
000-1528-001	road, South Twin Dwelling, 521-523 26th Road,	1936-1942 (	Colonial Revival	
000-1528-005	Twin Dwelling, 501-503 26th Road,	1936-1942 (	Colonial Revival	
000-1528-003	Twin Dwelling, 500-502 26th Road,	1936-1942 (	Colonial Revival	
000-1528-004	Twin Dwelling, 520-522 26th Road,	1936-1942 (	Colonial Revival	
0000-1230	26th Street, Fern Street	1936-1942 C	colonial Revival	
31-001	Dwelling, 517-519 26th	1936-1942 (	Colonial Revival	
000-1531-005	Twin Dwelling, 513-515 26th Road,	1936-1942 (	Colonial Revival	
000-1531-003	Twin Dwelling, 509-511 26th Road,	1936-1942 (	Colonial Revival	
000-1531-004	Twin Dwelling, 505-507 26th Road,	1936-1942 (	Colonial Revival	
000-1531-002	Twin Dwelling, 504-506 25th Road,	1936-1942 (	Colonial Revival	
000-1531-000	South Twin Dwelling, 508-510 26th Road,	1936-1942 (	Colonial Revival	
000-1231-000	Journ Twin Dwelling, 512-514 26th Road,	1936-1942	Colonial Revival	
000-1531-008	Julin Dwelling, 516-518 26th Road.	1936-1942 (	Colonial Revival	
000-1532	House, 2628 Fern Street, South House, 2612 Fern Street, South House, 432 74th Ctreet, South	1936-1942 7 1936-1942 7 1936-1942 7	Tudor Revival Colonial Revival	
	2624 Fern Street, S	100	onial Revi	
	2615 Grant	<u> </u>	Colonial Revival	
	orant Street.	1 ch	> > 20 2 20 2 20 2 20 2 20 2 20 2 20 2 2	
	2627 Grant Street,	3942	onial Revi	
	House, 2700 Grant Street, South House 721 26th Street South	2 2 2 2 2 2 2 2 2	Olonial Revival	
	1025 26th	, <u>a</u>		
	House, 1037 26th Road, South House, 1031 26th Road, South		fudor Revival	
	1047 Z6th Road,	, Q, (	) Xe	
	y y y y	200	Colonial Revival	
	2651 Fort Scott	100	Revival	
	201 201 201 201	<u>.</u> 2 2 0 0	Colonial Revival Colonial Revival	
	2645 Fort Scott Dri	2 2 2 2 2 2 2 2 2 2 2 2 2 2 2 2 2 2 2 2	unial Revi	
222	House, 2612 Joyce Street, South House, 2630 Fort Scott Drive	2 2 2 3 3 3	olonial Revival	

ARLINGTON COUNTY SURVEY: DATE OF PRIMARY RESOURCE WITH STYLE

WOHN 10 *	PROPERTY	NAME		J L	ARCHITECTURAL	TURAL STYLE
00000000000000000000000000000000000000	* * * * * * * * * * * *		Street, South Sout	% % % % % % % % % % % % % % % % % % %	i 103 00 00	
				# <b>~~~</b>		
				**************************************	000000000000000000000000000000000000000	and the tree tree tree tree tree tree

VOHR ID #	PROPERTY NAME	DATE	ARCHITECTURAL STYLE
000-1629	Twin Dwellings, High Street and		
000-1629-001	Twin Dwelling, 3102-3104 High Street, South	1936-1942	Colonial Revival
000-1629-002	Twin Dwelling, 3103-3105 Hill Street, South	1936-1942	Colonial Revival
000-1630	House, 3207 Glebe Road, South House, 3111 Grove Street, South		Colonial Revival Modern Movement
000-1632	House, 3215 Glebe Road, South		Colonial Revival
000-1633	House, 600 29th Road, South		Colonial Revival
000-1634	Twin Owellings, High Street, South		
000-1634-001	Twin Dwelling, 3105-3107 High Street, South .	1936-1942	Colonial Revival
000-1634-002	Twin Dwelling, 3101-3103 High Street, South	1936-1942	Colonial Revival
000-1634-003	Twin Owelling, 3109-3111 High Street, South	1936-1942	Colonial Revival
000-1634-004	Twin Dwelling, 3110-3112 High Street, South	1936-1942	Colonial Revival
000-1635	House, 714 22nd Street, South Twin Dwellings, High Street, South	1936-1942	Colonial Revival
000-1030	Twin Dwelling, 3114-3116 High Street, South	1936-1942	Colonial Revival
000-1636-002	Twin Dwelling, 3113-3115 High Street, South	1936-1942	Colonial Revival
000-1638	House, 3113 Grove Street, South	1936-1942	Modern Movement
000-1640	House, 605 29th Road, South		Colonial Revival
000-1644	Commercial Building, 529 23rd	1936 - 1942	Modern Movement
	Street, South		
	Crystal City Sports Pub - Annex		. *
000-1645	Young Chow Restaurant		Art Deco
000-1686	House, 1621 12th Street, South		Tudor Revival
000-1698	House, 2703 13th Street, South		Colonial Revival Colonial Revival
000-1854	House, 804 Barton Street, South		Colonial Revival
000-1989	House, 3115 7th Street, South		Colonial Revival
000-1991	House, 3119 7th Street, South	1930-1940	Colonial Revival
000-2000	House, 3123 7th Street, South		Colonial Revival
000-2013	House, 2810 Arlington Ridge Road, South	1330-1346	COTOTIAL VCALAR
000-2015	House, 2818 Arlington Ridge Road, South	1936-1942	Colonial Revival
000-2016	House, 3511 8th Street, South	1936-1942	! Tudor Revival
000-2010	House, 2804 Arlington Ridge Road.		Colonial Revival
000-2020	South	2000 20 10	
000-2022	House, 2814 Arlington Ridge Road,		Colonial Revival
000-2024	House, 2822 Arlington Ridge Road, South	1936-1942	Colonial Revival
000-2026	House, 2807 Arlington Ridge Road, South	1936-1942	Colonial Revival
000-2042	House, 2143 Nelson Street, South	1936-1942	? Other
000-2044	House, 1919 Monroe Street, South	1936-1942	? Colonial Revival
000-2044	House, 919 Monroe Street, South		Moderne
000-2127	House, 3518 8th Street, South		'Tudor Revival

VOHR ID #	PROPERTY NAME	DATE	ARCHITECTURAL STYLE
000-2132 000-2164 000-2167 000-2199	Arlington Village Center House, 4029 8th Street, South House, 4008 8th Street, South Commercial Building, 919-927 Walter Reed Drive, South and 2801 -2811 Columbia Pike	1936-1942 1936-1942	Colonial Revival International Style Modern Movement
000-2210 000-2212 000-2216 000-1301 000-1439 000-1454 000-1455 000-1569 000-2205	Arlington Animal Hospital Birds 'N Things St. Coletta Thrift Store House, 1006 26th Street, South House, 2312 Nash Street, South House, 2327 Nash Street, South House, 2333 Nash Street, South House, 1222 26th Road, South Charles Building Specialty Cleaners	1936-1942 1936-1942 1937 1937 1937 1937	Colonial Revival Colonial Revival Classical Revival Modern Movement Tudor Revival
000-1263 000-1265 000-1276 000-1324 000-1325	Community Insurance Beathz International Hair Salon House, 1245 Oakcrest Road, South House, 1233 Oakcrest Road, South House, 2415 Fort Scott Drive House, 1616 Lynn Street, South Twin Dwelling, 836-838 20th Street, South	1938 1938 1938	Colonial Revival Colonial Revival Classical Revival Colonial Revival Colonial Revival
000-1332	Twin Dwelling, 832-834 20th Street, South	1938	Colonial Revival
000-1446 000-1453 000-1456 000-1502 000-1682 000-2058 000-2218	House, 2336 Nash Street, South House, 2339 Nash Street, South House, 1307 24th Street, South House, 942 26th Street, South House, 2615 11th Street, South House, 3606 6th Street, South A & P Food Store 7-11 Convience Store/El Puerto	1938 1938-1939 1938 1938 1938 1938	Tudor Revival Colonial Revival Colonial Revival Tudor Revival Bungalow/Craftsman Colonial Revival Commercial Style
000-1300 000-1395 000-1424 000-1457 000-2214	Restaurant/Pupusas House, 1035 26th Street, South House, 2311 Inge Street, South House, 1709 Army-Navy Drive House, 2315 Nash Street, South Arlington Theater Arlington Cinema and Drafthouse Canton Gourmet Express Venus Stereo Systems Columbia Pike Artist Studio	1939-1940 1939 1939 1939 1939	Tudor Revival Colonial Revival Other Colonial Revival Art Deco
000-1320 000-1353 000-1355 000-1357 000-1366 000-1368 000-1370	Karin's Hair-Nail Salon Don Alberto's Piza Edgardo's Pizza House, 1120 19th Street, South House, 2108 Joyce Street, South House, 2110 Joyce Street, South House, 2116 Joyce Street, South House, 2100 Joyce Street, South House, 2104 Joyce Street, South House, 2114 Joyce Street, South	1940-1944 1940-1944 1940-1944 1940-1944 1940-1944	Colonial Revival

ARLINGTON COUNTY SURVEY: DATE OF PRIMARY RESOURCE WITH STYLE

* 9	PROPERTY NAME	DATE	ARCHITECTURAL	RAL STYLE
000-1452	Mash Street, S	1940	Modern Moy	£
Z-08:	2343 Meade Street,	m c c	,	
000	1312	Ž Ž		~ ~ ~ ~ ~ ~ ~ ~ ~ ~ ~ ~ ~ ~ ~ ~ ~ ~ ~
	HOLDER 1000 FACE OFFICER COLUMN TO THE COLUMN TO THE COLUMN TO THE COLUMN THE	1040 1040		., 2
000 - 1200	063 2545 Africation A	\$ *		,
000-1200	939 Zoth Street,	240	,	Revival
000-1501	ä		, <u>,</u>	Reviva
000-1518	907	1940-1942	,,	۳۵ د د د د د د د د د د د د د د د د د د د
000-1541	Š	<u>م</u>	_ě	Kevival
000-1222	2633 Fort S	ğ,		~ ~ ~ ~ ~ ~ ~ ~ ~ ~ ~ ~ ~ ~ ~ ~ ~ ~ ~
000	717 Barton Street,	×	0000 50	2 X X X X X X X X X X X X X X X X X X X
000	Zlo Barton	1940-1945		Kev Iva i
000-5503	at Shopping Center	×	_	**************************************
2477-000				7
4021-200	IKSY CAKOTEST X	i i i	- Č	7 × × × × × × × × × × × × × × × × × × ×
77-986 27-986	1 1 2 2 2 2 2 2 2 2 2 2 2 2 2 2 2 2 2 2			
27-86 27-86	747 7247			~ # \$ \$ \$
)   22   22   23   24   25   25   25   25   25   25   25   25	Cais rort scott uri			7 K K K K K K K K K K K K K K K K K K K
765.	CZUZ JOYCE Street,		ຼ ຊື	 5      
000-000	1400 Zuth Street,		Modern mov	Movement 1 navius
	1400 ZINI OLYBBI;			704.48 000.400
900-140	.300 z4tm Street,			# # # # # # # # # # # # # # # # # # #
000	757		Colonial ac	
	. Wir roll right,	* * * * * * * * * * * * * * * * * * *		
7761-000	C.	 * * *	2	ev :va: emen†
2 1 2 2 3	7 2 2 2 2 2 2 2 2 2 2 2 2 2 2 2 2 2 2 2			
27. - 27.	ij;	٠, ١,	~ ~	,
000000000000000000000000000000000000000	<b>.</b>	έ.		× `
000-2041	္ဗင္ဗ	00 A - 4 4 0 4 4 4 4 4 4 4 4 4 4 4 4 4 4 4 4	×××	764 - 4a -
000-1330	WZS ZUIM Street,	\$	د	٠٠ ١ ١
000-1361	937 17th Street,	2	. m	X6<1 <a>a</a>
000-1363	923 17th Street,	~~ <b>?</b>		
000-1365	915 17th Street,	۰		
000-1367	17th Street,	, pm	Colonial	
000-1369	17th Straet,	1942-1946	Colonial	% ~ . ~
000-1371	17th Street,	, ,	Colonial	Keviva
000-1372	17th Street,	, <b>,</b>	Colonia	Xeviva.
000-1373	Ith Street,	چې د		
000-1374	927 17th Street.	₩,	Colonial	χε<1 <a>2</a>
000-1375	Ith Street,	1942-1946	Colonial	X841.
000-1376	. 919 I/th Street,	····· y	CO101121	Xe<1<
8751-000	y the street,	∜ }		######################################
		1447-1440 1040		X
702.		~4 p~ }	2 C C C C C C C C C C C C C C C C C C C	
900-1384	y of the street,	<u> </u>		X & & & & & & & & & & & & & & & & & & &
000-1380	, YZZ I/TM STreet,	0470 470 470 470	mg m	7 K K K K K K K K K K K K K K K K K K K
			- , d .a	۵۷ × ۱۷ ۵ ۵ ۵ ۵ ۵ ۵ ۵ ۵ ۵ ۵ ۵ ۵ ۵ ۵ ۵ ۵ ۵ ۵
***************************************		¥ * *	~	~
000.152	House 2612 Haves Street, South	Д	,,,,,,	Revival
000-1575	2708 June Street. S	Š		Revival
000-1537	2611 Grant Street.		, 2005 2005	Revival
000-223	ton United Methodist	1945-1947	, more	Revival

VDHR ID # 000-1936 000-1987 000-2195	PROPERTY NAME  House, 2608 1st Street, South House, 2915 7th Street, South Fillmore Gardens Shopping Center Fillmore Shopping Center Attila's Turkish Restaurant Cecelia's Restaurant & Night Club Comic Book Store Nails For You CVS Pharmacy	1946 1947-1950	ARCHITECTURAL STYLE Bungalow/Craftsman Modern Movement Moderne
000-2040	Sandy's Bloomers, Inc. True Salvation Temple	1949	Other
	* * * *** * * * * * * * * * * * * * *		

1020 RECORDS IN THIS REPORT

Phase II Architectural Survey Report of Arlington County, Virginia Traceries, 1997 Page 114

# ARLINGTON COUNTY SURVEY: THEMATIC INVENTORY OF ALL PROPERTIES BY VDHR ID NUMBER

VDHR ID #	PROPERTY NAME	DATE	VOHR HISTORIC THEME
000-1263	House, 1245 Oakcrest Road, South	1938	Architecture/Community Planning Domestic
000-1264	House, 1239 Oakcrest Road, South	1941	Architecture/Community Planning Domestic
000-1265	House, 1233 Oakcrest Road, South	1938-1939	Architecture/Community Planning Domestic
000-1266	House, 1227 Oakcrest Road, South	1936-1942	Architecture/Community Planning Domestic
000-1267	House, 1221 Oakcrest Road, South	1936-1942	Architecture/Community Planning Domestic
000-1268	House, 1217 Oakcrest Road, South	1936-1942	Architecture/Community Planning Domestic
000-1269	House, 1209 Oakcrest Road, South	1936-1942	Architecture/Community Planning Domestic
000-1270	House, 2410 Lynn Street, South	1936-1942	Architecture/Community Planning Domestic
000-1271	House, 2501 Fort Scott Drive	1936-1942	Architecture/Community Planning Domestic
000-1272	House, 2430 Fort Scott Drive	1936-1942	Architecture/Community Planning Domestic
000-1273	House, 2421 Fort Scott Drive	1941	Architecture/Community Planning , Domestic
000-1274	House, 1224 Oakcrest Road, South	1925-1936	Architecture/Community Planning Domestic
000-1275	House, 2427 Fort Scott Drive	1941	Architecture/Community Planning Domestic
000-1276	House, 2415 Fort Scott Drive	1938	Architecture/Community Planning Domestic
000-1277	House, 2401 Fort Scott Drive	1936-1942	Architecture/Community Planning Domestic
000-1278	House, 2409 Fort Scott Drive	1936-1942	Architecture/Community Planning Domestic
000-1279	House, 2301 Fort Scott Drive	1936-1942	Architecture/Community Planning Domestic
000-1280	House, 2315 Fort Scott Drive	1936-1942	Architecture/Community Planning Domestic
000-1281	House, 2400 Fort Scott Drive	1936-1942	Architecture/Community Planning Domestic
000-1282	House, 2316 Fort Scott Drive	1936-1942	Architecture/Community Planning Domestic
000-1283	House, 2406 Fort Scott Drive	1936-1942	Architecture/Community Planning Domestic
000-1284	House, 2322 Fort Scott Drive	1936-1942	Architecture/Community Planning Domestic
000-1285	House, 2401 Lynn Street, South	1936-1942	Architecture/Community Planning Domestic
000-1286	House, 2402 Fort Scott Drive	1936-1942	Architecture/Community Planning Domestic
000-1287	House, 2515 Fort Scott Drive	1941	Architecture/Community Planning Domestic
000-1288	House, 2412 Fort Scott Orive	1936-1942	Architecture/Community Planning Domestic
000-1289	House, 1013 26th Street, South	1936-1942	Architecture/Community Planning Domestic

Page No. 2

ARLINGTON COUNTY SURVEY: THEMATIC REPORT BY ID#

VOHR ID #	PROPERTY NAME	DATE	VDHR HISTORIC THEME
000-1290	House, 2506 Fort Scott Drive	1936-1942	Architecture/Community Planning Domestic
000-1291	House, 1016 26th Street, South	1936-1942	Architecture/Community Planning Domestic
000-1292	House, 2518 Fort Scott Drive	1936-1942	Architecture/Community Planning Domestic
000-1293	House, 1027 26th Street, South	1936-1942	Architecture/Community Planning Domestic
000-1294	House, 1009 26th Street, South	1936-1942	Architecture/Community Planning Domestic
000-1295	House, 1053 26th Street, South	1936-1942	Architecture/Community Planning Domestic
000-1296	House, 1049 26th Street, South	1936-1942	Architecture/Community Planning Domestic
000-1297	House, 1039 26th Street, South	1936-1942	Architecture/Community Planning Domestic
000-1298	House, 1045 26th Street, South	1936-1942	Architecture/Community Planning Domestic
000-1299	House, 1030 26th Street, South	1936-1942	Architecture/Community Planning * Domestic
000-1300	House, 1035 26th Street, South	1939-1940	Architecture/Community Planning Domestic
000-1301	House, 1006 26th Street, South	1937	Architecture/Community Planning Domestic
000-1302	House, 1060 26th Road, South	1936-1942	Architecture/Community Planning Domestic
000-1303	House, 2620 Fort Scott Drive	1936-1942	Architecture/Community Planning Domestic
000-1304	House, 1057 26th Road, South	1936-1942	Architecture/Community Planning Domestic
000-1305	House, 1200 26th Street, South	1936-1942	Architecture/Community Planning Domestic
000-1306	House, 1201 26th Street, South	1936-1942	Architecture/Community Planning Domestic
000-1307	House, 1212 26th Street, South	1936-1942	Architecture/Community Planning Domestic
000-1308	House, 1211 26th Street, South	1936-1942	Architecture/Community Planning Domestic
000-1309	House, 710 18th Street, South	1936-1942	Architecture/Community Planning Domestic
000-1310	House, 1211 25th Street, South	1936-1942	Architecture/Community Planning Domestic
000-1311	House, 724 18th Street, South	1936-1942	Architecture/Community Planning Domestic
000-1312	House, 614 18th Street, South	1936-1942	Architecture/Community Planning Domestic
000-1313	House, 1004 18th Street, South	1936-1942	Architecture/Community Planning Domestic
000-1314	House, 732 18th Street, South	1936-1942	Architecture/Community Planning Domestic
000-1315	House, 1027 19th Street, South	1936-1942	Architecture/Community Planning Domestic
000-1316	House, 736 18th Street, South	1936-1942	Architecture/Community Planning Domestic

VOHR ID #	PROPERTY NAME	DATE	VDHR HISTORIC THEME
000-1317	House, 1940 Lynn Street, South	1936-1942	Architecture/Community Planning Domestic
000-1318	House, 1008 18th Street, South	1936-1942	Architecture/Community Planning Domestic
000-1319	House, 1038 20th Street, South	1936-1942	Architecture/Community Planning Domestic
000-1320	House, 1120 19th Street, South	1940-1942	Architecture/Community Planning Domestic
000-1321	House, 1004 20th Street, South	1936-1942	Architecture/Community Planning Domestic
000-1322	House, 1818 Lynn Street, South	1936-1942	Architecture/Community Planning Domestic
000-1323	House, 927 20th Street, South	1936-1942	Architecture/Community Planning Domestic
000-1324	House, 1616 Lynn Street, South	1938	Architecture/Community Planning Domestic .
000-1325	Twin Dwelling, 836-838 20th Street, South	1938	Architecture/Community Planning Domestic
000-1326	House, 1016 20th Street, South	1936-1942	Architecture/Community Planning Domestic
000-1327	Sunnydale Farm	1840-1860	Architecture/Community Planning Domestic
000-1328	House, 2001 Joyce Street, South	1936-1942	Subsistence/Agriculture Architecture/Community Planning
000-1329	Store, 805 20th Street, South	1936-1942	Domestic Architecture/Community Planning
000-1330	House, 928 20th Street, South	1942	Commerce/Trade Architecture/Community Planning
000-1331	House, 624 20th Street, South	1936-1942	Domestic Architecture/Community Planning Domestic
000-1332	Twin Dwelling, 832-834 20th Street,	1938	Architecture/Community Planning Domestic
000-1333	House, 612 20th Street, South	1936-1942	Architecture/Community Planning Domestic
000-1334	House, 830 20th Street, South	1936-1942	Architecture/Community Planning Domestic
000-1335	House, 606 19th Street, South	1936-1942	Architecture/Community Planning Domestic .
000-1336	Twin Dwelling, 813-815 20th Street, South	1936-1942	Architecture/Community Planning Domestic
000-1337	House, 626 19th Street, South	1920-1930	Architecture/Community Planning Domestic
000-1338	House, 724 20th Street, South	1936-1942	Architecture/Community Planning Domestic
000-1339	House, 809 19th Street, South	1936-1942	Architecture/Community Planning Domestic
000-1340	House, 718 20th Street, South	1936-1942	Architecture/Community Planning Domestic
000-1341	House, 629 21st Street, South	1936-1942	Architecture/Community Planning Domestic
000-1342	House, 619 20th Street, South	1936-1942	Architecture/Community Planning Domestic
000-1343	House, 2000 Grant Street, South	1936-1942	Architecture/Community Planning

Page No. 4

ARLINGTON COUNTY SURVEY: THEMATIC REPORT BY ID#

VOHR ID #	PROPERTY NAME	OATE	VDHR HISTORIC THEME
000-1344	House, 606 20th Street, South	1936-1942	Domestic Architecture/Community Planning Domestic
000-1345	House, 709 21st Street, South	1936-1942	Architecture/Community Planning Domestic
000-1346	House, 2815 Arlington Ridge Road, South	1936-1942	Architecture/Community Planning Domestic
000-1347	House, 916 21st Street, South	1936-1942	Architecture/Community Planning Domestic
000-1348	House, 722 19th Street, South	1936-1942	Architecture/Community Planning
000-1349	House, 928 21st Street, South	1936-1942	Domestic Architecture/Community Planning
000-1350	House, 717 19th Street, South	1936-1942	Domestic Architecture/Community Planning
000-1351	House, 935 21st Street, South	1936-1942	Domestic Architecture/Community Planning
000-1352	House, 715 20th Street, South	1936-1942	Domestic Architecture/Community Planning Domestic
000-1353	House, 2108 Joyce Street, South	1940-1944	Architecture/Community Planning
000-1354	House, 637 21st Street, South	1936-1942	Domestic Architecture/Community Planning
000-1355	House, 2110 Joyce Street, South	1940-1944	Domestic Architecture/Community Planning
000-1356	House, 643 21st Street, South	1936-1942	Domestic Architecture/Community Planning
000-1357	House, 2116 Joyce Street, South	1940-1944	Domestic Architecture/Community Planning
000-1358	House, 835 21st Street, South	1936-1942	Domestic Architecture/Community Planning
000-1359	House, 2202 Joyce Street, South	1941	Domestic Architecture/Community Planning
000-1360	House, 912 21st Street, South	1936-1942	Domestic Architecture/Community Planning
000-1361	House, 937 17th Street, South	1942-1946	Domestic Architecture/Community Planning
000-1362	House, 921 21st Street, South	1936-1942	Domestic Architecture/Community Planning
000-1363	House, 923 17th Street, South	1942-1946	Domestic Architecture/Community Planning
000-1364	House, 932 21st Street, South	1936-1942	Domestic Architecture/Community Planning
000-1365	House, 915 17th Street, South	1942	Domestic Architecture/Community Planning
000-1366	House, 2100 Joyce Street, South	1940-1944	Domestic Architecture/Community Planning
000-1367	House, 907 17th Street, South	1942-1946	Domestic Architecture/Community Planning
000-1368	House, 2104 Joyce Street, South	1940-1944	Domestic Architecture/Community Planning
000-1369	House, 900 17th Street, South	1942-1946	Domestic Architecture/Community Planning
000-1370	House, 2114 Joyce Street, South	1940-1944	Domestic Architecture/Community Planning

Page No. 5

VOHR ID #	PROPERTY NAME	DATE	VDHR HISTORIC THEME
		000 000 mm x00 000 000 000 000 000	Domestic
000-1371	House, 918 17th Street, South	1942-1946	Architecture/Community Planning Domestic
000-1372	House, 931 17th Street, South	1942-1946	Architecture/Community Planning
000-1373	House, 926 17th Street, South	1942-1946	Domestic Architecture/Community Planning Domestic
000-1374	House, 927 17th Street, South	1942-1946	Architecture/Community Planning Domestic
000-1375	House, 936 17th Street, South	1942-1946	Architecture/Community Planning
000-1376	House, 919 17th Street, South	1942-1946	Domestic - Architecture/Community Planning Domestic
000-1377	House, 1806 Hayes Street, South	1925-1936	Architecture/Community Planning Domestic
000-1378	House, 911 17th Street, South	1942-1946	Architecture/Community Planning
000-1379	House, 1906 Ives Street, South	1936-1942	Domestic Architecture/Community Planning Domestic
000-1380	House, 901 17th Street, South	1942-1946	Architecture/Community Planning
000-1381	House, 2308 Fern Street, South	1925-1935	Domestic Architecture/Community Planning
000-1382	House, 906 17th Street, South	1942-1946	Domestic Architecture/Community Planning Domestic
000-1383	House, 2306 Eads Street, South	1936-1942	Architecture/Community Planning Domestic
000 - 1384	House, 910 17th Street, South	1942-1946	Architecture/Community Planning
000-1385	House, 628 22nd Street, South	1936-1942	Domestic Architecture/Community Planning Domestic
000-1386	House, 922 17th Street, South	1942-1946	Architecture/Community Planning Domestic
000-1387	Apartment Building, 702 22nd	1936-1942	Architecture/Community Planning .
000-1388	Street, South * House, 930 17th Street, South	1942-1946	Domestic Architecture/Community Planning Domestic
000-1389	Apartment Building, 710 22nd	1936-1942	Architecture/Community Planning Domestic
000 - 1390	Street, South House, 810 18th Street, South	1936-1946	Architecture/Community Planning
000-1391	House, 2205 Fern Street, South Realty Company	1936-1942	Domestic Architecture/Community Planning Commerce/Trade
000-1392	House, 2321 Fern Street, South	1936-1942	Domestic Architecture/Community Planning Domestic
000-1393	House, 936 21st Street, South	1936-1942	Architecture/Community Planning Domestic
000-1394	House, 616 22nd Street, South	1936-1942	Architecture/Community Planning Domestic
000-1395	House, 2311 Inge Street, South	1939	Architecture/Community Planning Domestic
000-1396	House, 624 22nd Street, South	1936-1942	Architecture/Community Planning Domestic

Page No. 6

ARLINGTON COUNTY SURVEY: THEMATIC REPORT BY ID#

VOHR ID #	PROPERTY NAME	DATE	VDHR HISTORIC THEME
000-1397	House, 1315 20th Street, South	1936-1942	Architecture/Community Planning Domestic
000-1398	House, 636 22nd Street, South	1936-1942	Architecture/Community Planning Domestic
000-1399	House, 1318 20th Street, South	1936-1942	Architecture/Community Planning Domestic
000-1400	House, 2206 Grant Street, South	1936-1942	Architecture/Community Planning Domestic
000-1401	House, 1400 20th Street, South	1941	Architecture/Community Planning Domestic
000-1402	House, 2201 Fern Street, South	1936-1942	Architecture/Community Planning Domestic
000-1403	House, 1407 21st Street, South	1936-1942	Architecture/Community Planning Domestic
000-1404	House, 2204 Joyce Street, South	1936-1942	Architecture/Community Planning Domestic
000-1405	House, 1400 21st Street, South	1941	Architecture/Community Planning Domestic
000-1406	House, 1001 23rd Street, South	1936-1942	Architecture/Community Planning Domestic
000-1407	House, 1318 21st Street, South	1936-1942	Architecture/Community Planning Domestic
000-1408	House, 1323 20th Street, South	1936-1942	Architecture/Community Planning Domestic
000-1409	House, 1312 22nd Street, South	1925-1936	Architecture/Community Planning Domestic
000-1410	House, 1314 20th Street, South	1930-1936	Architecture/Community Planning Domestic
000-1411	House, 1715 Army-Navy Drive	1936-1942	Architecture/Community Planning Domestic
000-1412	House, 1322 20th Street, South	1936-1942	Architecture/Community Planning Domestic
000-1413	House, 1811 Army-Navy Drive	1936-1942	Architecture/Community Planning Domestic
000-1414	House, 1313 21st Street, South	1936-1942	Architecture/Community Planning Domestic
000-1415	House, 1908 Arlington Ridge Road, South	1920-1935	Architecture/Community Planning Domestic
000-1416	House, 1411 21st Street, South	1936-1942	Architecture/Community Planning Domestic
000-1417	House, 1922 Arlington Ridge Road,	1922	Architecture/Community Planning Domestic
000-1418	House, 1406 21st Street, South	1936-1942	Architecture/Community Planning Domestic
000-1419	House, 1806 Arlington Ridge Road. South	1920-1936	Architecture/Community Planning Domestic
000-1420	House, 1314 21st Street, South	1936-1942	Architecture/Community Planning Domestic
000-1421	House, 1722 Arlington Ridge Road, South	1936-1942	Architecture/Community Planning Domestic
000-1422	House, 1313 22nd Street, South	1936-1942	Architecture/Community Planning Domestic
000-1423	House, 1714 Arlington Ridge Road, South	1936-1942	Architecture/Community Planning Domestic

Page No. 7

ARLINGTON COUNTY SURVEY: THEMATIC REPORT BY ID#

VOHR ID #	PROPERTY NAME	DATE	VDHR HISTORIC THEME
000-1424	House, 1709 Army-Navy Drive	1939	Architecture/Community Planning Domestic
000-1425	House, 1618 Arlington Ridge Road, South	1926-1936	Architecture/Community Planning Domestic
000-1426	House, 1805 Army-Navy Drive	1936-1942	Architecture/Community Planning Domestic
000-1427	House, 1706 Arlington Ridge Road, South	1936-1942	Architecture/Community Planning Domestic
000-1428	House, 1826 Arlington Ridge Road,	1925-1936	Architecture/Community Planning Domestic
000-1429	House, 1608 Arlington Ridge Road,	1925-1936	Architecture/Community Planning Domestic
000-1430	House, 1914 Arlington Ridge Road,	1925-1936	Architecture/Community Planning Domestic
000-1431	House, 1607 Arlington Ridge Road, South	1936-1942	Architecture/Community Planning Domestic
000-1432	House, 1611 Army-Navy Drive	1936-1942	Architecture/Community Planning Domestic
000-1433	House, 1800 Lynn Street, South	1925-1935	Architecture/Community Planning Domestic
000-1434	House, 1707 Arlington Ridge Road, South	1942	Architecture/Community Planning Domestic
000-1435	Wythe House	1936	Architecture/Community Planning Domestic
000-1436	House, 1604 Lynn Street, South	1936-1942	Architecture/Community Planning Domestic
000-1437	House, 1312 23rd Street, South	1933	Architecture/Community Planning Domestic
000-1438	House, 1315 23rd Street, South	1936	Architecture/Community Planning · Domestic
000-1439	House, 2312 Nash Street, South	1937	Architecture/Community Planning Domestic
000-1440	House, 1308 23rd Street, South	1925-1936	Architecture/Community Planning Domestic
000-1441	House, 2328 Nash Street, South	1936	Architecture/Community Planning Domestic
000-1442	House, 2308 Nash Street, South	1936-1942	Architecture/Community Planning Domestic
000-1443	House, 2019 Arlington Ridge Road, South	1936-1942	Architecture/Community Planning Domestic
000-1444	House, 2318 Nash Street, South	1936	Architecture/Community Planning Domestic
000-1445	House, 2310 Arlington Ridge Road, South	1925-1936	Architecture/Community Planning Domestic
000-1446	House, 2336 Nash Street, South	1938	Architecture/Community Planning Domestic
000-1447	House, 2346 Nash Street, South	1936-1942	Architecture/Community Planning Domestic
000-1448	House, 1409 24th Street, South	1936-1942	Architecture/Community Planning Domestic
000-1449	House, 2350 Nash Street, South	1936-1942	Architecture/Community Planning Oomestic
000-1450	House, 2347 Nash Street, South	1936-1942	Architecture/Community Planning Domestic

Page No. 8

ARLINGTON COUNTY SURVEY: THEMATIC REPORT BY ID#

# OI RHOV	PROPERTY NAME	DATE	VOHR HISTORIC THEME
000-1451	House, 2353 Nash Street, South	1936-1942	Architecture/Community Planning Domestic
000-1452	House, 2343 Nash Street, South	1940	Architecture/Community Planning . Domestic
000-1453	House, 2339 Nash Street, South	1938-1939	Architecture/Community Planning Domestic
000-1454	House, 2327 Nash Street, South	1937	Architecture/Community Planning Domestic
000-1455	House, 2333 Nash Street, South	1937	Architecture/Community Planning Domestic
000-1456	House, 1307 24th Street, South	1938	Architecture/Community Planning Domestic
000-1457	House, 2315 Nash Street, South	1939	Architecture/Community Planning Domestic
000-1458	House, 2012 Arlington Ridge Road, South	1930-1936	Architecture/Community Planning Domestic
000-1459	House, 2316 Arlington Ridge Road,	1925-1936	Architecture/Community Planning Domestic
000-1460	House, 2300 Arlington Ridge Road,	1925-1936	Architecture/Community Planning Domestic
000-1461	House, 2330 Meade Street, South	1935	Architecture/Community Planning Domestic
000-1462	House, 2322 Arlington Ridge Road,	1933	Architecture/Community Planning Domestic
000-1463	House, 2334 Meade Street, South	1925-1936	Architecture/Community Planning Domestic
000-1464	House, 2326 Meade Street, South	1935	Architecture/Community Planning Domestic
000-1465	House, 2346 Meade Street, South	1935	Architecture/Community Planning Domestic
000-1466	House, 2338 Meade Street, South	1935	Architecture/Community Planning Domestic
000-1467	House, 1300 24th Street, South	1941	Architecture/Community Planning Domestic
000-1468	House, 2342 Meade Street, South	1930-1936	Architecture/Community Planning Domestic
000-1469	House, 2353 Meade Street, South	1935	Architecture/Community Planning Domestic
000-1470	House, 1232 24th Street, South	1941	Architecture/Community Planning Domestic
000-1471	House, 2343 Meade Street, South	1940	Architecture/Community Planning Domestic
000-1472	House, 2347 Meade Street, South	1935	Architecture/Community Planning Domestic
000-1473	House, 1312 24th Street, South	1940	Architecture/Community Planning Domestic
000-1474	House, 2335 Meade Street, South	1936-1942	Architecture/Community Planning Domestic
000-1475	House, 1306 24th Street, South	1940	Architecture/Community Planning , Domestic
000-1476	House, 1318 24th Street, South	1936-1942	Architecture/Community Planning Domestic
000-1477	House, 1404 22nd Street, South	1925-1936	Architecture/Community Planning Domestic

Page No. 9

ARLINGTON COUNTY SURVEY: THEMATIC REPORT BY ID#

VOHR ID #	PROPERTY NAME	DATE	VDHR HISTORIC THEME
000-1478	House, 2305 Pierce Street, South	1930-1936	Architecture/Community Planning · Domestic
000-1479	House, 1031 21st Street, South	1936-1942	Architecture/Community Planning Domestic
000-1480	House, 1019 21st Street, South	1936-1942	Architecture/Community Planning Domestic
000-1481	House, 1017 21st Street, South	1936-1942	Architecture/Community Planning Domestic
000-1482	House, 1015 21st Street, South	1936-1942	Architecture/Community Planning Domestic
000-1483	House, 1009 21st Street, South	1936-1942	Architecture/Community Planning Domestic
000-1484	House, 1011 21st Street, South	1936-1942	Architecture/Community Planning Domestic
000-1485	House, 1022 21st Street, South	1936-1942	Architecture/Community Planning Domestic
000-1486	House, 1018 21st Street, South	1936-1942	Architecture/Community Planning Domestic
000-1487	House, 2308 Inge Street, South	1936-1942	Architecture/Community Planning Domestic
000-1488	House, 2306 Inge Street, South	1936-1942	Architecture/Community Planning Domestic
000-1489	House, 2313 June Street, South	1936	Architecture/Community Planning Domestic
000-1490	House, 2310 June Street, South	1936-1942	Architecture/Community Planning Domestic
000-1491	House, 1111 23rd Road, South	1936-1942	Architecture/Community Planning Domestic
000-1492	House, 2326 Joyce Street, South	1936-1942	Architecture/Community Planning Domestic
000-1493	House, 1005 26th Street, South	1940-1941	Architecture/Community Planning Domestic
000-1494	House, 2320 Joyce Street, South	1936-1942	Architecture/Community Planning Domestic
000-1495	House, 2321 Joyce Street, South	1936-1942	Architecture/Community Planning Domestic
000-1496	House, 2401 Joyce Street, South	1936-1942	Architecture/Community Planning Domestic
000-1497	House, 2405 Joyce Street, South	1936-1942	Architecture/Community Planning Domestic
000-1498	House, 947 26th Street, South	1936-1942	Architecture/Community Planning Domestic
000-1499	House, 943 26th Street, South	1940	Architecture/Community Planning Domestic
000-1500	House, 939 26th Street, South	1940	Architecture/Community Planning Domestic
000-1501	House, 935 26th Street, South	1940	Architecture/Community Planning · Domestic
000-1502	House, 942 26th Street, South	1938	Architecture/Community Planning Domestic
000-1503	House, 2410 Inge Street, South	1936-1942	Architecture/Community Planning Domestic
000-1504	House, 2324 Inge Street, South	1936-1942	Architecture/Community Planning Domestic

VOHR ID #	PROPERTY NAME •	DATE	VDHR HISTORIC THEME
000-1505	House, 2404 Inge Street, South	1936-1942	Architecture/Community Planning Domestic
000-1506	House, 2409 Inge Street, South	1936-1942	Architecture/Community Planning
000-1507	House, 2411 Inge Street, South	1936-1942	Domestic Architecture/Community Planning
000-1508	House, 2323 Inge Street, South	1936-1942	Domestic Architecture/Community Planning
000-1509	House, 2327 Inge Street, South	1936-1942	Domestic Architecture/Community Planning Domestic
000-1510	House, 2404 Ives Street, South	1936-1942	Architecture/Community Planning Domestic
000-1511	House, 2410 Ives Street, South	1936-1942	Architecture/Community Planning Domestic
000-1512	House, 2414 Ives Street, South	1936-1942	Architecture/Community Planning Domestic
000-1513	House, 2418 Ives Street, South	1936-1942	Architecture/Community Planning Domestic
000-1514	House, 918 26th Place, South	1936-1942	Architecture/Community Planning Domestic
000-1515	House, 920 26th Place, South	1936-1942	Architecture/Community Planning , Domestic
000-1516	House, 912 26th Place, South	1941	Architecture/Community Planning Domestic
000-1517	House, 914 26th Place, South	1936-1942	Architecture/Community Planning Domestic
000-1518	House, 907 26th Place, South	1940-1942	Architecture/Community Planning Domestic
000-1519	House, 911 26th Place, South	1936-1942	Architecture/Community Planning Domestic
000-1520	House, 901 26th Place, South	1936-1942	Architecture/Community Planning Domestic
000-1521	House, 823 26th Place, South	1936-1942	Architecture/Community Planning Domestic
000-1522	House, 811 26th Place, South	1941	Architecture/Community Planning Domestic
000-1523	House, 817 26th Place, South	1936-1942	Architecture/Community Planning Domestic
000-1524	House, 2612 Hayes Street, South	1942	Architecture/Community Planning Domestic
000-1525	House, 2600 Hayes Street, South	1936-1942	Architecture/Community Planning Domestic
000-1526	House, 822 26th Street, South	1936-1942	Architecture/Community Planning Domestic
000-1527	House, 818 26th Street, South	1936-1942	Architecture/Community Planning Domestic
000-1528	Twin Dwellings, Fern Street & 26th Road, South	1936-1942	Architecture/Community Planning Domestic
000-1528-001	Twin Dwelling, 521-523 26th Road, South	1936-1942	Architecture/Community Planning Domestic
000-1528-002	Twin Dwelling, 501-503 26th Road,	1936-1942	Architecture/Community Planning Domestic
000-1528-003		1936-1942	Architecture/Community Planning Domestic

VOHR ID #	PROPERTY NAME	DATE	VDHR HISTORIC THEME
000-1528-004	Twin Dwelling, 520-522 26th Road, South	1936-1942	Architecture/Community Planning Domestic
000-1529	House, 900 26th Street, South	1936-1942	Architecture/Community Planning Domestic
000-1530	House, 2616 Fern Street, South	1936-1942	Architecture/Community Planning Domestic
000-1531	Twin Dwellings, 26th Road, South	1936-1942	Architecture/Community Planning Domestic
000-1531-001	Twin Dwelling, 517-519 26th Road, South	1936-1942	Architecture/Community Planning Domestic
000-1531-002	Twin Dwelling, 513-515 26th Road, South	1936-1942	Architecture/Community Planning Domestic
000-1531-003	Twin Dwelling, 509-511 26th Road, South	1936-1942	Architecture/Community Planning Domestic
000-1531-004	Twin Dwelling, 505-507 26th Road,	1936-1942	Architecture/Community Planning Domestic
000-1531-005	Twin Dwelling, 504-506 26th Road, South	1936-1942	Architecture/Community Planning Domestic
000-1531-006	Twin Dwelling, 508-510 26th Road,	1936-1942	Architecture/Community Planning 'Domestic
000-1531-007	Twin Dwelling, 512-514 26th Road, South	1936-1942	Architecture/Community Planning Domestic
000-1531-008	Twin Dwelling, 516-518 26th Road, South	1936-1942	Architecture/Community Planning Domestic
000-1532	House, 2628 Fern Street, South	1936-1942	Architecture/Community Planning Domestic
000-1533	House, 2612 Fern Street, South	1936-1942	Architecture/Community Planning Domestic
000-1534	House, 632 26th Street, South	1936-1942	Architecture/Community Planning Domestic
000-1535	House, 2624 Fern Street, South	1936-1942	Architecture/Community Planning Domestic
000-1536	House, 2615 Grant Street, South	1936-1942	Architecture/Community Planning Domestic
000-1537	House, 2611 Grant Street, South	1944	Architecture/Community Planning Domestic
000-1538	House, 2619 Grant Street, South	1936-1942	Architecture/Community Planning Domestic
000-1539	House, 2623 Grant Street, South	1936-1942	Architecture/Community Planning Domestic
000-1540	House, 2627 Grant Street, South	1936-1942	Architecture/Community Planning Domestic
000-1541	House, 2631 Grant Street, South	1940	Architecture/Community Planning Domestic
000-1542	House, 2700 Grant Street, South	1936-1942	Architecture/Community Planning Domestic
000-1543	House, 721 26th Street, South	1936-1942	Architecture/Community Planning Domestic
000-1544	House, 1025 26th Road, South	1936-1942	Architecture/Community Planning Domestic
000-1545	House, 126 Irving Street, South	1920-1935	Architecture/Community Planning Domestic
000-1546	House, 1037 26th Road, South	1936-1942	Architecture/Community Planning Domestic

Page No. 12

VOHR ID #	PROPERTY NAME	DATE	VOHR HISTORIC THEME
000-1547	House, 1031 26th Road, South	1936-1942	Architecture/Community Planning Domestic
000-1548	House, 1047 26th Road, South	1936-1942	Architecture/Community Planning Domestic
000-1549	House, 1036 26th Road, South	1936-1942	Architecture/Community Planning Domestic
000-1550	House, 1044 26th Road, South	1936-1942	Architecture/Community Planning Domestic
000-1551	House, 2651 Fort Scott Drive	1936-1942	Architecture/Community Planning Domestic
000-1552	House, 1030 26th Road, South	1941	Architecture/Community Planning Domestic
000-1553	House, 2639 Fort Scott Drive	1936-1942	Architecture/Community Planning Domestic
000-1554	House, 1022 26th Road, South	1936-1942	Architecture/Community Planning Domestic
000-1555	House, 2633 Fort Scott Drive	1940	Architecture/Community Planning Domestic
000-1556	House, 2645 Fort Scott Drive	1936-1942	Architecture/Community Planning Domestic
000-1557	House, 2612 Joyce Street, South	1936-1942	Architecture/Community Planning Domestic
000-1558	House, 2630 Fort Scott Drive	1936-1942	Architecture/Community Planning Domestic
000-1559	House, 2618 Joyce Street, South	1930	Architecture/Community Planning Domestic
000-1560	House, 2606 Joyce Street, South	1936-1942	Architecture/Community Planning Domestic
000-1561	House, 2619 Lynn Street, South	1936-1942	Architecture/Community Planning Domestic
000-1562	House, 2605 Joyce Street, South	1936-1942	Architecture/Community Planning Domestic
000-1563	House, 2615 Lynn Street, South	1936-1942	Architecture/Community Planning Domestic
000-1564	House, 1102 Oakcrest Road, South	1936	Architecture/Community Planning Domestic
000-1565	House, 2606 Lynn Street, South	1936-1942	Architecture/Community Planning Domestic
000-1566	House, 2611 Lynn Street, South	1936	Architecture/Community Planning . Domestic
000-1567	House, 1215 26th Road, South	1936-1942	Architecture/Community Planning Domestic
000-1568	House, 2610 Lynn Street, South	1936-1942	Architecture/Community Planning Domestic
000-1569	House, 1222 26th Road, South	1937	Architecture/Community Planning Domestic
000-1570	House, 2618 Lynn Street, South	1936-1942	Architecture/Community Planning Domestic
000-1571	House, 2712 June Street, South	1936-1942	Architecture/Community Planning Domestic
000-1572	House, 1223 26th Road, South	1936-1942	Architecture/Community Planning Domestic
000-1573	House, 2700 June Street, South	1936-1942	Architecture/Community Planning Domestic

Page No. 13

VOHR ID #	PROPERTY NAME	DATE	VOHR HISTORIC THEME
000-1574	House, 1218 26th Road, South	1936-1942	Architecture/Community Planning Domestic
000-1575	House, 2701 June Street, South	1936-1942	Architecture/Community Planning Domestic
000-1576	House, 2708 June Street, South	1943	Architecture/Community Planning Domestic
000-1577	House, 1019 27th Street, South	1936-1942	Architecture/Community Planning Domestic
000-1578	House, 2648 June Street, South	1936-1942	Architecture/Community Planning Domestic
000-1579	House, 906 26th Place, South	1936-1942	Architecture/Community Planning Domestic
000-1580	House, 2707 June Street, South	1930-1936	Architecture/Community Planning Domestic
000-1581	House, 808 26th Place, South	1936-1942	Architecture/Community Planning Domestic
000-1582	House, 910 26th Place, South	1936-1942	Architecture/Community Planning Domestic
000-1583	House, 727 26th Street, South	1936-1942	Architecture/Community Planning Domestic
000-1584	House, 820 26th Place, South	1936-1942	Architecture/Community Planning Domestic
000-1585	House, 1005 27th Street, South	1936-1942	Architecture/Community Planning Domestic
000-1586	House, 811 26th Street, South	1936-1942	Architecture/Community Planning Domestic
000-1587	House, 2804 Joyce Street, South	1936-1942	Architecture/Community Planning Domestic
000-1588	House, 1009 27th Street, South	1936-1942	Architecture/Community Planning Domestic
000-1589	House, 2812 Joyce Street, South	1936-1942	Architecture/Community Planning Domestic
000-1590	House, 2704 Joyce Street, South	1936-1942	Architecture/Community Planning Domestic
000-1591	House, 2816 Joyce Street, South	1936-1942	Architecture/Community Planning Domestic
000-1592	House, 2808 Joyce Street, South	1936-1942	Architecture/Community Planning * Domestic
000-1593	House, 2824 Joyce Street, South	1936-1942	Architecture/Community Planning Domestic
000-1594	House, 2820 Joyce Street, South	1936-1942	Architecture/Community Planning Domestic
000-1595	House, 2805 Joyce Street, South	1936-1942	Architecture/Community Planning Domestic
000-1596	House, 2823 Joyce Street, South	1936-1942	Architecture/Community Planning Domestic
000-1597	House, 927 28th Street, South	1936-1942	Architecture/Community Planning Domestic
000-1598	House, 2809 Joyce Street, South	1936-1942	Architecture/Community Planning Domestic
000-1599	House, 2714 Inge Street, South	1936-1942	Architecture/Community Planning Domestic
000-1600	House, 2709 Joyce Street, South	1936-1942	Architecture/Community Planning Domestic

Page No. 14

VOHR ID #	PROPERTY NAME	DATE	VOHR HISTORIC THEME
000-1601	House, 3101 Glebe Road, South	1936-1942	Architecture/Community Planning Domestic
000-1602	House, 924 28th Street, South	1936-1942	Architecture/Community Planning Domestic
000-1603	House, 2721 Lang Street, South	1936-1942	Architecture/Community Planning Domestic
000-1604	House, 2819 Arlington Ridge Road, South	1936-1942	Architecture/Community Planning Domestic
000-1605	House, 2800 Arlington Ridge Road,	1925-1936	Architecture/Community Planning Domestic
000-1606	House, 2811 Arlington Ridge Road,	1936-1942	Architecture/Community Planning . Domestic
000-1607	House, 1116 28th Street, South	1936-1942	Architecture/Community Planning Domestic
000-1608	House, 1110 28th Street, South	1935-1936	Architecture/Community Planning Domestic
000-1609	House, 1119 28th Street, South	1925-1936	Architecture/Community Planning Domestic
000-1610	House, 1120 28th Street, South	1941	Architecture/Community Planning Domestic
000-1611	House, 2705 Lang Street, South	1925-1936	Architecture/Community Planning Domestic
000-1612	House, 1127 28th Street, South	1925-1935	Architecture/Community Planning Domestic
000-1613	House, 2724 Arlington Ridge Road, South	1925-1936	Architecture/Community Planning Domestic
000-1614	House, 2709 Lang Street, South	1936-1942	Architecture/Community Planning Domestic
000-1615	House, 2721 Arlington Ridge Road, South	1925-1936	Architecture/Community Planning Domestic
000-1616	House, 2728 Arlington Ridge Road, South	1925-1935	Architecture/Community Planning Domestic
000-1617	House, 2708 Arlington Ridge Road, South	1925-1936	Architecture/Community Planning Domestic .
000-1618	House, 2722 Arlington Ridge Road, South	1925-1935	Architecture/Community Planning Domestic
000-1619	House, 2707 Arlington Ridge Road,	1925-1936	Architecture/Community Planning Domestic
000-1620	House, 2712 Arlington Ridge Road, South	1925-1935	Architecture/Community Planning Domestic
000-1621	House, 3137 Glebe Road, South	1936-1942	Architecture/Community Planning Domestic
000-1622	House, 2710 Arlington Ridge Road, South	1930-1936	Architecture/Community Planning Domestic
000-1623	House, 2808 Ives Street, South	1936-1942	Architecture/Community Planning Domestic
000-1624	House, 2706 Arlington Ridge Road, South	1930-1935	Architecture/Community Planning Domestic
000-1625	House, 2815 Ives Street, South	1936-1942	Architecture/Community Planning Domestic
000-1626	House, 3127 Glebe Road, South	1936-1942	Architecture/Community Planning Domestic
000-1627	House, 3211 Glebe Road, South	1936-1942	Architecture/Community Planning Domestic

VOHR ID #	PROPERTY NAME	DATE	VDHR HISTORIC THEME
000-1628	House, 3141 Glebe Road, South	1936-1942	Architecture/Community Planning Domestic
000-1629	Twin Dwellings, High Street and Hill Street, South	1936-1942	Architecture/Community Planning Domestic
000-1629-001	Twin Dwelling, 3102-3104 High Street, South	1936-1942	Architecture/Community Planning Domestic
000-1629-002	Twin Dwelling, 3103-3105 Hill Street, South	1936-1942	Architecture/Community Planning Domestic
000-1630	House, 3207 Glebe Road, South	1936-1942	Architecture/Community Planning Domestic
000-1631	House, 3111 Grove Street, South	1936-1942	Architecture/Community Planning Domestic
000-1632	House, 3215 Glebe Road, South	1936-1942	Architecture/Community Planning Domestic
000-1633	House, 600 29th Road, South	1936-1942	Architecture/Community Planning Domestic
000-1634	Twin Dwellings, High Street, South	1936-1942	Architecture/Community Planning Domestic
000-1634-001	Twin Dwelling, 3105-3107 High Street, South	1936-1942	Architecture/Community Planning Domestic
000-1634-002	Twin Dwelling, 3101-3103 High Street, South	1936-1942	Architecture/Community Planning Domestic
000-1634-003	Twin Dwelling, 3109-3111 High Street, South	1936-1942	Architecture/Community Planning Domestic
000-1634-004	Twin Dwelling, 3110-3112 High Street, South	1936-1942	Architecture/Community Planning Domestic
000-1635	House, 714 22nd Street, South	1936-1942	Architecture/Community Planning Domestic
000-1636	Twin Dwellings, High Street, South	1936-1942	Architecture/Community Planning Domestic
000-1636-001	Twin Dwelling, 3114-3116 High Street, South •	1936-1942	Architecture/Community Planning Domestic
000-1636-002	Twin Dwelling, 3113-3115 High Street, South	1936-1942	Architecture/Community Planning Domestic
000-1637	House, 539 23rd Street, South Astrology Readings By Flora	1920-1936	Architecture/Community Planning Commerce/Trade Domestic
000-1638	House, 3113 Grove Street, South	1936-1942	Architecture/Community Planning Domestic
000-1639	Store, 523-525 23rd Street, South Bangkok Gourmet Restaurant Subway	1925-1936	Architecture/Community Planning Commerce/Trade Domestic
000-1640	House, 605 29th Road, South	1936-1942	Architecture/Community Planning Domestic
000-1641	Store, 513-515 23rd Street, South China Restaurant Taco House Restaurant	1925-1935	Architecture/Community Planning Commerce/Trade
000-1642	House, 543 23rd Street, South Airport Motors Inc. Used Cars	1925-1935	Architecture/Community Planning Commerce/Trade
000-1643	Acme Supermarket 7-Eleven Convenience Store	1930-1942	Architecture/Community Planning Commerce/Trade
000-1644	Commercial Building, 529 23rd Street, South Crystal City Sports Pub - Annex	1936-1942	Architecture/Community Planning Commerce/Trade

VOHR ID #	PROPERTY NAME	DATE	VOHR HISTORIC THEME
000-1645	Young Chow Restaurant	1936-1942	Architecture/Community Planning Commerce/Trade
000-1646	Arlington Fire Department Number 5 Jefferson District Fire Department Zavarella's Music	1928	Architecture/Community Planning Commerce/Trade Government/Law/Political
000-1647	House, 1001 Rolfe Street, South	1925-1936	Architecture/Community Planning - Domestic
000-1648	House, 526 23rd Street, South Portofino Restaurant	1930-1936	Architecture/Community Planning Commerce/Trade Domestic
000-1649	House, 1022 Rolfe Street, South	1920-1936	Architecture/Community Planning Domestic
000-1650	House, 1014 Rolfe Street, South	1925-1936	Architecture/Community Planning Domestic
000-1651	House, 1102 Queen Street, South	1885-1900	Architecture/Community Planning Domestic
000-1652	House, 1026 Rolfe Street, South	1925-1936	Architecture/Community Planning Domestic
000-1653	House, 1006 Queen Street, South	1905-1920	Architecture/Community Planning Domestic
000-1654	House, 1716 12th Street, South	1925-1926	Architecture/Community Planning Domestic
000-1655	House, 1541 lith Street, South	1885-1900	Architecture/Community Planning Domestic
000-1656	House, 1563 11th Street, South	1925-1936	Architecture/Community Planning Domestic
000-1657	House, 1526 11th Street, South	1920-1936	Architecture/Community Planning Domestic
000-1658	House, 1533 11th Street, South	1890-1910	Architecture/Community Planning - Domestic
000-1659	House, 1606 11th Street, South House, 1606 12th Street, South	1875-1890	Architecture/Community Planning Domestic
000-1660	Twin Öwelling, 1521–1523 llth Street, South	1925-1936	Architecture/Community Planning Domestic
000-1661	House, 1726 Columbia Pike	1920-1936	Architecture/Community Planning Domestic
000-1662	House, 1558 12th Street, South	1910-1925	Architecture/Community Planning Domestic
000-1663	House, 1806 Columbia Pike	1925-1936	Architecture/Community Planning Domestic
000-1664	House, 1624 12th Street, South	1925-1935	Architecture/Community Planning Domestic
000-1665	Hoffman-Boston School Carver Community Center	1930-1936	Architecture/Community Planning Education Social
000-1666	House, 1724 Columbia Pike	1930-1936	Architecture/Community Planning Domestic
000-1667	House, 1704 14th Street, South	1925-1936	Architecture/Community Planning Domestic
000-1668	House, 1829 Columbia Pike	1925-1936	Architecture/Community Planning Domestic
000-1669	House, 1724 14th Street, South	1920-1936	Architecture/Community Planning . Domestic
000-1670	House, 1700 14th Street, South	1925-1935	Architecture/Community Planning

Page No. 17

ARLINGTON COUNTY SURVEY: THEMATIC REPORT BY ID#

VOHR ID #	PROPERTY NAME	DATE	VDHR HISTORIC THEME
000-1671	House, 1719 l4th Street, South	1920-1936	Domestic Architecture/Community Planning Commerce/Trade
000-1672	House, 1714 l4th Street, South	1925-1935	Domestic Architecture/Community Planning Domestic
000-1673	House, 1709 14th Street, South	1920-1936	Architecture/Community Planning Domestic
000-1674	House, 1721 14th Street, South	1925-1935	Architecture/Community Planning Domestic
000-1675	House, 912 Orme Street, South	1935	Architecture/Community Planning Domestic
000-1676	House, 1705 14th Street, South	1925-1935	Architecture/Community Planning Domestic
000-1677	House, 920 Oak Street, South	1935	Architecture/Community Planning Domestic
000-1678	House, 908 Orme Street, South	1935	Architecture/Community Planning Domestic
000-1679	House, 2707 11th Street, South	1920-1936	Architecture/Community Planning Domestic
000-1680	House, 921 Oak Street, South	1935	Architecture/Community Planning Domestic
000-1681	House, 2614 11th Street, South	1920-1936	Architecture/Community Planning Domestic
000-1682	House, 2615 11th Street, South	1938	Architecture/Community Planning Domestic
000-1683	House, 2617 12th Street, South	1925-1936	Architecture/Community Planning Domestic
000-1684	House, 2610 11th Street, South	1922	Architecture/Community Planning Domestic
000-1685	House, 1203 Edgewood Street, South	1920-1936	Architecture/Community Planning Domestic
000-1686	House, 1621 12th Street, South	1936	Architecture/Community Planning Domestic
000-1687	House, 1100 Edgewood Street, South	1900-1915	Architecture/Community Planning Domestic
000-1688	House, 1108 Edgewood Street, South	1905-1920	Architecture/Community Planning Domestic
000-1689	House, 1100 Cleveland Street, South	1920-1936	Architecture/Community Planning Domestic
000-1690	Arlington Volunteer Fire Department Number 1	1930	Architecture/Community Planning Commerce/Trade
000-1691	The Uncommon Market House, 2811 12th Street, South	1905	Government/Law/Political Architecture/Community Planning
000-1692	House, 2803 12th Street, South	1905-1920	Domestic Architecture/Community Planning
000-1693	House, 1315 Edgewood Street, South	1927	Domestic Architecture/Community Planning
000-1694	House, 2823 13th Stweet, South	1929	Domestic Architecture/Community Planning
000-1695	House, 2705 13th Street, South	1925	Domestic Architecture/Community Planning
000-1696	House, 1301 Edgewood Street, South	1930-1936	Domestic Architecture/Community Planning

Page No. 18

VOHR ID #	PROPERTY NAME	DATE	VOHR HISTORIC THEME
28 28 28 28 28 28 28 28 28 28 28 28 28 2	20 20 20 20 20 20 20 20 20 20 20 20 20 2		Domestic .
000-1697	House, 1210 Walter Reed Drive, South	1895-1910	Architecture/Community Planning Domestic
000-1698	House, 2703 13th Street, South	1936-1940	Architecture/Community Planning Domestic
000-1699	House, 916 Ode Street, South	1935-1936	Architecture/Community Planning Domestic
000-1700	House, 3007 12th Street, South	1895-1910	Architecture/Community Planning Domestic
000-1701	House, 903 Ode Street, South	1935-1936	Architecture/Community Planning Domestic
000-1702	House, 921 Ode Street, South	1935	Architecture/Community Planning Domestic
000-1703	House, 900 Ode Street, South	1935-1936	Architecture/Community Planning Domestic
000-1704	House, 909 Ode Street, South	1935	Architecture/Community Planning Domestic
000-1705	House, 906 Ode Street, South	1935-1936	Architecture/Community Planning Domestic
000-1706	House, 901 Ode Street, South	1935	Architecture/Community Planning Domestic
000-1707	House, 917 Oak Street, South	1935-1936	Architecture/Community Planning Domestic
000-1708	House, 902 Ode Street, South	1935	Architecture/Community Planning . Domestic
000-1709	House, 902 Oak Street, South	1935-1936	Architecture/Community Planning Domestic
000-1710	House, 908 Oak Street, South	1935	Architecture/Community Planning Domestic
000-1711	House, 818 Oak Street, South	1935-1936	Architecture/Community Planning Domestic
000-1712	House, 906 Oak Street, South	1935	Architecture/Community Planning Domestic
000-1713	House, 3018 12th Street, South	1895-1910	Architecture/Community Planning Domestic
000-1714	House, 900 Oak Street, South	1935	Architecture/Community Planning Domestic
000-1715	House, 3017 12th Street, South	1916-1917	Architecture/Community Planning Domestic
000-1716	House, 3014 12th Street, South	1895-1910	Architecture/Community Planning Domestic
000-1717	House, 3115 13th Street, South	1920	Architecture/Community Planning Domestic
000-1718	House, 3008 12th Street, South	1915-1925	Architecture/Community Planning Domestic
000-1719	House, 3127 13th Street, South	1915-1930	Architecture/Community Planning Domestic
000-1720	House, 3011 13th Street, South	1900-1915	Architecture/Community Planning Domestic
000-1721	House, 1107 Highland Street, South	1920-1935	Architecture/Community Planning Domestic
000-1722	House, 3121 13th Street, South	1920-1930	Architecture/Community Planning Domestic
000-1723	House, 1103 Highland Street, South	1920-1935	Architecture/Community Planning

Page No. 19
ARLINGTON COUNTY SURVEY: THEMATIC REPORT BY ID#

VOHR ID #	PROPERTY NAME	DATE	VDHR HISTORIC THEME
000-1724	House, 1036 Highland Street, South Ethiopian Development Office	1920-1930	Domestic Architecture/Community Planning Domestic Ethnicity/Immigration
000-1725	House, 3233 13th Street, South	1925-1936	Social Architecture/Community Planning Domestic
000-1726	House, 3117 12th Street, South	1930-1936	Architecture/Community Planning Domestic
000-1727	House, 3235 13th Street, South	1925-1936	Architecture/Community Planning Domestic
000-1728	Miles Munson House ACRI- Arlington City Community Residences	1890-1905	Architecture/Community Planning Domestic Military/Defense
000-1729	House, 3501 13th Street, South	1910-1925	Architecture/Community Planning Domestic
000-1730	House, 1216 Glebe Road, South	1895-1910	Architecture/Community Planning Domestic
000-1731	House, 3510 13th Street, South	1920-1935	Architecture/Community Planning Domestic
000-1732	House, 3502 13th Street, South	1930-1936	Architecture/Community Planning . Domestic
000-1733	House, 1301 Monroe Street, South	1915	Architecture/Community Planning Domestic
000-1734	House, 1310 Glebe Road, South	1930-1936	Architecture/Community Planning Domestic
000-1735	House, 1305 Monroe Street, South	1915	Architecture/Community Planning Domestic
000-1736	House, 1216 Monroe Street, South	1920-1930	Architecture/Community Planning Domestic
000-1737	House, 1122 Monroe Street, South	1920-1935	Architecture/Community Planning Domestic
000-1738	House, 1210 Monroe Street, South	1935	Architecture/Community Planning Domestic
000-1739	House, 3701 13th Street, South	1920-1935	Architecture/Community Planning Domestic
000-1740	House, 1110 Monroe Street, South	1930-1936	Architecture/Community Planning Domestic
000-1741	House, 3706 14th Street, South	1910-1925	Architecture/Community Planning Domestic
000-1742	House, 3713 13th Street, South	1929	Architecture/Community Planning Domestic
000-1743	House, 3742 14th Street, South	1920-1935	Architecture/Community Planning Domestic
000-1744	House, 3614 14th Street, South	1895-1910	Architecture/Community Planning Domestic
000-1745	House, 3801 14th Street, South	1920-1935	Architecture/Community Planning Domestic
000-1746	House, 3712 14th Street, South	1920-1935	Architecture/Community Planning Domestic
000-1747	House, 3701 14th Street, South	1920-1936	Architecture/Community Planning Domestic
000-1748	House, 3815 14th Street, South	1915	Architecture/Community Planning Domestic

VDHR ID #	PROPERTY NAME	DATE	VDHR HISTORIC THEME
000-1749	House, 1418 Nelson Street, South	1915-1930	Architecture/Community Planning Domestic
000-1750	House, 3725 14th Street, South	1920-1935	Architecture/Community Planning Domestic
000-1751	House, 1500 Nelson Street, South	1922	Architecture/Community Planning Domestic
000-1752	House, 3721 14th Street, South	1920-1935	Architecture/Community Planning
000-1753	House, 3500 16th Street, South	1920-1935	Domestic Architecture/Community Planning
000-1754	House, 1417 Nelson Street, South	1920-1935	Domestic Architecture/Community Planning
000-1755	House, 3506 16th Street, South	1918	Domestic Architecture/Community Planning
000-1756	House, 3507 16th Street, South	1920-1930	Domestic Architecture/Community Planning
000-1757	Travers Family Cemetery	1837	Domestic Funerary
000-1758	House, 3511 16th Street, South	1920-1930	Military/Defense Architecture/Community Planning
000-1759	House, 3535 16th Street, South	1885-1900	Domestic Architecture/Community Planning
000-1760	House, 3517 16th Street, South	1920-1930	Domestic Architecture/Community Planning Domestic
000-1761	House, 1619 16th Street, South	1920	Architecture/Community Planning
000-1762	House, 3516 16th Street, South	1930-1936	Domestic Architecture/Community Planning Domestic
000-1763	House, 1704 Monroe Street, South	1920-1935	Architecture/Community Planning
000-1764	House, 3532 16th Street, South	1920 - 1935	Domestic Architecture/Community Planning
000-1765	Kollmeyer-Corbett House	1850 - 1860	Domestic Architecture/Community Planning Domestic
			Military/Defense
000-1766	House, 1616 Monroe Street, South	1920-1935	Subsistence/Agriculture Architecture/Community Planning
000-1767	House, 3606 16th Street, South	1920-1935	Domestic Architecture/Community Planning
000-1768	House, 1710 Monroe Street, South	1925-1936	Domestic Architecture/Community Planning
000-1769	House, 3616 16th Street, South	1934	Domestic Architecture/Community Planning
000-1770	House, 3525 17th Street, South	1927	Domestic Architecture/Community Planning
000-1771	House, 3723 16th Street, South	1920-1935	Domestic Architecture/Community Planning
000-1772	House, 3621 16th Street, South	1900-1915	Domestic Architecture/Community Planning
000-1773	House, 3706 16th Street, South	1920-1936	Domestic Architecture/Community Planning
000-1774	House, 3718 16th Street, South	1920-1930	Domestic Architecture/Community Planning Domestic

VOHR ID #	PROPERTY NAME	DATE	VDHR HISTORIC THEME
000-1775	House, 3800 16th Street, South	1920-1936	Architecture/Community Planning Domestic
000-1776	House, 3722 16th Street, South	1920-1935	Architecture/Community Planning Domestic
000-1777	House, 3818 16th Street, South	1920-1936	Architecture/Community Planning Domestic
000-1778	House, 3806 16th Street, South	1930-1936	Architecture/Community Planning
000-1779	House, 1616 Oakland Street, South	1935	Domestic Architecture/Community Planning
000-1780	House, 1620 Oakland Street, South	1935	Domestic Architecture/Community Planning
000-1781	House, 1615 Oakland Street, South	1935	Domestic Architecture/Community Planning
000-1782	House, 1621 Oakland Street, South	1930-1935	Domestic Architecture/Community Planning
000-1783	House, 1703 Oakland Street, South	1885-1900	Domestic Architecture/Community Planning
000-1784	House, 1707 Oakland Street, South	1925-1935	Domestic Architecture/Community Planning •
000-1785	House, 1508 Oakland Street, South	1920-1935	Domestic Architecture/Community Planning
000-1786	House, 1507 Oakland Street, South	1920-1935	Domestic Architecture/Community Planning
000-1787	House, 1503 Oakland Street, South	1920-1935	Domestic Architecture/Community Planning Domestic
000-1788	House, 1413 Oakland Street, South	1925-1935	Architecture/Community Planning Domestic
000-1789	House, 1700 Nelson Street, South	1920-1935	Architecture/Community Planning Domestic
000-1790	House, 1624 Nelson Street, South	1920-1935	Architecture/Community Planning Domestic
000-1791	House, 1704 Nelson Street, South	1920-1935	Architecture/Community Planning
000-1792	House, 1625 Nelson Street, South	1925-1935	Domestic Architecture/Community Planning
000-1793	House, 1621 Nelson Street, South	1915-1930	Domestic Architecture/Community Planning
000-1794	House, 1701 Nelson Street, South	1930-1936	Domestic Architecture/Community Planning
000-1795	House, 1507 Monroe Street, South	1890-1905	Domestic Architecture/Community Planning
000-1796	House, 1615 Nelson Street, South	1925-1935	Domestic Architecture/Community Planning
000-1797	House, 1418 Monroe Street, South	1905-1920	Domestic Architecture/Community Planning
000-1798	House, 1417 Monroe Street, South	1890-1905	Domestic Architecture/Community Planning
000-1799	House, 1414 Glebe Road, South	1895-1910	Domestic Architecture/Community Planning
000-1800	House, 1322 Glebe Road, South	1920-1930	Domestic Architecture/Community Planning
000-1801	House, 1504 Glebe Road, South	1920-1935	Domestic Architecture/Community Planning Domestic

Page No. 22

ARLINGTON COUNTY SURVEY: THEMATIC REPORT BY ID#

VOHR ID #	PROPERTY NAME	DATE	VDHR HISTORIC THEME
000-1802	House, 1314 Glebe Road, South	1930-1936	Architecture/Community Planning Domestic
000-1803	House, 3915 16th Street, South	1920-1935	Architecture/Community Planning Domestic
000-1804	House, 1420 Glebe Road, South	1890-1905	Architecture/Community Planning
000-1805	House, 4015 16th Street, South	1925	Domestic Architecture/Community Planning
000-1806	House, 4003 16th Street, South	1920-1930	Domestic Architecture/Community Planning
000-1807	House, 4023 16th Street, South	1920-1935	Domestic Architecture/Community Planning Domestic
000-1808	House, 4007 16th Street, South	1925	Architecture/Community Planning
000-1809	House, 4203 16th Street, South	1920-1935	Domestic Architecture/Community Planning Domestic
000-1810	House, 4019 16th Street, South	1925-1930	Architecture/Community Planning Domestic
000-1811	House, 4122 16th Street, South	1920-1935	Architecture/Community Planning Domestic
000-1812	House, 4205 16th Street, South	1920-1930	Architecture/Community Planning Domestic
000-1813	House, 4216 16th Street, South	1930-1936	Architecture/Community Planning Domestic
000-1814	House, 4208 16th Street, South	1925-1935	Architecture/Community Planning Domestic
000-1815	House, 4223 l6th Street, South	1930-1936	Architecture/Community Planning Domestic
000-1816	House, 4220 16th Street, South	1930-1936	Architecture/Community Planning Domestic
000-1817	House, 1508 Randolph Street, South	1900	Architecture/Community Planning Domestic
000-1818	House, 4207 16th Street, South	1925-1935	Architecture/Community Planning Domestic
000-1819	House, 1421 Randolph Street, South	1920-1935	Architecture/Community Planning Domestic
000-1820	House, 1618 Randolph Street, South	1930-1936	Architecture/Community Planning Domestic
000-1821	House, 1308 Randolph Street, South	1915-1930	Architecture/Community Planning Domestic
000-1822	House, 1504 Randolph Street, South	1850	Architecture/Community Planning Domestic
000-1823	House, 1415 Quincy Street, South	1920-1935	Architecture/Community Planning Domestic
000-1824	House, 1310 Randolph Street, South	1920-1930	Architecture/Community Planning Domestic
000-1825	House, 3917 14th Street, South	1915-1930	Architecture/Community Planning Domestic
000-1826	House, 3922 14th Street, South	1920-1930	Architecture/Community Planning Domestic
000-1827	House, 1625 Quincy Street, South	1895-1910	Architecture/Community Planning Domestic
000-1828	House, 3918 14th Street, South	1920-1930	Architecture/Community Planning Domestic

VOHR ID #	PROPERTY NAME	DATE	VDHR HISTORIC THEME
000-1829	House, 4003 18th Street, South	1920-1935	Architecture/Community Planning Domestic
000-1830	House, 1620 Quincy Street, South	1920-1930	Architecture/Community Planning
000-1831	Symond's House	1880-1895	Domestic Architecture/Community Planning
000-1832	House, 1700 Quincy Street, South	1925-1935	Domestic Architecture/Community Planning
000-1833	House, 3538 18th Street, South	1900-1915	Domestic Architecture/Community Planning
000-1834	House, 4012 18th Street, South	1920-1930	Domestic Architecture/Community Planning
000-1835	House, 3530 18th Street, South	1915-1930	Domestic Architecture/Community Planning
000-1836	House, 3730 13th Street, South	1932	Domestic Architecture/Community Planning
000-1837	House, 840 Wayne Street, South	1925-1935	Domestic Architecture/Community Planning
000-1838	House, 817 Wayne Street, South	1920-1930	Domestic Architecture/Community Planning
000-1839	House, 801 Wayne Street, South	1925	Domestic Architecture/Community Planning
000-1840	House, 809 Wayne Street, South	1920-1935	Domestic Architecture/Community Planning
000-1841	House, 804 Vietch Street, South	1910-1925	Domestic Architecture/Community Planning
000-1842	House, 721 Wayne Street, South	1910-1925	Domestic Architecture/Community Planning
000-1843	House, 718 Vietch Street, South	1920-1935	Domestic Architecture/Community Planning
000-1844	House, 720 Vietch Street, South	1920-1930	Domestic Architecture/Community Planning
000-1845	House, 602 Adams Street, South	1920-1935	Domestic Architecture/Community Planning
000-1846	House, 619 Adams Street, South	1930-1936	Domestic Architecture/Community Planning
000-1847	House, 720 Adams Street, South	1915-1930	Domestic Architecture/Community Planning •
000-1848	House, 803 Barton Street, South	1924	Domestic Architecture/Community Planning
000-1849	House, 841 Barton Street, South	1920-1935	Domestic Architecture/Community Planning
000-1850	House, 802 Barton Street, South	1920-1935	Domestic Architecture/Community Planning
000-1851	House, 729 Barton Street, South	1920-1935	Domestic Architecture/Community Planning
000-1852	House, 819 Barton Street, South	1930-1936	Domestic Architecture/Community Planning
000-1853	House, 723 Barton Street, South	1929	Domestic Architecture/Community Planning
000-1854	House, 804 Barton Street, South	1936	Domestic Architecture/Community Planning
000-1855	House, 707 Barton Street, South	1920-1935	Domestic Architecture/Community Planning
			Domestic

Page No. 24

ARLINGTON COUNTY SURVEY: THEMATIC REPORT BY ID#

VOHR ID #	PROPERTY NAME	DATE	VDHR HISTORIC THEME
000-1856	House, 717 Barton Street, South	1940	Architecture/Community Planning Domestic
000-1857	House, 635 Barton Street, South	1920-1936	Architecture/Community Planning Domestic
000-1858	House, 701 Barton Street, South	1930	Architecture/Community Planning Domestic
000-1859	House, 631 Barton Street, South	1920-1935	Architecture/Community Planning Domestic
000-1860	House, 626 Barton Street, South	1925	Architecture/Community Planning Domestic
000-1861	House, 619 Barton Street, South	1920-1935	Architecture/Community Planning . Domestic
000-1862	House, 627 Barton Street, South	1920-1930	Architecture/Community Planning Domestic
000-1863	House, 615 Barton Street, South	1920-1935	Architecture/Community Planning Domestic
000-1864	House, 623 Barton Street, South	1925-1935	Architecture/Community Planning Domestic
000-1865	House, 630 Barton Street, South	1920-1936	Architecture/Community Planning Domestic
000-1866	House, 609 Barton Street, South	1930	Architecture/Community Planning Domestic
000-1867	House, 702 Barton Street, South	1920-1936	Architecture/Community Planning Domestic
000-1868	House, 606 Barton Street, South	1920-1930	Architecture/Community Planning Domestic
000-1869	House, 710 Barton Street, South	1920-1935	Architecture/Community Planning Domestic
000-1870	House, 614 Barton Street, South	1925-1935	Architecture/Community Planning Domestic
000-1871	House, 504 Adams Street, South	1920-1935	Architecture/Community Planning Domestic
000-1872	House, 718 Barton Street, South	1923-1926	Architecture/Community Planning Domestic .
000-1873	House, 322 Adams Street, South	1915-1930	Architecture/Community Planning Domestic
000-1874	House, 616 Adams Street, South	1934	Architecture/Community Planning Domestic
000-1875	House, 319 Adams Street, South	1890-1905	Architecture/Community Planning Domestic
000-1876	House, 404 Adams Street, South	1920-1930	Architecture/Community Planning Domestic
000-1877	House, 409 Adams Street, South	1890-1910	Architecture/Community Planning Domestic
000-1878	House, 301 Adams Street, South	1910-1925	Architecture/Community Planning Domestic
000-1879	House, 419 Adams Street, South	1890 - 1895	Architecture/Community Planning Domestic
000-1880	House, 315 Adams Street, South	1900-1915	Architecture/Community Planning Domestic
000-1881	House, 416 Wayne Street, South	1900-1915	Architecture/Community Planning Domestic
000-1882	House, 403 Adams Street, South	1890-1905	Architecture/Community Planning Domestic

Page No. 25

VOHR ID #	PROPERTY NAME	DATE	VOHR HISTORIC THEME
000-1883	House, 402 Wayne Street, South	1900-1915	Architecture/Community Planning Domestic
000-1884	House, 415 Adams Street, South	1905-1920	Architecture/Community Planning Domestic
000-1885	House, 307 Adams Street, South	1885-1900	Architecture/Community Planning Domestic
000-1886	House, 507 Adams Street, South	1905-1920	Architecture/Community Planning Domestic
000-1887	House, 2321 2nd Street, South	1925-1935	Architecture/Community Planning · Domestic
000-1888	House, 412 Wayne Street, South	1920-1930	Architecture/Community Planning Domestic
000-1889	House, 2417 2nd Street, South	1933	Architecture/Community Planning Domestic
000-1890	House, 300 Wayne Street, South	1895-1910	Ethnicity/Immigration Architecture/Community Planning Domestic
000-1891	House, 302 Barton Street, South	1920-1935	Architecture/Community Planning Domestic
000-1892	House, 405 Barton Street, South	1920-1930	Architecture/Community Planning Domestic
000-1893	House, 310 Barton Street, South	1920-1935	Architecture/Community Planning Domestic
000-1894	House, 412 Cleveland Street, South	1895-1910	Architecture/Community Planning Domestic
000-1895	House, 305 Barton Street, South	1920-1936	Architecture/Community Planning Domestic
000-1896	House, 308 Cleveland Street, South	1915-1930	Architecture/Community Planning Domestic
000-1897	House, 409 Barton Street, South	1921-1929	Architecture/Community Planning Domestic
000-1898	House, 210 Cleveland Street, South	1880-1900	Architecture/Community Planning · Domestic
000-1899	House, 404 Cleveland Street, South	1905-1920	Architecture/Community Planning Domestic
000-1900	House, 2608 2nd Street, South	1910	Architecture/Community Planning Domestic
000-1901	House, 302 Cleveland Street, South	1915-1930	Architecture/Community Planning Domestic
000-1902	House, 300 Edgewood Street, South	1925-1935	Architecture/Community Planning Domestic
000-1903	House, 204 Cleveland Street, South	1890-1905	Architecture/Community Planning Domestic
000-1904	House, 401 Edgewood Street, South	1900	Architecture/Community Planning Domestic
000-1905	House, 2800 2nd Street, South	1920-1935	Architecture/Community Planning Domestic
000-1906	House, 419 Edgewood Street, South	1920-1930	Architecture/Community Planning Domestic
000-1907	House, 209 Edgewood Street, South	1915-1930	Architecture/Community Planning Domestic
000-1908	House, 412 Edgewood Street, South	1920-1930	Architecture/Community Planning Domestic
000-1909	House, 302 Edgewood Street, South	1890-1905	Architecture/Community Planning

Page No. 26

VOHR ID #	PROPERTY NAME	DATE	VDHR HISTORIC THEME
*****			Domestic
000-1910	House, 2808 5th Street, South	1905-1906	Architecture/Community Planning Domestic
000-1911	House, 420 Edgewood Street, South	1920-1936	Architecture/Community Planning Domestic
000-1912	House, 302 Wayne Street, South	1890-1905	Architecture/Community Planning Domestic
000-1913	House, 406 Edgewood Street, South	1920-1935	Architecture/Community Planning Domestic
000-1914	House, 2317 2nd Street, South	1925-1935	Architecture/Community Planning Domestic
000-1915	House, 417 Fillmore Street, South	1932	Architecture/Community Planning Domestic
000-1916	Butler House	1879-1889	Architecture/Community Planning Domestic Ethnicity/Immigration Settlement Patterns
000-1917	House, 203 Fillmore Street, South	1915-1930	Architecture/Community Planning Domestic
000-1918	House, 210 Barton Street, South	1940-1945	Architecture/Community Planning Domestic
000-1919	House, 2813 2nd Street, South	1895-1910	Architecture/Community Planning Domestic
000-1920	House, 306 Barton Street, South	1921 - 1925	Architecture/Community Planning Domestic
000-1921	House, 2805 2nd Street, South	1915-1930	Architecture/Community Planning Domestic
000-1922	House, 316 Barton Street, South	1925	Architecture/Community Planning Domestic
000-1923	Hunter Station Finkelstein Store	1890-1905	Architecture/Community Planning Commerce/Trade Domestic
	***************************************	1000 1000	Transportation/Communication
000-1924	House, 303 Barton Street, South	1920-1930	Architecture/Community Planning Domestic
000-1925	House, 2525 2nd Street, South	1920-1935	Architecture/Community Planning Domestic
000-1926	House, 401 Fillmore Street, South	1890-1905	Architecture/Community Planning Domestic
000-1927	House, 2700 1st Street, South	1915-1930	Architecture/Community Planning Domestic
000-1928	House, 2808 2nd Street, South	1900-1915	Architecture/Community Planning Domestic
000-1929	House, 2708 1st Street, South	1915-1930	Architecture/Community Planning Domestic
000-1930	House, 2701 2nd Street, South	1925-1935	Architecture/Community Planning Domestic
000-1931	House, 2315 1st Street, South	1910-1925	Architecture/Community Planning Domestic
000-1932	House, 2415 1st Street, South	1870-1885	Architecture/Community Planning Domestic
000-1933	House, 113 Fillmore Street, South	1915-1930	Architecture/Community Planning Domestic
000-1934	House, 2701 1st Street, South	1900-1915	Architecture/Community Planning

Page No. 27

VDHR ID #	PROPERTY NAME	DATE	VDHR HISTORIC THEME
000-1935	House, 7 Garfield Street, South	1910-1925	Domestic Architecture/Community Planning
000-1936	House, 2608 1st Street, South	1946	Domestic Architecture/Community Planning
000-1937	House, 19 Garfield Street, South	1920-1935	Domestic Architecture/Community Planning Domestic
000-1938	House, 2309 1st Street, South	1910-1925	Architecture/Community Planning Domestic
000-1939	House, 102 Garfield Street, South	1915-1930	Architecture/Community Planning
000-1940	Dr. Holmes House	1918	Domestic Architecture/Community Planning Domestic Ethnicity/Immigration
000-1941	House, 119 Garfield Street, South	1927	Settlement Patterns Architecture/Community Planning Domestic
000-1942	House, 17 Fenwick Street, South	1925-1935	Architecture/Community Planning Domestic
000-1943	House, 125 Garfield Street, South	1920-1935	Architecture/Community Planning
000-1944	House, 101 Garfield Street, South	1925-1935	Domestic Architecture/Community Planning
000-1945	House, 3001 2nd Street, South	1920-1936	Domestic Architecture/Community Planning
000-1946	House, 20 Garfield Street, South	1930-1936	Domestic Architecture/Community Planning
000-1947	House, 127 Highland Street, South	1895-1910	Domestic Architecture/Community Planning
000-1948	House, 107 Garfield Street, South	1920-1930	Oomestic Architecture/Community Planning
000-1949	House, 138 Garfield Street, South	1920-1935	Domestic Architecture/Community Planning
000-1950	House, 116 Garfield Street, South	1920-1930	Oomestic Architecture/Community Planning
000-1951	House, 2909 2nd Street, South	1920-1936	Domestic Architecture/Community Planning Domestic
000-1952	House, 3017 2nd Street, South	1910-1925	Architecture/Community Planning
000-1953	House, 108 Highland Street, South	1917-1919	Domestic Architecture/Community Planning
000-1954	House, 111 Highland Street, South	1920	Domestic Architecture/Community Planning
000-1955	House, 18 Highland Street, South	1920-1935	Domestic Architecture/Community Planning
000-1956	House, 132 Garfield Street, South	1921	Domestic Architecture/Community Planning
000-1957	House, 15 Highland Street, South	1920-1936	Domestic Architecture/Community Planning
000-1958	House, 3103 2nd Street, South	1910-1925	Domestic Architecture/Community Planning
000-1959	House, 7 Highland Street, South	1934	Domestic Architecture/Community Planning
000-1960	House, 130 Highland Street, South	1920-1930	Domestic Architecture/Community Planning

VOHR ID #	PROPERTY NAME	DATE	VOHR HISTORIC THEME
000-1961	House, 302 Highland Street, South	1920-1935	Domestic Architecture/Community Planning Domestic
000-1962	House, 105 Highland Street, South	1920-1930	Architecture/Community Planning Domestic
000-1963	House, 303 Highland Street, South	1920-1935	Architecture/Community Planning Domestic
000-1964	House, 12 Highland Street, South	1925-1935	Architecture/Community Planning Domestic
000-1965	House, 3024 2nd Street, South	1920-1935	Architecture/Community Planning Domestic
000-1966	House, 3100 Arlington Boulevard	1920-1930	Architecture/Community Planning Domestic
000-1967	House, 309 Highland Street, South	1920-1935	Architecture/Community Planning Domestic
000-1968	House, 3107 2nd Street, South	1920-1930	Architecture/Community Planning Domestic
000-1969	House, 407 Highland Street, South	1915-1930	Architecture/Community Planning Domestic
000-1970	House, 304 Highland Street, South	1930-1935	Architecture/Community Planning Domestic
000-1971	House, 504 Highland Street, South	1920-1935	Architecture/Community Planning Domestic
000-1972	House, 3102 2nd Street, South	1910-1925	Architecture/Community Planning Domestic
000-1973	House, 419 Highland Street, South	1920-1935	Architecture/Community Planning Domestic
000-1974	House, 401 Highland Street, South	1915-1925	Architecture/Community Planning Domestic
000-1975	House, 601 Highland Street, South	1920-1935	Architecture/Community Planning Domestic
000-1976	House, 404 Highland Street, South	1920-1930	Architecture/Community Planning Domestic
000-1977	House, 3007 6th Street, South	1920-1935	Architecture/Community Planning Domestic
000-1978	House, 510 Highland Street, South	1895-1910	Architecture/Community Planning Domestic
000-1979	House, 2915 6th Street, South	1920-1935	Architecture/Community Planning Domestic
000-1980	House, 509 Highland Street, South	1915-1925	
000-1981	House, 612 Garfield Street, South	1920-1935	Architecture/Community Planning Domestic
000-1982	House, 615 Highland Street, South	1925-1935	Architecture/Community Planning Domestic
000-1983	House, 626 Garfield Street, South	1920-1935	Architecture/Community Planning Domestic
000-1984	House, 3004 6th Street, South	1935	Architecture/Community Planning Domestic
000-1985	House, 627 Garfield Street, South	1920-1936	Architecture/Community Planning Domestic
000-1986	House, 2919 6th Street, South	1920-1930	Architecture/Community Planning Domestic
000-1987	House, 2915 7th Street, South	1947-1950	

Page No. 29

ARLINGTON COUNTY SURVEY: THEMATIC REPORT BY ID#

VOHR ID #	PROPERTY NAME	DATE	VOHR HISTORIC THEME
000-1988	House, 3000 6th Street, South	1935	Domestic Architecture/Community Planning Domestic
000-1989	House, 3115 7th Street, South	1936-1942	Architecture/Community Planning · Domestic
000-1990	VDOT - Central Control Building	1915-1930	Architecture/Community Planning Domestic Subsistence/Agriculture
000-1991	House, 3119 7th Street, South	1936-1942	Architecture/Community Planning  Domestic
000-1992	House, 620 Garfield Street, South	1930-1935	Architecture/Community Planning Domestic
000-1993	House, 3211 7th Street, South	1915-1930	Architecture/Community Planning Domestic
000-1994	House, 615 Garfield Street, South	1930-1936	Architecture/Community Planning Domestic
000-1995	House, 713 Glebe Road, South	1920-1935	Architecture/Community Planning Domestic
000-1996	House, 516 Fillmore Street, South	1930-1936	Architecture/Community Planning Domestic
000-1997	House, 807 Glebe Road, South	1920-1935	Architecture/Community Planning Domestic
000-1998	House, 700 Highland Street, South	1916	Architecture/Community Planning Domestic
000-1999	House, 3414 8th Street, South	1920-1935	Architecture/Community Planning Domestic
000-2000	House, 3123 7th Street, South	1936-1942	Architecture/Community Planning · Domestic
000-2001	House, 3418 8th Street, South	1920-1935	Architecture/Community Planning Domestic
000-2002	House, 3215 7th Street, South	1920-1935	Architecture/Community Planning Domestic
000-2003	House, 5941 4th Street, South	1895-1910	Architecture/Community Planning Domestic
000-2004	House, 719 Glebe Road, South	1920-1935	Architecture/Community Planning Domestic
000-2005	House, 3513 8th Street, South	1920-1935	Architecture/Community Planning Domestic
000-2006	House, 801 Glebe Road, South	1915-1930	Architecture/Community Planning Domestic
000-2007	House, 815 Lincoln Street, South	1920-1935	Architecture/Community Planning Domestic
000-2008	House, 802 Glebe Road, South	1920-1930	Architecture/Community Planning Domestic
000-2009	House, 819 Lincoln Street, South	1920-1930	Architecture/Community Planning Domestic
000-2010	House, 3508 8th Street, South	1930-1936	Architecture/Community Planning Domestic
000-2011	House, 3424 9th Street, South	1920-1935	Architecture/Community Planning Domestic
000-2012	House, 3512 8th Street, South	1930	Architecture/Community Planning Domestic
000-2013	House, 2810 Arlington Ridge Road, South	1936-1942	Architecture/Community Planning Domestic

VOHR ID #	PROPERTY NAME	DATE	VDHR HISTORIC THEME
000-2014	House, 3507 8th Street, South	1920-1930	Architecture/Community Planning . Domestic
000-2015	House, 2818 Arlington Ridge Road, South	1936-1942	Architecture/Community Planning Domestic
000-2016	House, 3511 8th Street, South	1936-1942	Architecture/Community Planning Domestic
000-2017	Springhill Farm Alcova	1847-1860	Architecture/Community Planning Domestic
000-2018	House, 809 Lincoln Street, South	1930-1936	Architecture/Community Planning Domestic
000-2019	House, 2000 6th Street, South	1920-1 <b>93</b> 6	Architecture/Community Planning Domestic
000-2020	House, 2804 Arlington Ridge Road, South	1936-1942	Architecture/Community Planning Domestic
000-2021	House, 2033 6th Street, South	1920-1936	Architecture/Community Planning Domestic
000-2022	House, 2814 Arlington Ridge Road, South	1936-1942	Architecture/Community Planning Domestic
000-2023	House, 3610 Arlington Boulevard	1935-1940	Architecture/Community Planning Domestic
000-2024	House, 2822 Arlington Ridge Road, South	1936-1942	Architecture/Community Planning Domestic
000-2025	House, 3602 Arlington Boulevard	1935-1940	Architecture/Community Planning Domestic
000-2026	House, 2807 Arlington Ridge Road, South	1936-1942	Architecture/Community Planning Domestic
000-2027	House, 3516 Arlington Boulevard	1935-1940	Architecture/Community Planning Domestic
000-2028	House, 2020 6th Street, South	1935-1945	Architecture/Community Planning Domestic
000-2029	House, 3530 22nd Street, South	1915-1930	Architecture/Community Planning Domestic
000-2030	House, 2001 6th Street, South	1920-1935	Architecture/Community Planning Domestic
000-2031	House, 3501 7th Street, South	1920-1936	Architecture/Community Planning Domestic
000-2032	House, 311 Fillmore Street, South	1895-1910	Architecture/Community Planning Domestic
000-2033	House, 3511 7th Street, South	1920-1936	Architecture/Community Planning Domestic
000-2034	House, 3606 Arlington Boulevard	1935-1940	Architecture/Community Planning Domestic
000-2035	House, 3523 7th Street, South	1920-1936	Architecture/Community Planning Domestic
000-2036	House, 3524 Arlington Boulevard	1935-1940	Architecture/Community Planning Domestic
000-2037	House, 3619 7th Street, South	1920-1936	Architecture/Community Planning . Domestic
000-2038	House, 3520 Arlington Boulevard	1935-1940	Architecture/Community Planning Domestic
000-2039	House, 3616 7th Street, South	1927	Architecture/Community Planning Domestic
000-2040	True Salvation Temple	1949	Architecture/Community Planning Religion

Page No. 31

ARLINGTON COUNTY SURVEY: THEMATIC REPORT BY ID#

VOHR ID #	PROPERTY NAME	DATE	VOHR HISTORIC THEME
000-2041	Arlington Baptist Church	1941-1956	Architecture/Community Planning Religion
000-2042	House, 2143 Nelson Street, South	1936-1942	Architecture/Community Planning Domestic
000-2043	House, 3528 6th Street, South	1920-1936	Architecture/Community Planning Domestic
000-2044	House, 1919 Monroe Street, South	1936-1942	Architecture/Community Planning Domestic
000-2045	House, 612 Glebe Road, South	1920-1936	Architecture/Community Planning Domestic
000-2046	House, 700 Glebe Road, South	1920-1930	Architecture/Community Planning Domestic
000-2047	House, 3608 8th Street, South	1920-1936	Architecture/Community Planning Domestic
000-2048	House, 3519 7th Street, South	1932	Architecture/Community Planning Domestic
000-2049	House, 3809 8th Street, South	1920-1936	Architecture/Community Planning Domestic
000-2050	House, 3615 7th Street, South	1915-1930	Architecture/Community Planning Domestic
000-2051	House, 3830 8th Street, South	1926	Architecture/Community Planning Domestic
000-2052	House, 3707 7th Street, South	1928	Architecture/Community Planning Domestic
000-2053	House, 3836 8th Street, South	1920-1936	Architecture/Community Planning Domestic
000-2054	House, 3704 7th Street, South	1925 - 1930	Architecture/Community Planning Domestic
000-2055	House, 3915 9th Street, South	1920	Architecture/Community Planning Domestic
<b>0</b> 00-2056	House, 3526 7th Street, South	1920-1935	Architecture/Community Planning Domestic
000-2057	House, 4007 9th Street, South	1920-1936	Architecture/Community Planning Domestic
000-2058	House, 3606 6th Street, South	1938	Architecture/Community Planning Domestic
000-2059	House, 3423 7th Street, South	1920-1936	Architecture/Community Planning Domestic
000-2060	House, 3527 6th Street, South	1920-1930	Architecture/Community Planning Domestic
000-2061	House, 3057 7th Street, South	1920-1936	Architecture/Community Planning Domestic
000-2062	House, 3600 8th Street, South	1920-1930	Architecture/Community Planning Domestic
000-2063	House, 3531 7th Street, South	1920-1936	Architecture/Community Planning * Domestic
000-2064	House, 3717 8th Street, South	1920-1935	Architecture/Community Planning Domestic
000-2065	House, 3712 7th Street, South	1920-1930	Architecture/Community Planning Domestic
000-2066	House, 3704 8th Street, South	1920-1936	Architecture/Community Planning Domestic
000-2067	House, 3608 7th Street, South	1920-1930	Architecture/Community Planning Domestic

Page No. 32

VDHR ID #	PROPERTY NAME	DATE	VOHR HISTORIC THEME
000-2068	House, 3814 8th Street, South	1930-1940	Architecture/Community Planning Domestic
000-2069	House, 3524 7th Street, South	1925	Architecture/Community Planning Domestic
000-2070	House, 3834 8th Street, South	1920-1936	Architecture/Community Planning Domestic
000-2071	House, 3514 7th Street, South	1925-1936	Architecture/Community Planning Domestic
000-2072	House, 3918 8th Street, South	1920-1930	Architecture/Community Planning Domestic
000-2073	House, 3516 6th Street, South	1920-1936	Architecture/Community Planning Domestic
000-2074	House, 4001 9th Street, South	1925-1936	Architecture/Community Planning Domestic
000-2075	House, 3504 6th Street, South	1925-1936	Architecture/Community Planning Domestic
000-2076	House, 3903 9th Street, South	1920-1936	Architecture/Community Planning Domestic
000-2077	House, 3517 8th Street, South	1920-1936	Architecture/Community Planning • Domestic
000-2078	House, 903 Quincy Street, South	1925-1936	Architecture/Community Planning Domestic
000-2079	House, 912 Quincy Street, South	1920-1936	Architecture/Community Planning Domestic
000-2080	House, 3829 9th Street, South	1920-1936	Architecture/Community Planning Domestic
000-2081	House, 3914 9th Street, South	1920-1936	Architecture/Community Planning Domestic
000-2082	House, 3709 9th Street, South	1925-1936	Architecture/Community Planning Domestic
000-2083	House, 3713 9th Street, South	1920-1936	Architecture/Community Planning Domestic
000-2084	House, 812 Glebe Road, South	1925-1935	Architecture/Community Planning Domestic
000-2085	House, 3705 9th Street, South	1920-1930	Architecture/Community Planning Domestic
000-2086	House, 3818 8th Street, South	1920-1930	Architecture/Community Planning Domestic
000-2087	House, 816 Glebe Road, South	1925-1936	Architecture/Community Planning Domestic
000-2088	House, 3908 8th Street, South	1920-1930	Architecture/Community Planning Domestic
000-2089	House, 832 Glebe Road, South	1925	Architecture/Community Planning Domestic
000-2090	House, 3912 8th Street, South	1920-1935	Domestic
000-2091	House, 3417 9th Street, South	1920-1930	Domestic
000-2092	House, 827 Quincy Street, South	1920-1935	Architecture/Community Planning Domestic
000-2093	House, 3515 9th Street, South	1920-1930	Architecture/Community Planning Domestic
000-2094	House, 3911 9th Street, South	1920-1935	Architecture/Community Planning Domestic

Page No. 33

VDHR ID #	PROPERTY NAME	DATE	VDHR HISTORIC THEME
000-2095	House, 3517 9th Street, South	1920-1930	Architecture/Community Planning Domestic
000-2096	House, 902 Quincy Street, South	1925-1935	Architecture/Community Planning Domestic
000-2097	House, 3603 9th Street, South	1920-1930	Architecture/Community Planning Domestic
000-2098	House, 918 Quincy Street, South	1920-1935	Architecture/Community Planning Domestic
000-2099	House, 3609 9th Street, South	1920-1930	Architecture/Community Planning Domestic
000-2100	House, 3832 9th Street, South	1920-1930	Architecture/Community Planning Domestic
000-2101	House, 3613 9th Street, South	1920-1936	Architecture/Community Planning Domestic
000-2102	House, 842 Glebe Road, South	1920-1930	Architecture/Community Planning Domestic
000-2103	House, 3617 9th Street, South	1920-1936	Architecture/Community Planning Domestic
000-2104	House, 848 Glebe Road, South	1920-1930	Architecture/Community Planning Domestic
000-2105	House, 3701 9th Street, South	1920-1936	Architecture/Community Planning Domestic
000-2106	House, 816 Lincoln Street, South	1920-1930	Architecture/Community Planning Domestic
000-2107	House, 820 Glebe Road, South	1920-1936	Architecture/Community Planning Domestic
000-2108	House, 3508 9th Street, South	1920-1930	Architecture/Community Planning Domestic
000-2109	House, 824 Glebe Road, South	1920-1936	Architecture/Community Planning Domestic
000-2110	House, 912 Monroe Street, South	1920-1935	Architecture/Community Planning Domestic
000-2111	House, 3409 9th Street, South	1920-1936	Architecture/Community Planning Domestic
000-2112	House, 3520 9th Street, South	1925-1935	Architecture/Community Planning Domestic
000-2113	House, 3503 9th Street, South	1920-1936	Architecture/Community Planning Domestic
000-2114	House, 3616 9th Street, South	1920-1930	Architecture/Community Planning Domestic
000-2115	House, 3516 9th Street, South	1910-1925	Architecture/Community Planning Domestic
000-2116	House, 825 Monroe Street, South	1910-1925	Architecture/Community Planning Domestic
000-2117	House, 918-922 Monroe Street, South All American Imports	1921-1929	Architecture/Community Planning Domestic
000-2118	House, 3416 9th Street, South	1920-1930	Architecture/Community Planning Domestic
000-2119	House, 3612 9th Street, South	1920-1936	Architecture/Community Planning Domestic
000-2120	House, 904 Glebe Road, South	1920-1930	Architecture/Community Planning Domestic
000-2121	House, 3616 8th Street, South	1915-1930	Architecture/Community Planning Domestic

ARLINGTON COUNTY SURVEY: THEMATIC REPORT BY ID#

Page No. 34

VOHR ID #	PROPERTY NAME	DATE	VOHR HISTORIC THEME
000-2122	House, 911 Randolph Street, South		Architecture/Community Planning
000-2123	House, 919 Monroe Street, South	1936-1945	Domestic Architecture/Community Planning
000-2124	House, 5812 1st Street, South	1905-1920	Domestic Architecture/Community Planning
000-2125	House, 902 Glebe Road, South	1920-1936	Domestic Architecture/Community Planning
000-2126	House, 102 Kensington Street, South	1890-1905	Domestic Architecture/Community Planning
000-2127	House, 3518 8th Street, South	1936-1937	Domestic Architecture/Community Planning
000-2128	House, 103 Kensington Street, South	1895-1910	Domestic Architecture/Community Planning
000-2129	House, 5806 1st Street, South	1920-1936	Domestic Architecture/Community Planning
000-2130	The Gables •	1880-1895	Domestic Architecture/Community Planning
000-2131	House, 16 Lexington Street, South	1920-1936	Domestic Architecture/Community Planning
000-2132	Arlington Village Center	1936-1942	Domestic Architecture/Community Planning
000-2133	Olcott House	1900	Commerce/Trade Architecture/Community Planning
000-2134	Shepherd House	1914-1925	Domestic Architecture/Community Planning
000-2135	Schaaf House	1880	Domestic Architecture/Community Planning
000-2136	King-Hilder House	1891	Domestic Architecture/Community Planning
			Domestic Education
000-2137	House, 5803 2nd Street, South	1920-1936	Architecture/Community Planning Domestic
000-2138	House, 5833 5th Street, South	1920-1935	Architecture/Community Planning Domestic
000-2139	House, 5520 3rd Street, South	1880	Architecture/Community Planning Domestic
000-2140	House, 418 Carlin Springs Road, South	1930-1936	Architecture/Community Planning Domestic
000-2141	House, 303 Illinois Street, South	1920-1936	Architecture/Community Planning Domestic
000-2142	House, 500 Jefferson Street, South	1924	Architecture/Community Planning Domestic
000 0149	Yanna 88 and a	**** ***	Education
000-2143	Jarvo House	1915-1930	Architecture/Community Planning Domestic
000-2144	House, 4029 Columbia Pike	1920-1936	Architecture/Community Planning Domestic
000-2145	Deavers House	1915-1930	Architecture/Community Planning Domestic
000-2146	House, 5816 1st Street, South	1905-1920	Architecture/Community Planning Domestic
000-2147	House, 310 4th Street, South House, 310A-B 4th Street, South	1900-1915	Architecture/Community Planning Commerce/Trade

ARLINGTON COUNTY SURVEY: THEMATIC REPORT BY ID#

VDHR ID #	PROPERTY NAME	DATE	VOHR HISTORIC THEME
000-2148	Jones-Boyd House	1885-1900	Domestic Architecture/Community Planning Domestic
000-2149	Binsett House	1880-1890	Architecture/Community Planning
000-2150	House, 5629 1st Street, South	1920-1935	Domestic Architecture/Community Planning
000-2151	House, 4015 7th Street, South	1920-1936	Domestic Architecture/Community Planning
000-2152	House, 5716 2nd Street, South	1915-1930	Domestic Architecture/Community Planning
000-2153	House, 902 Taylor Street, South	1885-1900	Domestic Architecture/Community Planning
000-2154	House, 201 Lexington Street, South	1915-1930	Domestic Architecture/Community Planning -
000-2155	House, 4406 9th Street, South	1898	Domestic Architecture/Community Planning
000-2156	House, 5809 2nd Street, South	1920-1935	Domestic Architecture/Community Planning
000-2157	House, 819 Wakefield Street, South	1905-1917	Domestic Architecture/Community Planning
000-2158	House, 5619 4th Street, South	1895-1910	Domestic Architecture/Community Planning
000-2159	Malpes House	1900-1915	Domestic Architecture/Community Planning
000-2160	Mitchell House	1888	Domestic Architecture/Community Planning
000-2161	House, 4413 8th Street, South	1920-1936	Domestic Architecture/Community Planning
000-2162	Parham-Boster House	1894	Domestic Architecture/Community Planning
000-2163	House, 4318 8th Street, South	1920-1936	Domestic Architecture/Community Planning
000-2164	House, 4029 8th Street, South	1936-1942	Domestic Architecture/Community Planning
000-2165	House, 4301 8th Street, South	1927	Domestic Architecture/Community Planning
000-2166	House, 920 Taylor Street, South	1930-1936	Domestic Architecture/Community Planning
000-2167	House, 4008 8th Street, South	1936-1942	Domestic Architecture/Community Planning
000-2168	House, 924 Taylor Street, South	1920-1935	Domestic Architecture/Community Planning
000-2169	House, 915 Taylor Street, South	1920-1936	Domestic Architecture/Community Planning
000-2170	House, 4405 9th Street, South	1895-1910	Domestic Architecture/Community Planning
000-2171	House, 4312 9th Street, South	1934	Oomestic Architecture/Community Planning
000-2172	House, 4413 9th Street, South	1925-1935	Domestic Architecture/Community Planning
000-2173	Davis House	1931	Domestic Architecture/Community Planning
000-2174	House, 912 Taylor Street, South	1895-1910	Domestic Architecture/Community Planning

Page No. 36

VOHR ID #	PROPERTY NAME	DATE	VDHR HISTORIC THEME
000-2175	House, 4404 8th Street, South	1920-1936	Domestic Architecture/Community Planning Domestic
000-2176	House, 4500 8th Street, South	1909	Architecture/Community Planning Domestic
000-2177	House, 4313 8th Street, South	1920-1936	Architecture/Community Planning Domestic
000-2178	House, 4401 8th Street, South	1920-1935	Architecture/Community Planning Domestic
000-2179	House, 632 Taylor Street, South	1927	Architecture/Community Planning Domestic
000-2180	House, 704 Taylor Street, South	1920-1930	Architecture/Community Planning Domestic
000-2181	House, 4316 6th Street, South	1920-1936	Architecture/Community Planning . Domestic
000-2182	House, 614 Taylor Street, South	1895-1910	Architecture/Community Planning Domestic
000-2183	House, 4400 6th Street, South	1920-1936	Architecture/Community Planning Domestic
000-2184	House, 4401 6th Street, South	1920-1930	Architecture/Community Planning Domestic
000-2185	House, 4410 6th Street, South	1920-1936	Architecture/Community Planning Domestic
000-2186	House, 4404 6th Street, South	1920-1930	Architecture/Community Planning Domestic
000-2187	House, 4414 6th Street, South	1920-1936	Architecture/Community Planning Domestic
000-2188	House, 4411 6th Street, South	1926	Architecture/Community Planning Domestic
000-2189	House, 510 Wakefield Street, South	1920-1936	Architecture/Community Planning Domestic
000-2190	House, 4503 6th Street, South	1920-1930	Architecture/Community Planning Domestic
000-2191	House, 506 Wakefield Street, South	1920-1930	Architecture/Community Planning Domestic
000-2192	House, 4504 6th Street, South	1915-1930	Architecture/Community Planning Domestic
000-2193	House, 412 Wakefield Street, South	1920-1936	Architecture/Community Planning Domestic
000-2194	House, 4508 6th Street, South	1929-1930	
000-2195	Fillmore Gardens Shopping Center Fillmore Shopping Center Attila's Turkish Restaurant Cecelia's Restaurant & Night Club Comic Book Store Nails For You CVS Pharmacy Sandy's Bloomers, Inc.	1948	Architecture/Community Planning Commerce/Trade
000-2196	House, 624 Taylor Street, South	1920-1930	Domestic
000-2197	Arlington Post Office Ski Chalet	1925-1936	Architecture/Community Planning Commerce/Trade Government/Law/Political

VOHR ID #	PROPERTY NAME	DATE	VDHR HISTORIC THEME
000-2198	House, 4303 6th Street, South	1905-1917	
000-2199	Commercial Building, 919-927 Walter Reed Drive, South and 2801 -2811 Columbia Pike	1936-1947	Architecture/Community Planning Commerce/Trade
000-2200	House, 509 Taylor Street, South	1900-1915	Architecture/Community Planning Domestic
000-2201	Old Dominion Bank Bohsali Lebanese Restaurant	1900	Architecture/Community Planning Commerce/Trade
000-2202	House, 412 Taylor Street, South	1927	Architecture/Community Planning
000-2203	Arlington Hardware	1920	Domestic Architecture/Community Planning Commerce/Trade
000-2204	House, 408 Taylor Street, South	1923-1925	Architecture/Community Planning . Domestic
000-2205	Charles Building Specialty Cleaners Community Insurance	1937	Architecture/Community Planning Commerce/Trade
000-2206	Beathz International Hair Salon House, 4313 4th Street, South	1920-1930	Architecture/Community Planning
000-2207	Westmont Shopping Center	1940	Domestic Architecture/Community Planning
000-2208	House, 4317 4th Street, South	1920-1930	Commerce/Trade Architecture/Community Planning Domestic
000-2209	House, 2910 16th Street, South	1915-1930	Architecture/Community Planning
000-2210	Arlington Animal Hospital	1936-1942	Domestic Architecture/Community Planning Commerce/Trade
000-2211	House, 3136 17th Street, South	1920-1936	Architecture/Community Planning Domestic
000-2212	Birds 'N Things	1936-1942	
000-2213	House, 3126 17th Street, South	1920-1936	Architecture/Community Planning Domestic
000-2214	Arlington Theater Arlington Cinema and Drafthouse Canton Gourmet Expréss Venus Stereo Systems Columbia Pike Artist Studio Karin's Hair-Nail Salon Don Alberto's Piza Edgardo's Pizza	1939	Architecture/Community Planning Recreation/Arts .
000-2215	House, 3112 17th Street, South	1905-1920	Architecture/Community Planning Domestic
000-2216	St. Coletta Thrift Store	1936-1942	
000-2217	House, 2918 17th Street, South	1915-1930	Architecture/Community Planning Domestic
000-2218	A & P. Food Store 7-11 Convience Store/El Puerto	1938	Architecture/Community Planning Commerce/Trade
000-2219	Restaurant/Pupusas Arlington Presbyterian Church	1930	Architecture/Community Planning Religion

Page No. 38

VDHR ID #	PROPERTY NAME	DATE	VOHR HISTORIC THEME
000-2220	House, 2912 16th Street, South	1925-1935	Architecture/Community Planning Domestic
000-2221	Arlington United Methodist Church	1945-1947	Architecture/Community Planning Religion
000-2222	House, 2804 16th Street, South	1920-1930	Architecture/Community Planning Domestic
000-2223	House, 4503 4th Street, South	1925-1935	Architecture/Community Planning
000-2224	House, 3134 17th Street, South	1922	Domestic Architecture/Community Planning
000-2225	House, 4414 4th Street, South	1915-1930	Domestic Architecture/Community Planning
000-2226	House, 3120 17th Street, South	1920-1930	Domestic Architecture/Community Planning
000-2227	House, 4510 4th Street, South	1915-1930	Domestic Architecture/Community Planning
000-2228	House, 3100 17th Street, South	1920-1930	Domestic Architecture/Community Planning
000-2229	House, 4419 4th Street, South	1920-1930	Domestic Architecture/Community Planning
000-2230	House, 2900 17th Street, South	1905-1920	Domestic Architecture/Community Planning
000-2231	House, 4406 4th Street, South	1920-1930	Domestic Architecture/Community Planning
000-2232	House, 811 Stafford Street, South	1918-1930	Domestic Architecture/Community Planning
000-2233	House, 4418 4th Street, South	1920-1930	Domestic Architecture/Community Planning
000-2234	House, 404 Wakefield Street, South	1920-1930	Domestic Architecture/Community Planning
000-2235	House, 609 Wakefield Street, South	1930-1936	Domestic Architecture/Community Planning
000-2236	House, 616 Wakefield Street, South	1920-1930	Domestic Architecture/Community Planning
000-2237	House, 624 Wakefield Street, South	1935	Domestic Architecture/Community Planning
000-2238	House, 400 Wakefield Street, South	1920-1936	Domestic Architecture/Community Planning
000-2239	House, 602 Wakefield Street, South	1908	Domestic Architecture/Community Planning
000-2240	House, 620 Wakefield Street, South	1920-1936	Domestic Architecture/Community Planning
000-2241	House, 632 Wakefield Street, South	1925	Domestic Architecture/Community Planning
000-2242	House, 712 Wakefield Street, South	1924-1926	Domestic Architecture/Community Planning
000-2243	Blessed Vietnamese Martyrs Church	1920-1936	Domestic Architecture/Community Planning
000-2244	and Day Care Center House, 4838 9th Street, South	1920-1936	Religion Architecture/Community Planning
000-2245	House, 806 Wakefield Street, South	1940-1945	Domestic Architecture/Community Planning
000-2246	McMahon-Daniels House	1922	Domestic Architecture/Community Planning Domestic

Page No. 39

VOHR ID #	PROPERTY NAME	DATE	VOHR HISTORIC THEME
000-2247	Doremus-Marye House	1892	Architecture/Community Planning Domestic
000-2248	House, 4713 8th Road, South	1900-1917	Architecture/Community Planning Domestic
000-2249	House, 809 Buchanan Street, South	1900-1915	Architecture/Community Planning Domestic
000-2250	House, 4812 8th Street, South	1890-1910	Architecture/Community Planning Domestic
000-2251	House, 4700 8th Street, South	1895-1910	Architecture/Community Planning Domestic
000-2252	House, 4616 8th Street, South	1905-1920	Architecture/Community Planning Domestic
000-2253	House, 4609 8th Street, South	1920-1936	Architecture/Community Planning Domestic
000-2254	House, 4713 7th Street, South	1915-1930	Architecture/Community Planning Domestic
000-2255	Barcroft School Barcroft Elementary School	1925	Architecture/Community Planning Education
000-2256	Walter Ker Handy House	1908	Architecture/Community Planning Domestic
000-2257	House, 4708 8th Street, South	1928	Architecture/Community Planning Domestic
000-2258	House, 4709 7th Street, South	1915-1930	Architecture/Community Planning Domestic
000-2259	House, 4717 7th Street, South	1920-1930	Architecture/Community Planning Domestic
000-2260	House, 4705 7th Street, South	1920-1935	Architecture/Community Planning Domestic
000-2261	House, 4701 7th Street, South	1905-1920	Architecture/Community Planning Domestic
000-2262	House, 701 Wakefield Street, South	1915-1930	Architecture/Community Planning Domestic

1020 RECORDS IN THIS REPORT

Analysis of Survey Findings

Statistical information was derived from the survey findings by producing computer-generated reports. These reports are designed to yield specific kinds of information for the appropriate analysis of survey findings. Some of the information entered into the database is factual, being based upon quantitative analysis; other information is valuative, and is based upon Traceries' understanding and evaluation of architectural and historical data collected during the survey. The computer-generated reports represent both factual and valuative assessments, and provide statistics on important trends and aspects of the built environment of Arlington County.

The following analysis was prepared by architectural historians at Traceries and is based upon a professional understanding of the historic properties and resources surveyed, taking into consideration the needs and requirements of Arlington County and VDHR.

## Identification of Properties

Each record in the computer represents a property, that is a location defined by a perimeter measurement, such as a lot or parcel of land or a determined environmental setting. One thousand and fifteen properties were identified and surveyed during the course of this project. These properties were identified in two ways: first, by using the 1936 Sanborn Fire Insurance Map of Arlington County and the 1943 Franklin Survey of Arlington County which indicates the site of resources (*i.e.* the footprint of a building or structure); second, through visual identification of primary resources that were not indicated on the historic maps but appeared to hold architectural significance associated with the recent past.

## Categorization of Properties

Each property record is initiated with the determination of a property category for the property as an entity. This categorization reflects the type of resource that is considered to be the primary resource and the source of the property's historicity. The four property categories are as follows: building, structure, site, and object. The definitions used are included in *National Register Bulletin 15: How to Apply the National Register Criteria for Evaluation* as follows:

Building:

District

A building, such as a house, barn, church, hotel, or similar construction, is created to shelter any form of human activity. "Building" may also refer to an historically, functionally related unit, such as a courthouse and jail or a house and barn.

****

A district possesses a significant concentration, linkage, or continuity of sites, buildings, structures, or objects united historically or aesthetically by plan or physical development.

Site

A site is the location of a significant event, a prehistoric or historic occupation or activity, or a building or structure, whether standing, ruined, or vanished, when the location itself possesses historic, cultural, or archeological value regardless of the value of any existing structure.

Structure

The term "structure" is used to distinguish from buildings those functional constructions made usually for purposes other than creating human shelter.

Object

The term "object" is used to distinguish between buildings and structures those constructions that are primarily artistic in nature or are relatively small in scale and simply constructed. Although it may be, by nature and design, movable, it is associated with a specific setting or environment, such as statuary in a designed landscape.

In Virginia, it is anticipated that a property will include at least one resource, usually considered its primary resource. The historic character of that resource is usually the basis

upon which the determination of the property's overall historic or non-historic status is made.

The proper categorization of a property is dependent on the proper identification of the primary resource. For example, a property that includes a large residence built in the 1870s and several outbuildings from the same period would be categorized as a "BUILDING." Another property that includes a large residence built in 1995 near the foundation of an 18th century farmhouse would gain its historic status from the archeological potential of the site that is composed of the foundation and its environs, not from the no longer extant original building nor from the new house, therefore this property would be categorized a "SITE."

ARLINGTON COUNTY SURVEY: PROPERTY CATEGORIZATION	TOTAL NUMBER OF PROPERTIES
Buildings	1014
Sites	1
TOTAL CATEGORIZED PROPERTIES	1015

### Determination of Historic Status

The identification of properties and their categorization was followed by the determination of a historic status for the property. For this survey, historic was defined as possessing the capacity to convey reliable historic information about the physical and cultural development of Arlington County. It was not interpreted as a measure of the level of significance of that information.

Properties were considered HISTORIC if:

- the primary resource was fifty years of age or more; or
- the resource possessed the capacity to convey reliable historic information about the physical and cultural development of Arlington County.

Properties were determined to be NON-HISTORIC if:

- the primary resource was less than fifty years of age;
- no primary resource was visually evident; or
- the primary resource was altered to a level that any historic integrity it might have possessed was significantly destroyed or obscured.

ARLINGTON COUNTY SURVEY: PROPERTY CATEGORIES	TOTAL	HISTORIC
Buildings	1014 total	1011 historic
Sites	<u>l total</u>	1 historic
TOTAL CATEGORIZED PROPERTIES	1015 total	1012 historic

## Identification and Count of Resource Sub-Types [WUZITS]

For each property surveyed in Arlington County, a complete list of the resources associated with the property was compiled. In each case, the primary resource was surveyed and documented; the other historic resources were counted and recorded in a counter field and then described in a secondary resources notes field. Each property count not only includes a count of the resources by general type, but a determination and count of the specific resource sub-type. These resource sub-types, classified as "wuzits" in the database, refer to the *original* purpose for which the resource was constructed and range from single-family dwellings to corn cribs to cemeteries. For the 1015 properties surveyed, thirty "wuzits" were identified. A complete list in alphabetical order of the type of "WUZITS" identified and the number of each wuzit counted in the course of this survey was compiled.

ARLINGTON COUNTY SURVEY: RESOURCE SUB-TYPE	NUMBER FOUND ON ALL PROPERTIES	NUMBER FOUND TO BE HISTORIC
Animal Shelter	1	0
Barbecue Pit	17	5
Carport	9	0
Cemetery	1	I
Chapel	1	0
Church	4	4
Classroom Building	1	1
Commercial Building	17	16
Depot	1	1
Dovecote	1	0
Fire Station	2	2
Garage	339	270
Gazebo	6	1
Greenhouse	I	0

ARLINGTON COUNTY SURVEY: RESOURCE SUB-TYPE	NUMBER FOUND ON ALL PROPERTIES	NUMBER FOUND TO BE HISTORIC
Guest House	3	7
Multiple Dwelling	26	26
Office/Office Bldg.	3	1
Overseer's House.	1	1
Playhouse	6	0
Pool/Swimming Pool	4	()
Post Office	1	I
School	2	2
Shed	215	27
Shelter	j j	0
Shopping Center	3	2
Single Dwelling	958	957
Studio	1	1
Synagogue	1	0
Theatre	1	1
Well House	3	3
TOTAL	1637	1330

These lists reveal that thirty different resource sub-types were identified for the 1015 properties recorded in the database. It also reveals, however, that despite the variety of resource sub-types, the most heavily represented resource sub-type, by far, was the single-family dwelling. Ninety-seven percent of the total number of primary resources surveyed were single-family residences. This statistic is not surprising given that Arlington County emerged in the late 19th and early 20th centuries and continues today as an important residential suburb of Washington, DC

# Primary Resources

For the 1015 properties included in the database, only thirteen different primary resource types were identified throughout the survey area. The following report identifies the number of each identified resource type of the property's primary resource:

ARLINGTON COUNTY SURVEY: PRIMARY RESOURCE TYPE CONTAINED BY CONTRIBUTING PROPERTIES	NUMBER OF PRIMARY RESOURCES RECORDED
Cemetery	I
Church	4
Commercial Building	14
Depot	1
Fire Station	2
Multiple Dwelling	26
Overseer's House	1
Post Office	1
School	2
Shopping Center	3
Single Dwelling	958
Synagogue	1
Theatre	1
TOTAL HISTORIC PRIMARY RESOURCES	1015

# • Condition of Primary Resource

Condition of the primary resource for the 1015 properties was recorded as part of this study:

CONDITION	NUMBER
EXCELLENT	50
GOOD-	188
EXCELLENT	
GOOD	640
GOOD-FAIR	85
FAIR	40
POOR	3
DETERIORATED	2
REMODELED	7

## VDHR Historic Themes and Period Contexts

VDHR has defined eighteen cultural themes for Virginia's material culture history from prehistoric times to the present. Although a surveyed property may relate to one or more of the defined themes, only the most relevant themes are indicated in the database. The following list shows the number of historic properties within the current boundaries of Arlington County that are primarily associated with each of the fourteen historic context themes identified in the survey.

ARLINGTON COUNTY SURVEY: VDHR THEMES	NUMBER OF ASSOCIATED PROPERTIES
Architecture/Community Planning	1014
Commerce/Trade	28
Domestic	986
Education	4
Ethnicity/Immigration	4
Funerary	1
Government/Law/Political	3
Military/Defense	3
Recreation/Arts	1
Religion	5
Settlement Patterns	2
Social	1
Subsistence/Agriculture	3
Transportion/Communication	1

# Architectural Style

Arlington County is host to a variety of architectural building styles. Below is a computer-generated report listing the style and the number of properties of that style found as a part of this survey.

ARCHITECTURAL	NUMBER
STYLE	RECORDED
ART DECO	6
BUNGALOW/	370
CRAFTSMAN	
CLASSICAL REVIVAL	7
COLONIAL REVIVAL	430
COMMERCIAL	5
GOTHIC REVIVAL	4
GREEK REVIVAL	5
INTERNATIONAL	3
ITALIAN RENAISSANCE	Į.
ITALIANATE	3
MISSION/SPANISH	3
COLONIAL REVIVAL	
MODERN MOVEMENT	15
MODERNE	4
NO STYLE LISTED	1
OTHER	45
QUEEN ANNE	57
TUDOR REVIVAL	65

#### Source of Date

Because Arlington County is dominated by early-20th-century suburban buildings. Dating these resources was based on a variety of sources. Below is a computer-generated report listing the source of the date of construction for all primary resources and the number of times that source was tapped throughout the survey.

SOURCE OF DATE	NUMBER RECORDED
CORNERSTONE	1
LOCAL RECORDS	1
MAPS	9
MAPS/SITE VISIT	977
ORAL HISTORY	25
ORAL/SITE VISIT	25
OWNER	131
OWNER/SITE VISIT	5
PERMIT FILES	25
PLAQUE/SIGN	2
SITE VISIT	9
SITE VISIT/WRITTEN	1
WRITTEN DATE	22

### Conclusion

The information gleaned from computer-generated reports and presented here is only a small sampling of the type of analysis that can be done using VDHR-IPS. At this stage, all of the survey information has been entered into the database and is available for retrieval and analysis as necessary. The findings listed in this report are generally summary findings; the information can be further analyzed by looking at the actual computer-generated reports and customizing them to meet specific needs and requests.

#### SURVEY RECOMMENDATIONS

## A. Recommendations for Further Study

## • Phase III Architectural Survey

These first two phases of the project completely surveyed Neighborhood Service Areas G and H, as well as the selected Target Areas. Neighborhood Service Area H was comprehensively surveyed to include resources erected prior to 1942, while Neighborhood Service Area G was comprehensively surveyed to include resources erected prior to 1936. Portions of Neighborhood Service Area F included in the 1936 comprehensive survey are Glen Carlyn and the northwestern section of Barcroft. The Target Areas -- Arna Valley and Columbia Heights West -- were documented to the 1942 date of construction, as indicated by historic maps.

The Nauck Target Area, which was surveyed to the 1936 date of construction, should be comprehensively documented to the 1942 Franklin Survey Map. Additionally, those areas within Neighborhood Service Area F and G that were surveyed to the 1936 date should be further examined to insure the proper documentation of resources constructed between 1936 and 1947. Further survey and documentation should be comprehensively conducted in the Neighborhood Service Area F, beginning in the community of Barcroft. Funding and the tremendous building stock dating from the early part of the 20th century may warrant an initial survey date of 1936 to insure the completion of a comprehensive survey in southern Arlington County.

A comprehensive survey strategy should be devised for the Fairlington neighborhood. The vast number of resources within Fairlington, a confined community laid out and designed by a developer, exhibit the identical form, plan, and style. A comprehensive survey of the resources within this district would not be efficient. The Fairlington survey methodology should ensure the recordation of all resources in the community, while not squandering the surveys of the county and state. It should be noted that a Preliminary Information Form (PIF) has been compiled by residents of the community and submitted to the county for review.

## Properties to be Surveyed at the Intensive Level

The following properties were included in this survey at a reconnaissance level; however, the architectural and/or historical significance of the primary resource warrants intensive level survey as these properties may be eligible for the National Register of Historic Places.

- 1. 1325 South 23rd Street (000-1435)
- 2. Butler House at 2407 South 2nd Street (000-1916)
- 3. 2343 South Nash Street (000-1452)
- 4. 2333 South Nash Street (000-1455)
- 5. 1232 South 24th Street (000-1470)
- 6. 1300 South 24th Street (000-1467)
- 7. Miles Munson House at 3213 South 13th Street (000-1728)
- 8. Kollmeyer-Corbett House at 1708 South Lincoln Street (000-1765)
- 9. Arlington Theater at 2903 Columbia Pike (000-2214)
- 10. Old Dominion Bank at 2900 Columbia Pike (000-2201)
- 11. Dr. H.L. Homes House (000-1940)
- 12. Hunter Station at 2312 South 2nd Street (000-1923)
- 13. VDOT Complex (000-1990)
- 14. The Gables (000-2130)
- 15. Walter Ker Handy House (000-2256)
- 16. Jones-Boyd House (000-2148)
- 17. King-Hilder House (000-2136)
- 18. Parham-Boster House (000-2162)
- 19. Olcott House (000-2133)
- 20. Lustron House at 2915 South 7th Street (000-1987)

### B. Evaluation/Recommendations for Designation

#### Standards for Evaluation

The properties identified in Phase II Architectural Survey of Arlington County have been evaluated on a preliminary basis for their historic significance at the local, state and national levels. As stated in the Secretary of the Interior's Standards for Evaluation, evaluation is the process of determining whether identified properties meet defined criteria of significance and whether they should, therefore, be included in an inventory of historic properties determined to meet the established criteria.

In association with the Secretary of the Interior's Standards for Evaluation is the Secretary of the Interior's Guidelines for Evaluation. These guidelines describe the principles and process for evaluating the significance of the identified historic properties. In evaluating the historic resources of Arlington County, both the Standards and Guidelines for Evaluation were consulted. As a first step, the guidelines suggest that criteria used to develop an inventory of historic properties should be coordinated with the National Register of Historic Places. In the case of Arlington County, the evaluation process was conducted using the National Register of Historic Places criteria and the Virginia Landmarks Register criteria. The National Register of Historic Places is the official national list of recognized properties, which is maintained and expanded by the National Park Service on behalf of the Secretary of the Interior. The Virginia Landmarks Register criteria, established in 1966, are coordinated with those established for the National Register.

The National Register of Historic Places Criteria states:

The quality of *significance* in American history, architecture, archeology, and culture is present in districts, sites, buildings, and objects that possess integrity of location, design, setting, materials, workmanship, feeling, and association, and:

- A. that are associated with events that have made a significant contribution to the broad patterns of our history; or
- B. that are associated with the lives of persons significant in our past; or
- C. that embodies the distinctive characteristics of a type, period, or method of construction or that represents the work of a master, or that possesses high artistic values, or that represents a significant and distinguishable entity whose components may lack individual distinction; or
- D. that have yielded, or may be likely to yield, information important in prehistory or history.

Similarly, the Virginia Landmarks Register criteria are set forth in the legislation as follows:

No structure or site shall be deemed a historic one unless it has been prominently identified with, or best represents, some major aspect of the cultural, political, economic, military, or social history of the State or nation, or has had a relationship with the life of an historic personage or event representing some major aspect of, or ideals related to, the history of the State or nation. In the case of structures which are to be so designated, they shall embody the principal or unique features of an architectural style or demonstrate the style of a period of our history or method of construction, or serve as an illustration of the work of a master builder, designer or architect whose genius influenced the period in which he worked or has significance in current times. In order for a site to qualify as an archaeological site, it shall be an area from which it is reasonable to expect that artifacts, materials, and other specimens may be found which give insight to an understanding of aboriginal man or the Colonial and early history and architecture of the State or nation.

A second consideration cited by the guidelines suggests that the established criteria should be applied within particular historic contexts. In the case of Arlington County, the criteria were examined to determine how they might apply to properties within the given context. The historic contexts are synonymous with the eighteen historic themes developed by the VDHR and listed as follows:

<u>Domestic Theme</u>: This theme relates broadly to the human need for shelter, a home place, and community dwellings.

<u>Subsistence/Agriculture Theme</u>: This theme most broadly seeks explanations of the different strategies that cultures develop to procure, process and store food.

Government/Law/Political Theme: This theme relates primarily to the enactment and administration of laws by which a nation, state, or other political jurisdiction is governed; and activities related to politics and government.

<u>Health Care/Medicine Theme</u>: This theme refers to the care of sick, elderly and the disabled, and the promotion of health and hygiene.

<u>Education Theme</u>: This theme relates to the process of conveying or acquiring knowledge or skills through systematic instruction, training, or study, whether through public or private efforts.

<u>Military/Defense Theme</u>: This theme relates to the system of defending the territory and sovereignty of a people and encompasses all military activities, battles, strategic locations, and events important in military history.

<u>Religion Theme</u>: This theme concerns the organized system of beliefs, practices, and traditions regarding the world view of various cultures and the material manifestation of spiritual beliefs.

<u>Social Theme</u>: This theme relates to social activities and institutions, the activities of charitable, fraternal, or other community organizations and places associated with broad social movements.

<u>Recreation and the Arts Theme</u>: This theme relates to the arts and cultural activities and institutions related to leisure time and recreation.

<u>Transportation/Communication Theme</u>: This theme relates to the process and technology of conveying passengers, materials, and information.

<u>Commerce/Trade Theme</u>: This theme relates to the process of trading goods, services and commodities.

<u>Industry/Processing/Extraction Theme</u>: This theme explores the technology and process of managing materials, labor and equipment to produce goods and services.

<u>Landscape Theme</u>: This theme explores the historic, cultural, scenic, visual and design qualities of cultural landscapes, emphasizing the reciprocal relationships affecting the natural and the human-built environment.

<u>Funerary Theme</u>: This theme concerns the investigation of grave sites for demographic data to study population, composition, health and mortality within prehistoric and historic societies.

<u>Ethnicity/Immigration Theme</u>: This theme explores the material manifestations of ethnic diversity and the movement and interaction of people of different ethnic heritages through time and space in Virginia.

<u>Settlement Patterns Theme</u>: Studies related to this theme involve the analysis of different strategies available for the utilization of an area in response to subsistence, demographic, socio-political, and religious aspects of a cultural system.

Architecture/Landscape Architecture/Community Planning Theme: This theme explores the design values and practical arts of planning, designing, arranging, constructing and developing buildings, structures, landscapes, towns and cities for human use and enjoyment.

<u>Technology/Engineering Theme</u>: While the technological aspects of a culture form the primary basis of interpretation of all themes, this theme relates primarily to the utilization of and evolutionary changes in material culture as a society adapts to the physical, biological, and cultural environment.

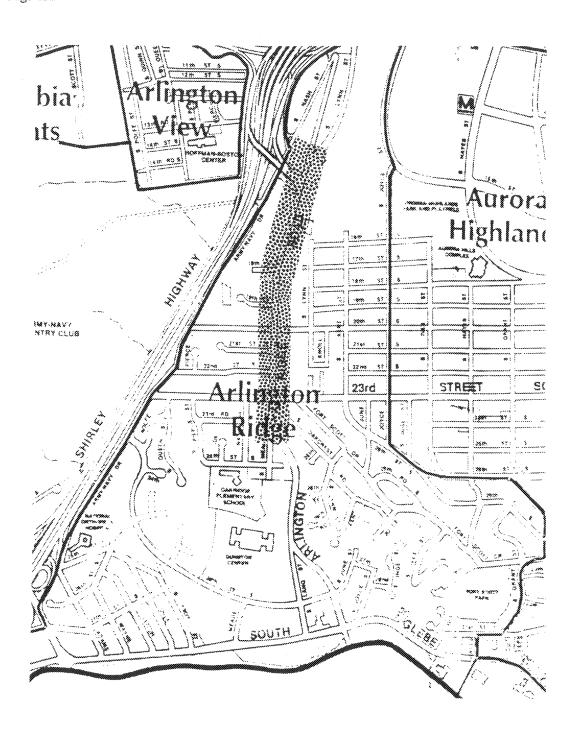
After determining how the criteria applies, the Secretary of Interior's Guidelines for Evaluation suggests that the integrity of a property should be accessed. In evaluating the integrity, factors such as structural problems, deterioration, and abandonment should be considered if they have affected the significance of the property. In surveying the properties of Arlington County, the integrity of the resource was evaluated using the seven aspects as defined in National Register Bulletin 15: How to Apply the National Register Criteria for Evaluation. The aspects include location, design, setting, materials, workmanship, feeling, and association. The seventh aspect, association, was not always evaluated while conducting on-site survey work, and often requires further archival research.

Based upon the state and national guidelines and criteria, all of the properties in Arlington County were evaluated for potential nomination to the National Register of Historic Places and Virginia Landmarks Register.

## • Recommendations for Designation to the National Register of Historic Places:

## Arlington Ridge

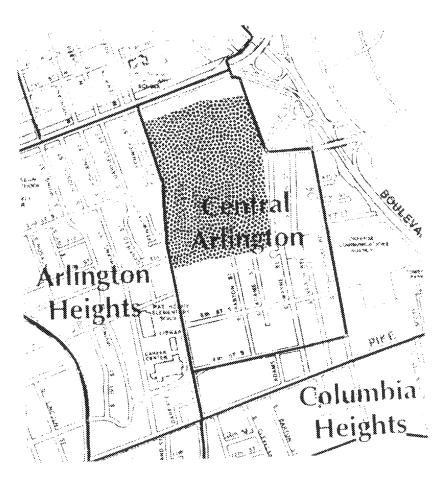
First identified in the Phase I Architectural Survey of Arlington County, a potential historic district was surveyed which should be further researched, documented, and intensively surveyed. This potential district is located along South Arlington Ridge Road, bounded by Lynn and Meade streets. As documented by the reconnaissance survey, the area contains three circa 1920s buildings that served as real estate developers' offices that were designed in the popular architectural styles of the period. The modest buildings, two of which continue to function as real estate offices, are strategically sited along this major transportation corridor to attract passing motorists. Additionally, the neighborhood along South Arlington Ridge Road developed originally as a summer retreat for Washingtonians seeking refuge from the sweltering heat of the nation's capital in the 1910s and 1920s. These cottages have been enlarged and modified to reflect contemporary architectural styles, such as Colonial Revival, Bungalow/Craftsman, and Georgian Revival. Predominately, the buildings are set back from the street with large yards on the highest ridge in this part of the county. The freestanding dwellings along Meade Street were all erected simultaneously for high-ranking military personnel. The architectural style and scale, landscaped yards, and neighborhood context jointly provide this area with elements necessary for potential listing on the National Register of Historic Places as a district. The focal point of the potential district is the Hume School (000-0011), that has previously been listed on the Virginia Landmarks Register and National Register of Historic Places.



# STUDY AREA FOR THE POTENTIAL HISTORIC DISTRICT OF SOUTH ARLINGTON RIDGE ROAD

## Central Arlington

A second potential historic district has been located within the neighborhood community of Central Arlington. Located between South 1st and 6th streets, the neighborhood is bounded on the east by South Adams Street and on the west by Walter Reed Drive. Early settlement by the Butler and Holmes families had occurred in 1882, with several associated properties remaining in the area. Later development was spurred in this Central Arlington community by the construction of the streetcar line in the 1890s, extending southwest into Nauck. Extant resources tend to be Colonial Revival and Queen Anne-style dwellings that were typically erected during the Late Victorian period. The Bungalow-style residences identified in this neighborhood date from the 1920s and 1930s, a significant period of expanded public transportation in the Washington, DC area. One streetcar-related resource, Hunter Station (000-1923), has been identified and surveyed in this potential district. The Charles Drew House (000-0016), listed as a National Historic Landmark, is located within this neighborhood at 2505 South 1st Street.

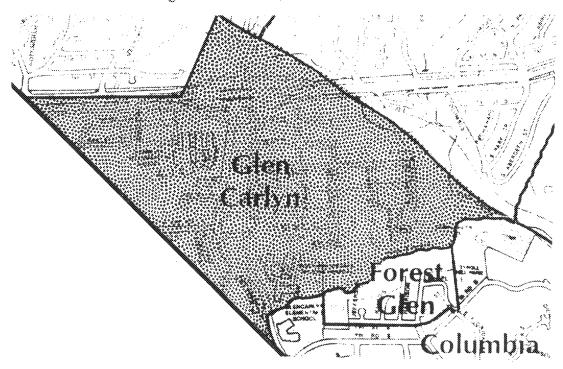


STUDY AREA FOR THE POTENTIAL HISTORIC DISTRICT OF CENTRAL ARLINGTON

## Glen Carlyn

A third potential historic district has been identified in the Glen Carlyn community of Neighborhood Service Area F. Bounded to the east by Glencarlyn Park, Glen Carlyn is one of the earliest neighborhoods in the survey area. Settled in the mid-18th century by the Ball family, the area was owned by William Carlin in 1766. During the 19th century, John Carlin popularized two springs located on his property as a resort for city dwellers from the District of Columbia and Alexandria. More than 100 years later, in 1887, former Missouri Congressman Samuel S. Burdett and William W. Curtis purchased 132 acres of what had been the Ball-Carlin estate. A year later, Burdett established the Carlin Springs Cooperative Association, known as one of the first planned cooperative residential communities in the country. The street system in Glen Carlyn follows a grid aligned with the points of the compass. A public square of sorts was created by the parcel bounded by S. 3rd and S. 4th streets, and Kensington and Lexington streets. Within this block are the public library, Carlin Hall (000-39), and the Ball-Sellers Family Cemetery (000-537).

As may be expected with the early settlement in the area, Glen Carlyn claims a number of historically and architecturally significant buildings. Two of the most significant buildings, the Ball-Sellers House (000-9) and Carlin Hall (000-39), have been listed on the National Register of Historic Places. Surveyed properties in the community from the late 1800s include the Backus House (000-78), General Burdett's House (000-510), and East Lawn (000-534). Glen Carlyn contains one of Arlington County's greatest concentrations of late-19th-century Queen Anne-style architecture. More recent resources in the survey were constructed in the first half of the 20th century and are modest in ornamentation and plan. Styles and forms include Bungalow/Craftsman, Tudor Revival, and Colonial Revival.



STUDY AREA FOR
THE POTENTIAL HISTORIC DISTRICT OF
GLEN CARLYN

### BIBLIOGRAPHY

#### **Books and Other Published Materials**

- Aladdin "Built in a Day" House Catalog, 1917: The Aladdin Company. New York, New York: Dover Publications, Inc., 1995.
- Arlington County Bicentennial Commission. *Historic Arlington*. Rev. ed. Arlington, VA: Arlington County Historical Commission, 1976.
- Arlington County School Board, ed. *The Arlington Story 1962*. Arlington, VA: The County School Board of Arlington, VA, 1962.
- Bennett's Small House Catalog, 1920. New York: Dover Publications, Inc., 1993. Originally printed as Bennett Homes: Better-built Ready Cut. Catalog 18. North Tonawanda, NY: Ray H. Bennett Lumber Co., Inc., 1920.
- Carley, Rachel. *The Visual Dictionary of American Domestic Architecture*. New York, NY: Henry Holt and Company, 1994.
- Chittenden, Cecil. Arlington: A New Frontier. New York: The Hobson Book Press, 1946.
- Clark, Clifford Edward Jr. *The American Family Home, 1800-1960.* Chapel Hill, NC: The University of North Carolina Press, 1986.
- Classic Houses of the Twenties, Loizeaux. New York: Dover Publications and The Athenaeum of Philadelphia, 1992. Originally printed as Loizeaux's Plan Book No. 7. Plainfield, NJ: J.D. Loizeaux Lumber Company, 1927.
- Cocke, Charles Francis. *Parish Lines Diocese of Virginia*. Richmond, VA: The Virginia State Library, 1967.
- Downing, A.J. Victorian Cottage Residences. 1873. Reprint, New York: Dover Publications, Inc., 1981.
- 500 Small Houses of the Twenties. Compiled by Henry Atterbury Smith. New York: Dover Publications, Inc., 1990. Originally published as The Books of a Thousand Homes: Volume I containing 500 plans of Moderate Cost 3 to 8 Room Houses: Working Drawings and Specifications Available. New York: Home Owners Service Institute, 1923.
- Flack, J. Kirkpatrick and others. City of Magnificent Intentions: A History of the District of Columbia. Washington, D.C.: Intac, Inc., 1983.

- Glencarlyn Remembered: The First 100 Years. Arlington, Virginia: Glencarlyn Citizens Association, May 1994.
- Hanchett, Thomas W. "The Four Square House Type in the United States." In *Perspectives in Vernacular Architecture*, edited by Camille Wells, pp. 51-53. Columbia, Missouri: The University of Missouri Press for the Vernacular Architecture Forum, 1987.
- Houses by Mail: A Guide to Houses from Sears, Roebuck and Company. Introduction by Katherine Cole Stevenson and H. Ward Jandl. Washington, D.C.: The Preservation Press, 1986.
- Kousalis, Claudia D. and George W. Kousalis. *Contemporary Architecture in Washington*, D.C.: The Preservation Press, 1995.
- Lee, Dorothy Ellis. A History of Arlington County, Virginia. Richmond, VA: The Dietz Press, Inc., 1946.
- Mackey, Crandal, M.E. Church, and others. A Brief History of Alexandria County, VA, Virginia: Its Wealth and Resources, Great and Growing Industries, Educational and Social Advantages, Future Outlook Promising. Falls Church, VA: The Newell Printing Company, 1907.
- McAlester, Virginia and Lee McAlester. A Field Guide to American Houses. New York: Alfred A. Knopf, Inc., 1984.
- Morrison, Hugh. Early American Architecture: From the First Colonial Settlements to the National Period. New York: Oxford University Press, 1952.
- Netherton, Nan and Ross Netherton. *Arlington County in Virginia: A Pictorial History*. Norfolk/Virginia Beach, VA: The Donning Company Publishers, 1987.
- Netherton, Nan and others. Fairfax County, Virginia: A History. Fairfax, VA: Fairfax County Board of Supervisors, 1978.
- Rose, C.B. Jr. *Arlington County, Virginia: A History*. Arlington County, VA: Arlington Historical Society, p. 1976.
- Schmidt, Roberta. Freedman's Village, Arlington, Virginia. Arlington, VA: Arlington Public Schools, 1983.
- Sears, Roebuck Catalog of Houses, 1926. New York: Dover Publications and The Athenaeum of Philadelphia, 1991. Originally published as *Honor Bilt Modern Homes*. Chicago and Philadelphia: Sears, Roebuck and Co., 1926.

- Sears, Roebuck Homebuilder's Catalog: The Complete Illustrated 1910 Edition. New York: Dover Publications, Inc., 1990. Originally printed as Our Special Catalog for Home Builders. Chicago: Sears, Roebuck and Co., n.d. (1910).
- Smith, William Francis and T. Michael Miller. A Seaport Saga: Portrait of Old Alexandria, Virginia. Norfolk/Virginia Beach, VA: The Donning Company Publishers, 1989.
- Templeman, Eleanor Lee. Arlington Heritage: Vignettes of a Virginia County. New York: Avenel Books, 1959.
- Upton, Dell. Holy Things and Profane: Anglican Parish Churches in Colonial Virginia. New York: The Architectural History Foundation, 1986.
- Why Do We Call It: A Second Series of Thirty-six Thumbnail Histories of Arlington County Place Names. Arlington County, VA: Arlington County Historical Society, 1965.
- Wrenn, Tony P. Falls Church: History of a Virginia Village. Falls Church, VA: Historical Commission of Falls Church, 1972.

#### Journal Articles

- Allen, Rick. "A Feeling of Community: Blacks Find Nauck a Stable Neighborhood in Second Century," *Washington Post*, (April 18, 1985), p. VA 1.
- "An Annotated Guide to Selected Maps of Arlington County." *Arlington Historical Magazine*, Vol 4, No. 2, (October 1970) pp. 56-65.
- "Arlington County Building Active." Evening Star, (December 19, 1928), p. 15.
- "Change Comes with Hesitation to Green Valley." Washington Times, July 14, 1983, p. 10A.
- Cotton, J. Randall. "Return to Concrete Block Houses." In *Old House Journal* Vol XXIII, No. 2, (March/April 1995), pp. 33-39.
- "Family Graves of Arlington County," Arlington Historical Magazine, Vol. 8, No. 2, p. 30.
- Griffith, Stephanie. "I Felt It Was No Longer My Neighborhood: Longtime Residents Say They're Being Forced Out." *Washington Post*, June 1, 1990, N.P.
- Massey, James C. and Shirley Maxwell. "The All-American Family House: A Look at the Foursquare." In *Old-House Journal* Vol. XXIII, No. 6 (November/December 1995): p. 31.

Massey, James C.and Shirley Maxwell. "A Nation in Bungalove." In *Old House Journal* Vol. XXIV, No. 2 (March/April 1996): pp. 35-36.

Stoneburner, Clifton G. "Early Roads in Arlington County." *Arlington Historical Magazine*, Vol. 4, No. 1, p. 19.

"Twentieth Century History of Arlington, 1900-1980: A Chronology." Arlington Historical Magazine, Vol 9, No. 2, pp. 57-63.

### Maps

Arlington Historical Society and Donald A. Wise, Reasearcher. Land Ownership Map: 1669-1796, 1976.

Arlington County, Virginia, Engineer Office. Map of Arlington County, Showing Subdivisions, 1925.

Bell, W. Map of Alexandria County, 18th century.

Crocker, Henry. Map of Alexander Island or Dodge Property, 1909.

Franklin Survey Company. Franklin's indexed map of Arlington County, Virginia. Philadelphia: Franklin Survey Company, 1943 and 1952.

G.M. Hopkins. Atlas of Fifteen Miles Around Washington, D.C., 1878.

Howell and Taylor. Map of Alexandria County, Showing Ownership, 1900.

Howell and Taylor. Map of Fort Meyer Heights and Wharton Addition, 1903

Jennings, Daniel. Survey Plat, 1757.

Lewis, Carberry. Plat of Alexandria County, Virginia, 1836.

Map of Arlington Estate, Showing All Buildings Occupied by Citizens Outside Fort Meyer, 1888.

Noetzel, Gregor. A Map of Alexandria County, Virginia. 1907.

Newby, H.W. Map of Curtis and Burdett's Subdivision of Carlin Springs, 1887.

Part of Hoursin's Patent in Alexandria County, VA called Green Valley, 1848.

Sanborn Fire Insurance Maps. Arlington, Virginia: 1936 and 1954.

Somers, S. Plat of Alexandria, 1856.

Sunderman, W.F. "Arlington County, VA: Streets-subdivisions and house numbers compiles from existing data." Lyon Village, VA: W.F. Sunderman, c. 1931 (Reproduced by Washington, D.C.: Columbia Planograph Company).

Sunderman, W.F. "Arlington County, VA: Streets-subdivisions and house numbers compiles from existing data." Lyon Village, VA: W.F. Sunderman, 1935 (Reproduced by Washington, D.C.: Columbia Planograph Company).

United States Army. Plan of Arlington Estate, 1850.

United States Army. Map of the Pentagon, 1942.

United States Army. Map Showing Dredging and Fill Before Construction of the Pentagon, 1941.

United States Geological Survey. USGS Quadrangle Map, Alexandria Quadrangle, 1965 revised 1983.

United States. Post Office Department. Map of Rural Delivery Routes, Arlington County, VA. Washington, D.C.: The Department, 1920.

United States War Department, Engineering Bureau. Military Map of Virginia Showing Forts and Roads, 1865.

#### Other Sources, Brochures

- "Arlington County Profile: Demographics." From the internet: http://www.co.arlington.va.us/.
  August 1996.
- "Arlington View." From the Neighborhood Conservation Program. Arlington County Library Virginia Room Vertical Files. December 1965.
- "A Brief History of Virginia Highlands and Aurora Hills: Appendix A." From the Neighborhood Conservation Program. Arlington County Library Virginia Room Vertical Files, N.D.

Collins, Sara. "Preliminary Information Form: Arlington Hall School for Girls," N.D.

- "Freedmen's Village Museum: The Black Heritage Museum." Arlington, VA: Arlington Community Foundation, N.D.
- Graves, Lynne Gomez of the Afro-American Bicentennial Corporation. National Register of Historic Places Nomination Form for the Charles Richard Drew House, 1976.
- Homecoming Celebration Brochure. Mount Vernon Baptist Church. 1928-1993.
- Martin Luther King, Jr. Community Center Newsletter, N.D.
- Northern Virginia Transportation Commission. "Transportation Service Coordination Plan, Eleventh Annual Report." Arlington, VA. 1995.
- Payton, Ravoyne J. "Losing a Legacy: Nauck, A Case Study." Unpublished Paper. December 1992.
- Potter, Elisabeth Walton and Beth M. Boland. National Register Bulletin 41: Guidelines for Evaluating and Registering Cemeteries and Burial Places. Washington, D.C.: National Park Service, Interagency Resources Division, 1992.
- "Proposed Capital Improvement Program, Fiscal Year 1996-2001." Arlington County, VA. September 1995.
- Ramirez, Constance. Chairman of the Arlington County Historical Affairs and Landmark Review Board. Letter and attached Landmark application for the dwelling at 1005 South Quinn Street. to Cdr. Richard Storwick, 28 March 1983.
- Shafer, Mary Louise. "Arlington County, Virginia in Transition." Masters thesis, George Washington University, February 16, 1981.
- Snyderman, Lois and the Couture/Denig Partnership. "Historic Resources Survey: Early 18th Mid 20th Century School Buildings." Arlington County, VA: December 1991.
- Springston, Kathy Holt. "Sears Houses of Arlington," Unpublished Brochure, 1996.

#### U.S. Census Records

- U.S. Bureau of the Census. The Census of 1820, District of Columbia. National Archives.
- U.S. Bureau of the Census. The Census of 1830, District of Columbia. National Archives, reel 35.

- U.S. Bureau of the Census. The Census of 1840, District of Columbia. National Archives, reel 932.
- U.S. Bureau of the Census. The Census of 1870, Alexandria County, Virginia. National Archives, reel 1632.
- U.S. Bureau of the Census. The Census of 1900, Alexandria County, Virginia. National Archives, reel 1698.

## Repositories

Arlington County Department of Community Planning, Housing and Development.

Arlington County Historical Society, Archives and Museum, Arlington County, VA.

Black Heritage Museum, Arlington, VA.

The Department of Interior, Washington, D.C.

The Library of Congress, Washington, D.C.

The National Archives, Washington, D.C.

The National Park Service, Washington, D.C., Cultural Resources Department.

Virginia Room, Arlington County Public Library.

Virginia Department of Historic Resources, Richmond, VA.

Virginia Historical Society, Richmond, VA.

Virginia State Library, Richmond, VA.