# SIXTH PHASE OF AN ARCHITECTURAL SURVEY IN ARLINGTON COUNTY, VIRGINIA



House, 1324 North Vernon Street (000-8398)

# FINAL REPORT

PREPARED BY EHT TRACERIES, INC. FOR THE VIRGINIA DEPARTMENT OF HISTORIC RESOURCES AND ARLINGTON COUNTY, VIRGINIA DEPARTMENT OF COMMUNITY PLANNING, HOUSING AND DEVELOPMENT

2002

# SIXTH PHASE OF AN ARCHITECTURAL SURVEY IN ARLINGTON COUNTY, VIRGINIA

**Final Report** 

Prepared by E.H.T. Traceries, Inc. 1121 Fifth Street, N.W. Washington, D.C. 20001 202/393-1199 Laura V. Trieschmann, Principal Investigator

for

The Virginia Department of Historic Resources

and

Arlington County, Virginia Department of Community Planning, Housing and Development

(Contact: Michael Leventhal, Historic Preservation Coordinator 703/228-3813) 2002

# **TABLE OF CONTENTS**

ABSTRACTpage	e 3
ACKNOWLEDGMENTSpage	e 5
LIST OF ILLUSTRATIONS	e 6
INTRODUCTIONpage	e 7
MAP OF SURVEY AREA: PHASES I, II, III, IV, V, and VIpage	e 8
HISTORIC THEMESpage	e 10
1. Theme: Architecture/Community Planning page	11
2. Theme: Commerce/Trade	
3. Theme: Domestic	28
4. Theme: Education page	45
5. Theme: Funerary page	46
6. Theme: Religion page	48
7. Theme: Social page	50
RESEARCH DESIGNpage	e 51
Objectives page	51
Scope of Work	
Methodology	
Work Plan	
SURVEY FINDINGS	e 57
Arlington County Database Holdings: Phase VI	57
Analysis of Survey Findings	
Inventory of all properties, showing Historic Context, sorted by VDHR ID number	
Inventory of all properties, sorted by date page	
Inventory of all properties, showing date, sorted by ID number	
Inventory of all properties, showing resource type and style, sorted by ID number page	127
RECOMMENDATIONS	e 168
BIBLIOGRAPHYpage	e 175

# ABSTRACT

The Phase VI Architectural Survey of Arlington County was conducted between August 2001 and December 2002 by the architectural and historic preservation firm of E.H.T. Traceries, Inc. under the direction of the Virginia Department of Historic Resources (VDHR) and the Arlington County Department of Community Planning, Housing and Development. The project consisted of the reconnaissance survey of 1,010 properties encompassing approximately 500 acres that represent the areas and periods of significance of Arlington County as defined in the Phase I Architectural Survey Report, prepared in 1996. This most recent survey focused on the completion of the reconnaissance survey documentation of the Rosslyn-Ballston Corridor, also known as the Metro Corridor, and sections of Neighborhood Service Areas A, B and C. The six phases collectively have documented 5,584 properties in Arlington County.

As stated in the historic context, completed as part of the Phase I Architectural Survey in 1996, the period of significance for Arlington County began in 1674 with the patenting of the Howson Tract. The development and growth of the county was directly related to Washington, D.C. and the federal presence as early as 1791, when the land was surveyed as part of the nation's capital. Returned to the Commonwealth of Virginia by the United States Congress in 1846, Arlington officially separated from the City of Alexandria in 1870. Adopting the name Arlington County in 1920, the community then began its greatest phase of development, growing from a population of 16,000 in 1920 to 170,936 in 1990. Today, almost all of the land in Arlington has been developed, and consists of extensive single-family residential neighborhoods, and areas where commercial, office, and multiple-family dwellings dominate.

The Phase I on-site reconnaissance survey, which was to consist of 750 properties, centered on the residential neighborhoods of southern Arlington, specifically Neighborhood Service Areas F, G, and H, as well as selected Target Areas. The substantial number of properties within this part of southern Arlington County that had reached the fifty-year-age limit set by the federal and state governments prompted a reduction of the date guidelines. The on-site survey included the Target Areas -- Nauck, Columbia Heights West, and Arna Valley -- and 95% of Neighborhood Service Area H with a total of 761 resources documented. Phase II, conducted in 1997, continued the reconnaissance survey process within specified Neighborhood Service Areas F, G and H. This phase of on-site survey identified 1,015 properties, thereby comprehensively documenting all resources erected prior to 1936 in southern Arlington County. Phase III of the project included the identification, documentation, and assessment of 776 additional properties in central Arlington County. Specifically, during this stage of the project, Neighborhood Service Area D, Barcroft, Claremont, and Columbia Forest in Service Area F, and the community of North Highlands in Service Area E were targeted.

Phase IV focused on the major commercial and transportation sector known as the Rosslyn-Ballston or Metro Corridor. Running northeast to southwest, the corridor roughly flanks

Wilson Boulevard from Rosslyn to George Mason Drive in Ballston within Neighborhood Service Areas D and E. A small portion of Service Area C is also included in the Corridor, specifically in the neighborhood of Stonewall Jackson (also known as Bluemont). The corridor, one of Arlington's two Metrorail transit corridors targeted for high-density development, is approximately three-quarters of a mile wide and three miles long. A total of 805 properties were documented in the eastern part of the Corridor during Phase IV. Phase V continued the survey efforts of Phase IV, focusing on the documentation of 809 properties at the western end of the Rosslyn-Ballston. The work completed the documentation of Ashton Heights and Lyon Village, progressing into Ballston-Virginia Square. This most recent survey, Phase VI, recorded Ballston-Virginia Square in Service Area D and a portion of Stonewall Jackson in Service Area C, Waycroft-Woodlawn and Langston-Brown in Service Area A, and Glebewood and Waverly Hills in Service Area B. This has resulted in the comprehensive survey of the Rosslyn-Ballston or Metro Corridor to include all properties constructed prior to 1954.

Thus, to date, all of Neighborhood Service Areas D, E, F, G, and H have been comprehensively surveyed to include all properties constructed prior to 1936 or 1954 as specified by the development periods of those areas. Further, on-site survey has been completed in the neighborhoods of Langston-Brown and Waycroft-Woodlawn in Service Area A; Glebewood, Waverly Hills, Cherrydale, and Maywood in Service Area B; and part of Stonewall Jackson (Bluemont) in Service Area C. The planning staff of Arlington County is surveying Arlington Forest in Service Area C.

Each resource documented was architecturally defined, physically assessed, photographed with black-and-white film, and evaluated for its contribution to the historic context of Arlington County. The impressive number of historic properties within the targeted survey areas forced methodology based largely on historic maps and county needs. E.H.T. Traceries, Inc. used the 1936 and 1954 *Sanborn Fire Insurance Maps* and the 1943 *Franklin Survey Maps* to properly identify historic resources to be included in the survey. Properties within the Rosslyn-Ballston Corridor were comprehensively surveyed to the 1954 date of construction as documented by historic maps.

Following the reconnaissance survey, thirteen properties were recommended for further investigation at the intensive-level. Further, the neighborhoods of Glebewood and Waverly Hills were researched and recommended as potential historic districts, which is defined by the National Register of Historic Places as possessing a significant concentration, linkage, or continuity of sites, buildings, or structures united historically or aesthetically by plan or physical development.

# ACKNOWLEDGMENTS

As in the previous phases, E.H.T. Traceries, Inc. wishes to thank Michael Leventhal and Cynthia Liccese-Torres at the Department of Community Planning, Housing and Development of Arlington County for their on-going commitment and support to this project. David A. Edwards of VDHR also deserve recognition and praise for assisting E.H.T. Traceries, Inc. for a six year in meeting the needs of the County and the State. Additionally, Harry (Quatro) Hubbard and Trent Park of VDHR merit a great deal of thanks for their unending assistance. E.H.T. Traceries, Inc. would also like to thank the Library of Virginia, VDHR Archives, Arlington County Public Library's Virginia Room, the many local community and neighborhood groups, and the Arlington County Historical Society.

A special word of gratitude is sent to the many residents of Arlington County, who allowed access to their homes and provided valuable information regarding the history of the county, neighborhood communities, and individual resources.

# LIST OF MAPS AND ILLUSTRATIONS

Map 1:	Phase	I,	II, İ	III,	IV,	V,	and	VI	Surve	ey Are	eas
Map 2:	page 8 Rosslyn-	Ballston			Corric	lor		Survey	7	A	rea
Map 3:	page 9 Glebewo	od		St	udy			Area		М	Iap
map 5.	page 172			51	uuy			neu		111	цр
Map 4:	Waverly		Hi	lls		Study		Ar	ea	Μ	Iap
Figure 1:	page 174 House,		151	14 <sup>1</sup>	h	Stree	et,	North	l	(000-578	87)
Figure 2:	page 12 House,	4	809	$8^{th}$	1	Road	1,	North		(000-793	30)
C	page 13										
Figure 3:	Mount	Olivet	Method	list Cł	nurch,	1500	North	Glebe	Road	(000-855	53)
Eiguro 4.	page 14	020	)	North		Woodb	ridaa	Stro	ot	(000 789	<b>0</b> 0)
Figure 4:	House, page 15	838	<b>)</b>	Norui		Woodbi	luge	Stre	el	(000-788	39)
Figure 5:	714	N	orth		Abing	rdon	:	Street		(000-803	33)
8	page 16				2					(	,
Figure 6:	House,	14	04	Nort	h	Verm	nont	Stree	et	(000-840	09)
	page 18										
Figure 7:	House,	48	307	11 <sup>t</sup>	h	Stree	et,	North	l I	(000-866	54)
<b>F</b> : 0	page 19		•			<b>D</b> 1		C.			22
Figure 8:	House,	80	0	North		Bucha	nan	Stree	et	(000-793	32)
Figure 0.	page 20 Service	Stati	ion	3444	Ţ	Vashing	ton	Boulev	and	(000 783	25)
Figure 9:	page 22	Stat	ion,	3444	,	vasning	ton	Doulev	aiu	(000-783	55)
Figure 10:	House,	12	243	Noi	th	Stu	art	Stree	t	(000-826	62)
i iguie io.	page 23	1-		1 (01		Btu	uit	5400	C	(000 020	<i>5<b>–</b>)</i>
Figure 11:		Manor	Apart	ments,	452	5-4527	Wilson	n Bou	levard	(000-788	82)
C	page 24		1								
Figure 12:	House,	83	2	North		Wakef	field	Stree	et	(000-787	77)
	page 25				_		~	~			
Figure 13:	Store/Dw	elling,	114	2-1144	1	North	Stuar	t St	reet	(000-786	53)
Figure 14:	page 27 House,	4611	N	lorth	Cai	lin	Springs	s Re	bad	(000-799	94)
C	page 31										
Figure 15:	House,		4806		Wilso	on	Bou	llevard		(000-807	73)
Figure 16:	page 32 House,	12	06	Nort	h	Staff	ord	Stree	<b>x</b> t	(000-784	41)
Figure 10.	page 33	12	00	NOI	.11	Staff	oru	Succ	1	(000-78-	+1)
Figure 17:	House,	61	6	North		Abing	don	Stree	et	(000-802	28)
	page 34										
Figure 18:	House,	81	6	North		Wakef	field	Stree	et	(000-788	81)
<b>D.</b> 10	page 35	0.5	•	NT -				C.		(000 70	10
Figure 19:	House,	86	2	North		Abing	don	Stree	et	(000-794	42)
	page 36										

Figure 20:	House,	4810	$9^{\text{th}}$	Street,	No	orth	(000-7953)
Figure 21:	page 37 Twin	Dwelling	4906-4908	$22^{nd}$	Street,	North	(000-8494)
Figure 22:	page 38 Twin I	Owelling,	1222-1224	North	Lincoln	Street	(000-8193)
C	page 39	U.					× ,
Figure 23:	Fairfax page 40	Drive Ap	partments,	4801 9 <sup>th</sup>	Street,	North	(000-7965)
Figure 24:	House,	800	North	Woodro	w St	treet	(000-7896)
Figure 25:	page 42 Garage,	1158	North	Columb	ous S	treet	(000-8658)
Figure 26:	page 43 House,	4704	8 <sup>th</sup>	Road,	No	rth	(000-7919)
Figure 27:	page 44 Arlington	Science F	ocus School	, 1501 No	orth Linco	In Street	(000-8196)
C	page 45						
Figure 28:	page 47	arvation Baj	ptist Church,	, 1901 NO	rtn Cuipep	ber Street	(000-8469)
Figure 29:	Arlington page 47	Funeral	Home, a	at 3901	Fairfax	Drive	(000-7836)
Figure 30:	10	Jnited Meth	odist Churc	h, 4201 N	lorth Fairf	ax Drive	(000-7838)
Figure 31:	American page 50	Legion F	Post 139, 2	3445 Wasl	hington B	Soulevard	(000-8362)

## **INTRODUCTION**

#### **Project Purpose and Goals**

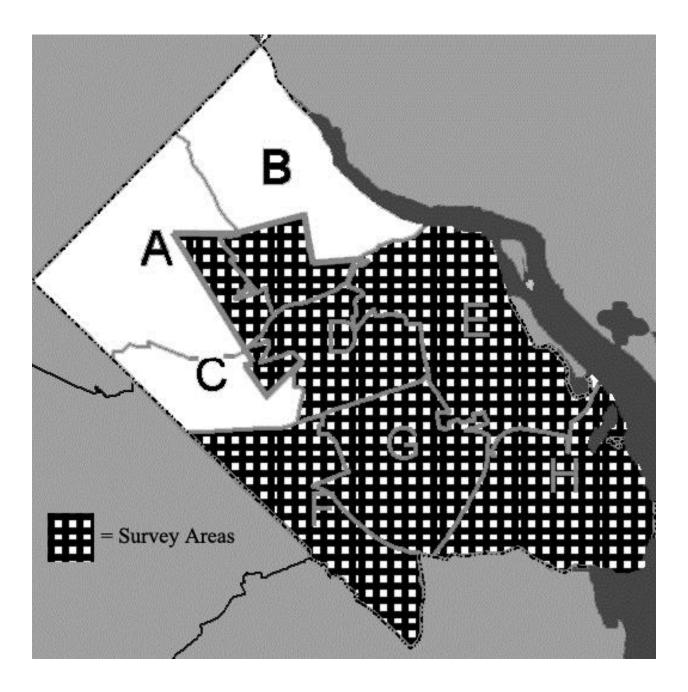
The Architectural Survey Report of Arlington County, Virginia is a multiple-phase project funded for a sixth year (RFP Number 2001-2002-0001) in August 2001 under the terms of the Virginia Department of Historic Resources' Cost-Share Program. The Virginia Department of Historic Resources (VDHR) in conjunction with Arlington County contracted with E.H.T. Traceries, Inc. to conduct the sixth phase of the reconnaissance survey of Arlington County, Virginia. The work was to include the survey and documentation of approximately 1,000 properties, a detailed survey report, and recommendations regarding further study of any, or all, of the resources retaining significance and integrity within the historic context established in Phase I (conducted in 1995-1996).

#### Scope of Work

The project anticipated the survey of previously identified properties as well as those resources not previously identified that met the age guideline established for each neighborhood within the targeted survey area. The survey area was to include Neighborhood Service Areas C and D along the Rosslyn-Ballston Corridor and progress into Service Areas A and B, south of Lee Highway. Each resource was assessed, surveyed, documented, and photographed to the reconnaissance level on Virginia Department of Historic Resources field forms. This process allowed for a thorough study of each resource and its date of construction substantiated by historic maps, building materials, architectural style, and use. All of the properties surveyed were entered into the Department of Historic Resources' Data Sharing Software (DSS) database. Utilizing DSS, a final survey report was produced that presented the finding of the sixth survey phase and allowed for a comparison of each of the resources identified in all six of the survey and documentation phases. Within the established significance, each property and neighborhood was assessed for its contribution with recommendations for further study as a potential landmark or historic district.

## **Staffing**

Funded by VDHR in conjunction with Arlington County, Phase VI of the Survey of Arlington County was contracted to E.H.T. Traceries, Inc., an architectural history firm specializing in historic preservation. Laura V. Trieschmann served as Project Director/Senior Architectural Historian, responsible for overseeing the completion of the project, writing the final survey report, and conducting the final assessment of the resources. Architectural historian Jana E. Riggle oversaw the on-site fieldwork and the production of the survey products and final survey report. Ms. Riggle was responsible for the archival research and documentation conducted at local, state, and federal repositories, as well as contacting the community associations. Jennifer J. Bunting, Amanda M. Didden, Robin J. Weidlich, and Kristie Baynard conducted the on-site survey fieldwork, DSS data entry, and initial assessment of the properties.



SURVEY AREAS IN ARLINGTON COUNTY PHASES I, II, III, IV, V, AND VI



# ROSSLYN-BALLSTON CORRIDOR SURVEYED COMPREHENSIVELY TO THE 1954 DATE OF CONSTRUCTION DURING PHASES IV, V, AND VI

# **HISTORIC THEMES**

The Virginia Department of Historic Resources (VDHR) has developed eighteen historic themes that capture the context of Virginia's heritage from the earliest times. These themes are defined in the Survey Findings section of this report. Whenever possible, the documented resources were placed within the eighteen historic context themes established by VDHR to allow for a better understanding of the development impacts affecting the survey area. Seven of the eighteen themes are discussed here as they pertain to the extant historic resources within the Phase VI survey area of Arlington County. The most prevalent theme is the Architecture/Community Planning theme, followed closely by the Domestic theme. Resources relating to the Commerce/Trade, Education, Religion, Social, and Funerary themes were also identified, although only minimally. The remaining themes Landscape, Industry/Processing/Extraction, eleven \_ Government/Law/Political, Transportation/Communication, Military/Defense, Health Care/Medicine. Settlement, Ethnicity/Immigration, Technology/Engineering, and Subsistence/Agriculture, and Recreation/Arts – were not identified.

As the survey efforts move northward in Arlington County, the number of themes During Phase I, eleven of the eighteen themes were identified has fluctuated. documented - Architecture/Community Planning, Domestic, Commerce/Trade, Religion, Funerary, Education, Social, Settlement Patterns, Recreation/Arts, Military/Defense, and Ethnicity/Immigrations. Phase II included fourteen of the eighteen themes -Architecture/Community Planning, Domestic, Commerce/Trade, Religion, Funerary, Education, Settlement Patterns, Government/Law/Political, Military/Defense, Recreation/Arts. Social, Subsistence/Agriculture, Transportation/Engineering, and Ethnicity/Immigration. Phase III identified resources relating to eight of the themes -Architecture/Community Planning, Domestic, Commerce/Trade, Education, Religion, Funerary, Settlement, and Social. The Phase IV survey recorded the same eight themes with the addition of the Industry/Processing/Extraction theme. The Phase V survey documented seven of the themes - Architecture/Community Planning, Domestic, Commerce/Trade, Education, Religion, Social, and Transportation/Communication themes.

The change in the number of themes documented during each survey phase may be attributed to the suburban context of central Arlington County and the many residential communities that developed during the second quarter of the 20<sup>th</sup> century. Arlington County's close proximity to Washington, D.C., as well as its importance as an outlying component of the nation's capital, appear to have reduced the thematic diversity in the central region of the county. The loss of physical reminders of the county's past as a 19<sup>th</sup>-century rural community, and later, as a turn-of-the-20<sup>th</sup>-century streetcar suburb, tends to increase significance for properties related to minimally represented themes identified throughout the survey process. This is especially true for properties related to the Subsistence/Agriculture, Transportation/Communication, Commerce/Trade, Settlement Patterns, Religion, and Military/Defense themes. Although a few properties have been documented for their association with these themes, they tend to be examples dating from the second and third quarters of the 20<sup>th</sup> century, thus indicating that pre-20<sup>th</sup>-century

examples are significant as rare examples of any given property type. Upon completion of the entire survey effort, anticipated after Phase VIII, a more substantial analysis of the thematic diversity should be prepared.

# THEME: ARCHITECTURE/COMMUNITY PLANNING

The areas covered by the Phase VI survey of Arlington County experienced their greatest surge of development during the early part of the 20<sup>th</sup> century. The survey recorded a variety of different styles and forms of buildings. The majority of these buildings date from the second quarter of the 20<sup>th</sup> century, predominately 1930 to 1945. Largely domestic, the buildings' styles range from late-19<sup>th</sup>-century Queen Anne to the architectural expressions of the Modern Movement. The early- to mid-20<sup>th</sup>-century examples of the Bungalow/Craftsman, Tudor Revival, and Colonial Revival styles dominated.

Notably, several styles identified during the Phase I survey were not recorded in the Phase II survey. These include the Prairie style, Shingle style, Late Victorian and Late 19<sup>th</sup>- and 20<sup>th</sup>-century Revivals, and the Federal style. This lack of stylistic diversity increased as the survey moved northward. Five architectural styles noted during the Phase II survey were not recorded in Phase III – Greek Revival, Italianate, Classical Revival, International, Art Deco, and Italian Renaissance. Unlike Phase III, the Phase IV survey noted examples of the Italianate, Moderne, Art Deco and International styles. The Phase V and Phase VI surveys documented many of the same architectural styles noted previously. Such styles as the Spanish Colonial Revival and Classical Revival, noted in previous surveys, were not recorded during the Phase VI survey.

# Queen Anne Style

All of the properties identified as reflecting the Queen Anne style of architecture were single-family dwellings dating from the Reconstruction and Growth period (1865-1917) and the World War I and World War II period (1918-1945). Examples of the style include the houses at 4210 Washington Boulevard (000-7850), 4737 Wilson Boulevard (000-7929), 715 North Wakefield Street (000-7981), and 4610 Wilson Boulevard (000-8010), to name a few. Overwhelmingly, these dwellings were constructed of wood frame on solid masonry foundations. The two-story house at 4806 Wilson Boulevard (000-8073) is one of the only noted examples of a masonry structure ornamented in the Queen Anne style. Dating from circa 1895, the dwelling is constructed of brick laid in five-course American bond.

One of the most imposing, and oldest, examples of the Queen Anne style noted is the dwelling at 5151 14<sup>th</sup> Street, North (000-5787). This late-19<sup>th</sup>-century building exhibits one of the more prevalent forms documented within many of the predominantly Queen-Anne style residential neighborhoods of Arlington County; an irregular plan with a T-

shaped form augmented by a wrap-around porch. The wood-frame building is clad with weatherboard. The porch has a half-hipped roof ornamented with square posts, a scroll-sawn spindle rail, and square balusters with cut bracketing. The building displays a corner tower with a mansard roof, overhanging eaves with modillions, and a decorative wrought-iron widow's walk. The two-and-a-half-story house is detailed with projecting enclosed and open gables, cornice returns, bed molding and plain friezeboard, corner boards, single and paired 2/2 double-hung windows, scrolled brackets, and a cross-gabled roof sheathed with pressed metal shingles.



Figure 1: House, 5151 14<sup>th</sup> Street, North (000-5787)

By the second quarter of the 20<sup>th</sup> century, the irregular form commonly associated with the style was lost in favor of the rectangular box. The front-gabled form, complete with full-width or wrapping porch, displays the turned posts, cornice detailing, and window configurations of the Queen Anne style. These dwellings – 4809 8<sup>th</sup> Road, North (000-7930) and 2102 North Dinwiddie Street (000-8502) – show the dilution of the applied detailing in an effort to provide more economical housing on narrow lots. This form of the Queen Anne-style residential building was the most prevalent. Such examples include 4741 Wilson boulevard (000-7928), 4737 Wilson Boulevard (000-7929), 4805 8<sup>th</sup> Road, North (000-7931), 4830 9<sup>th</sup> Street, North (000-7956), 5008 22<sup>nd</sup> Street, North (000-8503), and 5010 22<sup>nd</sup> Street, North (000-8504)



Figure 2: House, 4809 8th Road, North (000-7930)

#### Colonial Revival Style

Gaining popularity as early as 1910, the Colonial Revival style was the most dominant architectural style documented during the Phase VI efforts, a trend noted in the Phase I, Phase IV, and Phase V surveys as well. The style was not confined within any one neighborhood of the survey area; rather it was widespread throughout the survey area. Examples predominately were residential, including single-family and multiple dwellings and churches.




Figure 3: Mount Olivet Methodist Church, 1500 North Glebe Road (000-8553)

Commonly found features of the style include accentuated main entry doors, symmetrically balanced facades, single and paired double-hung sash windows, and side gable or hipped roofs. A good example of the more high-style buildings illustrating the Colonial Revival style is the Mount Olivet Methodist Church at 1500 North Glebe Road (000-8553). The brick building has a projecting central entry marked by a two-story front-gabled pediment with tapered Ionic Columns. The double-leaf door is framed by a

wood surround with chamfered edges and a keystone, and is topped by a broken semicircular arched pediment with a cross at the center. A shallow boxed cornice with modillions, and a wide frieze accentuate the dominating front-gable roof. A wood-frame steeple set on a lantern crowns the building's façade.

Like the Queen Anne style, the Colonial Revival style was adapted to meet the housing needs of suburban Arlington County in the middle part of the 20<sup>th</sup> century. Consequently, the larger high-style dwellings were reduced to three-bay-wide rectangular structures with projecting porticos, returns, open pediments, and Tuscan columns. A popular form identified during the previous survey phases, this form was minimally represented in the Phase IV survey.

The two-and-a-half-story dwelling at 838 North Woodbridge Street (000-7889) is an excellent example of the Colonial Revival style diluted in form and ornamentation. The brick-clad dwelling has a side entry covered by a wood-frame portico. This structure has a front-gabled roof with a coved ceiling supported by square posts. The 8/8 double-hung, wood sash windows have brick sills and soldier-coursed lintels. The side-gable roof has a shallow cornice largely obscured by the metal drainpipe and gutter. Other noted examples include the dwellings at 839 North Buchanan Street (000-7937), 512 North Wakefield Street (000-7997), 747 North Albemarle Street (000-8041), and 743 North Albemarle Street (000-8042).



Figure 4: House, 838 North Woodbridge Street (000-7889)

Similarly, the one-and-a-half-story "Cape Cod" cottages of the 1930s and 1940s exhibit many of the familiar details and forms commonly associated with the Colonial Revival style. This more modest form provided an adequate and affordable housing mode for the growing population of working- and middle-class residents of Arlington County, while mimicking the fashionable style of the period.

The dilution of the Colonial Revival style was frequently seen on Dutch Colonial Revival-style houses, suburban adaptations of the more high-style Colonial Revival. Examples can be seen at 714 North Abingdon Street (000-8033), 3509 14<sup>th</sup> Street, North (000-8162), 3809 13<sup>th</sup> Street, North (000-8209), and 1314 North Stafford Street (000-8246).

The modest two-and-a-half-story dwelling at 714 North Abingdon Street was constructed in 1936, reflecting the features of the Dutch Colonial Revival style. The wood-frame structure is clad with weatherboard siding on a solid masonry foundation. The sidegambrel roof, indicative of the style, is clad with asphalt shingles and pierced by a fullwidth shed-roof dormer holding three single window openings. The three-bay-wide façade is defined by the side entry, sheltered by a shed roof supported on brackets, and two single window openings holding 1/1 double-hung replacement windows. The window openings flank the exterior brick chimney that dominates the façade.



Figure 5: 714 North Abingdon Street (000-8033)

#### Tudor Revival Style

As the third most popular style noted in the survey for a fifth year, the Tudor Revival style was identified throughout the survey area. Overwhelmingly, this style was noted in Waverly Hills and the northern section of Ballston-Virginia Square, particularly along North Vermont Street, North Vernon Street, 15<sup>th</sup> Street, North and North Wakefield Street. Once part of a cohesive residential subdivision, the thirty Tudor Revival-style houses in this area are now separated by Interstate 66.

These buildings, predominantly single-family dwellings, exhibit multiple-gabled roofs, prominent brick chimneys typically attached to the façades, exposed rafter ends, and steeply pitched roofs. Previous survey phases documented that the number of dwellings reflecting the Tudor Revival style were equally divided between wood-frame and brickfaced examples. During the Phase VI survey, the majority of Tudor Revival-styles buildings were constructed of masonry, typically brick with half-timbering, stucco cladding, stone detailing, and skintled bricks. The dwellings, standing one-and-a-half to two-and-a-half stories, reflected a variety of plans with side and central entries. Examples include those buildings along the 1400 blocks of North Vermont Street, North Wakefield Street, North Vernon Street, and the 4500 block of 15<sup>th</sup> Street, North. As discussed under the Queen Anne and Colonial Revival styles, many of the Tudor Revival-style resources found in Arlington County reflect the suburbanization of the style rather than the highstyle expression. The distinguishing features include the placement of the exterior brick chimney on the facade, application of stone as an accenting material around openings or on chimneys, and steeply pitched front gables, sometimes detailed with half-timbering. These elements were often applied to small suburban dwellings, most often those reflecting the Cape Cod form. More modest examples include 3801 Washington Boulevard (000-8226), 1215 North Vermont Street (000-8347), and 4807 11th Street, North (000-8664).

The modest Cape Cod form of the dwelling at 1404 North Vermont Street (000-8409) is one example of the varying forms and massing of Tudor Revival-style buildings in Arlington County. Constructed in 1935, the one-and-a-half-story house is constructed of brick laid in stretcher bond with skintled bricks. The central entry is set within a projecting front-gabled bay with a steeply pitched roof and single shoulder. The entry bay is detailed with rough-cut uncoursed stone. The narrow semi-circular-arched entry opening is framed with rough-cut stones and holds a vertical-board wood door with a small diamond light. Front-gabled dormers now clad with aluminum siding pierce the side-gabled roof. An exterior-end brick chimney projects from the side of the structure.



Figure 6: House, 1404 North Vermont Street (000-8409)

The single-family dwelling at 4807 11<sup>th</sup> Street, North (000-8664) is worthy of note as an example of the Tudor Revival style with the exterior chimney dominating the façade. The one-and-a-half-story structure, constructed of brick in 1935, measures three bays wide and two bays deep with a one-story side addition. The massive chimney, which is now painted white, is detailed with rough-cut stones, a corbeled cap, and sloping single shoulder. The chimney is pierced on the first story by the primary entry into the dwelling, the only documented example of this treatment in Arlington County to date. The semi-circular-arched opening, detailed with a soldier-coursed lintel, is deeply recessed and holds a paneled wood door. Symmetrically placed above the entry opening is a small six-light window with a rowlock-brick sill and rough-cut stone keystone with soldier-coursed lintel.



Figure 7: House, 4807 11<sup>th</sup> Street, North (000-8664)

## **Bungalow/Craftsman Style**

The second most popular style and building form identified in the survey area is the Bungalow/Craftsman. These Bungalow/Craftsman-style buildings typically have low-pitched gable roofs, wide overhanging eaves, exposed rafter ends, and full-width front porches.

Overwhelmingly, the bungalow forms documented in the survey have traditional Craftsman-style detailing such as exposed rafter ends, paired and triple windows, staggered wood shingles, and inset porches supported by tapered square columns set upon brick or concrete block posts. Illustrations include 708 North Wakefield Street

(000-8006), 3600 14<sup>th</sup> Street, North (000-8153), 3450 13<sup>th</sup> Street, North (000-8179), 1303 North Quincy Street (000-8213), 3809 Washington Boulevard (000-8228) 3813 Washington Boulevard (000-8229), and 3901 Washington Boulevard (000-8230).



Figure 8: House, 800 North Buchanan Street (000-7932)

A significant number of Craftsman-style dwellings with irregular, non-bungaloid plans were recorded. The Craftsman style, which represented an independent western movement in American architecture, was widely popular from 1903 to 1928. Displaying natural materials and technology, Craftsman-style buildings have projecting bays with banked windows, vertical muntins, rough-cut concrete and stone finishes, wood-shingle cladding, exposed rafter ends and wide overhanging eaves. A substantial number of Craftsman-style dwellings were noted in the Phase VI survey of Arlington County, including 800 North Buchanan Street (000-7932), 3803 Washington Boulevard (000-8227), 1320 North Stafford Street (000-8245), and 1212 North Stafford Street (000-8255).

## Art Deco

Although a popular 20<sup>th</sup> century architectural influence, the Art Deco style was recorded only minimally during the on-site survey of primary resources in Arlington County. Interestingly, this style was not identified during the Phase I and III surveys, and noted only six times during the Phase II efforts. It was identified twenty-five times in the Phase IV survey and just four times in Phase V. The Arlington properties reflecting this

fashionable style were erected during the second quarter of the 20<sup>th</sup> century, and range in use from multiple dwellings (apartments) to commercial buildings. Typically two- to three-stories in height, the Art Deco-style buildings have minimal applied ornamentation. Rather, the stylistic interpretations are reflected in the building's form, particularly rooflines, projecting wall planes, and curved elements. The color contrast distinctive of this style is presented in the variation of building materials, including glass blocks, metal, granite, limestone, marble, and stucco. Noted examples include the apartment building at 4030 Washington Boulevard (000-7826) and the commercial store at 1142-1144 North Stuart Street (000-7863).

The design of the brick apartment building at 4030 Washington Boulevard, albeit vernacular, was influenced by the Art Deco style, with stepped parapet and projecting soldier-course stringcourse. The primary entry of the 1930 building is framed by shallow brick buttresses marked on the second story by four courses of light-colored brick. The subtle entablature of the building is composed of projecting bricks, panels, and alternating rowlock and soldier coursing. The building has replacement 1/1 double-hung metal sash windows and a paneled wood door with sidelights.

The commercial store at 1142-1144 North Stuart Street, constructed in 1935, is built of brick laid in six-course American bond. Set on a corner lot with a canted entry bay, the building is detailed with a stringcourse composed of brick laid in three courses of alternating soldiers and stretchers. The main entry, capped by a fanlight, is further ornamented with a herringbone pattern and diamond-shaped limestone panel.

#### Art Moderne

Like the Art Deco style, Art Moderne or Streamline Moderne is a stylistic category that adorned more resources in the central part of Arlington County, particularly along the major transportation corridors. The style typically lends itself well to the commercial and institutional buildings flanking these corridors. Stylistic features, like those associated with the Art Deco, are not generally applied, but are structural. This includes curved wall surfaces, slightly projecting panels or stringcourses, stepped parapets, and multiple-colored building materials. The service station at 3444 Washington Boulevard (000-7835) is an example of this style.




Figure 9: Service Station, 3444 Washington Boulevard (000-7835)

Gas station design began to evolve around the middle part of the 20<sup>th</sup> century, creating more efficient designs with aluminum accents and all-glass fronts. Popularized in the 1930s and continued after World War II, gas station construction resumed the shape of the oblong box with flat roofs. Another design statement was the overwhelming use of porcelain enamel metal panels. Porcelain enamel was inexpensive, durable, and nearly maintenance-free. The porcelain enamel gas stations, often designed in the Art Moderne style, were popular from the 1930s through the 1950s.

The oblong box station type expanded both sales space for products and enlarged service bays. Many oil companies began selling tires, batteries, and automobile accessories at this time. As a result, the station required a larger display room and storage area. Further, automobile repair became a key component of the gas station, requiring service bays in

each building. These stripped down, functional buildings had very little exterior decoration with the detailing confined to the company's signage. To differentiate themselves, oil companies often modified the rectilinear building so that its customers could easily recognize it. For instance, the office bay might be slightly extended or the roofline might be slightly higher or lower than the garage bays. Others rounded the corners of the buildings and created corner entrances like those on the service station at 3444 Washington Boulevard.

## Modern Movement

Influenced by the Art Deco, Streamline Moderne, and International styles, the buildings designed in the Modern Movement were minimal in their applied ornamentation and utilized contemporary building materials. Typically, the stylistic ornamentation was presented by the materials and forms, such as glass blocks, metal window frames, flat cantilevered roofs, and corner windows. The structures were often constructed of masonry with stretcher-bond brick or stuccoed concrete block. Surrounds were composed of contrasting masonry materials such as stone or exposed concrete blocks.



Figure 10: House, 1243 North Stuart Street (000-8262)

Approximately thirty one-story buildings in the northern part of Ballston-Virginia Square display many of these modern materials. The enclave is located in the 1200 and 1300 blocks of North Stuart Street, North Stafford Street, and North Taylor Street. The

buildings, many altered by the application of a variety of exterior cladding materials, have hipped roofs with a square plan. The entry is located in the center bay of the three-bay-wide façade. The house at 1243 North Stuart Street (000-8262) is an excellent, unaltered illustration of this modern building. Dating from circa 1940, the central entry is accessed by masonry steps with a deck surrounded by wrought-iron rails. The entry opening is surrounded by slightly projecting concrete blocks that read as quoins. A cantilevered-hipped roof that projects from the main roof of the building shelters it. The building is marked by three-light casement windows that wrap around the corners of the façade to the side elevations. The side elevation, fronting the driveway, is similarly fenestrated with a central entry accessed by side-entry masonry steps and sheltered by a cantilevered-hipped roof.

Modern building materials similarly influenced the 1956 design of the Jordan Manor Apartments at 4525-4527 Wilson Boulevard (000-7882). The complex consists of two attached buildings, collectively housing twenty-one (21) units. The large casement and fixed windows are held in metal frames with metal sills and lintels uniting the openings. The primary entry, located in the center bay of each building, consists of a single flush door framed by one-light sidelights. A large multi-light window set symmetrically over the entry illuminates the stair hall. The primary and secondary entry openings are sheltered under cantilevered flat roofs of metal with rounded corners. The use of horizontal metal is continued along the edges of the flat roof, which has metal coping on the parapet wall.



Figure 11: Jordan Manor Apartments, 4525-4527 Wilson Boulevard (000-7882)

#### **Other Styles Recorded**

The building types that did not reflect a particular style were designated as "Other." This designation was used the majority of the time in the survey area and largely included domestic dwellings that were one-and-a-half stories in height and most of the associated historic outbuildings identified. As noted in previous surveys of Arlington County, the most prevalent form was the L-shaped dwelling with a cut-away front porch. Generally without ornamentation, this building type was constructed during the housing boom of the World War I to World War II Period and the New Dominion Period. The lack of detailing on many of the houses, apartments, and commercial buildings countywide allowed for quick inexpensive construction using readily available materials. Additionally, many of the domestic examples, and several of the commercial buildings, did not conform to any style because the original structure had been severely altered, losing or obscuring the original forms and details.




Figure 12: House, 832 North Wakefield Street (000-7877)

#### **THEME: COMMERCE/TRADE RESOURCE TYPES: Specialty Stores; Professional Institutions**

With improvements in transportation, the county was opened to development, particularly commercial enterprises that flanked the major thoroughfares. The Phase VI survey completed the on-site documentation of the Rosslyn-Ballston Corridor, which was largely recorded during Phase IV and Phase V. The spine of the Rosslyn-Ballston Corridor, Wilson Boulevard was transformed into a primary transportation route in the early 1920s. Commercial development flanked the street, with residential neighborhoods to the north and south. The greatest concentration of early-twentieth-century commercial development, specifically specialty stores, was located in Ballston-Virginia Square. By the latter part of the 20<sup>th</sup> century, professional institutions, such as offices and banks, were converging on the Ballston community. Further, the need for housing resulted in the razing of historic properties, particularly residential resources and modest commercial buildings, in favor of high-rise residential buildings. As a result the number of historic commercial buildings documented as part of Phase VI was minimal, confined to the northern section of Ballston-Virginia Square along North Monroe Street, North Stuart Street, North Nelson Street, Washington Boulevard, and North Glebe Road.

The purpose-built commercial buildings of the 20<sup>th</sup> century that were identified were generally one to two stories in height with an irregular plan. Many of the masonry structures have flat roofs with parapets, large show windows, and ornamentation presented by the varying of building materials. Examples include 3601 Fairfax Drive (000-7827), 1019 North Nelson Street (000-7830), 3444 Washington Boulevard (000-7835), 1105 North Glebe Road (000-7874), 4332 Washington Boulevard (000-7864), and 3471 Washington Boulevard (000-8189). The corner building at 1142-1144 North Stuart Street (000-7863) provides commercial space on the first story with residential housing on the upper floor. The commercial entry, flanked by plateglass show windows, is located in a canted corner entry bay at the intersection of North Stuart Street elevation.



Figure 13: Store/Dwelling, 1142-1144 North Stuart Street (000-7863)

As no preconceived standards had been established for commercial architecture, retailers began to experiment with designs. By the second quarter of the 20<sup>th</sup> century, fashionable architectural styles were often employed to ornament commercial buildings. Several of the buildings are designed in the Art Deco style, while others illustrate the Moderne. Prevalent between 1930 and 1955, the Streamline Moderne style demonstrated a direct aesthetic transfer, or borrowing, of a design technique known as streamlining from automobiles and other transportation machines to the roadside buildings that served these machines. Auto part outlets, service stations, car dealerships, and tire stores were among the roadside buildings created to serve the automobile, and the streamlining of these buildings advertised their automobile-oriented function. "Speed lines"- horizontal bands of thin parallel lines – added to the illusion of movement by accentuating the streamlined contours of the building. These lines, together with swooping, aerodynamic forms, and sleek veneers symbolized modernity, progress, and efficiency. Automobiles and the buildings that were associated with them shared a dynamic, flowing aesthetic of slick skin surfaces, rounded corners, and a sensation of movement. This was achieved not only by similar design aesthetics, but also by similar materials. Automobiles and auto-oriented buildings used the same industrial materials of steel, glass, and chrome tubing – hard, shiny, slick surfaces that were novel and modern. With regard to service stations, the sleekness of enameled metal, together with the shine and sparkle of expansive glass windows, were ideal for conveying this new machine-age aesthetic. The gas station at 3444 Wilson Boulevard is an excellent example of this enamel-clad gas station form, divided to provide service bays and sales space.

#### **THEME: DOMESTIC**

# **RESOURCE TYPES:** Single-Family Dwellings, Multiple-Family Dwellings, and Secondary Domestic Structures

During this phase of the architectural survey of Arlington County, the majority of primary resources have a historic association with the Domestic theme. The resource types identified in the survey area include single-family dwellings, multiple-family dwellings, and associated outbuildings, such as sheds, carports, playhouses, garages, and pools. Noted during the previous survey phases, intense development of domestic buildings began in the Reconstruction and Growth period (1865-1917), and extended well into the World War I to World War II period (1918-1945). The greatest period of residential growth within the survey area occurred between 1930 and 1944. The expansion of residential neighborhoods within this area of Arlington County continued well into the 1940s, eventually subsiding in the 1950s as outlying suburbs were established. Within the last two decades, however, the construction of residential housing has commenced again within the survey area with the erection of infill housing, townhouses, and high-rise apartment buildings.

One dwelling dating from the Colony to Nation Period (1750-1789) was identified during Phase I, while the oldest residential buildings identified during Phase II were constructed during the Antebellum Period (1830-1860). During Phases III and IV, the oldest residential buildings date from the Reconstruction and Growth Period (1865-1917). A single domestic building dating from the Early National Period (1790-1830) was documented in the Phase V survey, in addition to two Civil War era dwellings. Yet, as noted in the second and fourth phases of survey as well, the majority of the dwellings recorded during the fifth survey phase were constructed between 1930-1939. This period of development is ten years later than the average date identified during Phases I and III. Similarly, the greatest period of development in the area surveyed during Phase IV begins in the 1930s. This intense development extended well into the 1940s and 1950s. The residential buildings surveyed in Phases I, III, IV, V, and VI were predominately equipped with exterior end brick chimneys, rather than the interior brick chimney which dominated the Phase II survey area. The plan, form, and massing of the dwellings, however, were consistent between all survey phases.

The chronological development of Arlington County, moving south to north, appears to represent its status as a streetcar suburb of Washington, D.C., which prompted rapid growth in the surrounding communities by the second quarter of the 20<sup>th</sup> century. As a result of this suburban development, farms were often subdivided to provide buildable lots for a substantial number of single- and multiple-family dwellings. Typically, the original dwellings that stood on the property during its tenure as agricultural land were razed in favor of modern housing.

Although more single-family dwellings were identified, a substantial number of the domestic resources recorded represent multiple-family housing. Introduced in Arlington County in the 1920s, the multiple-family dwellings reached their culmination in the survey area during the World War I to World War II Period (1918-1945). The variety of

forms commonly associated with the multiple-family building type includes low-rise garden apartments, mid- to high-rise apartment buildings, and planned apartment complexes. Between the years 1920 and 1945, the apartment buildings within the boundaries of the survey area ranged from two to four stories in height. By the middle part of the 20<sup>th</sup> century, the structures began to reach to six stories, and eventually peaked at nine stories. The height of the multiple-family building noted in Phase VI survey area followed the low-rise garden apartment type. In the Ballston-Virginia Square area, many of the historic low-rise resources are overshadowed by or razed in favor of high-rise apartment buildings that have been erected in the last two decades.

The single-family resources in the Phase VI survey area are typically one-and-a-half stories to two-and-a-half stories in height, constructed on solid brick or concrete-block foundations. Equal numbers of wood-frame and masonry structures were surveyed, with a distinct increase in the use of masonry construction as the survey progressed northward.

When comparing all domestic resource types identified during Phase VI, it was noted that the roofs are primarily side gable or cross gable, and typically clad in asphalt shingles. The dormers recorded were predominately front gable with little applied ornamentation. The chimneys, mostly constructed of brick, are both interior and exterior. A minimal number of stone and concrete-block chimneys were recorded, in addition to metal- and vinyl-clad shafts. The more modest dwellings in the survey area are three to five bays wide with a central entry; however, a significant number of side-passage dwellings were documented. The vast majority of the dwellings have one-story porches or porticoes on the facades. Although the double-hung window was overwhelmingly prominent throughout the survey area, casement and fixed windows were documented. The majority of the window openings were framed in wood, although a substantial number of metal sashes were noted. The architectural styles in the survey area range from late-19<sup>th</sup>-century Queen Anne to the Modern Movement of the mid-20<sup>th</sup> century. The dominant domestic style is the Colonial Revival, which was the most prevalent architectural style noted during Phases I, II, IV, and V. The Bungalow/Craftsman was noted more often during Phase III. This latter style and building form was the second most documented style noted during the Phase VI survey. Additionally, the number of Tudor Revival and Modern Movement dwellings increased dramatically for the first time since the survey began.

Typically, the majority of suburban domestic buildings have associated outbuildings. Since most suburbs throughout the nation developed after 1900 were predicated on the use of automobiles, garages were an essential feature. Although, as the automobile became an essential tool, the freestanding garage was lost in favor of the attached garage, which often dominated the facades of residential buildings. Unlike the garages, the sheds in the survey area appear to be extremely unassuming and of a prefabricated nature. The utilitarian function of the buildings dictated the one-story, front-gabled form of the wood frame sheds.

#### Reconstruction and Growth Period (1865-1917)

Within the survey area, a minimal number of domestic resources were identified for their association with the Reconstruction and Growth Period. All of these properties are single-family dwellings. The need for housing within close proximity to Washington, D.C. commenced at the turn of the 20<sup>th</sup> century with improved transportation, amenities, and an influx of government workers. As a result, nominal development spurts occurred between 1900 and 1917. The greatest period of improvement, however, began in the second decade of the 20<sup>th</sup> century. As noted during previous survey phases, most of the dwellings were erected about 1910-1915, signifying the substantial rise in the population of the survey area as a suburb of the District of Columbia. Traditionally, the domestic buildings were one-and-a-half-stories or two-stories in height with full-width porches on the facades. Typically, the porches are one story in height and three bays wide, although wrap-around porches were recorded. The rooflines are low-pitched side, front, or multiple gables.

The domestic resources dating from around the turn of the 20<sup>th</sup> century are larger in form than the dwellings erected by the second decade. Typically, the buildings stand two to two-and-a-half stories in height. Many of the structures have irregular plans created by wrap-around porches, rear ells, and projecting front or side bays. Those examples with rectangular plans are notably wide and set on raised foundations, with deep porches that extend the width of the façade. Some of the best-documented examples of this turn-of-the-20<sup>th</sup>-century domestic form include the dwellings at 5151 14<sup>th</sup> Street, North (000-5787), 4809 8<sup>th</sup> Road, North (000-7930), 4611 North Carlin Springs Road (000-7994), and 4806 Wilson Boulevard (000-8073).



Figure 14: House, 4611 North Carlin Springs Road (000-7994)

The two-and-a-half-story dwelling at 4611 North Carlin Springs Road, erected in 1894, is an excellent vernacular interpretation of the domestic forms commonly erected during this period. The rectangular building is two bays wide with a central entry asymmetrically piercing the façade. The steeply pitched side-gable roof has a dormer with coupled windows and an interior brick chimney. The stylistic ornamentation is confined to the one-story full-width front porch with its large square Tuscan posts and half-hipped roof.



Figure 15: House, 4806 Wilson Boulevard (000-8073)

Constructed in 1895, the brick dwelling at 4806 Wilson Boulevard stands two stories in height with a shallow-pitched hipped roof. The square structure, featuring a side-passage plan, measures three bays wide and two bays deep with a one-story wood-frame addition on the rear. A canted three-sided bay that extends the full height of the structure marks the side elevation. The first-story openings are elongated and the second-story openings are standard, each holding 2/2 double-hung wood sash windows with projecting wood sills and segmental-arched soldier lintels. A full-width front porch presented in the Queen Anne dominates the façade. The porch is set on brick piers and has a half-hipped roof supported by fancy turned posts. It is detailed with scrolled brackets and square balusters.

#### World War I to World War II Period (1918-1945)

Between 1918 and 1945, the greatest phase of development began in the survey area. Although the number of single-family dwellings remained relatively constant when compared to previous survey phases, the number of multiple dwellings radically increased. Typically, the domestic buildings of this period are one to two-and-a-half stories in height with one- and three-bay-wide front porches. The plan of the dwellings usually has a central passage and is two rooms deep. Rooflines are overwhelmingly side gable and clad in asphalt shingles. Continuing the architectural styles and plans of the previous period, the domestic buildings of the World War I to World War II period are primarily designed in the Colonial Revival style. The Bungalow/Craftsman form dominated the early part of the period, substituted by 1930 with the rectangular form of

the Colonial Revival style. Further, the Cape Cod and American foursquare were popular building forms in the 1930s and 1940s. Notable examples of the Tudor Revival and Art Deco styles were also recorded.

By the second quarter of the 20<sup>th</sup> century, the traditional domestic form continued to be interpreted for economy and convenience. The resulting bungalow mimicked the plan and massing traditionally associated with the fashionable Queen Anne style; yet, the bungaloid form was invariably one to one-and-a-half stories in height. Overwhelmingly known as a style rather than a form, the bungalow is covered by a low-pitched, intersecting gable roof that encompassed the often wrapping porch. The irregular plan allowed for additional window openings and direct access to the porch from various secondary rooms. The modest arrangement of the wood-frame buildings made them one of the most popular low- to middle-income domestic forms in growing suburban communities across the United States.

Often, in Arlington County, the bungalow form was reduced in scale because of the narrow building lots on which they were construction. The form adapted well, retaining many of its identifying features. This includes a deep porch set within the main roof, dormers with varying window sizes and types, paired and triple window openings, and expansive overhanging eaves. The stylistic ornamentation, albeit vernacular, reflected the Craftsman-style influences with exposed rafter ends and multiple-light upper sash windows. The use of rock-faced concrete blocks in the construction of the foundation, porch supports, and associated outbuildings was common.




Figure 16: House, 1206 North Stafford Street (000-7841)

The need for more economical housing prompted further alteration of the bungalow prototype as the irregular form was reduced to a rectangular box set on a slightly raised foundation. The intersecting and side-gable roofs more commonly associated with the bungalow were lost in favor of the front gable roof. The natural light provided by dormers was substituted by single or paired window openings that pierce the gable end of the façade. In keeping with the fashionable use of concrete blocks, foundations and porch supports were constructed of panel-faced blocks rather than the more expensive rock-faced blocks. The modest dwelling at 1206 North Stafford Street (000-7841) is an excellent example of the bungalow transformation to meet the economical and housing needs of Arlington County in the second quarter of the 20<sup>th</sup> century.

The larger dwellings dating from this period more often illustrated the Colonial Revival style, gaining popularity in suburban neighborhoods after the turn of the 20<sup>th</sup> century. Typically, the houses display a central-passage plan, although a substantial number of side-passage plans were documented. The rectangular buildings commonly measure three to five bays in width with a variety of rooflines, including side gable and gambrel. Drawing from several popular architectural styles of the early part of the 19<sup>th</sup> century, the dwellings exhibit accentuated entry doors, normally decorated with pediments supported by pilasters or slender columns. Dormers range in form from front gable, semi-circular arched, shed, and eyebrow windows. These three- to five-bay-wide dwellings are commonly constructed of wood frame or brick with side-gable roofs clad in asphalt shingles. A minimal number of stone dwellings were also noted in the survey area. These structures presented the same form as their wood-frame and brick counterparts.



Figure 17: House, 616 North Abingdon Street (000-8028)

The increasing need for mass-produced housing at a low cost led to the reinvention of the "Cape Cod" form, popular during the 18<sup>th</sup> century. The form is one to one-and-a-half stories in height with a side-gable roof and a single end chimney. Unlike its ancestor, the 20<sup>th</sup>-century Cape Cod house was pierced with dormers that allowed the upper story to be more fully utilized. The façades were commonly marked with entry porticoes or porches. Rear additions and projecting bays on the façade augmented the Cape Cod. The stylistic detailing of the Cape Cod forms generally followed the Colonial Revival style, although elements characteristic of the Tudor Revival style were noted. The most popular form found throughout the survey area, the Cape Cod buildings are typically three bays wide, two bays deep, and have a central-passage plan. Detailing includes the flat door surrounds with shallow Tuscan pilasters supporting a slightly projecting entablature, a corbeled brick cornice across the facade, and rectangular 6/6 double-hung, wood sash windows with brick sills. Examples include 816 North Wakefield Street (000-7881), 838 North Abingdon Street (000-7940), and 859 North Abingdon Street (000-7947).



Figure 18: House, 816 North Wakefield Street (000-7881)

It was noted throughout the survey area that the modest cost-effective form of the Cape Cod building was often manipulated to present individuality for a specific builder, developer, and/or neighborhood. This is illustrated in the Cape Cod buildings in the 800 block of North Abingdon Street. The box form of the Cape Cod is augmented by a front gable that replaced the smaller dormers, thereby providing more living space on the

second floor of the building. The applied detailing and stylistic interpretation of the buildings varied, further separating the individual dwellings. The house at 862 North Abingdon Street (000-7942), dating from 1940, measures three bays wide and one bay deep on a solid masonry foundation. The one-and-a-half-story structure is faced with uncoursed stone on the façade and stretcher-bond brick on the side and rear elevations. The dominating front gable is finished with rough stucco and half-timbering. It is pierced by a paired diamond-paned casement window with a wide surround detailed with back banding.



Figure 19: House, 862 North Abingdon Street (000-7942)

Another of the building forms of the early 20<sup>th</sup> century noted in the survey area is the American foursquare, which was commonly ornamented with Colonial Revival- and Craftsman-style detailing. The two-story, four-room-per-floor house plan without a hall is a much-used concept that refers to the hall/parlor plan of the 18<sup>th</sup> century. One illustration of the several American foursquares exhibiting architectural detailing fashionable in the early part of the 20<sup>th</sup> century is the house at 4810 9<sup>th</sup> Street, North (000-7953). This imposing freestanding dwelling, constructed in 1900, has the characteristically distinguished two-story height, hipped or pyramidal roof with pronounced eaves and dormers that light an extra half-story, large front porch, and the lack of ornate exterior ornament. The overall shape is a cube, and the main entry opening is located off-center. Other examples of this popular building form are located at 722 North Wakefield Street (000-8008), 4814 Wilson Boulevard (000-8074), 3809 14<sup>th</sup> Street, North (000-8195), and 1221 North Utah Street (000-8317).



Figure 20: House, 4810 9<sup>th</sup> Street, North (000-7953)

Housing demands also prompted the construction of twin dwellings that provided for more than one family within a single structure. It is one of the more popular domestic building forms in Arlington County. The twin dwelling at 4906-4908 22<sup>nd</sup> Street, North (000-8494) is an uncommon example of this form, with its sloped roof and parapet. Reminiscent of the Italianate style in form, the building stands two stories in height on a solid concrete foundation. This wood-frame building, clad now in vinyl siding, has a unifying full-width front porch supported by square posts. The primary façade reads as a single dwelling, pierced on the first story by two single-leaf side-passage entry doors.



Figure 21: Twin Dwelling 4906-4908 22<sup>nd</sup> Street, North (000-8494)

More typically in Arlington County, the twin dwellings reflect the influences of the Colonial Revival style of architecture. This is illustrated on the twin dwellings at 1222-1224 North Lincoln Street (000-8193), 4824-4826 9<sup>th</sup> Street, North (000-7955), 4836-4838 9<sup>th</sup> Street, North (000-7957), 857-859 North Burlington Street (000-7959), 844-846 North Burlington Street (000-7961), 856-858 North Burlington Street (000-7964), and 4815-4817 9<sup>th</sup> Street, North (000-7966).

Commonly, these buildings have side-gabled roofs with shallow boxed cornices and side entries. The form of the front porch and/or cladding materials often suggests the existence of two single-family units within one structure. Similarly, the unification of the twin dwellings to read as a single structure is indicated by the full-width front porch and cladding materials.



Figure 22: Twin Dwelling, 1222-1224 North Lincoln Street (000-8193)

Rowhouses were also becoming a more common building type in Arlington County. Monroe Courts, dating from 1938, is a row of attached dwellings in the 1000 block of North Monroe Street. Like many of the garden apartment complexes of the 1930s and 1940s, Monroe Courts presented attached housing with individualized cladding, roofforms, and dormers. The building maintained a single roof structure that alternated the mansard, front gable, and side gable forms. The entry detailing, all Colonial Revival in style, included semi-circular fanlights, flat lintels, and transoms. Window openings were single, coupled, or tripled, holding either 1/1 or 6/6 double-hung sash. Although not documented as part of this survey, the rowhouses on North 21<sup>st</sup> Road and North Brandywine Street in Glebewood, consisting of seven rows of buildings providing 105 units, are similarly detailed.

The construction of garden apartments in the Washington, D.C. metropolitan area reached a peak in the mid-1930s and early 1940s. In Arlington County, local officials and the federal government wanted to avoid the construction of sub-standard, large-scale developments that would dissolve into slums after the housing emergency eased. Thus, one of the focuses of apartment developments between 1934 and 1954 was the need to construct affordable, attractive and permanent housing. Cost efficiency was continuously emphasized in the construction process, especially for projects backed by the Federal Housing Administration.



Figure 23: Fairfax Drive Apartments, 4801 9<sup>th</sup> Street, North (000-7965)

Many of the residents who relocated to Arlington during this period were employed under the New Deal programs of the 1930s. The number of Arlingtonians continued to grow, with the population reaching 26,615 residents in 1930. This number was nearly doubled ten years later with a total of 57,040 residents in 1940. Of those employed in 1940, more than 40% were involved with the government on a local, state, or federal basis. These workers, who made up the largest group of families and individuals in need of rental housing, spurred the government to become involved in housing developments. "Increased rentals for...apartment units..., coming in the wake of the largest federal payrolls since the World War (I), were the primary reason for the great revival of...building. Thousands of new employees of the New Deal agencies rapidly took up the slack in residential space, causing rentals to increase 25 percent and more."<sup>1</sup> The Federal

<sup>&</sup>lt;sup>1</sup> "D.C. Building Activities Show Boom-Like Gains," *Evening Star*, December 28, 1935.

Housing Administration (FHA), established in 1934, became the primary mortgage insurers for thousands of residential projects, both single-family and multiple dwellings, throughout the country. The FHA's involvement in Arlington County directly impacted a number of large apartment complexes that would be constructed in the county between 1934-1954. Arlington County's location along the banks of the Potomac River across from Washington, D.C. attracted a number of developers with FHA-insured mortgages to construct these large-scale housing projects. Where the FHA was not directly involved, they influenced the designs and layouts of hundreds of complexes and individual apartments being built in Arlington County. The dramatic increase in population during the 1930s and the limited availability of affordable rental housing for the middle-class government worker made the county a prime development area.

The FHA standards addressed seven specific issues: community, neighborhood, site, buildings, dwelling units, services and cost. Regarding the community, FHA required that the area currently support a "number of diverse sources of income for the families to be served and that there exists a need for the type of development contemplated." The FHA also required that the developers give "assurance[s] of continued harmonious land uses; [and] integration of the neighborhood and project." The site was required to be free from adjacent topographic and industrial influences, conform to site characteristics and have a land coverage per acre, "for large-scale projects limited to 20-25%."<sup>2</sup>

The influences of the FHA on the apartment housing in the survey area is illustrated at the Fairfax Drive Apartments, located at 4800 9<sup>th</sup> Street, North (000-7952), 4801 9<sup>th</sup> Street, North (000-7965), 4842 Fairfax Drive (000-7975), 4832 Fairfax Drive (000-7976), and 4800 Fairfax Drive (000-7978). Dating from 1944, the five-building complex contains forty (40) one-bedroom units.

<sup>&</sup>lt;sup>2</sup> "Multiple Housing Under FHA: Government Housing Standards," *The Architectural Record*, Volume 84, Number 3, September 1938, p. 97.

#### The New Dominion Period (1946-present)

In keeping with their historic counterparts, many of the dwellings erected during this modern period embodied the styles, materials, and forms traditionally utilized in Arlington County. One modern plan that emerged was the ranch dwelling. This one-story structure, often constructed of metal or wood frame with brick cladding, is generally rectangular in form with a projecting bay or front gable. The gable or hipped roofs have shallow pitches counterbalanced by the front gable of the projecting bay. The entries are traditionally set off-center, and recessed within the wall plane. There is no symmetry as a variety of window openings are utilized, each opening suggesting the use of the interior space it illuminates. For example, the larger picture windows light the living room and the standard double-hung windows provide a more reduced amount of natural light to the bedrooms. The building at 800 North Woodrow Street (000-7896) is an example of the houses constructed on many of the unimproved lots during the mid- to late 20<sup>th</sup> century.



Figure 24: House, 800 North Woodrow Street (000-7896)

#### **Domestic Outbuildings**

Typically, domestic resources constructed in Arlington County had associated outbuildings, particularly garages and sheds. These structures were commonly built of wood frame or brick, depending on the construction material of the main dwelling. The most significant number of outbuildings were constructed during the World War I to World War II period, usually simultaneous with the original construction period of the main dwelling.




Figure 25: Garage, 1158 North Columbus Street (000-8658)

In an attempt to attract upper-middle-income residents, many of the dwellings were constructed with the associated garage as part of the main block. Many of the dwellings from the second quarter of the 20<sup>th</sup> century present a rectangular three- to five-bay-wide plan augmented by a one-story side wing that houses the automobile. As the dependence on the automobile increased, the garage became an essential part of the dwelling. This is illustrated at 814 North Abingdon Street (000-7819), 4704 8<sup>th</sup> Road, North (000-7919), and 4710 8<sup>th</sup> Road, North (000-7920).



Figure 26: House, 4704 8<sup>th</sup> Road, North (000-7919)

The second most common outbuilding identified was the shed, which is actually a catchall term often applied to any storage or unidentified structure. The form is typically one-story and is constructed of wood frame or prefabricated metal. Other notable outbuildings include carports, barbecues, playhouses, pools/pool houses, and guesthouses.

#### **THEME: EDUCATION RESOURCE TYPES: Schools**

As similarly noted in the previous survey phases, few properties associated with education have been identified countywide. Although numerous education-related facilities were located within the survey boundaries, the majority of these resources have not yet reached the fifty-year age requirement, and therefore were not included in the reconnaissance survey.

The Phase VI survey effort recorded historic schools, including Arlington Science Focus School at 1501 North Lincoln Street (000-8196) and Washington and Lee High School at 1300 North Quincy Street (000-8243).



Figure 27: Arlington Science Focus School, 1501 North Lincoln Street (000-8196)

Arlington Science Focus School, educating kindergarten through fifth-grade students, is located in the former Thomas Page Elementary School, constructed circa 1950. The Arlington Science Focus School is designed to develop extensive understanding of science content and processes through inquiry-based learning.

The cornerstone, which contained a list of the faculty members, of Washington and Lee High School was laid in the fall of 1924. The building was built on the site of a 19<sup>th</sup>-century silkworm farm. The modern school, which opened on October 6, 1925 to approximately 600 students, contained eighteen classrooms, two laboratories, a

gymnasium, a cafeteria, an auditorium, a library, and a separate shop building. It was the first junior high school in the state of Virginia and the first to have free textbooks. The first addition and improvements to the school were undertaken in 1932, to meet the growing student population from junior to high school (2,089 students). This work included forty-one (41) additional classrooms, new offices, and another gym. In 1938, with Public Works Administration (WPA) funds, another addition was completed. A new wing and a large library with Palladian windows and two reading rooms were built in 1942. The rifle range was also constructed in the shop area. With the construction of additional schools, the junior high school was moved and in 1949, Washington and Lee officially became a high school. In 1962, new auxiliary gyms were opened, and the science wing was expanded 1964 and 1969. In 1970, a new two-story library was constructed. The swimming pool was added in 1973. The main section of Washington and Lee High School (built in 1924) was torn down amid much opposition in 1976. A smaller, less stately building was built in its place. An open-space instructional environment was included in the new design with classrooms organized by department.

### **THEME: FUNERARY RESOURCE TYPES: Cemeteries and Funeral Homes**

Three cemeteries were documented as part of the Phase VI survey, located at Mount Olivet Methodist Church at 1500 North Glebe Road (000-8553), Calloway United Methodist Church at 5000 Lee Highway (000-8509), and Mount Salvation Baptist Church at 1961 North Culpeper Street (000-8469).

Mount Olivet Methodist Church cemetery dates from the 1880s, with approximately two hundred marked graves. Surrounded by a fence, the cemetery is located to the west of the church with the markers laid out in linear rows. Birch, Veitch, Dye, and Shellhorn are some the family names represented in the cemetery. Several of the family plots are surrounded by low stone walls. The oldest marker is for Thomas Fawcett, a child who was born and died on March 1, 1884. Among those buried in the Mount Olivet cemetery is Sue Landon Vaughan, one of the founders of Decoration Day (now Memorial Day). In Mississippi during April 1865, she began the practice of decorating the graves of Civil War dead, both Confederate and Union.

Calloway United Methodist Church cemetery, dating from 1915, contains approximately thirty-one (31) marked graves. The cemetery, which is not enclosed, is linear in design, located to the west of the church with the markers facing east. The oldest stone in the cemetery belongs to Etumetra Caphard, born March 3, 1906 and died October 10, 1915. Other burials include Lucinda Jefferson (died June 14, 1924), Eliza Picks (1865-1925), Ferguson Ruthe (1903-1920), and Charlotte A. Chinn (1954-1921). The most recent interment occurred in 1959.

Mount Salvation Baptist Church contains approximately one hundred (100) marked and unmarked graves. The linear-designed cemetery is located to the east of the church with the markers facing eastward. The earliest marker is that of Richard E. Mooney (1872-

1936) and the most recent interment occurred in 1971. The markers vary in material and shape, including granite, marble, limestone, and metal headstones, ground markers, crosses, tablets, and footers.

Arlington Funeral Home, dating from about 1945, is located at 3901 Fairfax Drive (000-7836). The purpose-built funeral home draws from the Classical and Colonial Revival styles of architecture, displaying an elliptical portico with Tuscan columns and pilasters. The building, constructed of brick laid in six-course Flemish bond, is detailed with brick quoins, a limestone cornice, and 8/12 double-hung sash windows with jack-arched lintels.



Figure 28: Mount Salvation Baptist Church, 1961 North Culpeper Street (000-8469)



Figure 29: Arlington Funeral Home, at 3901 Fairfax Drive (000-7836)

#### **THEME: RELIGION RESOURCE TYPES: Places of Worship**

Denominations recorded include three Methodist churches and a modern Baptist church. The history of these properties, although not reflected in the current church buildings, dates from the latter part of the 19<sup>th</sup> century and the early part of the 20<sup>th</sup> century, reflecting the growth of the residential neighborhoods making up the survey area.

Mount Olivet Methodist Church at 1500 North Glebe Road (000-8553) is Arlington's oldest church site in continuous use. Land for a Methodist Protestant Meeting House was conveyed in 1855 by William and Ann Marcey and John B. and Cornetia Brown, for whom Brown's Bend Road (now 16th Street, North) was named. The first church was completed in 1860. During the Civil War, Union troops used the church as a hospital and subsequently destroyed it. The present structure, erected in 1948-1949, is the fourth church on the site.

Calloway United Methodist Church at 5000 Lee Highway (000-8509) is a two-story masonry structure dating from 1904. A two-story bell tower that serves as the primary entry into the church augments the cross-gabled roof. Lancet-arched stained glass windows illuminate the open nave. The granite cornerstone, documenting the history of the congregation, records the building as the Methodist Episcopal Church in 1904 when constructed, renamed the Methodist Church in 1940, and renamed the Calloway United Methodist Church in 1979.

Central United Methodist Church at 4201 North Fairfax Drive (000-7838) began with the meeting of a few people in 1909. The growing congregation, organized May 14, 1911, had a yellow-brick church constructed with plans immediately undertaken to purchase more land and erect a larger church. The Ladies Aid and J. W. Myers raised the necessary funding. The cornerstone was laid on November 8, 1923. The first service was held in the basement March 10, 1924 and the sanctuary was completed with the dedication service Thanksgiving Day, 1925. The parsonage on North Vermont Street was purchased in 1927 soon after the arrival of Reverend E. S. Sheppe, Jr.

Construction of the education building began on August 9, 1945, and the commemoration service was held February 23, 1947. The parsonage on Evergreen Street was purchased and the old parsonage sold to Jack Parker in 1953. In August 1955, the education building was expanded and a new youth center completed. A church library was started in 1957 and the beautiful chapel was completely furnished with altar, electric organ, and pews in 1958.

In 1962 the sanctuary and social hall were refurbished for about \$160,000 and a new steeple was added by D.A. Foster. The Arlington Historical Society placed a historical marker on the church site in 1969. A chair lift to accommodate the disabled was installed in 1971 and a history room was established on the first floor of the education building on November 23, 1975. A gymnasium was added to the youth center in 1980, and a lighted bulletin board was erected in front of the church in June 1981 and dedicated to the memory of Warren A. Hitt. A room on the third floor of the education building was designated for use by the choir in 1983. The elevator was installed in 1997, making the church accessible to all.<sup>3</sup>




Figure 30: Central United Methodist Church, 4201 North Fairfax Drive (000-7838)

Mount Salvation Baptist Church at 1961 North Culpeper Street (000-8469) is a nonhistoric church dating from circa 1980. The one-and-a-half-story church is constructed of brick, laid in stretcher bond. It is set on a solid poured concrete foundation with fixed metal one-light stained glass windows. A brick parapet wall accents the flat roof.

<sup>&</sup>lt;sup>3</sup> Based on "History and Pictorial Remembrances" by Bill Cleveland, which was developed for the church on the occasion of its 75th anniversary in May 1986.

## **THEME: SOCIAL RESOURCE TYPES: Meeting Halls**

The American Legion Post 139 at 3445 Washington Boulevard (000-8362) was constructed in 1952. The first application for a temporary charter was signed at the drug store in Ballston in August 1921. It was approved with the following names: O. H. Beasley, Dr. J. A. Boston, J. L. Crupper, Jr., J. P. Devine, R. S. Gardner, A. K. Gilman, Dr. S. T. Noland, A. 13. Prosise, W. E. Payne, F. M. Sherwood, S. T. Swecker, S. F. Thomson, E. M. Tyler, Dr. J. H. Walton, J. H. Warner, W. W. Woodruff, Dr. W. C. Welburn. The first official meeting was held September 28, 1921 at the Ballston Schoolhouse.



Figure 31: American Legion Post 139, 3445 Washington Boulevard (000-8362)

The two-story building, largely devoid of windows, is clad in a brick veneer on a solid stretcher-bond brick foundation. The façade fenestration is comprised of six metal three-light casement windows and three one-light fixed plate glass windows. The entry door, sheltered by a one-story porch supported by metal posts, is a two-leaf metal/plate glass door. Influenced by the modern movement, the vernacular building is further defined by the quoin-like corner brick and grates over the basement window.

## **RESEARCH DESIGN**

## **Objectives**

The goal of the multi-phase project was to gather and evaluate information about the historic properties and their resources within Neighborhood Service Areas A, B, C, and D in an effort to more fully comprehend and support their contribution to the County's heritage. Particular emphasis was placed on those properties located within the defined Rosslyn-Ballston Corridor, a three-mile-long transportation route located along Wilson Boulevard between the Potomac River and Glebe Road. The project was intended to: 1) synthesize and complete documentation of previously identified historic properties into a computerized database format; 2) collect additional information and survey previously unidentified or unevaluated historic properties and potential historic districts; and 3) heighten public awareness about historic resources in Arlington County to encourage citizen appreciation of their history.

### Scope of Work

The project was organized into basic tasks:

- 1) the survey and documentation to the reconnaissance level of approximately 1,000 historic resources in Neighborhood Service Areas A, B, C, and D, with emphasis placed on those properties within the Rosslyn-Ballston Corridor. Phase I included the identification and survey of 761 resources within Neighborhood Service Area H and the Target Areas of Arna Valley, Nauck, and Columbia Heights West. Phase II completed the survey of 1015 resources in Neighborhood Service Areas H and G, Glen Carlyn, and a portion of the Barcroft neighborhood community. Phase III comprehensively documented 776 resources in Neighborhood Service Areas D and F, as well as North Highlands in Service Area E, all to the 1936 date of construction as based on historic maps and on-site survey. Phase IV, identifying 805 properties, began the study of the Rosslyn-Ballston Corridor at the eastern end of this major transportation corridor. Phase V continued the survey efforts of Phase IV, focusing on the documentation of 809 properties at the western end of the Rosslyn-Ballston corridor; and
- 2) the identification of potential historic districts and individual properties eligible for listing on the Virginia Landmarks Register and the National Register of Historic Places.

### Methodology

### Approach

E.H.T. Traceries approached this project as a coordinated effort of experienced professional architectural historians working with the Department of Community Planning, Housing and Development and the Virginia Department of Historic Resources (VDHR) in an effort to produce a cost effective survey that would meet VDHR's high standards, as well as provide necessary information to Arlington County.

This was accomplished by working closely with Arlington County and its representatives to identify important architectural resources; by taking full advantage of the Data Sharing Software (DSS) database to document and analyze historic properties; by understanding the history and geography to insure that selected cultural resources accurately illustrate the County's historic context through the best-preserved and least-altered examples as subsumed under VDHR's eighteen historic context themes; by utilizing years of sound survey experience to ensure an efficient effort; by employing a management methodology that is designed to result in an on-time performance; and by maximizing the potential of an experienced staff.

To achieve the desired products, E.H.T. Traceries organized a team with the credentials, skills, and successful experience to do the work. The team was composed of five members: a Project Director/Senior Architectural Historian and five Architectural Historian/Surveyors. The Project Director/Senior Architectural Historian managed the administration of the survey project, directed the tasks and was responsible for preparing the Final Survey Report. She also functioned as the primary architectural historian, working with the team to evaluate the resources based on the historic context prepared in Phase I. Additionally, the Senior Architectural Historian/Surveyors managed the information on previously recorded resources – synthesizing, consolidating, undertaking data entry, locating the properties and resources, and updating records as appropriate. They worked together in the field, surveying and documenting resources that met the survey criteria.

Basic to the methodology was the determination of criteria for selecting properties to be surveyed using VDHR standards, historic themes, and requirements. This was a team effort that allowed on-site decision-making. A system was established to select properties for survey by synthesizing the VDHR standards, the eighteen VDHR historic context themes, the basic historic context outline, and VDHR contractual requirements. Next, a plan was developed for managing the information on the previously recorded properties, for updating records as necessary, and for identifying and surveying 1,000 new resources for survey at the reconnaissance level.

The recordation of the properties to VDHR standards ensured the successful completion of the contract. Implementing the Survey Design, 1,010 resources were surveyed to a reconnaissance level by E.H.T. Traceries. All previously recorded properties were located

and information brought up to a standard equal to that employed for the newly identified resources.

Each reconnaissance level survey form recorded a single property, including its primary and secondary resources. Each completed form for resources that contained a contributing primary resource included a detailed physical description of that primary resource as well as a brief description of the secondary resources on the property. It also included a brief evaluation of the property as an entity, placing it in its local historical and architectural context. Labeled, black-and-white photographs that document the resource accompanied all forms. The photographic documentation included a range of two to five views, with an average of three views of the primary resource and a minimum of one photograph per contributing secondary resource or group of secondary resources if located close together. The photographs sufficiently illustrate the architectural character of the primary resource: at least one photograph was taken at close range. A simple site plan sketch of the property indicating the relationship between primary and secondary resources was completed for each surveyed property. The site plans were prepared neatly in pencil on graph paper. The site plan sketch included the main road and any significant natural features. Copies of the relevant sections of USGS Quadrangle maps and county base maps were submitted with each group of forms as required.

Representative examples of cultural resources over fifty years old were selected for recordation using our understanding of the history of Arlington County and related architecture. With assistance from the VDHR staff and the Department of Community Planning, Housing and Development of Arlington County, survey priorities were established. Preference was given to those properties within the Rosslyn-Ballston Corridor of Neighborhood Service Areas C and D, proceeding northward to Service Areas A and B. Efforts were made to identify the best-preserved and least-altered examples of various resource types subsumed under the eighteen VDHR historic themes. Special attention was paid to early outbuildings and structures, significant buildings in poor condition or threatened by imminent destruction, resources related to ethnic minority cultures, pre-1860 resources, including outbuildings and farm structures, previously surveyed properties that warranted updated or additional information, and significant buildings that may be affected by transportation network improvements (i.e. road or railroad construction). At the request of Arlington County, all properties with primary resources erected prior to 1954 within the Rosslyn-Ballston Corridor were surveyed. Properties constructed prior to 1936 were recorded in Service Areas A and B.

#### Work Plan

Implementation of the proposed work was based on an incremental process as outlined in the following seven task descriptions.

TASK 1:	Project Organization and Management
TASK 2:	Survey Design (including Initial Public Presentation)
TASK 3:	Survey
TASK 4:	DSS
TASK 5:	Evaluation of Properties
TASK 6:	Architectural Survey Report
TASK 7:	Project Completion

## TASK 1:PROJECT ORGANIZATION AND MANAGEMENT

Project organization consisted of the establishment of a work schedule, coordination of the team members and the County staff, establishment of work assignments, arrangement for the necessary materials to undertake the work tasks, and maintenance of the project schedule.

The project manager, largely responsible for organization and management, functioned as liaison between Arlington County, the Department of Historic Resources, and the project team. Activities included regular monitoring of the project's progress, preparation of the monthly progress reports, problem-solving in conjunction with VDHR and project staff, and attendance at required progress meetings with the County and VDHR representatives.

The project was managed through a system of task-oriented hierarchy. Incremental monitoring was combined with milestone review indicated as "results" for each task listed in the work plan. The monthly progress reports recorded milestone completion for VDHR review.

## TASK 2:SURVEY DESIGN

Prior to beginning fieldwork, all existing materials relevant to Arlington County contained within the VDHR archives were reviewed. Materials contained within the County's collection at the Historical Society, the Library of Congress, the Virginia Room at the Arlington County Library and archives at other repositories in the county, as well as state and federal archives, were reviewed.

Arlington County planning staff was consulted regarding any newly proposed development projects that may affect the future of the survey areas' historic resources. Documents, including the local comprehensive plan, Virginia Department of Transportation Six-Year Plan, and public utility plans, were reviewed.

In preparation for field work, the reviewed materials, maps and previous survey route were studied to determine the best approach for covering as much of the survey area as possible.

As in all phases, properties were selected based on the Survey Criteria as stated in the RFP Section III. STATEMENT OF NEED; C. SURVEY CRITERIA. This information was discussed and the potential course of action prepared for the County staff's review and approval. The survey design was revised and up-dated as necessary during the course of the on-site and archival efforts.

During this phase, a public meeting was held to explain the survey effort to interested Arlington County officials, members of local historical associations, residents and owners. A general presentation introduced the survey team, explained the survey effort and its history, addressed County and VDHR preservation goals, and presented the survey design. Attendees were asked to provide information that might aid the effort. The presentation included slides that illustrated the accomplishments of the Phase VI survey effort and discussed the anticipation for Phase VII activities, the VDHR survey process, and the survey's potential for protecting Arlington County's historic architectural resources.

## TASK 3:SURVEY

Upon completion of a survey schedule, the surveyors began the on-site survey work, following assigned routes. All work followed VDHR standards and properties selected during the on-site survey met the published Survey Criteria. Selected properties were documented to the reconnaissance level as appropriate, including site plans and photographs of the exterior and interior where appropriate (and possible). Color slides were taken as appropriate throughout the survey effort. The photographs taken on-site were developed as the survey progressed. As the 3-1/2" by 5" black-and-white photographs were processed, labeling in pencil was conducted. Negative lists, negatives and color slides were also labeled to VDHR standards. All information collected during this task was filed into property file folders.

Concurrent with the on-site survey, archival sources were researched at the local, state, and federal level, including primary and secondary sources. The bibliography developed in Phase I, and augmented in the subsequent phases, was expanded to include the additional sources. As information was gathered, it was synthesized with individual property survey files.

## TASK 4: DSS

Information collected and recorded during the on-site field survey was entered into the Virginia Department of Historic Resources-Data Sharing Software database (VDHR-DSS). Data on each property surveyed was recorded as a single DSS record, as required by the VDHR survey program. At appropriate intervals throughout the project, each DSS property record was reviewed for accuracy and consistency. Upon review of the database and following corrections, frequency reports and tabular reports were generated. These reports provided organized data for analysis and incorporation into the Architectural Survey Report.

Various computer reports were generated for this project including:

- Arlington County Survey: Inventory of All Properties by VDHR ID Number
- Arlington County Survey: Inventory of All Properties by Name

VDHR-DSS was an important component of the survey, and will be a useful planning tool for Arlington County. The information in the database can be updated as needed and used to generate a variety of reports beyond those prepared for this study.

# TASK 5:EVALUATION OF PROPERTIES

Reports generated by DSS were analyzed and properties considered potentially eligible as individual landmarks and as historic districts for listing on the Virginia Landmarks Register and the National Register of Historic Places were evaluated within the context of the survey database, historic themes and historic context.

# TASK 6:ARCHITECTURAL SURVEY REPORT

On-site and archival findings were assembled and synthesized in preparation for review prior to drafting the final report. One set of VDHR survey file envelopes were labeled for VDHR; one set of manila file folders for the County. The appropriate documentation, labeled photographs and negatives, and site plans were placed in the appropriate envelope or file. USGS Quadrangle Maps and County Base Maps were marked to indicate the surveyed properties for both VDHR and the county. All envelopes/files were checked for completion.

The Architectural Survey Report was prepared in conformance with the VDHR Guidelines for survey reports. Historic properties associated with the relevant themes were discussed in the historic context narratives. Illustrations, including photographs, drawings, maps, tables, charts, and other graphics were prepared. The draft document was distributed to the County and VDHR.

## TASK 7:**PROJECT COMPLETION**

All required products were prepared for the County and VDHR. The DSS documentation was submitted to VDHR. Two diskettes holding a copy of the text of the Architectural Survey Report in Word 7.0 were prepared. Two original unbound and ten (10) bound copies of the Architectural Survey Report were prepared. Two sets of hard-copy survey forms, photographs, maps, and other materials were made ready for submission. One set of negatives was prepared for VDHR. All products were submitted to the appropriate body.

At the completion of the survey, a final presentation was made to a selected official body in the County. This presentation summarized the findings and responded to questions and issues.

# **SURVEY FINDINGS**

### ARLINGTON COUNTY DATABASE HOLDINGS

The survey and documentation of properties in Arlington County was completed to the approved standards of the Virginia Department of Historic Resources. The results of the survey project are as follows:

**One Thousand Ten (1,010) properties were recorded to the Reconnaissance Level.** Each Reconnaissance Level Survey Form recorded a single property, including primary and secondary resources.

One Thousand Ten (1,010) properties were evaluated as historic or significant to the historic context of Arlington County and fully surveyed to the reconnaissance level. Each form provides a detailed physical description of the primary resource as well as a brief description of the secondary resources on the property. It includes a brief evaluation of the property, placing it in its local historical and architectural context. Labeled, black-and-white photographs that adequately document the property's resources accompany each form. Adequate photographic documentation includes several views of the primary resource and a minimum of one photograph per historic secondary resource or group of secondary resources if they are located close together. Photographs illustrate the architectural character of the resource, with at least one photograph taken at close range. A simple site plan sketch of the property indicating the relationship between primary and secondary resources is included for each surveyed property. The site plan sketch indicates the main road and any significant natural features such as creeks and rivers. A copy of the relevant section of the county base map is filed with each form. The survey area was marked in pencil on a USGS map.

#### ANALYSIS OF SURVEY FINDINGS

The VDHR-Data Sharing Software (VDHR-DSS) is an on-line system developed to meet VDHR's computer needs and desires. Survey documentation prepared as part of Phase I through V were entered into VDHR-Integrated Preservation Software (VDHR-IPS), a system developed by the National Park Service and customized to best serve VDHR. All records entered into IPS have been converted into DSS by VDHR and are now available on-line. The Phase VI database included a total of 1,010. With the completion of the data-entry in Phase VI and the conversion of the previously entered IPS records, the master DSS database for Arlington County contains 5,584 properties.

DHR Id #	Resource Name	Historic Context
000-5787	House, 5151 14th Street North	Domestic
000-7823	House, 4017 11th Street North	Domestic
		Architecture/Community Planning
000-7824	House, 4011 11th Street North	Domestic
		Architecture/Community Planning
000-7825	Apartments, 1123-1125 Randolph Street, North	Domestic
		Architecture/Community Planning
000-7826	Multiple Dwelling, 4030 Washington Boulevard	Domestic
		Architecture/Community Planning
000-7827	Tax Matters Associates	Commerce/Trade
000-7828	House, 1002 Monroe Street, North	Domestic
		Architecture/Community Planning
000-7829	House, 1003 Nelson Street, North	Domestic
		Architecture/Community Planning
000-7830	Commercial Building, 1019 Nelson Street, North	Domestic
		Architecture/Community Planning
000-7831	Rowhouses, 1041-1057 Nelson Street, North	Domestic
		Architecture/Community Planning
000-7832	Rowhouses, 1036-1062 Monroe Street, North	Domestic
		Architecture/Community Planning
000-7833	Rowhouses, 1061-1067 Nelson Street, North	Domestic
		Architecture/Community Planning
000-7834	Rowhouses, 1033-1055 Monroe Street, North	Domestic
		Architecture/Community Planning
000-7835	Service Station, 3444 Washington Boulevard	Commerce/Trade
000-7836	Funeral Home, 3901 Fairfax Drive	Commerce/Trade
000-7837	House, 1016 Randolph Street, North	Domestic
		Architecture/Community Planning
000-7838	Church, 4201 Fairfax Drive, North	Religion
000-7839	House, 1021 Stafford Street, North	Domestic
		Architecture/Community Planning
000-7840	Multiple Dwelling, 1032 Stafford Street, North	Domestic
000-7841	House, 1206 Stafford Street, North	Domestic
000-7842	House, 1205 Stuart Street, North	Domestic
000-7843	House, 1209 Stuart Street, North	Domestic
000-7844	House, 1210 Stuart Street, North	Domestic
000-7845	House, 1206 Stuart Street, North	Domestic
000-7846	Multiple Dwelling, 1200 Stuart Street, North	Domestic
000-7847	Multiple Dwelling, 1201 Taylor Street, North	Domestic
000-7848	House, 1207 Taylor Street, North	Domestic
000-7849	House, 1211 Taylor Street, North	Domestic
000-7850	House, 4210 Washington Boulevard	Domestic
000-7850	House, 1141 Stuart Street, North	Domestic
000-7852	House, 1137 Stuart Street, North	Domestic

Inventory of all properties, showing Historic Context, sorted by VDHR ID number		
DHR Id #	Resource Name	Historic Context
00-7853	Duplex, 1133 Stuart Street, North	Domestic
00-7854	House, 1106 Stuart Street, North	Domestic
00-7855	House, 1110 Stuart Street, North	Domestic
00-7856	House, 1114 Stuart Street, North	Domestic
00-7857	House, 1118 Stuart Street, North	Domestic
000-7858	House, 1120 Stuart Street, North	Domestic
00-7859	House, 1124 Stuart Street, North	Domestic
00-7860	Multiple Dwelling, 1128 Stuart Street, North	Domestic
00-7861	House, 1132 Stuart Street, North	Domestic
000-7862	House, 1138 Stuart Street, North	Domestic
00-7863	Commercial Building and Dwelling, 1142-1144 Stuart Street, North	Commerce/Trade
		Domestic
000-7864	Commercial Building, 4332 Washington Boulevard	Commerce/Trade
000-7865	House, 1101 Taylor Street, North	Domestic
00-7866	House, 1129 Utah Street, North	Domestic
00-7867	House, 1109 Utah Street, North	Domestic
00-7868	House, 1101 Utah Street, North	Domestic
000-7869	House, 1142 Utah Street, North	Domestic
00-7809	House, 1142 Utah Street, North	Domestic
00-7870		
00-7871	House, 1131 Vermont Street, North	Domestic
	House, 1184 Vermont Street, North	Domestic
000-7873	Service Station, 4530 Glebe Road, North	Commerce/Trade
000-7874	Commercial Building, 1105 Glebe Road, North	Commerce/Trade
		Domestic
000-7875	House, 823 Wakefield Street, North	Domestic
000-7876	House, 836 Wakefield Street, North	Domestic
000-7877	House, 832 Wakefield Street, North	Domestic
000-7878	House, 828 Wakefield Street, North	Domestic
000-7879	House, 824 Wakefield Street, North	Domestic
000-7880	House, 820 Wakefield Street, North	Domestic
00-7881	House, 816 Wakefield Street, North	Domestic
000-7882	Multiple Dwelling, 4525-4527 Wilson Boulevard	Domestic
00-7883	Multiple Dwelling, 815 Woodrow Street, North	Domestic
00-7884	House, 817 Woodrow Street, North	Domestic
00-7885	House, 823 Woodrow Street, North	Domestic
00-7886	House, 827 Woodrow Street, North	Domestic
00-7887	House, 835 Woodrow Street, North	Domestic
00-7888	House, 839 Woodrow Street, North	Domestic
00-7889	House, 838 Woodrow Street, North	Domestic
00-7890	House, 834 Woodrow Street, North	Domestic
00-7891	House, 830 Woodrow Street, North	Domestic
00-7892	House, 826 Woodrow Street, North	Domestic
00-7893	House, 822 Woodrow Street, North	Domestic
00-7894	House, 818 Woodrow Street, North	Domestic
000-7895	House, 814 Woodrow Street, North	Domestic

Inventory of all properties, showing Historic Context, sorted by VDHR ID number		
DHR Id #	Resource Name	Historic Context
000-7896	House, 800 Woodrow Street, North	Domestic
000-7897	House, 4607 Wilson Boulevard	Domestic
000-7898	House, 4611 Wilson Boulevard	Domestic
000-7899	Restaurant, 4617 Wilson Boulevard	Commerce/Trade
000-7900	House, 4625 Wilson Boulevard	Domestic
000-7901	House, 809 Abingdon Street, North	Domestic
000-7902	House, 815 Abingdon Street, North	Domestic
000-7903	House, 817 Abingdon Street, North	Domestic
000-7904	House, 821 Abingdon Street, North	Domestic
000-7905	House, 825 Abingdon Street, North	Domestic
000-7906	House, 829 Abingdon Street, North	Domestic
000-7907	House, 839 Abingdon Street, North	Domestic
000-7908	House, 843 Abingdon Street, North	Domestic
000-7909	House, 847 Abingdon Street, North	Domestic
000-7910	House, 851 North Abingdon Street	Domestic
000-7911	House, 846 Abingdon Street, North	Domestic
000-7912	House, 842 Abingdon Street, North	Domestic
000-7913	House, 838 North Abingdon Street	Domestic
000-7913	House, 834 Abingdon Street, North	Domestic
000-7915	House, 830 Abingdon Street, North	Domestic
000-7916	House, 824 Abingdon Street, North	Domestic
000-7917	House, 810 Abingdon Street, North	Domestic
000-7918	House, 814 Abingdon Street, North	Domestic
000-7919	House, 4704 8th Road North	Domestic
000-7919	House, 4710 8th Road North	Domestic
000-7920	House, 4714 8th Road North	Domestic
000-7921	House, 815 Buchanan Street, North	Domestic
000-7922	House, 4721 Wilson Boulevard	Domestic
000-7923	House, 4721 Wilson Boulevard House, 4719 Wilson Boulevard	Domestic
000-7925	House, 4709 Wilson Boulevard	Domestic Domestic
000-7926	House, 4703 Wilson Boulevard	
000-7927	House, 4743 Wilson Boulevard	Domestic
000-7928	House, 4741 Wilson Boulevard	Domestic
000-7929	House, 4737 Wilson Boulevard	Domestic
000-7930	House, 4809 8th Road North	Domestic
000-7931	House, 4805 8th Road North	Domestic
000-7932	House, 800 Buchanan Street, North	Domestic
000-7933	House, 816 Buchanan Street, North	Domestic
000-7934	House, 822 Buchanan Street, North	Domestic
000-7935	House, 829 Buchanan Street, North	Domestic
000-7936	House, 835 Buchanan Street, North	Domestic
000-7937	House, 839 Buchanan Street, North	Domestic
000-7938	House, 843 Buchanan Street, North	Domestic
000-7939	House, 878 Abingdon Street, North	Domestic
000-7940	House, 870 Abingdon Street, North	Domestic

Inventory of all properties, showing Historic Context, sorted by VDHR ID number		
DHR Id #	Resource Name	Historic Context
000-7941	House, 866 Abingdon Street, North	Domestic
000-7942	House, 862 Abingdon Street, North	Domestic
000-7943	House, 858 Abingdon Street, North	Domestic
000-7944	House, 854 Abingdon Street, North	Domestic
000-7945	House, 850 Abingdon Street, North	Domestic
000-7946	House, 855 Abingdon Street, North	Domestic
000-7947	House, 859 Abingdon Street, North	Domestic
000-7948	House, 863 Abingdon Street, North	Domestic
000-7949	House, 867 Abingdon Street, North	Domestic
000-7950	House, 871 Abingdon Street, North	Domestic
000-7951	House, 877 Abingdon Street, North	Domestic
000-7952	Apartment Building, 4800 9th Street North	Domestic
000-7953	House, 4810 9th Street North	Domestic
000-7954	House, 4820 9th Street North	Domestic
000-7955	Twin Dwelling, 4824-4826 9th Street North	Domestic
000-7956	House, 4830 9th Street North	Domestic
000-7957	Twin Dwelling. 4836-4838 9th Street North	Domestic
000-7958	House, 4810A Burlington Street, North	Domestic
000-7958	Twin Dwelling, 857-859 North Burlington Street	Domestic
000-7939	Twin Dwelling, 853-855 North Burlington Street	Domestic
000-7961	Twin Dwelling, 844-846 North Burlington Street	Domestic
000-7962	Twin Dwelling, 848-850 North Burlington Street	Domestic
000-7963	Twin Dwelling, 852-854 North Burlington Street	Domestic
000-7964	Twin Dwelling, 856-858 North Burlington Street	Domestic
000-7965	Multiple Dwelling, 4801 9th Street North	Domestic
000-7966	Twin Dwelling, 4815-4817 9th Street North	Domestic
000-7967	Twin Dwelling, 4819-4821 9th Street North	Domestic
000-7968	Twin Dwelling, 4823-4825 9th Street North	Domestic
000-7969	Twin Dwelling, 4827-4829 9th Street North	Domestic
000-7970	Twin Dwelling, 4831-4833 9th Street North	Domestic
000-7971	Twin Dwelling, 4835-4837 9th Street North	Domestic
000-7972	Twin Dwelling, 4839-4841 9th Street North	Domestic
000-7973	Twin Dwelling, 4843-4845 9th Street North	Domestic
000-7974	Twin Dwelling, 4847-4849 9th Street North	Domestic
000-7975	Multiple Dwelling, 4842 Fairfax Drive	Domestic
000-7976	Multiple Dwelling, Fairfax Drive Apartments, 4832 Fairfax Drive	Domestic
000-7977	Multiple Dwelling, Fairfax Drive Apartments, 4822 Fairfax Drive	Domestic
000-7978	Multiple Dwelling, 4800 Fairfax Drive	Domestic
000-7979	House, 4846 North 9th Street	Domestic
000-7980	Multiple Dwelling, 4840-4842 North 9th Street	Domestic
000-7981	Single Dwelling, 715 North Wakefield Street	Domestic
000-7982	Single Dwelling, 709 North Wakefield Street	Domestic
000-7983	Single Dwelling, 705 North Wakefield Street	Domestic
000-7984	Single Dwelling, 703 North Wakefield Street	Domestic
000-7985	Single Dwelling, 4515 North 7th Street	Domestic

Inventory of all properties, showing Historic Context, sorted by VDHR ID number		
DHR Id #	Resource Name	Historic Context
000-7986	Single Dwelling, 4516 North 7th Street	Domestic
000-7987	Single Dwelling, 4512 North 7th Street	Domestic
000-7988	Single Dwelling, 4508 North 7th Street	Domestic
000-7989	Single Dwelling, 4502 North 7th Street	Domestic
000-7990	Single Dwelling, 613 North Wakefield Street	Domestic
000-7991	House, 609 Wakefield Street, North	Domestic
000-7992	House, 605 Wakefield Street, North	Domestic
000-7993	House, 601 Wakefield Street, North	Domestic
000-7994	House, 4611 Carlin Springs Road, North	Domestic
000-7995	House, 4607 Carlin Springs Road, North	Domestic
000-7996	House, 4603 Carlin Springs Road, North	Domestic
000-7997	House, 512 Wakefield Street, North	Domestic
000-7998	House, 516 Wakefield Street, North	Domestic
000-7999	House, 600 Wakefield Street, North	Domestic
000-8000	House, 604 Wakefield Street, North	Domestic
000-8001	House, 608 Wakefield Street, North	Domestic
000-8002	House, 612 Wakefield Street, North	Domestic
000-8003	House, 616 Wakefield Street, North	Domestic
000-8004	Multiple Dwelling, 700 Wakefield Street, North	Domestic
000-8005	Multiple Dwelling, 704 Wakefield Street, North	Domestic
000-8006	House, 708 Wakefield Street, North	Domestic
000-8007	Multiple Dwelling, 712 Wakefield Street, North	Domestic
000-8008	House, 722 Wakefield Street, North	Domestic
000-8009	House, 732 Watefield Street, North	Domestic
000-8010	House, 4610 Wilson Boulevard	Domestic
000-8011	House, 733 Abingdon Street, North	Domestic
000-8012	House, 729 Abingdon Street, North	Domestic
000-8012	House, 725 Abingdon Street, North	Domestic
000-8013	House, 4619 7th Road North	Domestic
000-8015	House, 4615 7th Road North	Domestic
000-8015	House, 4611 7th Road North	Domestic
000-8017	House, 4610 7th Road North	Domestic
000-8017	House, 4614 7th Road North	Domestic
000-8018	House, 4618 7th Road North	Domestic
000-8020 000-8021	House, 719 Abingdon Street, North	Domestic
	House, 715 Abingdon Street, North	Domestic
000-8022	House, 711 Abingdon Street, North	Domestic
000-8023	House, 601 Abingdon Street, North	Domestic
000-8024	House, 500 Abingdon Street, North	Domestic
000-8025	House, 604 Abingdon Street, North	Domestic
000-8026	House, 608 Abingdon Street, North	Domestic
000-8027	House, 612 Abingdon Street, North	Domestic
000-8028	House, 616 Abingdon Street, North	Domestic
000-8029	House, 620 Abingdon Street, North	Domestic
000-8030	House, 624 Abingdon Street, North	Domestic

Inventory of all properties, showing Historic Context, sorted by VDHR ID number		
Resource Name	Historic Context	
House, 628 Abingdon Street, North	Domestic	
House, 704 Abingdon Street, North	Domestic	
House, 714 Abingdon Street, North	Domestic	
House, 720 Abingdon Street, North	Domestic	
House, 726 Abingdon Street, North	Domestic	
House, 730 Abingdon Street, North	Domestic	
House, 4700 Wilson Boulevard	Domestic	
House, 4704 Wilson Boulevard	Domestic	
House, 4708 Wilson Boulevard	Domestic	
House, 4712 Wilson Boulevard	Domestic	
House, 747 Albemarle Street, North	Domestic	
House, 743 Albemarle Street, North	Domestic	
House, 739 Albemarle Street, North	Domestic	
House, 735 Albemarle Street, North	Domestic	
House, 727 Albemarle Street, North	Domestic	
House, 731 Albemarle Street, North	Domestic	
House, 723 Albemarle Street, North	Domestic	
House, 719 Albemarle Street, North	Domestic	
House, 4716 7th Road North	Domestic	
House, 4720 7th Road North	Domestic	
House, 4724 7th Road North	Domestic	
House, 4738 7th Road North	Domestic	
House, 4732 7th Road North	Domestic	
House, 4736 7th Road North	Domestic	
House, 4731 7th Road North	Domestic	
House, 4727 7th Road North	Domestic	
House, 730 Albemarle Street, North	Domestic	
House, 744 Albemarle Street, North	Domestic	
House, 748 Albemarle Street, North	Domestic	
House, 752 Albemarle Street, North	Domestic	
House, 4720 Wilson Boulevard	Domestic	
House, 4724 Wilson Boulevard	Domestic	
House, 4728 Wilson Boulevard	Domestic	
House, 4732 Wilson Boulevard	Domestic	
House, 4736 Wilson Boulevard	Domestic	
House, 749 Buchanan Street, North	Domestic	
House, 745 Buchanan Street, North	Domestic	
House, 741 Buchanan Street, North	Domestic	
House, 737 Buchanan Street, North	Domestic	
House, 733 Buchanan Street, North	Domestic	
House, 729 Buchanan Street, North	Domestic	
House, 725 Buchanan Street, North	Domestic	
,	Domestic	
	Domestic	
	Domestic	
	House, 628 Abingdon Street, NorthHouse, 704 Abingdon Street, NorthHouse, 714 Abingdon Street, NorthHouse, 720 Abingdon Street, NorthHouse, 726 Abingdon Street, NorthHouse, 730 Abingdon Street, NorthHouse, 4700 Wilson BoulevardHouse, 4704 Wilson BoulevardHouse, 4708 Wilson BoulevardHouse, 4712 Wilson BoulevardHouse, 747 Albemarle Street, NorthHouse, 739 Albemarle Street, NorthHouse, 735 Albemarle Street, NorthHouse, 731 Albemarle Street, NorthHouse, 727 Albemarle Street, NorthHouse, 723 Albemarle Street, NorthHouse, 723 Albemarle Street, NorthHouse, 716 Th Road NorthHouse, 4720 Th Road NorthHouse, 4732 Th Road NorthHouse, 4733 Th Road NorthHouse, 4731 Th Road NorthHouse, 4732 Th Road NorthHouse, 4727 Th Road NorthHouse, 4733 Th Road NorthHouse, 4731 Th Road NorthHouse, 4731 Th Road NorthHouse, 4730 Albemarle Street, NorthHouse, 4720 Wilson BoulevardHouse, 4727 Th Road NorthHouse, 4727 Th Road NorthHouse, 4728 Wilson BoulevardHouse, 4720 Wilson BoulevardHouse, 4720 Wilson BoulevardHouse, 4720 Wilson BoulevardHouse, 4720 Wilson BoulevardHouse, 4721 Wilson BoulevardHouse, 4729 Wilson BoulevardHouse, 4729 Wilson BoulevardHouse, 4729 Wilson BoulevardHouse, 4729 Wilson BoulevardHouse, 4732 Wilson BoulevardHouse, 4733 Buchanan Street, NorthHous	

Inventory of all properties, showing Historic Context, sorted by VDHR ID number		
DHR Id #	Resource Name	Historic Context
000-8076	House, 4822 Wilson Boulevard	Domestic
000-8077	House, 741 George Mason Drive, North	Domestic
000-8078	House, 749 George Mason Drive, North	Domestic
000-8079	House, 735 George Mason Drive, North	Domestic
000-8080	House, 729 George Mason Drive, North	Domestic
000-8081	House, 725 George Mason Drive, North	Domestic
000-8082	House, 715 George Mason Drive, North	Domestic
000-8083	House, 709 George Mason Drive, North	Domestic
000-8084	House, 701 George Mason Drive, North	Domestic
000-8085	House, 4901 7th Street, North	Domestic
000-8086	House, 710 Buchanan Street, North	Domestic
000-8087	House, 716 Buchanan Street, North	Domestic
000-8088	House, 722 Buchanan Street, North	Domestic
000-8089	House, 726 Buchanan Street, North	Domestic
000-8090	House, 730 Buchanan Street, North	Domestic
000-8091	House, 734 Buchanan Street, North	Domestic
000-8092	House, 738 Buchanan Street, North	Domestic
000-8093	House, 4813 7th Street North	Domestic
000-8094	House, 4809 7th Street North	Domestic
000-8095	House, 4805 7th Street North	Domestic
000-8096	House, 4801 7th Street North	Domestic
000-8097	House, 629 Buchanan Street, North	Domestic
000-8098	House, 734 Albemarle Street, North	Domestic
000-8099	House, 621 Buchanan Street, North	Domestic
000-8100	House, 617 Buchanan Street, North	Domestic
000-8100	House, 613 Buchanan Street, North	Domestic
000-8101	House, 609 Buchanan Street, North	Domestic
000-8102	House, 605 Buchanan Street, North	Domestic
000-8103	House, 601 Buchanan Street, North	Domestic
000-8104	House, 521 Buchanan Street, North	Domestic
000-8105	House, 529 George Mason Drive, North	Domestic
000-8100	House, 525 George Mason Drive, North	Domestic
000-8107	House, 601 George Mason Drive, North	Domestic
000-8108	House, 607 George Mason Drive, North	Domestic
000-8109		Domestic
	House, 611 George Mason Drive, North	
000-8111	House, 615 George Mason Drive, North	Domestic
000-8112	House, 621 George Mason Drive, North	Domestic
000-8113	House, 4812 7th Street North	Domestic
000-8114	House. 4806 7th Street North	Domestic
000-8115	House, 4800 7th Street North	Domestic
000-8116	House, 618 Buchanan Street, North	Domestic
000-8117	House, 610 Buchanan Street, North	Domestic
000-8118	House, 1610 Kirkwood Road, North	Domestic
000-8119	House, 1606 Kirkwood Road, North	Domestic
000-8120	House, 1600 16th Street, North	Domestic

Inventory of all properties, showing Historic Context, sorted by VDHR ID number		
DHR Id #	Resource Name	Historic Context
000-8121	House, 1510 Kirkwood Road, North	Domestic
000-8122	House, 3401 15th Street North	Domestic
000-8123	House, 3405 15th Street North	Domestic
000-8124	House, 3409 15th Street North	Domestic
000-8125	House, 3411 15th Street North	Domestic
000-8126	House, 3412 15th Street North	Domestic
000-8127	House, 3410 15th Street North	Domestic
000-8128	House, 3406 15th Street North	Domestic
000-8129	House, 3402 15th Street North	Domestic
000-8130	House, 1400 Kenmore Street, North	Domestic
000-8131	House, 3435 14th Street North	Domestic
000-8132	House, 1416 Lincoln Street, North	Domestic
000-8133	House, 1408 Lincoln Street, North	Domestic
000-8134	House, 1413 Monroe Street, North	Domestic
000-8135	House, 3514 15th Street North	Domestic
000-8136	House, 3601 Monroe Street, North	Domestic
000-8130	House, 1405 Nelson Street, North	Domestic
000-8137	House, 1409 Nelson Street, North	Domestic
000-8138	House, 1413 Nelson Street, North	Domestic
000-8139	House, 1418 Nelson Street, North	Domestic
000-8140	House, 1414 Nelson Street, North	Domestic
	, , ,	
000-8142	House, 1410 Nelson Street, North	Domestic
000-8143	House, 3709 14th Street North	Domestic
000-8144	House, 3705 14th Street North	Domestic
000-8145	House, 3703 14th Street North	Domestic
000-8146	House, 3701 14th Street North	Domestic
000-8147	House, 1401 Nelson Street, North	Domestic
000-8148	House, 3618 14th Street North	Domestic
000-8149	House, 3614 14th Street North	Domestic
000-8150	House, 3610 14th Street North	Domestic
000-8151	House, 3607 14th Street North	Domestic
000-8152	House, 3602 14th Street North	Domestic
000-8153	House, 3600 14th Street North	Domestic
000-8154	House, 3590 14th Street North	Domestic
000-8155	House, 3528 14th Street, North	Domestic
000-8156	House, 3520 14th Street North	Domestic
000-8157	House, 3500 14th Street North	Domestic
000-8158	House, 3454 14th Street North	Domestic
000-8159	House, 3450 14th Street North	Domestic
000-8160	House, 3519 14th Street North	Domestic
000-8161	House, 3515 14th Street North	Domestic
000-8162	House, 3509 14th Street North	Domestic
000-8163	House, 1636 Kirkwood Road, North	Domestic
000-8164	House, 716 Wakefield Street, North	Domestic
000-8165	House, 3447 13th Street North	Domestic

Inventory of all properties, showing Historic Context, sorted by VDHR ID number		
DHR Id #	Resource Name	Historic Context
000-8166	House, 3451 13th Street North	Domestic
000-8167	House, 3453 13th Street North	Domestic
000-8168	House, 3457 13th Street North	Domestic
000-8169	House, 3461 13th Street North	Domestic
000-8170	House, 3501 13th Street North	Domestic
000-8171	House, 3503 13th Street North	Domestic
000-8172	House, 3511 13th Street North	Domestic
000-8173	House, 3519 13th Street North	Domestic
000-8174	House, 3518 13th Street North	Domestic
000-8175	House, 3514 13th Street North	Domestic
000-8176	Multiple Dwelling, 3510 A&B Nelson Street, North	Domestic
000-8177	House, 3456 13th Street North	Domestic
000-8178	House, 3454 13th Street North	Domestic
000-8179	House, 3450 13th Street North	Domestic
000-8180	House, 3444 13th Street North	Domestic
000-8181	House, 3427 12th Road North	Domestic
000-8182	House, 3431 12th Road North	Domestic
000-8183	House, 3435 12th Road North	Domestic
000-8184	House, 3426 12th Road North	Domestic
000-8185	House, 3430 12th Road North	Domestic
000-8186	House, 3436 12th Road North	Domestic
000-8187	House, 3440 12th Road North	Domestic
000-8188	House, 3444 12th Street North	Domestic
000-8189	Commercial Building, 3471 Washington Boulevard	Domestic
000-8190	Twin Dwelling, 1210-1212 Lincoln Street, North	Domestic
000-8191	Twin Dwelling, 1214-1216 Lincoln Street, North	Domestic
000-8192	Twin Dwelling, 1218-1220 Lincoln Street, North	Domestic
000-8192	Twin Dwelling, 1222-1224 Lincoln Street, North	Domestic
000-8194	Twin Dwelling, 1226-1228 Lincoln Street, North	Domestic
000-8195	House, 3809 14th Street North	Domestic
000-8196	School, 1501 Lincoln Street, North	Education
000-8197	House, 3901 14th Street North	Domestic
000-8198	House, 3912 14th Street North	Domestic
000-8198	House, 3904 14th Street North	Domestic
000-8199	House, 3900 14th Street North	Domestic
000-8200	House, 3910 14th Street North	Domestic
000-8201	House, 3812 14th Street North	
		Domestic
000-8203	House, 3802 14th Street North	Domestic
000-8204	House, 1302 Nelson Street, North	Domestic
000-8205	House, 3709 13th Street North	Domestic
000-8206	House, 3713 13th Street North	Domestic
000-8207	House, 3801 13th Street North	Domestic
000-8208	House, 3805 13th Street North	Domestic
000-8209	House, 3809 13th Street North	Domestic
000-8210	House, 3811 13th Street North	Domestic

Inventory of all properties, showing Historic Context, sorted by VDHR ID number		
DHR Id #	Resource Name	Historic Context
000-8211	House, 3215 13th Street North	Domestic
000-8212	House, 3819 13th Street North	Domestic
000-8213	House, 1303 Quincy Street, North	Domestic
000-8214	House, 1307 Quincy Street, North	Domestic
000-8215	House, 3824 13th Street North	Domestic
000-8216	House, 3820 13th Street North	Domestic
000-8217	House, 3816 13th Street North	Domestic
000-8218	House, 3808 13th Street North	Domestic
000-8219	House, 3804 13th Street North	Domestic
000-8220	House, 3800 13th Street North	Domestic
000-8221	Multiple Dwelling, 3712 13th Street North	Domestic
000-8222	Multiple Dwelling, 1230 Nelson Street, North	Domestic
000-8223	House, 1226 Nelson Street, North	Domestic
000-8224	House, 1220 Nelson Street, North	Domestic
000-8225	House, 3713 Washington Boulevard	Domestic
000-8226	House, 3801 Washington Boulevard	Domestic
000-8220	House, 3803 Washington Boulevard	Domestic
000-8227	House, 3809 Washington Boulevard	Domestic
000-8228	House, 3813 Washington Boulevard	Domestic
000-8229	-	
	House, 3901 Washington Boulevard	Domestic
000-8231	House, 3905 Washington Boulevard	Domestic
000-8232	Multiple Dwelling, 3909 Washington Boulevard	Domestic
000-8233	House, 1203 Quincy Street, North	Domestic
000-8234	House, 1205 Quincy Street, North	Domestic
000-8235	House, 1207 Quincy Street, North	Domestic
000-8236	House, 1231 Quincy Street, North	Domestic
000-8237	House, 1225 Quincy Street, North	Domestic
000-8238	House, 1209 Nelson Street, North	Domestic
000-8239	House, 1213 Nelson Street, North	Domestic
000-8240	House, 1215 Nelson Street, North	Domestic
000-8241	House, 1305 Nelson Street, North	Domestic
000-8242	House, 3443 13th Street North	Domestic
000-8243	School, 1300 Quincy Street, North	Domestic
000-8244	House, 1328 Stafford Street, North	Domestic
000-8245	House, 1320 Stafford Street, North	Domestic
000-8246	House, 1314 Stafford Street, North	Domestic
000-8247	House, 1310 Stafford Street, North	Domestic
000-8248	House, 1306 Stafford Street, North	Domestic
000-8249	House, 1302 Stafford Street, North	Domestic
000-8250	House, 1236 Stafford Street, North	Domestic
000-8251	House, 1232 Stafford Street, North	Domestic
000-8252	House, 1224 Stafford Street, North	Domestic
000-8253	House, 1220 Stafford Street, North	Domestic
000-8254	House, 1218 Stafford Street, North	Domestic
000-8255	House, 1212 Stafford Street, North	Domestic

Inventory of all properties, showing Historic Context, sorted by VDHR ID number		
DHR Id #	Resource Name	Historic Context
000-8256	House, 1215 Stuart Street, North	Domestic
000-8257	House, 1219 Stuart Street, North	Domestic
000-8258	House, 1223 Stuart Street, North	Domestic
000-8259	House, 1229 Stuart Street, North	Domestic
000-8260	House, 1233 Stuart Street, North	Domestic
000-8261	House, 1237 Stuart Street, North	Domestic
000-8262	House, 1243 Stuart Street, North	Domestic
000-8263	House, 1247 Stuart Street, North	Domestic
000-8264	House, 1301 Stuart Street, North	Domestic
000-8265	House, 1305 Stuart Street, North	Domestic
000-8266	House, 1309 Stuart Street, North	Domestic
000-8267	House, 1313 Stuart Street, North	Domestic
000-8268	House, 1317 Stuart Street, North	Domestic
000-8269	House, 1321 Stuart Street, North	Domestic
000-8209	House, 1325 Stuart Street, North	Domestic
000-8270	House, 1323 Stuart Street, North	Domestic
	House, 1327 Stuart Street, North	
000-8272		Domestic
000-8273	House, 1320 Stuart Street, North	Domestic
000-8274	House, 1316 Stuart Street, North	Domestic
000-8275	House, 1310 Stuart Street, North	Domestic
000-8276	House, 1304 Stuart Street, North	Domestic
000-8277	House, 1300 Stafford Street, North	Domestic
000-8278	House, 1248 Stuart Street, North	Domestic
000-8279	House, 1240 Stuart Street, North	Domestic
000-8280	House, 1228 Stuart Street, North	Domestic
000-8281	House, 1224 Stuart Street, North	Domestic
000-8282	House, 1220 Stuart Street, North	Domestic
000-8283	House, 1216 Stuart Street, North	Domestic
000-8284	House, 1212 Stuart Street, North	Domestic
000-8285	House, 1219 Taylor Street, North	Domestic
000-8286	House, 1221 Taylor Street, North	Domestic
000-8287	House, 1227 Taylor Street, North	Domestic
000-8288	House, 1229 Taylor Street, North	Domestic
000-8289	House, 1233 Taylor Street, North	Domestic
000-8290	House, 1235 Taylor Street, North	Domestic
000-8291	House, 1239 Taylor Street, North	Domestic
000-8292	House, 1243 Taylor Street, North	Domestic
000-8293	House, 1247 Taylor Street, North	Domestic
000-8294	House, 1301 Taylor Street, North	Domestic
000-8295	House, 1305 Taylor Street, North	Domestic
000-8296	House, 1309 Taylor Street, North	Domestic
000-8297	House, 1313 Taylor Street, North	Domestic
000-8298	House, 1317 Taylor Street, North	Domestic
000-8298	House, 1321 Taylor Street, North	Domestic
000-8200	House, 1316 Taylor Street, North	Domestic
000-0500	110000, 1310 10100 SUCCI, NOLUI	DOINCOUC

Inventory of all properties, showing Historic Context, sorted by VDHR ID number		
DHR Id #	Resource Name	Historic Context
000-8301	House, 1312 Taylor Street, North	Domestic
000-8302	House, 1308 Taylor Street, North	Domestic
000-8303	House, 1304 Taylor Street North	Domestic
000-8304	House, 1300 Taylor Street, North	Domestic
000-8305	House, 1248 Taylor Street, North	Domestic
000-8306	House, 1244 Taylor Street, North	Domestic
000-8307	House, 1240 Taylor Street, North	Domestic
000-8308	House, 1236 Taylor Street, North	Domestic
000-8309	House, 1232 Taylor Street, North	Domestic
000-8310	House, 1228 Taylor Street, North	Domestic
000-8311	House, 1226 Taylor Street, North	Domestic
000-8312	House, 1222 Taylor Street, North	Domestic
000-8313	House, 1220 Taylor Street, North	Domestic
000-8314	House, 1216 Taylor Street, North	Domestic
000-8315	House, 1212 Taylor Street, North	Domestic
000-8316	House, 1213 Utah Street, North	Domestic
000-8317	House, 1221 Utah Street, North	Domestic
000-8318	House, 1225 Utah Street, North	Domestic
000-8318	House, 1227 Utah Street, North	Domestic
000-8319	House, 1227 Utali Street, North	Domestic
000-8320	House, 1237 Utah Street, North	Domestic
000-8321		Domestic
000-8322	House, 1241 Utah Street, North	
	House, 1249 Utah Street, North	Domestic
000-8324	House, 1301 Utah Street, North	Domestic
000-8325	House, 1307 Utah Street, North	Domestic
000-8326	House, 1311 Utah Street, North	Domestic
000-8327	House, 1302 Utah Street, North	Domestic
000-8328	House, 1300 Utah Street, North	Domestic
000-8329	House, 4301 Washington Boulevard	Domestic
000-8330	House, 4301 Washington Boulevard	Domestic
000-8331	House, 4305 Washington Boulevard	Domestic
000-8332	House, 4309 Washington Boulevard	Domestic
000-8333	House, 1203 North Utah Street	Domestic
000-8334	House, 1209 North Utah Street	Domestic
000-8335	House, 1244 North Utah Street	Domestic
000-8336	House, 1240 North Utah Street	Domestic
000-8337	House, 1236 North Utah Street	Domestic
000-8338	House, 1232 North Utah Street	Domestic
000-8339	Multiple Dwelling, 1226 North Utah Street	Domestic
000-8340	House, 1220 North Utah Street	Domestic
000-8341	House, 1212 North Utah Street	Domestic
000-8342	House, 1208 North Utah Street	Domestic
000-8343	House, 1204 North Utah Street	Domestic
000-8344	House, 1200 North Utah Street	Domestic
000-8345	Multiple Dwelling, 4411 Washington Street	Domestic

Inventory of all properties, showing Historic Context, sorted by VDHR ID number			
DHR Id #	Resource Name	Historic Context	
000-8346	House, 1211 North Vermont Street	Domestic	
000-8347	House, 1215 North Vermont Street	Domestic	
000-8348	House, 1219 North Vermont Street	Domestic	
000-8349	House, 1227 North Vermont Street	Domestic	
000-8350	House, 1231 North Vermont Street	Domestic	
000-8351	House, 1235 North Vermont Street	Domestic	
000-8352	House, 1239 North Vermont Street	Domestic	
000-8353	House, 1243 North Vermont Street	Domestic	
000-8354	House, 1247 North Vermont Street	Domestic	
000-8355	House, 4415 North 13th Street	Domestic	
000-8356	House, 1305 North Vermont Street	Domestic	
000-8357	House, 1240 North Vermont Street	Domestic	
000-8358	House, 1234 North Vermont Street	Domestic	
000-8359	House, 1214 North Vermont Street	Domestic	
000-8360	House, 1210 North Vermont Street	Domestic	
000-8361	House, 1202 North Vermont Street	Domestic	
000-8362	American Legion Post Number 139, 3445 Washington Boulevard	Domestic	
000-8363	House, 1228 North Vermont Street	Domestic	
000-8364	House, 1228 North Vernion Street	Domestic	
000-8365	House, 1223 North Vernon Street	Domestic	
000-8365	House, 1223 North Vernon Street	Domestic	
000-8367	House, 1235 North Vernon Street	Domestic	
000-8368	House, 1245 North Vernon Street	Domestic	
000-8369	Multiple Dwelling, 4507 Washington Boulevard	Domestic	
000-8370	House, 1201 North Vernon Street	Domestic	
000-8371	House, 1220 North Vermont Street	Domestic	
000-8372	House, 1309 Glebe Road, North	Domestic	
000-8373	House, 1317 Glebe Road	Domestic	
000-8374	House, 1401 Glebe Road	Domestic	
000-8375	House, 1407 Glebe Road, North	Domestic	
000-8376	House, 1411 Glebe Road	Domestic	
000-8377	House, 1419 Glebe Road, North	Domestic	
000-8378	House, 1423 Glebe Road	Domestic	
000-8379	House, 4602 15th Street North	Domestic	
000-8380	House, 1416 Wakefield Street, North	Domestic	
000-8381	House, 1412 Wakefield Street, North	Domestic	
000-8382	House, 1408 Wakefield Street, North	Domestic	
000-8383	House, 1404 Wakefield Street, North	Domestic	
000-8384	House, 1400 Wakefield Street, North	Domestic	
000-8385	House, 1318 Wakefield Street, North	Domestic	
000-8386	House, 1319 Wakefield Street, North	Domestic	
000-8387	House, 1323 Wakefield Street, North	Domestic	
000-8388	House, 1405 Wakefield Street, North	Domestic	
000-8389	House, 1409 Wakefield Street, North	Domestic	
000-8390	House, 1413 Wakefield Street, North	Domestic	

Inventory of all properties, showing Historic Context, sorted by VDHR ID number		
DHR Id #	Resource Name	Historic Context
000-8391	House, 1417 Wakefield Street, North	Domestic
000-8392	House, 4534 15th Street North	Domestic
000-8393	House, 4504 15th Street North	Domestic
000-8394	House, 1414 Vernon Street, North	Domestic
000-8395	House, 1410 North Vernon Street	Domestic
000-8396	House, 1332 North Vernon Street	Domestic
000-8397	House, 1328 North Vernon Street	Domestic
000-8398	House, 1324 North Vernon Street	Domestic
000-8399	House, 1327 North Vernon Street	Domestic
000-8400	House, 1403 North Vernon Street	Domestic
000-8401	House, 1407 North Vernon Street	Domestic
000-8402	House, 1411 North Vernon Street	Domestic
000-8403	House, 1417 North Vernon Street	Domestic
000-8404	House, 1419 North Vernon Street	Domestic
000-8405	House, 1420 North Vermont Street	Domestic
000-8406	House, 1416 North Vermont Street	Domestic
000-8407	House, 1412 North Vermont Street	Domestic
000-8408	House, 1408 Vermont Street, North	Domestic
000-8409	House, 1404 Vermont Street, North	Domestic
000-8410	House, 1407 Vermont Street, North	Domestic
000-8411	House, 1413 Vermont Street, North	Domestic
000-8412	House, 1423 15th Street North	Domestic
000-8413	House, 20 Fenwick Street, North	Domestic
000-8414	House, 311 Barton Street, North	Domestic
000-8415	House, 3121 1st Street North	Domestic
000-8416	House, 3003 Arlington Boulevard	Domestic
000-8417	House, 3120 2nd Road North	Domestic
000-8418	Rowhouses, 1901-1917 9th Street North	Domestic
000-8419	House, 923 Barton Street, North	Domestic
000-8420	House, 801 Jefferson Street, North	Domestic
000-8421	House, 5642 8th Street North	Domestic
000-8422	House, 5652 7th Street North	Domestic
000-8422	House, 5634 7th Street North	Domestic
000-8423	House, 5629 7th Street North	Domestic
000-8425	House, 5619 7th Street North House, 5618 6th Street North	Domestic Domestic
000-8426	House, 5643 6th Street North	
		Domestic
000-8428	House, 4412 16th Street North	Domestic
000-8429	House, 4408 16th Street North	Domestic
000-8430	House, 4404 16th Street North	Domestic
000-8431	House, 1502 Wakefield Street, North	Domestic
000-8432	House, 4611 A - B 15th Street North	Domestic
000-8433	House, 4613 15th Street North	Domestic
000-8434	House, 5634 6th Street North	Domestic
000-8435	House, 1524 Abingdon Street, North	Domestic

Inventory of all properties, showing Historic Context, sorted by VDHR ID number		
DHR Id #	Resource Name	Historic Context
000-8436	House, 861 Jefferson Street, North	Domestic
000-8437	House, 2826 Lorcom Lane	Domestic
000-8438	House, 3324 Lorcom Lane	Domestic
000-8439	House, 5639 7th Street North	Domestic
000-8440	House, 1136 Frederick Street, North	Domestic
000-8441	House, 1514 Wakefield Street, North	Domestic
000-8442	House, 1508 Wakefield Street, North	Domestic
000-8443	House, 709 Kensington Street, North	Domestic
000-8444	506 Jefferson Street, North	Domestic
000-8445	House, 502 Jefferson Street, North	Domestic
000-8446	House, 612 Jefferson Street, North	Domestic
000-8447	House, 5606 5th Street North	Domestic
000-8448	House, 5602 5th Street North	Domestic
000-8449	House, 5633 5th Street North	Domestic
000-8450	House, 5626 6th Street North	Domestic
000-8451	House, 5647 7th Street North	Domestic
000-8452	House, 1507 Wakefield Street, North	Domestic
000-8453	House, 4413 16th Street North	Domestic
000-8454	House, 4407 16th Street North	Domestic
000-8455	House, 4403 16th Street North	Domestic
000-8456	House, 5646 7th Street North	Domestic
000-8457	House, 616 North Jefferson Street	Domestic
000-8458	House, 514 North Jefferson Street	Domestic
000-8459	Garage, 1307 North Abingdon Street	Domestic
000-8460	House, 2110 Emerson Street, North	Domestic
000-8461	House, 4403 18th Street North	Domestic
000-8462	House, 4404 19th Street North	Domestic
000-8463	House, 1918 North Glebe Road	Domestic
000-8464	House, 4722 20th Street North	Domestic
000-8465	House, 1809 North Culpeper Street	Domestic
000-8465	House, 1809 North Culpeper Street House, 1827 North Culpeper Street	Domestic
000-8467	House, 1827 North Culpeper Street	Domestic
000-8467	House, 1931 North Culpeper Street	Domestic
000-8468		
	Cemetery of Mt. Salvation Baptist Church, 1961 North Culpeper Street	Religion
000-8470	House, 1965 North Culpeper Street House, 1713 North Cameron Street	Domestic Domestic
000-8472	House, 1708 North Cameron Street	Domestic
000-8473	House, 1720 North Cameron Street	Domestic
000-8474	House, 1810 North Cameron Street	Domestic
000-8475	House, 1816 Cameron Street, North	Domestic
000-8476	House, 1828 Cameron Street, North	Domestic
000-8477	House, 1511 Wakefield Street, North	Domestic
000-8478	House, 1834 Cameron Street, North	Domestic
000-8479	House, 1917 Cameron Street, North	Domestic
000-8480	House, 1924 Cameron Street, North	Domestic

Inventory of all properties, showing Historic Context, sorted by VDHR ID number			
DHR Id #	Resource Name	Historic Context	
000-8481	House, 1950 Cameron Street, North	Domestic	
000-8482	House, 1937 Culpeper Street, North	Domestic	
000-8483	House, 1917 Culpeper Street, North	Domestic	
000-8484	House, 1836 Culpeper Street, North	Domestic	
000-8485	House, 1962 North Culpeper Street	Domestic	
000-8486	House, 2000 Culpeper Street, North	Domestic	
000-8487	House, 2006 Culpeper Street, North	Domestic	
000-8488	House, 2010 Culpeper Street, North	Domestic	
000-8489	House, 2014 Culpeper Street, North	Domestic	
000-8490	House, 2116 Culpeper Street, North	Domestic	
000-8491	House, 4830 22nd Street North	Domestic	
000-8492	House, 2113 Cameron Street, North	Domestic	
000-8493	House, 2114 Cameron Street, North	Domestic	
000-8494	Multiple Dwelling, 9906 -9908 22nd Street North	Domestic	
000-8495	House, 4910 22nd Street North	Domestic	
000-8496	House, 4914 22nd Street North	Domestic	
000-8497	House, 2117 Dinwiddie Street, North	Domestic	
000-8498	House, 2107 Dinwiddie Street, North	Domestic	
000-8499	House, 2023 Dinwiddie Street, North	Domestic	
000-8500	House, 2017 Dinwiddle Street, North	Domestic	
000-8500	House, 2010 Dinwiddle Street, North	Domestic	
000-8502	House, 2102 Dinwiddie Street, North	Domestic	
000-8502	House, 5008 22nd Street North	Domestic	
000-8505	· ·		
	House, 5010 22nd Street North	Domestic	
000-8505	House, 5012 22nd Street, North	Domestic	
000-8506	House, 5016 22nd Street North	Domestic	
000-8507	House, 2115 Edison Street, North	Domestic	
000-8508	House, 2111 Edison Street, North	Domestic	
000-8509	Church, 5000 Lee Highway	Religion	
000-8510	House, 5019 22nd Street North	Domestic	
000-8511	Garage, 2208 Edison Street, North	Domestic	
000-8512	Restaurant, 5050 Lee Highway	Commerce/Trade	
000-8513	House, 5145 22nd Street North	Domestic	
000-8514	House, 5149 22nd Street North	Domestic	
000-8515	House, 1310 Abingdon Street, North	Domestic	
000-8516	House, 2108 Emerson Street, North	Domestic	
000-8517	House, 2106 Emerson Street, North	Domestic	
000-8518	House, 2104 Emerson Street, North	Domestic	
000-8519	House, 2100 Emerson Street, North	Domestic	
000-8520	House, 5110 22nd Street North	Domestic	
000-8521	House, 5116 22nd Street North	Domestic	
000-8522	House, 5118 22nd Street North	Domestic	
000-8523	House, 2107 Emerson Street, North	Domestic	
000-8524	House, 2116 - 2116 1/2 Edison Street, North	Domestic	
000-8525	House, 2112 Edison Street, North	Domestic	

Inventory of all properties, showing Historic Context, sorted by VDHR ID number		
DHR Id #	Resource Name	Historic Context
000-8526	House, 2100 Edison Street, North	Domestic
000-8527	House, 2105 Emerson Street, North	Domestic
000-8528	House, 2101 Emerson Street, North	Domestic
000-8529	House, 2029 Emerson Street, North	Domestic
000-8530	House, 2021 Emerson Street, North	Domestic
000-8531	House, 2017 Emerson Street, North	Domestic
000-8532	House, 2013 Emerson Street, North	Domestic
000-8533	House, 2009 Emerson Street, North	Domestic
000-8534	House, 2032 Emerson Street, North	Domestic
000-8535	House, 2008 Edison Street, North	Domestic
000-8536	House, 1950 Edison Street, North	Domestic
000-8537	House, 1944 Edison Street, North	Domestic
000-8538	House, 1953 Emerson Street, North	Domestic
000-8539	House, 1949 Emerson Street, North	Domestic
000-8540	House, 5111 19th Road North	Domestic
000-8541	House, 1942 Emerson Street, North	Domestic
000-8542	House, 1908 Emerson Street, North	Domestic
000-8543	House, 5124 19th Road North	Domestic
000-8544	House, 1945 Edison Street, North	Domestic
000-8545	House, 1927 Edison Street, North	Domestic
000-8546	House, 1905 North Edison Street	Domestic
000-8547	House, 1920 North Dinwiddie Street	Domestic
000-8548	House, 1923 North Dinwiddle Street	Domestic
000-8549	House, 4947 18th Street North	Domestic
000-8550	House, 1703 North Edison Street	Domestic
000-8551	House, 1715 North Edison Street	Domestic
000-8552	House, 1729 North Edison Street	Domestic
000-8553	Church, Cemetery, 1500 North Glebe Road	Religion
000-8554	House, 1521 North Abingdon Street	Domestic
000-8555	House, 1515 North Abingdon Street	Domestic
000-8556	House, 1511 North Abingdon Street	Domestic
000-8557	House, 4643 15th Street North	Domestic
000-8558	House, 4639 15th Street North	Domestic
000-8559	House, 4635 15th Street North	Domestic
000-8550	House, 4633 15th Street North	Domestic
		Domestic
000-8561	House, 1416 North Glebe Road	
000-8562	House, 4622 15th Street North House, 4639 15th Street North	Domestic
000-8563		Domestia
000-8564	House, 4630 15th Street North	Domestic
000-8565	House, 4638 15th Street North	Domestic
000-8566	House, 4642 15th Street North	Domestic
000-8567	House, 1518 North Abingdon Street	Domestic
000-8568	House, 1514 North Abingdon Street	Domestic
000-8569	House, 1510 North Abingdon Street	Domestic
000-8570	House, 1506 North Abingdon Street	Domestic

Inventory of all properties, showing Historic Context, sorted by VDHR ID number		
DHR Id #	Resource Name	Historic Context
000-8571	House, 1502 North Abingdon Street	Domestic
000-8572	House, 1416 North Abingdon Street	Domestic
000-8573	House, 1412 North Abingdon Street	Domestic
000-8574	House, 1408 North Abingdon Street	Domestic
000-8575	House, 1402 North Abingdon Street	Domestic
000-8576	House, 1405 North Abingdon Street	Domestic
000-8577	House, 4639 14th Street, North	Domestic
000-8578	House, 4635 14th Street, North	Domestic
000-8579	House, 4627 14th Street, North	Domestic
000-8580	House, 4623 14th Street, North	Domestic
000-8581	House, 1412 Glebe Road, North	Domestic
000-8582	House, 1300 Glebe Road, North	Domestic
000-8583	House, 1402 Glebe Road, North	Domestic
000-8584	House, 1314 Glebe Road, North	Domestic
000-8585	House, 4618 14th Street North	Domestic
000-8586	House, 4622 14th Street North	Domestic
000-8587	House, 4626 14th Street North	Domestic
000-8588	House, 4630 14th Street North	Domestic
000-8589	House, 4634 14th Street North	Domestic
000-8590	House, 1321 Abingdon Street, North	Domestic
000-8591	House, 1311 Abingdon Street, North	Domestic
000-8592	House, 4643 13th Street North	Domestic
000-8593	House, 1318 Abingdon Street, North	Domestic
000-8594	House, 1314 Abingdon Street, North	Domestic
000-8595	House, 1515 Wakefield Street, North	Domestic
000-8596	House, 1306 Abingdon Street, North	Domestic
000-8597	House, 1302 Abingdon Street, North	Domestic
000-8598	House, 4641 13th Street North	Domestic
000-8599	House, 4637 13th Street North	Domestic
000-8600	House, 4631 13th Street North	Domestic
000-8601	House, 4627 13th Street North	Domestic
000-8602	House, 4623 13th Street North	Domestic
000-8603	House, 1306 Glebe Road, North	Domestic
000-8604	House, 1500 Glebe Road, North	Domestic
000-8604	House, 4617 13th Street North	
000-8605	House, 4617 13th Street North	Domestic
	House, 4620 13th Street North	Domestic
000-8607		Domestic
000-8608 000-8609	House, 4628 13th Street North	Domestic
	House, 4636 13th Street North	Domestic
000-8610	House, 4640 13th Street North	Domestic
000-8611	4646 13th Street North	Domestic
000-8612	House, 1223 Abingdon Street, North	Domestic
000-8613	House, 1226 North Abingdon Street	Domestic
000-8614	House, 1218 North Abingdon Street	Domestic
000-8615	House, 1214 North Abingdon Street	Domestic

Inventory of all properties, showing Historic Context, sorted by VDHR ID number		
DHR Id #	Resource Name	Historic Context
000-8616	House, 1200 North Abingdon Street	Domestic
000-8617	House, 1122 North Aberdeen Street	Domestic
000-8618	House, 1118 North Aberdeen Street	Domestic
000-8619	House, 4721 11th Street North	Domestic
000-8620	House, 4729 Washington Boulevard	Domestic
000-8621	House, 4731 Washington Boulevard	Domestic
000-8622	House, 4735 Washington Boulevard	Domestic
000-8623	House, 1259 North Buchanan Street	Domestic
000-8624	House, 1263 North Buchanan Street	Domestic
000-8625	House, 1258 North Buchanan Street	Domestic
000-8626	House, 1256 North Buchanan Street	Domestic
000-8627	House, 4803 Washington Boulevard	Domestic
000-8628	House, 4807 Washington Boulevard	Domestic
000-8629	House, 4720 Washington Boulevard	Domestic
000-8630	House, 4802 Washington Boulevard	Domestic
000-8631	House, 4806 Washington Boulevard	Domestic
000-8632	House, 4814 Washington Boulevard	Domestic
000-8633	House, 4819 Washington Boulevard	Domestic
000-8634	House, 4903 Washington Boulevard	Domestic
000-8635	House, 4900 Washington Boulevard	Domestic
000-8636	House, 4905 Washington Boulevard	Domestic
000-8637	House, 4907 Washington Boulevard	Domestic
000-8638	House, 4909 Washington Boulevard	Domestic
000-8639	House, 4810 13th Street North	Domestic
000-8640	House, 4818 13th Street North	Domestic
000-8641	House, 4822 13th Street North	Domestic
000-8642	House, 4900 13th Street North	Domestic
000-8643	House, 4904 13th Street North	Domestic
000-8644	House, 4901 13th Street North	Domestic
000-8645	House, 5003 13th Street North	Domestic
000-8646	House, 5005 13th Street, North	Domestic
000-8647	House, 5217 11th Road, North	Domestic
000-8648	House, 5000 13th Street, North	Domestic
000-8649	House, 5017 13th Street, North	Domestic
	· · · · · · · · · · · · · · · · · · ·	
000-8650	House, 1306 North Edison Street	Domestic
000-8651	House, 1300 North Edison Street	Domestic
000-8652	House, 4920 Washington Boulevard	Domestic
000-8653	House, 1215 North Dinwiddie Street	Domestic
000-8654	House, 1211 North Dinwiddie Street	Domestic
000-8655	House, 1207 North Dinwiddie Street	Domestic
000-8656	House, 1218 North Dinwiddie Street	Domestic
000-8657	House, 1202 North Dinwiddie Street	Domestic
000-8658	House, 1158 North Columbus Street	Domestic
000-8659	House, 1202 North Columbus Street	Domestic
000-8660	House, 1214 North Columbus Street	Domestic

Inventory of all properties, showing Historic Context, sorted by VDHR ID number		
Resource Name	Historic Context	
House, 1205 North Columbus Street	Domestic	
House, 1157 North Columbus Street	Domestic	
House, 4815 11th Street, North	Domestic	
House, 4807 11th Street, North	Domestic	
House, 4808 11th Street, North	Domestic	
House, 4812 11th Street, North	Domestic	
House, 4816 11th Street, North	Domestic	
House, 4902 11th Street, North	Domestic	
House, 4901 11th Street, North	Domestic	
	Domestic	
	Domestic	
	Domestic	
House, 1408 North Frederick Street	Domestic	
·····, ····	Domestic	
	Domestic	
,	Domestic	
	Domestic	
_	Domestic	
	Domestic	
	Domestic	
	Domestic	
	Domestic	
-	Domestic	
	Domestic	
, 	Domestic	
· · · · · · · · · · · · · · · · · · ·	Domestic	
House, 5213 12th Street, North	Domestic	
House, 1202 North Frederick Street	Domestic	
House, 1142 North Frederick Street	Domestic	
House, 5212 12th Street, North	Domestic	
House, 1141 North Harrison Street	Domestic	
House, 1142 North Harrison Street	Domestic	
House, 1138 North Harrison Street	Domestic	
House, 1525 Glebe Road, North	Domestic	
House, 5213 11th Road, North	Domestic	
House, 1118 North Frederick Street	Domestic	
House, 1119 North Harrison Street	Domestic	
House, 1101 North Harrison Street	Domestic	
House, 5231 11th Street, North	Domestic	
, ,	Domestic	
	Domestic	
, , ,	Domestic	
	Resource NameHouse, 1205 North Columbus StreetHouse, 1157 North Columbus StreetHouse, 4815 11th Street, NorthHouse, 4807 11th Street, NorthHouse, 4808 11th Street, NorthHouse, 4808 11th Street, NorthHouse, 4812 11th Street, NorthHouse, 4902 11th Street, NorthHouse, 4901 11th Street, NorthHouse, 1021 North Edison StreetHouse, 1022 North Edison StreetHouse, 1022 North Frederick StreetHouse, 1320 North Frederick StreetHouse, 1320 North Frederick StreetHouse, 5163 Washington BoulevardHouse, 5215 Washington BoulevardHouse, 5218 Washington BoulevardHouse, 5210 Washington BoulevardHouse, 5211 Washington BoulevardHouse, 5212 Washington BoulevardHouse, 5210 Washington BoulevardHouse, 1210 North Harrison StreetHouse, 1200 North Harrison StreetHouse, 1200 North Harrison StreetHouse, 5210 Washington BoulevardHouse, 5210 Washington BoulevardHouse, 5210 Washington StreetHouse, 1200 North Harrison StreetHouse, 1202 North Frederick StreetHouse, 1211 North Harrison StreetHouse, 1202 North Frederick StreetHouse, 5213 12th Street, NorthHouse, 5212 12th Street, NorthHouse, 5213 12th Street, NorthHouse, 5213 11th Road, NorthHouse, 1118 North Harrison StreetHouse, 111	

Inventory of all properties, showing Historic Context, sorted by VDHR ID number			
DHR Id #	Resource Name	Historic Context	
000-8706	House, 5220 11th Street, North	Domestic	
000-8707	House, 5420 11th Street, North	Domestic	
000-8708	House, 1020 North Frederick Street	Domestic	
000-8709	House, 1008 North Frederick Street	Domestic	
000-8710	House, 5305 10th Street, North	Domestic	
000-8711	Garage, 5500 9th Road, North	Domestic	
000-8712	House, 897 North Jefferson Street	Domestic	
000-8713	House, 5420 9th Road, North	Domestic	
000-8714	House, 882 North Harrison Street	Domestic	
000-8715	House, 1524 Wakefield Street, North	Domestic	
000-8716	House, 965 North Harrison Street	Domestic	
000-8717	House, 902 North Greenbrier Street	Domestic	
000-8718	House, 909 North Greenbrier Street	Domestic	
000-8719	House, 905 North Greenbrier Street	Domestic	
000-8720	House, 900 Frederick Street, North	Domestic	
000-8721	House, 905 Frederick Street, North	Domestic	
000-8722	Multiple Dwelling, 901 Frederick Street, North	Domestic	
000-8723	House, 5137 9th Street North	Domestic	
000-8724	House, 5133 9th Street North	Domestic	
000-8724	House, 5129 9th Street North	Domestic	
000-8725	House, 5121 9th Street North	Domestic	
000-8720	House, 5115 9th Street North	Domestic	
000-8727	House, 5109 9th Street North	Domestic	
000-8728	House, 5116 9th Street North	Domestic	
000-8729			
000-8730	House, 5124 9th Street North	Domestic	
	House, 5130 9th Street North	Domestic	
000-8732 000-8733	House, 872 Frederick Street, North	Domestic	
	House, 866 Frederick Street, North	Domestic	
000-8734	House, 724 Frederick Street, North	Domestic	
000-8735	House, 858 Frederick Street, North	Domestic	
000-8736	House, 871 Greenbrier Street, North	Domestic	
000-8737	School, 855 Edison Street, North	Domestic	
000-8738	House, 1510 George Mason Drive, North	Domestic	
000-8739	House, 1420 George Mason Drive, North	Domestic	
000-8740	House, 1418 Edison Street, North	Domestic	
000-8741	House, 1410 Edison Street, North	Domestic	
000-8742	House, 1415 Edison Street, North	Domestic	
000-8743	House, 1409 Edison Street, North	Domestic	
000-8744	House, 5005 14th Street North	Domestic	
000-8745	House, 5002 14th Street North	Domestic	
000-8746	House, 4932 14th Street North	Domestic	
000-8747	House, 4918 14th Street North	Domestic	
000-8748	House, 891 Harrison Street, North	Domestic	
000-8749	House, 4919 14th Street North	Domestic	
000-8750	House, 4910 14th Street North	Domestic	

Inventory of all properties, showing Historic Context, sorted by VDHR ID number			
DHR Id #	Resource Name	Historic Context	
000-8751	House, 4906 14th Street, North	Domestic	
000-8752	House, 4902 14th Street, North	Domestic	
000-8753	House, 4827 14th Street, North	Domestic	
000-8754	House, 4322 14th Street, North	Domestic	
000-8755	Mr. Mojo's Manor	Domestic	
000-8756	House, 4813 14th Street, North	Domestic	
000-8757	House, 1408 North Buchanan Street	Domestic	
000-8758	House, 1303 North Buchanan Street	Domestic	
000-8759	House, 4805 13th Street, North	Domestic	
000-8760	House, 4809 13th Street, North	Domestic	
000-8761	House, 4813 13th Street, North	Domestic	
000-8762	House, 5542 11th Road, North	Domestic	
000-8763	House, 1111 Jefferson Street, North	Domestic	
000-8764	House, 872 Harrison Street, North	Domestic	
000-8765	House, 856 Harrison Street, North	Domestic	
000-8766	House, 852 Harrison Street, North	Domestic	
000-8767	House, 846 Harrison Street, North	Domestic	
000-8768	Restaurant, 5517 Wilson Boulevard	Domestic	
000-8769	House, 840 Jefferson Street, North	Domestic	
000-8770	House, 844 Jefferson Street, North	Domestic	
000-8771	House, 864 Jefferson Street, North	Domestic	
000-8772	House, 5619 Jacksonville Street, North	Domestic	
000-8773	House, 5633 Wilson Boulevard	Domestic	
000-8774	House, 5651 Wilson Boulevard	Domestic	
000-8775	House, 5653 8th Road North	Domestic	
000-8776	House, 5631 8th Road North	Domestic	
000-8777	House, 5627 8th Road North	Domestic	
000-8778	Church, 5618 Wilson Boulevard	Religion	
000-8779	House, 5616 Wilson Boulevard	Domestic	
000-8780	House, 825 North Jefferson Street	Domestic	
000-8781	House, 824 North Jefferson Street	Domestic	
000-8782	House, 812 North Jefferson Street	Domestic	
000-8782	House, 5614 8th Road North	Domestic	
000-8783	House, 5634 8th Road North	Domestic	
000-8785	House, 807 Harrison Street, North	Domestic	
000-8785	House, 5140 Wilson Boulevard	Domestic	
000-8780	House, 818 Frederick Street, North		
		Domestic	
000-8788	House, 812 Frederick Street, North	Domestic	
000-8789	House, 806 Frederick Street, North	Domestic	
000-8790	House, 730 Frederick Street, North	Domestic	
000-8791	House, 1520 Wakefield Street, North	Domestic	
000-8792	House, 5132 8th Street North	Domestic	
000-8793	House, 746 Emerson Street, North	Domestic	
000-8794	House, 750 North Emerson Street	Domestic	
000-8795	House, 805 North Emerson Street	Domestic	

DHR Id #	Resource Name	Historic Context
000-8796	House, 741 North Emerson Street	Domestic
000-8797	House, 524 North Edison Street	Domestic
000-8798	House, 518 North Edison Street	Domestic
000-8799	House, 506 North Edison Street	Domestic
000-8800	House, 411 Frederick Street, North	Domestic
000-8801	House, 5210 5th Street North	Domestic
000-8802	House, 5328 5th Street North	Domestic
000-8803	House, 5302 5th Street North	Domestic
000-8804	House, 721 North Jefferson Street	Domestic
000-8805	House, 713 North Jefferson Street	Domestic
000-8806	House, 705 North Jefferson Street	Domestic
000-8807	House, 701 North Jefferson Street	Domestic
000-8808	House, 627 North Jefferson Street	Domestic
000-8809	House, 615 Jefferson Street, North	Domestic
000-8810	House, 609 Jefferson Street, North	Domestic
000-8811	House, 605 Jefferson Street, North	Domestic
000-8812	House, 507 Jefferson Street, North	Domestic
000-8813	House, 5657 8th Street North	Domestic
000-8814	House, 5645 8th Street North	Domestic
000-8815	House, 5627 8th Street North	Domestic
000-8816	House, 1519 North Wakefield Street	Domestic
000-8817	House, 5624 8th Street North	Domestic
000-8818	House, 1523 North Wakefield Street	Domestic
000-8819	House, 5623 7th Street North	Domestic
000-8820	House, 5627 7th Street North	Domestic
000-8821	House, 1527 North Wakefield Street	Domestic
000-8822	House, 5635 7th Street North	Domestic
000-8823	House, 1531 North Wakefield Street	Domestic
000-8824	House, 862 Frederick Street, North	Domestic
000-8825	House, 1406 Glebe Road, North	Domestic
000-8826	House, 5214 11th Street North	Domestic
000-8827	House, 105 Oakland Street, North	Domestic
000-8828	Commercial Building, 921 Jackson Street, North	Commerce/Trade
000-8829	House, 3233 Arlington Boulevard	Domestic
000-8830	House, 3201 1st Place North	Domestic
000-8831	House, 5009 13th Street North	Domestic
000-8832	House, 100 Irving Street, North	Domestic

DHR Id #	Date	all properties, sorted by date Resource Name	Address
000-8771	1865	House, 864 Jefferson Street, North	864 North Jefferson Street
000-5787	1875	House, 5151 14th Street North	5151 14th Street North
00-8553	1884	Church, Cemetery, 1500 North Glebe Road	1500 North Glebe Road
00-7928	1890	House, 4741 Wilson Boulevard	4741 Wilson Boulevard
000-7929	1890	House, 4737 Wilson Boulevard	4737 Wilson Boulevard
000-8241	1890	House, 1305 Nelson Street, North	1305 North Nelson Street
000-7994	1894	House, 4611 Carlin Springs Road, North	4611 North Carlin Springs Road
000-7850	1895	House, 4210 Washington Boulevard	4210 Washington Boulevard
000-8010	1895	House, 4610 Wilson Boulevard	4610 Wilson Boulevard
000-8037	1895	House, 4700 Wilson Boulevard	4700 Wilson Boulevard
000-8073	1895	House, 4806 Wilson Boulevard	4806 Wilson Boulevard
000-7927	1900	House, 4743 Wilson Boulevard	4743 Wilson Boulevard
000-7930	1900	House, 4809 8th Road North	4809 8th Road North
000-7953	1900	House, 4810 9th Street North	4810 9th Street North
000-7956	1900	House, 4830 9th Street North	4830 9th Street North
000-8008	1900	House, 722 Wakefield Street, North	722 North Wakefield Street
000-8215	1900	House, 3824 13th Street North	3824 13th Street North
000-8340	1900	House, 1220 North Utah Street	1220 North Utah Street
000-8503	1900	House, 5008 22nd Street North	5008 22nd Street North
000-8504	1900	House, 5010 22nd Street North	5010 22nd Street North
000-8505	1900	House, 5012 22nd Street, North	5012 22nd Street North
000-8510	1900	House, 5019 22nd Street North	5019 22nd Street North
000-8549	1900	House, 4947 18th Street North	4947 18th Street North
000-8734	1900	House, 724 Frederick Street, North	724 North Frederick Street
000-8786	1900	House, 5140 Wilson Boulevard	5140 A & B Wilson Boulevard
000-8787	1900	House, 818 Frederick Street, North	818 North Frederick Street
000-8788	1900	House, 812 Frederick Street, North	812 North Frederick Street
00-8789	1900	House, 806 Frederick Street, North	806 North Frederick Street
00-8790	1900	House, 730 Frederick Street, North	730 North Frederick Street
000-8792	1900	House, 5132 8th Street North	5132 8th Street North
000-8794	1900	House, 750 North Emerson Street	750 North Emerson Street
000-8795	1900	House, 805 North Emerson Street	805 North Emerson Street
000-8509	1904	Church, 5000 Lee Highway	5000 Lee Highway
000-7934	1905	House, 822 Buchanan Street, North	822 North Buchanan Street
000-8157	1905	House, 3500 14th Street North	3500 14th Street North
000-8333	1905	House, 1203 North Utah Street	1203 North Utah Street
000-8337	1905	House, 1236 North Utah Street	1236 North Utah Street
000-8541	1905	House, 1942 Emerson Street, North	1942 North Emerson Street
000-8707	1905	House, 5420 11th Street, North	5420 11th Street, North
000-7824	1908	House, 4011 11th Street North	4011 11th Street North
000-8131	1909	House, 3435 14th Street North	3435 14th Street North
000-7884	1910	House, 817 Woodrow Street, North	817 North Woodrow Street
000-7931	1910	House, 4805 8th Road North	4805 8th Road North
000-7932	1910	House, 800 Buchanan Street, North	800 North Buchanan Street

Inventory of all properties, sorted by date			
DHR Id #	Date	Resource Name	Address
000-7933	1910	House, 816 Buchanan Street, North	816 North Buchanan Street
000-7983	1910	Single Dwelling, 705 North Wakefield Street	705 North Wakefield Street
000-8003	1910	House, 616 Wakefield Street, North	616 North Wakefield Street
000-8024	1910	House, 500 Abingdon Street, North	500 North Abingdon Street
000-8034	1910	House, 720 Abingdon Street, North	720 North Abingdon Street
000-8136	1910	House, 3601 Monroe Street, North	3601 North Monroe Street
000-8166	1910	House, 3451 13th Street North	3451 13th Street North
000-8244	1910	House, 1328 Stafford Street, North	1328 North Stafford Street
000-8316	1910	House, 1213 Utah Street, North	1213 North Utah Street
000-8320	1910	House, 1233 Utah Street, North	1233 North Utah Street
000-8328	1910	House, 1300 Utah Street, North	1300 North Utah Street
000-8341	1910	House, 1212 North Utah Street	1212 North Utah Street
000-8342	1910	House, 1208 North Utah Street	1208 North Utah Street
000-8360	1910	House, 1210 North Vermont Street	1210 North Vermont Street
000-8366	1910	House, 1229 North Vernon Street	1229 North Vernon Street
000-8463	1910	House, 1918 North Glebe Road	1918 North Glebe Road
000-8468	1910	House, 1931 North Culpeper Street	1931 North Culpeper Street
000-8495	1910	House, 4910 22nd Street North	4910 22nd Street North
000-8496	1910	House, 4914 22nd Street North	4914 22nd Street
000-8500	1910	House, 2017 Dinwiddie Street, North	2017 North Dinwiddie Street
000-8502	1910	House, 2102 Dinwiddie Street, North	2102 North Dinwiddie Street
000-8525	1910	House, 2112 Edison Street, North	2112 North Edison Street
000-8546	1910	House, 1905 North Edison Street	1905 North Edison Street
000-8552	1910	House, 1729 North Edison Street	1729 North Edison Street
000-8793	1910	House, 746 Emerson Street, North	746 North Emerson Street
000-8811	1910	House, 605 Jefferson Street, North	605 North Jefferson Street
000-7867	1915	House, 1109 Utah Street, North	1109 North Utah Street
000-7868	1915	House, 1101 Utah Street, North	1101 North Utah Street
000-7982	1915	Single Dwelling, 709 North Wakefield Street	709 North Wakefield Street
000-8180	1915	House, 3444 13th Street North	3444 13th Street North
000-8213	1915	House, 1303 Quincy Street, North	1303 North Quincy Street
000-8227	1915	House, 3803 Washington Boulevard	3803 Washington Boulevard
000-8254	1915	House, 1218 Stafford Street, North	1218 North Stafford Street
000-8343	1915	House, 1204 North Utah Street	1204 North Utah Street
000-8363	1915	House, 1228 North Vermont Street	1228 North Vermont Street
000-8303	1915	House, 5643 6th Street North	5643 7th Street North
000-8470	1915	House, 1965 North Culpeper Street	1965 North Culpeper Street
000-8470	1915	House, 1713 North Cameron Street	1713 North Cameron Street
000-8471	1915	House, 1715 North Cameron Street	1708 North Cameron Street
000-8472	1915		
	1915	House, 1810 North Cameron Street	1810 North Cameron Street 1924 North Cameron Street
000-8480		House, 1924 Cameron Street, North	
000-8482	1915	House, 1937 Culpeper Street, North	1937 North Culpeper Street
000-8483	1915	House, 1917 Culpeper Street, North	1917 North Culpeper Street
000-8491	1915	House, 4830 22nd Street North	4830 22nd Street North
000-8499	1915	House, 2023 Dinwiddie Street, North	2023 North Dinwiddie Street

Inventory of all properties, sorted by date			
DHR Id #	Date	Resource Name	Address
000-8507	1915	House, 2115 Edison Street, North	2115 North Edison Street
000-8511	1915	Garage, 2208 Edison Street, North	2208 North Edison Street
000-8520	1915	House, 5110 22nd Street North	5110 22nd Street North
000-8526	1915	House, 2100 Edison Street, North	2100 North Edison Street
000-8544	1915	House, 1945 Edison Street, North	1945 North Edison Street
000-8547	1915	House, 1920 North Dinwiddie Street	1920 North Dinwiddie Street
000-8670	1915	House, 1021 North Edison Street	1021 North Edison Street
000-8681	1915	House, 5208 Washington Boulevard	5208 Washington Boulevard
000-8714	1915	House, 882 North Harrison Street	882 North Harrison Street
000-8720	1915	House, 900 Frederick Street, North	900 North Frederick Street
000-8796	1915	House, 741 North Emerson Street	741 North Emerson Street
000-7838	1918	Central Methodist Church South	4201 North Fairfax Drive
000-7823	1920	House, 4017 11th Street North	4017 11th Street North
000-7829	1920	House, 1003 Nelson Street, North	1003 North Nelson Street
000-7830	1920	Commercial Building, 1019 Nelson Street, North	1019 North Nelson Street
000-7855	1920	House, 1110 Stuart Street, North	1110 North Stuart Street
000-7856	1920	House, 1114 Stuart Street, North	1114 North Stuart Street
000-7857	1920	House, 1118 Stuart Street, North	1114 North Stuart Street
000-7857	1920	House, 1132 Stuart Street, North	1132 North Stuart Street
000-7881	1920	House, 816 Wakefield Street, North	816 North Wakefield Street
000-7881	1920	House, 732 Wakefield Street, North	732 North Wakefield Street
000-8038	1920	House, 4704 Wilson Boulevard	4704 Wilson Boulevard
000-8038	1920	House, 4704 Wilson Boulevard	4704 Wilson Boulevard
			4708 Wilson Boulevard 4712 Wilson Boulevard
000-8040	1920	House, 4712 Wilson Boulevard	
000-8074	1920	House, 4814 Wilson Boulevard	4814 Wilson Boulevard
000-8133	1920	House, 1408 Lincoln Street, North	1408 North Lincoln Street
000-8135	1920	House, 3514 15th Street North	3514 15th Street North
000-8164	1920	House, 716 Wakefield Street, North	716 North Wakefield Street
000-8168	1920	House, 3457 13th Street North	3457 13th Street North
000-8171	1920	House, 3503 13th Street North	3503 13th Street North
000-8177	1920	House, 3456 13th Street North	3456 13th Street North
000-8184	1920	House, 3426 12th Road North	3426 12th Road North
000-8204	1920	House, 1302 Nelson Street, North	1302 North Nelson Street
000-8205	1920	House, 3709 13th Street North	3709 13th Street North
000-8234	1920	House, 1205 Quincy Street, North	1205 North Quincy Street
000-8236	1920	House, 1231 Quincy Street, North	1231 North Quincy Street
000-8245	1920	House, 1320 Stafford Street, North	1320 North Stafford Street
000-8249	1920	House, 1302 Stafford Street, North	1302 North Stafford Street
000-8250	1920	House, 1236 Stafford Street, North	1236 North Stafford Street
000-8255	1920	House, 1212 Stafford Street, North	1212 North Stafford Street
000-8324	1920	House, 1301 Utah Street, North	1301 North Utah Street
000-8338	1920	House, 1232 North Utah Street	1232 North Utah Street
000-8355	1920	House, 4415 North 13th Street	4415 North 13th Street
000-8359	1920	House, 1214 North Vermont Street	1214 North Vermont Street
000-8361	1920	House, 1202 North Vermont Street	1202 North Vermont Street

Inventory of all properties, sorted by date			
DHR Id #	Date	Resource Name	Address
000-8370	1920	House, 1201 North Vernon Street	1201 North Vernon Street
000-8371	1920	House, 1220 North Vermont Street	1220 North Vermont Street
000-8372	1920	House, 1309 Glebe Road, North	1309 North Glebe Road
000-8377	1920	House, 1419 Glebe Road, North	1419 North Glebe Road
000-8379	1920	House, 4602 15th Street North	4602 15th Street North
000-8397	1920	House, 1328 North Vernon Street	1328 North Vernon Street
000-8420	1920	House, 801 Jefferson Street, North	801 North Jefferson Street
000-8434	1920	House, 5634 6th Street North	5634 6th Street North
000-8445	1920	House, 502 Jefferson Street, North	502 North Jefferson Street
000-8451	1920	House, 5647 7th Street North	5647 7th Street North
000-8465	1920	House, 1809 North Culpeper Street	1809 North Culpeper Street
000-8473	1920	House, 1720 North Cameron Street	1720 North Cameron Street
000-8479	1920	House, 1917 Cameron Street, North	1917 North Cameron Street
000-8484	1920	House, 1836 Culpeper Street, North	1836 North Culpeper Street
000-8484	1920	House, 2000 Culpeper Street, North	2000 North Culpeper Street
000-8487	1920		2006 North Culpeper Street
		House, 2006 Culpeper Street, North	
000-8489	1920	House, 2014 Culpeper Street, North	2014 North Culpeper Street
000-8498	1920	House, 2107 Dinwiddie Street, North	2107 North Dinwiddie Street
000-8501	1920	House, 2010 Dinwiddie Street, North	2010 North Dinwiddie Street
000-8508	1920	House, 2111 Edison Street, North	2111 North Edison Street
000-8513	1920	House, 5145 22nd Street North	5145 22nd Street North
000-8514	1920	House, 5149 22nd Street North	5149 22nd Street North
000-8516	1920	House, 2108 Emerson Street, North	2108 North Emerson Street
000-8517	1920	House, 2106 Emerson Street, North	2106 North Emerson Street
000-8518	1920	House, 2104 Emerson Street, North	2104 North Emerson Street
000-8519	1920	House, 2100 Emerson Street, North	2100 North Emerson Street
000-8521	1920	House, 5116 22nd Street North	5116 22nd Street North
000-8523	1920	House, 2107 Emerson Street, North	2107 North Emerson Street
000-8529	1920	House, 2029 Emerson Street, North	2029 North Emerson Street
000-8530	1920	House, 2021 Emerson Street, North	2021 North Emerson Street
000-8531	1920	House, 2017 Emerson Street, North	2017 North Emerson Street
000-8533	1920	House, 2009 Emerson Street, North	2009 North Emerson Street
000-8535	1920	House, 2008 Edison Street, North	2008 North Edison Street
000-8536	1920	House, 1950 Edison Street, North	1950 North Edison Street
000-8538	1920	House, 1953 Emerson Street, North	1953 North Emerson Street
000-8539	1920	House, 1949 Emerson Street, North	1949 North Emerson Street
000-8540	1920	House, 5111 19th Road North	5111 19th Road North
000-8543	1920	House, 5124 19th Road North	5124 19th Road North
000-8550	1920	House, 1703 North Edison Street	1703 North Edison Street
000-8551	1920	House, 1715 North Edison Street	1715 North Edison Street
000-8554	1920	House, 1521 North Abingdon Street	1962 North Culpeper Street
000-8555	1920	House, 1515 North Abingdon Street	1515 North Abingdon Street
000-8603	1920	House, 1306 Glebe Road, North	1306 North Glebe Road
		House, 4624 13th Street North	4624 13th Street North
000-8607	1920		
000-8636	1920	House, 4905 Washington Boulevard	4905 Washington Boulevard

Inventory of all properties, sorted by date			
DHR Id #	Date	Resource Name	Address
000-8639	1920	House, 4810 13th Street North	4810 13th Street North
000-8690	1920	House, 5213 12th Street, North	5213 12th Street, North
000-8691	1920	House, 1202 North Frederick Street	1202 North Frederick Street
000-8693	1920	House, 5212 12th Street, North	5212 12th Street, North
000-8701	1920	House, 1101 North Harrison Street	1101 North Harrison Street
000-8705	1920	House, 4432 16th Street North	4432 16th Street North
000-8708	1920	House, 1020 North Frederick Street	1020 North Frederick Street
000-8716	1920	House, 965 North Harrison Street	965 North Harrison Street
000-8717	1920	House, 902 North Greenbrier Street	902 North Greenbrier Street
000-8718	1920	House, 909 North Greenbrier Street	909 North Greenbrier Street
000-8719	1920	House, 905 North Greenbrier Street	905 North Greenbrier Street
000-8721	1920	House, 905 Frederick Street, North	905 North Frederick Street
000-8722	1920	Multiple Dwelling, 901 Frederick Street, North	901 North Frederick Street
000-8722	1920	House, 5137 9th Street North	5137 9th Street North
000-8723	1920	House, 5133 9th Street North	5133 9th Street North
000-8724	1920	· · · · · · · · · · · · · · · · · · ·	5121 9th Street North
		House, 5121 9th Street North	
000-8733	1920	House, 866 Frederick Street, North	866 North Frederick Street
000-8735	1920	House, 858 Frederick Street, North	858 North Frederick Street
000-8749	1920	House, 4919 14th Street North	4919 14th Street North
000-8764	1920	House, 872 Harrison Street, North	872 North Harrison Street
000-8765	1920	House, 856 Harrison Street, North	856 North Harrison Street
000-8770	1920	House, 844 Jefferson Street, North	844 North Jefferson Street
000-8772	1920	House, 5619 Jacksonville Street, North	5619 North Jacksonville Street
000-8773	1920	House, 5633 Wilson Boulevard	5633 Wilson Boulevard
000-8778	1920	Church, 5618 Wilson Boulevard	5618 Wilson Boulevard
000-8779	1920	House, 5616 Wilson Boulevard	5616 Wilson Boulevard
000-8780	1920	House, 825 North Jefferson Street	825 North Jefferson Street
000-8781	1920	House, 824 North Jefferson Street	824 North Jefferson Street
000-8783	1920	House, 5614 8th Road North	5614 8th Road North
000-8784	1920	House, 5634 8th Road North	5634 8th Road North
000-8797	1920	House, 524 North Edison Street	524 North Edison Street
000-8806	1920	House, 705 North Jefferson Street	705 North Jefferson Street
000-8814	1920	House, 5645 8th Street North	5645 8th Street North
000-8424	1921	House, 5629 7th Street North	5629 7th Street North
000-8703	1921	House, 5227 11th Street, North	5227 11th Street, North
000-8461	1922	House, 4403 18th Street North	4403 18th Street North
000-8736	1922	House, 871 Greenbrier Street, North	871 North Greenbrier Street
000-8704	1923	House, 5215 11th Street, North	5215 11th Street, North
000-8243	1924	School, 1300 Quincy Street, North	1300 North Quincy Street
000-7860	1925	Multiple Dwelling, 1128 Stuart Street, North	1128 North Stuart Street
000-7865	1925	House, 1101 Taylor Street, North	1101 North Taylor Street
000-7985	1925	Single Dwelling, 4515 North 7th Street	4515 North 7th Street
000-7985	1925	Single Dwelling, 4516 North 7th Street	4516 North 7th Street
000-7988		Single Dwelling, 4508 North 7th Street	4508 North 7th Street
	1925		
000-7989	1925	Single Dwelling, 4502 North 7th Street	4502 North 7th Street

Inventory of all properties, sorted by date			
DHR Id #	Date	Resource Name	Address
000-8023	1925	House, 601 Abingdon Street, North	601 North Abingdon Street
000-8032	1925	House, 704 Abingdon Street, North	704 North Abingdon Street
000-8165	1925	House, 3447 13th Street North	3447 13th Street North
000-8169	1925	House, 3461 13th Street North	3461 13th Street North
000-8176	1925	Multiple Dwelling, 3510 A&B Nelson Street, North	3510 A&B North Nelson Street
000-8178	1925	House, 3454 13th Street North	3454 13th Street North
000-8181	1925	House, 3427 12th Road North	3427 12th Road North
000-8182	1925	House, 3431 12th Road North	3431 12th Road North
000-8183	1925	House, 3435 12th Road North	3435 12th Road North
000-8185	1925	House, 3430 12th Road North	3430 12th Road North
000-8195	1925	House, 3809 14th Street North	3809 14th Street North
000-8200	1925	House, 3900 14th Street North	3900 14th Street North
000-8203	1925	House, 3802 14th Street North	3802 14th Street North
000-8209	1925	House, 3809 13th Street North	3809 13th Street North
000-8209	1925	House, 3215 13th Street North	3215 13th Street North
000-8211			
	1925	House, 3800 13th Street North	3800 13th Street North
000-8228	1925	House, 3809 Washington Boulevard	3809 Washington Boulevard
000-8229	1925	House, 3813 Washington Boulevard	3813 Washington Boulevard
000-8233	1925	House, 1203 Quincy Street, North	1203 North Quincy Street
000-8235	1925	House, 1207 Quincy Street, North	1207 North Quincy Street
000-8242	1925	House, 3443 13th Street North	3443 13th Street North
000-8322	1925	House, 1241 Utah Street, North	1241 North Utah Street
000-8334	1925	House, 1209 North Utah Street	1209 North Utah Street
000-8375	1925	House, 1407 Glebe Road, North	1407 North Glebe Road
000-8380	1925	House, 1416 Wakefield Street, North	1416 North Wakefield Street
000-8382	1925	House, 1408 Wakefield Street, North	1408 North Wakefield Street
000-8383	1925	House, 1404 Wakefield Street, North	1404 North Wakefield Street
000-8384	1925	House, 1400 Wakefield Street, North	1400 North Wakefield Street
000-8385	1925	House, 1318 Wakefield Street, North	1318 North Wakefield Street
000-8388	1925	House, 1405 Wakefield Street, North	1405 North Wakefield Street
000-8391	1925	House, 1417 Wakefield Street, North	1417 North Wakefield Street
000-8392	1925	House, 4534 15th Street North	4534 15th Street North
000-8400	1925	House, 1403 North Vernon Street	1403 North Vernon Street
000-8404	1925	House, 1419 North Vernon Street	1419 North Vernon Street
000-8412	1925	House, 1423 15th Street North	1423 15th Street North
000-8421	1925	House, 5642 8th Street North	5642 8th Street North
000-8422	1925	House, 5652 7th Street North	5652 7th Street North
000-8423	1925	House, 5634 7th Street North	5634 7th Street North
000-8426	1925	House, 5618 6th Street North	5618 6th Street North
000-8431	1925	House, 1502 Wakefield Street, North	1502 North Wakefield Street
000-8433	1925	House, 4613 15th Street North	4613 15th Street North
000-8436	1925	House, 861 Jefferson Street, North	861 North Jefferson Street
000-8439	1925	House, 5639 7th Street North	5639 7th Street North
000-8440	1925	House, 1136 Frederick Street, North	1136 North Frederick Street
		, , , , , , , , , , , , , , , , , , , ,	
000-8446	1925	House, 612 Jefferson Street, North	612 North Jefferson Street

Inventory of all properties, sorted by date			
DHR Id #	Date	Resource Name	Address
000-8447	1925	House, 5606 5th Street North	5606 5th Street North
000-8449	1925	House, 5633 5th Street North	5633 5th Street North
000-8450	1925	House, 5626 6th Street North	5626 6th Street North
000-8456	1925	House, 5646 7th Street North	5646 7th Street North
000-8458	1925	House, 514 North Jefferson Street	514 North Jefferson Street
000-8466	1925	House, 1827 North Culpeper Street	1827 North Culpeper Street
000-8476	1925	House, 1828 Cameron Street, North	1828 North Cameron Street
000-8478	1925	House, 1834 Cameron Street, North	1834 North Cameron Street
000-8490	1925	House, 2116 Culpeper Street, North	2116 North Culpeper Street
000-8492	1925	House, 2113 Cameron Street, North	2113 North Cameron Street
000-8493	1925	House, 2114 Cameron Street, North	2114 North Cameron Street
000-8497	1925	House, 2117 Dinwiddie Street, North	2117 North Dinwiddie Street
000-8524	1925	House, 2116 - 2116 1/2 Edison Street, North	2116 North Edison Street
000-8557	1925	House, 4643 15th Street North	4643 15th Street North
000-8566	1925	House, 4642 15th Street North	4642 15th Street North
000-8581	1925	House, 1412 Glebe Road, North	1412 North Glebe Road
000-8581	1925		
		House, 4803 Washington Boulevard	4803 Washington Boulevard
000-8638	1925	House, 4909 Washington Boulevard	4909 Washington Boulevard
000-8645	1925	House, 5003 13th Street North	5003 13th Street North
000-8650	1925	House, 1306 North Edison Street	1306 North Edison Street
000-8671	1925	House, 1022 North Edison Street	1022 North Edison Street
000-8698	1925	House, 5213 11th Road, North	5213 11th Road, North
000-8699	1925	House, 1118 North Frederick Street	1118 North Frederick Street
000-8700	1925	House, 1119 North Harrison Street	1119 North Harrison Street
000-8702	1925	House, 5231 11th Street, North	5231 11th Street, North
000-8706	1925	House, 5220 11th Street, North	5220 11th Street, North
000-8710	1925	House, 5305 10th Street, North	5305 10th Street, North
000-8713	1925	House, 5420 9th Road, North	5420 9th Road, North
000-8725	1925	House, 5129 9th Street North	5129 9th Street North
000-8727	1925	House, 5115 9th Street North	5115 9th Street North
000-8728	1925	House, 5109 9th Street North	5109 9th Street North
000-8729	1925	House, 5116 9th Street North	5116 9th Street North
000-8737	1925	Stonewall Jackson Elementary School	855 North Edison Street
000-8741	1925	House, 1410 Edison Street, North	1410 North Edison Street
000-8744	1925	House, 5005 14th Street North	5005 14th Street North
000-8745	1925	House, 5002 14th Street North	5002 14th Street North
000-8748	1925	House, 891 Harrison Street, North	891 North Harrison Street
000-8774	1925	House, 5651 Wilson Boulevard	5651 Wilson Boulevard
000-8777	1925	House, 5627 8th Road North	5627 8th Road North
000-8798	1925	House, 518 North Edison Street	518 North Edison Street
000-8800	1925	House, 411 Frederick Street, North	411 North Frederick Street
000-8801	1925	House, 5210 5th Street North	5210 5th Street North
000-8802	1925	House, 5328 5th Street North	5328 5th Street North
000-8804	1925	House, 721 North Jefferson Street	721 North Jefferson Street
000-8807	1925	House, 701 North Jefferson Street	701 North Jefferson Street
000-0007	1923	nouse, /01 norm jeneison sueet	701 Norm Jenerson Street

Inventory of all properties, sorted by date			
DHR Id #	Date	Resource Name	Address
000-8808	1925	House, 627 North Jefferson Street	627 North Jefferson Street
000-8810	1925	House, 609 Jefferson Street, North	609 North Jefferson Street
000-8812	1925	House, 507 Jefferson Street, North	507 North Jefferson Street
000-8821	1925	House, 1527 North Wakefield Street	1527 North Wakefield Street
000-8179	1926	House, 3450 13th Street North	3450 13th Street North
000-8357	1926	House, 1240 North Vermont Street	1240 North Vermont Street
000-8608	1927	House, 4628 13th Street North	4628 13th Street North
000-8534	1928	House, 2032 Emerson Street, North	2032 North Emerson Street
000-8604	1928	House, 1509 Glebe Road, North	1509 North Glebe Road
000-8634	1929	House, 4903 Washington Boulevard	4903 Washington Boulevard
000-7826	1930	Multiple Dwelling, 4030 Washington Boulevard	4030 Washington Boulevard
000-7828	1930	House, 1002 Monroe Street, North	1002 North Monroe Street
000-7837	1930	House, 1016 Randolph Street, North	1016 North Randolph Street
000-7841	1930	House, 1206 Stafford Street, North	1206 North Stafford Street
000-7852	1930	House, 1137 Stuart Street, North	1137 North Stuart Street
000-7853	1930	Duplex, 1133 Stuart Street, North	1133 North Stuart Street
000-7854	1930	House, 1106 Stuart Street, North	1106 North Stuart Street
000-7858	1930	House, 1120 Stuart Street, North	1120 North Stuart Street
000-7862	1930	House, 1128 Stuart Street, North	1138 North Stuart Street
000-7878	1930	House, 828 Wakefield Street, North	828 North Wakefield Street
000-7879	1930	House, 824 Wakefield Street, North	824 North Wakefield Street
000-7880	1930	House, 820 Wakefield Street, North	820 North Wakefield Street
000-7981	1930	Single Dwelling, 715 North Wakefield Street	715 North Wakefield Street
000-8123	1930	House, 3405 15th Street North	3405 15th Street North
000-8123	1930	House, 3410 15th Street North	3410 15th Street North
000-8127	1930	House, 1416 Lincoln Street, North	1416 North Lincoln Street
000-8132	1930		3444 12th Street North
000-8188	1930	House, 3444 12th Street North House, 3901 14th Street North	3901 14th Street North
000-8198	1930	House, 3912 14th Street North	3912 14th Street North
000-8207	1930	House, 3801 13th Street North House, 1307 Quincy Street, North	3801 13th Street North
000-8214	1930		1307 North Quincy Street
000-8223	1930	House, 1226 Nelson Street, North	1226 North Nelson Street
000-8231	1930	House, 3905 Washington Boulevard	3905 Washington Boulevard
000-8317	1930	House, 1221 Utah Street, North	1221 North Utah Street
000-8347	1930	House, 1215 North Vermont Street	1215 North Vermont Street
000-8348	1930	House, 1219 North Vermont Street	1219 North Vermont Street
000-8350	1930	House, 1231 North Vermont Street	1231 North Vermont Street
000-8374	1930	House, 1401 Glebe Road	1401 Glebe Road
000-8376	1930	House, 1411 Glebe Road	1411 Glebe Road
000-8378	1930	House, 1423 Glebe Road	1423 Glebe Road
000-8381	1930	House, 1412 Wakefield Street, North	1412 North Wakefield Street
000-8386	1930	House, 1319 Wakefield Street, North	1319 North Wakefield Street
000-8387	1930	House, 1323 Wakefield Street, North	1323 North Wakefield Street
000-8389	1930	House, 1409 Wakefield Street, North	1409 North Wakefield Street
000-8396	1930	House, 1332 North Vernon Street	1332 North Vernon Street

Inventory of all properties, sorted by date			
DHR Id #	Date	Resource Name	Address
000-8401	1930	House, 1407 North Vernon Street	1407 North Vernon Street
000-8403	1930	House, 1417 North Vernon Street	1417 North Vernon Street
000-8425	1930	House, 5619 7th Street North	5619 7th Street North
000-8429	1930	House, 4408 16th Street North	4408 16th Street North
000-8441	1930	House, 1514 Wakefield Street, North	1514 North Wakefield Street
000-8442	1930	House, 1508 Wakefield Street, North	1508 North Wakefield Street
000-8443	1930	House, 709 Kensington Street, North	709 North Kensington Street
000-8444	1930	506 Jefferson Street, North	506 North Jefferson Street
000-8453	1930	House, 4413 16th Street North	4413 16th Street North
000-8454	1930	House, 4407 16th Street North	4407 16th Street North
000-8455	1930	House, 4403 16th Street North	4403 16th Street North
000-8459	1930	Garage, 1307 North Abingdon Street	1307 North Abingdon Street
000-8462	1930	House, 4404 19th Street North	4404 19th Street North
000-8464	1930	House, 4722 20th Street North	4722 20th Street North
000-8467	1930	House, 1831 North Culpeper Street	1831 North Culpeper Street
000-8481	1930	House, 1950 Cameron Street, North	1950 North Cameron Street
000-8485	1930	House, 1960 Calleton Street, North House, 1962 North Culpeper Street	1962 North Culpeper Street
000-8488	1930	House, 2010 Culpeper Street, North	2010 North Culpeper Street
000-8488	1930		9906 9908 22nd Street North
		Multiple Dwelling, 9906 -9908 22nd Street North	
000-8506	1930	House, 5016 22nd Street North	5016 22nd Street North
000-8512	1930	Restaurant, 5050 Lee Highway	5050 Lee Highway
000-8522	1930	House, 5118 22nd Street North	5118 22nd Street North
000-8528	1930	House, 2101 Emerson Street, North	2101 North Emerson Street
000-8532	1930	House, 2013 Emerson Street, North	2013 North Emerson Street
000-8545	1930	House, 1927 Edison Street, North	1927 North Edison Street
000-8548	1930	House, 1923 North Dinwiddie Street	1923 North Dinwiddie Street
000-8556	1930	House, 1511 North Abingdon Street	1511 North Abingdon Street
000-8559	1930	House, 4635 15th Street North	4635 15th Street North
000-8560	1930	House, 4631 15th Street North	4631 15th Street North
000-8561	1930	House, 1416 North Glebe Road	1416 North Glebe Road
000-8565	1930	House, 4638 15th Street North	4638 15th Street North
000-8577	1930	House, 4639 14th Street, North	4639 14th Street, North
000-8578	1930	House, 4635 14th Street, North	4635 14th Street, North
000-8585	1930	House, 4618 14th Street North	4618 14th Street North
000-8587	1930	House, 4626 14th Street North	4626 14th Street North
000-8590	1930	House, 1321 Abingdon Street, North	1321 North Abingdon Street
000-8595	1930	House, 1515 Wakefield Street, North	1515 North Wakefield Street
000-8609	1930	House, 4636 13th Street North	4636 13th Street North
000-8610	1930	House, 4640 13th Street North	4640 13th Street North
000-8611	1930	4646 13th Street North	4646 13th Street North
000-8616	1930	House, 1200 North Abingdon Street	1200 North Abingdon Street
000-8617	1930	House, 1122 North Aberdeen Street	1122 North Aberdeen Street
000-8623	1930	House, 1259 North Buchanan Street	1259 North Buchanan Street
000-8640	1930	House, 4818 13th Street North	4818 13th Street North
000-8642	1930	House, 4900 13th Street North	4900 13th Street North
000-0042	1750		

Inventory of all properties, sorted by date			
DHR Id #	Date	Resource Name	Address
000-8651	1930	House, 1300 North Edison Street	1300 North Edison Street
000-8661	1930	House, 1205 North Columbus Street	1205 North Columbus Street
000-8697	1930	House, 1525 Glebe Road, North	1525 North Glebe Road
000-8709	1930	House, 1008 North Frederick Street	1008 North Frederick Street
000-8711	1930	Garage, 5500 9th Road, North	5500 9th Road, North
000-8712	1930	House, 897 North Jefferson Street	897 North Jefferson Street
000-8731	1930	House, 5130 9th Street North	5130 9th Street North
000-8732	1930	House, 872 Frederick Street, North	872 North Frederick Street
000-8742	1930	House, 1415 Edison Street, North	1415 North Edison Street
000-8747	1930	House, 4918 14th Street North	4918 14th Street North
000-8750	1930	House, 4910 14th Street North	4910 14th Street North
000-8769	1930	House, 840 Jefferson Street, North	840 North Jefferson Street
000-8776	1930	House, 5631 8th Road North	5631 8th Road North
000-8791	1930	House, 1520 Wakefield Street, North	1520 North Wakefield Street
000-8799	1930	House, 506 North Edison Street	506 North Edison Street
000-8813	1930	House, 5657 8th Street North	5657 8th Street North
000-8822	1930	House, 5635 7th Street North	5635 7th Street North
000-8825	1930	House, 1406 Glebe Road, North	1406 North Glebe Road
000-8172	1931	House, 3511 13th Street North	3511 13th Street North
000-7987	1932	Single Dwelling, 4512 North 7th Street	4512 North 7th Street
000-8122	1932	House, 3401 15th Street North	3401 15th Street North
000-8129	1932	House, 3402 15th Street North	3402 15th Street North
000-8475	1932	House, 1816 Cameron Street, North	1816 North Cameron Street
000-8537	1932	House, 1944 Edison Street, North	1944 North Edison Street
000-8558	1932	House, 4639 15th Street North	4639 15th Street North
000-8563	1932	House, 4639 15th Street North	4639 15th Street North
000-8624	1932	House, 1263 North Buchanan Street	1263 North Buchanan Street
000-8715	1932	House, 1524 Wakefield Street, North	1524 North Wakefield Street
000-8201	1933	House, 3812 14th Street North	3812 14th Street North
000-8202	1933	House, 3804 14th Street North	3804 14th Street North
000-8225	1933	House, 3713 Washington Boulevard	3713 Washington Boulevard
000-8226	1933	House, 3801 Washington Boulevard	3801 Washington Boulevard
000-8655	1933	House, 1207 North Dinwiddie Street	1207 North Dinwiddie Street
000-8580	1934	House, 4623 14th Street, North	4623 14th Street, North
000-8586	1934	House, 4622 14th Street North	4622 14th Street North
000-8606	1934	House, 4620 13th Street North	4620 13th Street North
000-8675	1934	House, 1314 North Frederick Street	1314 North Frederick Street
000-8819	1934	House, 5623 7th Street North	5623 7th Street North
000-7839	1935	House, 1021 Stafford Street, North	1021 North Stafford Street
000-7851	1935	House, 1141 Stuart Street, North	1141 North Stuart Street
000-7859	1935	House, 1124 Stuart Street, North	1124 North Stuart Street
000-7863	1935	Commercial Building and Dwelling, 1142-1144 North Stuart Street	1142 1144 North Stuart Street
000-7864	1935	Commercial Building, 4332 Washington Boulevard	4332 Washington Boulevard
000-8011	1935	House, 733 Abingdon Street, North	733 North Abingdon Street

Inventory of all properties, sorted by date			
DHR Id #	Date	Resource Name	Address
000-8012	1935	House, 729 Abingdon Street, North	729 North Abingdon Street
000-8013	1935	House, 725 Abingdon Street, North	725 North Abingdon Street
000-8066	1935	House, 749 Buchanan Street, North	749 North Buchanan Street
000-8088	1935	House, 722 Buchanan Street, North	722 North Buchanan Street
000-8128	1935	House, 3406 15th Street North	3406 15th Street North
000-8130	1935	House, 1400 Kenmore Street, North	1400 North Kenmore Street
000-8218	1935	House, 3808 13th Street North	3808 13th Street North
000-8230	1935	House, 3901 Washington Boulevard	3901 Washington Boulevard
000-8309	1935	House, 1232 Taylor Street, North	1232 North Taylor Street
000-8332	1935	House, 4309 Washington Boulevard	4309 Washington Boulevard
000-8346	1935	House, 1211 North Vermont Street	1211 North Vermont Street
000-8349	1935	House, 1227 North Vermont Street	1227 North Vermont Street
000-8351	1935	House, 1227 North Vermont Street	1227 North Vermont Street
000-8351	1935	House, 1233 North Verhiold Street House, 1317 Glebe Road	1317 Glebe Road
000-8373		House, 1413 Wakefield Street, North	
	1935		1413 North Wakefield Street
000-8393	1935	House, 4504 15th Street North	4504 15th Street North
000-8395	1935	House, 1410 North Vernon Street	1410 North Vernon Street
000-8398	1935	House, 1324 North Vernon Street	1324 North Vernon Street
000-8399	1935	House, 1327 North Vernon Street	1327 North Vernon Street
000-8402	1935	House, 1411 North Vernon Street	1411 North Vernon Street
000-8406	1935	House, 1416 North Vermont Street	1416 North Vermont Street
000-8407	1935	House, 1412 North Vermont Street	1412 North Vermont Street
000-8408	1935	House, 1408 Vermont Street, North	1408 North Vermont Street
000-8409	1935	House, 1404 Vermont Street, North	1404 North Vermont Street
000-8410	1935	House, 1407 Vermont Street, North	1407 North Vermont Street
000-8411	1935	House, 1413 Vermont Street, North	1413 North Vermont Street
000-8428	1935	House, 4412 16th Street North	4412 16th Street North
000-8430	1935	House, 4404 16th Street North	4404 16th Street North
000-8432	1935	House, 4611 A - B 15th Street North	4611 A - B 15th Street North
000-8435	1935	House, 1524 Abingdon Street, North	1524 North Abingdon Street
000-8437	1935	House, 2826 Lorcom Lane	2826 Lorcom Lane
000-8448	1935	House, 5602 5th Street North	5602 5th Street North
000-8452	1935	House, 1507 Wakefield Street, North	1507 North Wakefield Street
000-8457	1935	House, 616 North Jefferson Street	616 North Jefferson Street
000-8460	1935	House, 2110 Emerson Street, North	2110 North Emerson Street
000-8477	1935	House, 1511 Wakefield Street, North	1511 North Wakefield Street
000-8515	1935	House, 1310 Abingdon Street, North	1310 North Abingdon Street
000-8527	1935	House, 2105 Emerson Street, North	2105 North Emerson Street
000-8542	1935	House, 1908 Emerson Street, North	1908 North Emerson Street
000-8562	1935	House, 4622 15th Street North	4622 15th Street North
000-8564	1935	House, 4622 15th Street North	4630 15th Street North
000-8567	1935	House, 1518 North Abingdon Street	1518 North Abingdon Street
		-	-
000-8568	1935	House, 1514 North Abingdon Street	1514 North Abingdon Street
000-8569	1935	House, 1510 North Abingdon Street	1510 North Abingdon Street
000-8570	1935	House, 1506 North Abingdon Street	1506 North Abingdon Street

Inventory of all properties, sorted by date			
DHR Id #	Date	Resource Name	Address
000-8571	1935	House, 1502 North Abingdon Street	1502 North Abingdon Street
000-8572	1935	House, 1416 North Abingdon Street	1416 North Abingdon Street
000-8573	1935	House, 1412 North Abingdon Street	1412 North Abingdon Street
000-8574	1935	House, 1408 North Abingdon Street	1408 North Abingdon Street
000-8575	1935	House, 1402 North Abingdon Street	1402 North Abingdon Street
000-8576	1935	House, 1405 North Abingdon Street	1405 North Abingdon Street
000-8579	1935	House, 4627 14th Street, North	4627 14th Street, North
000-8582	1935	House, 1300 Glebe Road, North	1300 North Glebe Road
000-8583	1935	House, 1402 Glebe Road, North	1402 North Glebe Road
000-8584	1935	House, 1314 Glebe Road, North	1314 North Glebe Road
000-8588	1935	House, 4630 14th Street North	4630 14th Street North
000-8589	1935	House, 4634 14th Street North	4634 14th Street North
000-8591	1935	House, 1311 Abingdon Street, North	1311 North Abingdon Street
000-8592	1935	House, 4643 13th Street North	4643 13th Street North
000-8593	1935	House, 1318 Abingdon Street, North	1318 North Abingdon Street
000-8594	1935	House, 1314 Abingdon Street, North	1314 North Abingdon Street
000-8596	1935	House, 1306 Abingdon Street, North	1306 North Abingdon Street
000-8597	1935	House, 1302 Abingdon Street, North	1302 North Abingdon Street
000-8598	1935	House, 4641 13th Street North	4641 13th Street North
000-8598	1935	House, 4647 13th Street North	4637 13th Street North
000-8600	1935	House, 4631 13th Street North	4631 13th Street North
000-8601	1935	House, 4627 13th Street North	4627 13th Street North
000-8602	1935	House, 4623 13th Street North	4623 13th Street North
000-8605	1935	House, 4617 13th Street North	4617 13th Street North
000-8612	1935	House, 1223 Abingdon Street, North	1223 North Abingdon Street
000-8613	1935	House, 1226 North Abingdon Street	1226 North Abingdon Street
000-8614	1935	House, 1218 North Abingdon Street	1218 North Abingdon Street
000-8615	1935	House, 1214 North Abingdon Street	1214 North Abingdon Street
000-8618	1935	House, 1118 North Aberdeen Street	1118 North Aberdeen Street
000-8619	1935	House, 4721 11th Street North	4721 11th Street North
000-8620	1935	House, 4729 Washington Boulevard	4729 Washington Boulevard
000-8621	1935	House, 4731 Washington Boulevard	4731 Washington Boulevard
000-8622	1935	House, 4735 Washington Boulevard	4735 Washington Boulevard
000-8625	1935	House, 1258 North Buchanan Street	1258 North Buchanan Street
000-8626	1935	House, 1256 North Buchanan Street	1256 North Buchanan Street
000-8628	1935	House, 4807 Washington Boulevard	4807 Washington Boulevard
000-8629	1935	House, 4720 Washington Boulevard	4720 Washington Boulevard
000-8630	1935	House, 4802 Washington Boulevard	4802 Washington Boulevard
000-8631	1935	House, 4806 Washington Boulevard	4806 Washington Boulevard
000-8632	1935	House, 4814 Washington Boulevard	4814 Washington Boulevard
000-8633	1935	House, 4819 Washington Boulevard	4819 Washington Boulevard
000-8637	1935	House, 4907 Washington Boulevard	4907 Washington Boulevard
000-8641	1935	House, 4822 13th Street North	4822 13th Street North
000-8643	1935	House, 4904 13th Street North	4904 13th Street North
000-8644	1935	House, 4901 13th Street North	4901 13th Street North

Inventory of all properties, sorted by date			
DHR Id #	Date	Resource Name	Address
000-8646	1935	House, 5005 13th Street, North	5005 13th Street, North
000-8647	1935	House, 5217 11th Road, North	5217 11th Road, North
000-8648	1935	House, 5000 13th Street, North	5000 13th Street, North
000-8649	1935	House, 5017 13th Street, North	5017 13th Street, North
000-8652	1935	House, 4920 Washington Boulevard	4920 Washington Boulevard
000-8653	1935	House, 1215 North Dinwiddie Street	1215 North Dinwiddie Street
000-8654	1935	House, 1211 North Dinwiddie Street	1211 North Dinwiddie Street
000-8656	1935	House, 1218 North Dinwiddie Street	1218 North Dinwiddie Street
000-8657	1935	House, 1202 North Dinwiddie Street	1202 North Dinwiddie Street
000-8658	1935	House, 1158 North Columbus Street	1158 North Columbus Street
000-8659	1935	House, 1202 North Columbus Street	1202 North Columbus Street
000-8660	1935	House, 1214 North Columbus Street	1214 North Columbus Street
000-8662	1935	House, 1157 North Columbus Street	1157 North Columbus Street
000-8663	1935	House, 4815 11th Street, North	4815 11th Street, North
000-8664	1935	House, 4807 11th Street, North	4807 11th Street, North
000-8665	1935	House, 4808 11th Street, North	4808 11th Street, North
000-8666	1935	House, 4803 11th Street, North	
000-8667		· · · · · · · · · · · · · · · · · · ·	4812 11th Street, North
	1935	House, 4816 11th Street, North	4816 11th Street, North
000-8668	1935	House, 4902 11th Street, North	4902 11th Street, North
000-8669	1935	House, 4901 11th Street, North	4901 11th Street, North
000-8672	1935	House, 985 North Frederick Street	985 North Frederick Street
000-8673	1935	House, 1408 North Frederick Street	1408 North Frederick Street
000-8674	1935	House, 1320 North Frederick Street	1320 North Frederick Street
000-8677	1935	House, 5163 Washington Boulevard	5163 Washington Boulevard
000-8678	1935	House, 5211 Washington Boulevard	5211 Washington Boulevard
000-8679	1935	House, 5215 Washington Boulevard	5215 Washington Boulevard
000-8680	1935	House, 1319 Greenbrier Street	1319 North Greenbrier Street
000-8682	1935	House, 5212 Washington Boulevard	5212 Washington Boulevard
000-8683	1935	House, 5216 Washington Boulevard	5216 Washington Boulevard
000-8684	1935	House, 5220 Washington Boulevard	5220 Washington Boulevard
000-8685	1935	House, 5306 Washington Boulevard	5306 Washington Boulevard
000-8686	1935	House, 1211 North Harrison Street	1211 North Harrison Street
000-8687	1935	House, 1210 North Harrison Street	1210 North Harrison Street
000-8688	1935	House, 1206 North Harrison Street	1206 North Harrison Street
000-8689	1935	House, 1203 North Harrison Street	1203 North Harrison Street
000-8692	1935	House, 1142 North Frederick Street	1142 North Frederick Street
000-8694	1935	House, 1141 North Harrison Street	1141 North Harrison Street
000-8696	1935	House, 1138 North Harrison Street	1138 North Harrison Street
000-8730	1935	House, 5124 9th Street North	5124 9th Street North
000-8739	1935	House, 1420 George Mason Drive, North	1420 North George Mason Drive
000-8743	1935	House, 1409 Edison Street, North	1409 North Edison Street
000-8746	1935	House, 4932 14th Street North	4932 14th Street North
000-8751	1935	House, 4906 14th Street, North	4906 14th Street, North
000-8752	1935	House, 4902 14th Street, North	4902 14th Street, North
000-8753	1935	House, 4827 14th Street, North	4827 14th Street, North
000-0733	1/55	110030, 7027 1701 50000, 100100	

Inventory of all properties, sorted by date			
DHR Id #	Date	Resource Name	Address
000-8754	1935	House, 4322 14th Street, North	4322 14th Street, North
000-8755	1935	Mr. Mojo's Manor	4818 14th Street, North
000-8756	1935	House, 4813 14th Street, North	4813 14th Street, North
000-8757	1935	House, 1408 North Buchanan Street	1408 North Buchanan Street
000-8758	1935	House, 1303 North Buchanan Street	1303 North Buchanan Street
000-8759	1935	House, 4805 13th Street, North	4805 13th Street, North
000-8760	1935	House, 4809 13th Street, North	4809 13th Street, North
000-8761	1935	House, 4813 13th Street, North	4813 13th Street, North
000-8766	1935	House, 852 Harrison Street, North	852 North Harrison Street
000-8767	1935	House, 846 Harrison Street, North	846 North Harrison Street
000-8768	1935	Restaurant, 5517 Wilson Boulevard	5517 Wilson Boulevard
000-8775	1935	House, 5653 8th Road North	5653 8th Road North
000-8782	1935	House, 812 North Jefferson Street	812 North Jefferson Street
000-8785	1935	House, 807 Harrison Street, North	807 North Harrison Street
000-8803	1935	House, 5302 5th Street North	5302 5th Street North
000-8805	1935	House, 713 North Jefferson Street	713 North Jefferson Street
000-8809	1935	House, 615 Jefferson Street, North	615 North Jefferson Street
000-8816	1935	House, 1519 North Wakefield Street	1519 North Wakefield Street
000-8817	1935	House, 5624 8th Street North	5624 8th Street North
000-8818	1935	House, 1523 North Wakefield Street	1523 North Wakefield Street
000-8823	1935	House, 1531 North Wakefield Street	1531 North Wakefield Street
000-8824	1935	House, 862 Frederick Street, North	862 North Frederick Street
000-8826	1935	House, 5214 11th Street North	5214 11th Street North
000-7848	1936	House, 1207 Taylor Street, North	1207 North Taylor Street
000-7869	1936	House, 11207 Taylor Street, North	1142 North Utah Street
000-7870	1930	House, 1142 Utah Street, North	1142 North Utah Street
000-7870	1930	House, 1131 Vermont Street, North	1131 North Vermont Street
000-7874	1930	Commercial Building, 1105 Glebe Road, North	1105 North Glebe Road
000-7874	1930		823 North Wakefield Street
000-7875	1936	House, 823 Wakefield Street, North	836 North Wakefield Street
		House, 836 Wakefield Street, North	
000-7877	1936	House, 832 Wakefield Street, North	832 North Wakefield Street
000-7891	1936	House, 830 Woodrow Street, North	830 North Woodrow Street
000-7892	1936	House, 826 Woodrow Street, North	826 North Woodrow Street
000-7893	1936	House, 822 Woodrow Street, North	822 North Woodrow Street
000-7895	1936	House, 814 Woodrow Street, North	814 North Woodrow Street
000-7897	1936	House, 4607 Wilson Boulevard	4607 Wilson Boulevard
000-7898	1936	House, 4611 Wilson Boulevard	4611 Wilson Boulevard
000-7899	1936	El Ranchero	4617 Wilson Boulevard
000-7900	1936	House, 4625 Wilson Boulevard	4625 Wilson Boulevard
000-7901	1936	House, 809 Abingdon Street, North	809 North Abingdon Street
000-7903	1936	House, 817 Abingdon Street, North	817 North Abingdon Street
000-7904	1936	House, 821 Abingdon Street, North	821 North Abingdon Street
000-7905	1936	House, 825 Abingdon Street, North	825 North Abingdon Street
000-7906	1936	House, 829 Abingdon Street, North	829 North Abingdon Street
000-7907	1936	House, 839 Abingdon Street, North	839 North Abingdon Street

Inventory of all properties, sorted by date			
DHR Id #	Date	Resource Name	Address
000-7908	1936	House, 843 Abingdon Street, North	843 North Abingdon Street
000-7911	1936	House, 846 Abingdon Street, North	846 North Abingdon Street
000-7912	1936	House, 842 Abingdon Street, North	842 North Abingdon Street
000-7913	1936	House, 838 North Abingdon Street	838 North Abingdon Street
000-7914	1936	House, 834 Abingdon Street, North	834 North Abingdon Street
000-7915	1936	House, 830 Abingdon Street, North	830 North Abingdon Street
000-7916	1936	House, 824 Abingdon Street, North	824 North Abingdon Street
000-7917	1936	House, 810 Abingdon Street, North	810 North Abingdon Street
000-7918	1936	House, 814 Abingdon Street, North	814 North Abingdon Street
000-7919	1936	House, 4704 8th Road North	4704 8th Road North
000-7920	1936	House, 4710 8th Road North	4710 8th Road North
000-7921	1936	House, 4714 8th Road North	4714 8th Road North
000-7922	1936	House, 815 Buchanan Street, North	815 North Buchanan Street
000-7923	1936	House, 4721 Wilson Boulevard	4721 Wilson Boulevard
000-7924	1936	House, 4719 Wilson Boulevard	4719 Wilson Boulevard
000-7925	1936	House, 4709 Wilson Boulevard	4709 Wilson Boulevard
000-7926	1936	House, 4703 Wilson Boulevard	4703 Wilson Boulevard
000-7946	1936	House, 855 Abingdon Street, North	855 North Abingdon Street
000-7947	1936	House, 859 Abingdon Street, North	859 North Abingdon Street
000-7948	1936	House, 863 Abingdon Street, North	863 North Abingdon Street
000-7949	1936	House, 867 Abingdon Street, North	867 North Abingdon Street
000-7951	1936	House, 877 Abingdon Street, North	877 North Abingdon Street
000-7952	1936	Apartment Building, 4800 9th Street North	4800 9th Street North
000-7952	1936	House, 4820 9th Street North	4820 9th Street North
	1930	Twin Dwelling, 4824-4826 9th Street North	
000-7955	1936	-	4824 4826 9th Street North
000-7958 000-7965	1936	House, 4810A Burlington Street, North	4810 A North Burlington Street 4801 9th Street North
		Multiple Dwelling, 4801 9th Street North	
000-7966	1936	Twin Dwelling, 4815-4817 9th Street North	4815 4817 9th Street North
000-7967	1936	Twin Dwelling, 4819-4821 9th Street North	4819 4821 9th Street North
000-7968	1936	Twin Dwelling, 4823-4825 9th Street North	4823 4825 9th Street North
000-7969	1936	Twin Dwelling, 4827-4829 9th Street North	4827 4829 9th Street North
000-7970	1936	Twin Dwelling, 4831-4833 9th Street North	4831 4833 9th Street North
000-7971	1936	Twin Dwelling, 4835-4837 9th Street North	4835 4837 9th Street North
000-7972	1936	Twin Dwelling, 4839-4841 9th Street North	4839 4841 9th Street North
000-7973	1936	Twin Dwelling, 4843-4845 9th Street North	4843 4845 9th Street North
000-7974	1936	Twin Dwelling, 4847-4849 9th Street North	4847 4849 9th Street North
000-7979	1936	House, 4846 North 9th Street	4846 North 9th Street
000-7980	1936	Multiple Dwelling, 4840-4842 North 9th Street	4840 4842 North 9th Street
000-7984	1936	Single Dwelling, 703 North Wakefield Street	703 North Wakefield Street
000-7996	1936	House, 4603 Carlin Springs Road, North	4603 North Carlin Springs Road
000-7997	1936	House, 512 Wakefield Street, North	512 North Wakefield Street
000-7998	1936	House, 516 Wakefield Street, North	516 North Wakefield Street
000-7999	1936	House, 600 Wakefield Street, North	600 North Wakefield Street
000-8000	1936	House, 604 Wakefield Street, North	604 North Wakefield Street
000-8001	1936	House, 608 Wakefield Street, North	608 North Wakefield Street

Inventory of all properties, sorted by date			
DHR Id #	Date	Resource Name	Address
000-8002	1936	House, 612 Wakefield Street, North	612 North Wakefield Street
000-8006	1936	House, 708 Wakefield Street, North	708 North Wakefield Street
000-8014	1936	House, 4619 7th Road North	4619 7th Road North
000-8016	1936	House, 4611 7th Road North	4611 7th Road North
000-8017	1936	House, 4610 7th Road North	4610 7th Road North
000-8018	1936	House, 4614 7th Road North	4614 7th Road North
000-8019	1936	House, 4618 7th Road North	4618 7th Road North
000-8020	1936	House, 719 Abingdon Street, North	719 North Abingdon Street
000-8021	1936	House, 715 Abingdon Street, North	715 North Abingdon Street
000-8027	1936	House, 612 Abingdon Street, North	612 North Abingdon Street
000-8028	1936	House, 616 Abingdon Street, North	616 North Abingdon Street
000-8029	1936	House, 620 Abingdon Street, North	620 North Abingdon Street
000-8020	1936	House, 624 Abingdon Street, North	824 North Abingdon Street
000-8030	1930	House, 624 Abingdon Street, North	628 North Abingdon Street
000-8031	1936	House, 714 Abingdon Street, North	714 North Abingdon Street
000-8035	1936	House, 726 Abingdon Street, North	726 North Abingdon Street
000-8036	1936	House, 730 Abingdon Street, North	730 North Abingdon Street
000-8041	1936	House, 747 Albemarle Street, North	747 North Albemarle Street
000-8042	1936	House, 743 Albemarle Street, North	743 North Albemarle Street
000-8043	1936	House, 739 Albemarle Street, North	739 North Albemarle Street
000-8044	1936	House, 735 Albemarle Street, North	735 North Albemarle Street
000-8045	1936	House, 727 Albemarle Street, North	727 North Albemarle Street
000-8046	1936	House, 731 Albemarle Street, North	731 North Albemarle Street
000-8048	1936	House, 719 Albemarle Street, North	719 North Albemarle Street
000-8049	1936	House, 4716 7th Road North	4716 7th Road North
000-8056	1936	House, 4727 7th Road North	4727 7th Road North
000-8058	1936	House, 744 Albemarle Street, North	744 North Albemarle Street
000-8059	1936	House, 748 Albemarle Street, North	748 North Albemarle Street
000-8060	1936	House, 752 Albemarle Street, North	752 North Albemarle Street
000-8062	1936	House, 4724 Wilson Boulevard	4724 Wilson Boulevard
000-8063	1936	House, 4728 Wilson Boulevard	4728 Wilson Boulevard
000-8075	1936	House, 4818 Wilson Boulevard	4818 Wilson Boulevard
000-8076	1936	House, 4822 Wilson Boulevard	4822 Wilson Boulevard
000-8078	1936	House, 749 George Mason Drive, North	749 North George Mason Drive
000-8079	1936	House, 735 George Mason Drive, North	735 North George Mason Drive
000-8080	1936	House, 729 George Mason Drive, North	729 North George Mason Drive
000-8081	1936	House, 725 George Mason Drive, North	725 North George Mason Drive
000-8083	1936	House, 709 George Mason Drive, North	709 North George Mason Drive
000-8084	1936	House, 701 George Mason Drive, North	701 North George Mason Drive
000-8085	1936	House, 4901 7th Street, North	4901 7th Street North
000-8085	1936	House, 716 Buchanan Street, North	716 North Buchanan Street
000-8087	1936	House, 726 Buchanan Street, North	726 North Buchanan Street
000-8091	1930		720 North Buchanan Street
		House, 734 Buchanan Street, North	
000-8092	1936	House, 738 Buchanan Street, North	738 North Buchanan Street
000-8118	1936	House, 1610 Kirkwood Road, North	1610 North Kirkwood Road

Inventory of all properties, sorted by date			
DHR Id #	Date	Resource Name	Address
000-8119	1936	House, 1606 Kirkwood Road, North	1606 North Kirkwood Road
000-8121	1936	House, 1510 Kirkwood Road, North	1510 North Kirkwood Road
000-8124	1936	House, 3409 15th Street North	3409 15th Street North
000-8125	1936	House, 3411 15th Street North	3411 15th Street North
000-8134	1936	House, 1413 Monroe Street, North	1413 North Monroe Street
000-8138	1936	House, 1409 Nelson Street, North	1409 North Nelson Street
000-8144	1936	House, 3705 14th Street North	3705 14th Street North
000-8146	1936	House, 3701 14th Street North	3701 14th Street North
000-8149	1936	House, 3614 14th Street North	3614 14th Street North
000-8150	1936	House, 3610 14th Street North	3610 14th Street North
000-8152	1936	House, 3602 14th Street North	3602 14th Street North
000-8153	1936	House, 3600 14th Street North	3600 14th Street North
000-8154	1936	House, 3590 14th Street North	3590 14th Street North
000-8155	1936	House, 3528 14th Street. North	3528 14th Street North
000-8156	1936	House, 3520 14th Street North	3520 14th Street North
000-8159	1936	House, 3450 14th Street North	3450 14th Street North
000-8170	1936	House, 3501 13th Street North	3501 13th Street North
000-8170	1936	House, 3518 13th Street North	3518 13th Street North
000-8174	1936	House, 3514 13th Street North	3514 13th Street North
000-8175	1936	House, 3436 12th Road North	3436 12th Road North
000-8180	1930	House, 3440 12th Road North	3440 12th Road North
000-8187	1930	Twin Dwelling, 1214-1216 Lincoln Street, North	1214 1216 North Lincoln Street
000-8191		-	3713 13th Street North
	1936	House, 3713 13th Street North	
000-8208	1936	House, 3805 13th Street North	3805 13th Street North
000-8210	1936	House, 3811 13th Street North	3811 13th Street North
000-8219	1936	House, 3804 13th Street North	3804 13th Street North
000-8239	1936	House, 1213 Nelson Street, North	1213 North Nelson Street
000-8246	1936	House, 1314 Stafford Street, North	1314 North Stafford Street
000-8248	1936	House, 1306 Stafford Street, North	1306 North Stafford Street
000-8253	1936	House, 1220 Stafford Street, North	1220 North Stafford Street
000-8256	1936	House, 1215 Stuart Street, North	1215 North Stuart Street
000-8265	1936	House, 1305 Stuart Street, North	1305 North Stuart Street
000-8266	1936	House, 1309 Stuart Street, North	1309 North Stuart Street
000-8267	1936	House, 1313 Stuart Street, North	1313 North Stuart Street
000-8268	1936	House, 1317 Stuart Street, North	1317 North Stuart Street
000-8269	1936	House, 1321 Stuart Street, North	1321 North Stuart Street
000-8270	1936	House, 1325 Stuart Street, North	1325 North Stuart Street
000-8271	1936	House, 1327 Stuart Street, North	1327 North Stuart Street
000-8272	1936	House, 1324 Stuart Street, North	1324 North Stuart Street
000-8273	1936	House, 1320 Stuart Street, North	1320 North Stuart Street
000-8274	1936	House, 1316 Stuart Street, North	1316 North Stuart Street
000-8275	1936	House, 1310 Stuart Street, North	1310 North Stuart Street
000-8276	1936	House, 1304 Stuart Street, North	1304 North Stuart Street
000-8277	1936	House, 1300 Stafford Street, North	1300 North Stafford Street
000-8281	1936	House, 1224 Stuart Street, North	1224 North Stuart Street

	-	all properties, sorted by date	
DHR Id #	Date	Resource Name	Address
000-8286	1936	House, 1221 Taylor Street, North	1221 North Taylor Street
000-8288	1936	House, 1229 Taylor Street, North	1229 North Taylor Street
000-8290	1936	House, 1235 Taylor Street, North	1235 North Taylor Street
000-8292	1936	House, 1243 Taylor Street, North	1243 North Taylor Street
000-8294	1936	House, 1301 Taylor Street, North	1301 North Taylor Street
000-8295	1936	House, 1305 Taylor Street, North	1305 North Taylor Street
000-8297	1936	House, 1313 Taylor Street, North	1313 North Taylor Street
000-8298	1936	House, 1317 Taylor Street, North	1317 North Taylor Street
000-8299	1936	House, 1321 Taylor Street, North	1321 North Taylor Street
000-8303	1936	House, 1304 Taylor Street North	1304 North Taylor Street
000-8304	1936	House, 1300 Taylor Street, North	1300 North Taylor Street
000-8308	1936	House, 1236 Taylor Street, North	1236 North Taylor Street
000-8310	1936	House, 1228 Taylor Street, North	1228 North Taylor Street
000-8323	1936	House, 1249 Utah Street, North	1249 North Utah Street
000-8325	1936	House, 1307 Utah Street, North	1307 North Utah Street
00-8352	1936	House, 1239 North Vermont Street	1239 North Vermont Street
000-8354	1936	House, 1247 North Vermont Street	1247 North Vermont Street
000-8358	1936	House, 1234 North Vermont Street	1234 North Vermont Street
000-8364	1936	House, 1217 North Vernon Street	1217 North Vernon Street
000-8368	1936	House, 1245 North Vernon Street	1245 North Vernon Street
000-8394	1936	House, 1414 Vernon Street, North	1414 North Vernon Street
000-8469	1936	Cemetery of Mt. Salvation Baptist Church, 1961 North Culpeper	1961 North Culpeper Street
000-8676	1936	Street House, 1308 North Frederick Street	1308 North Frederick Street
000-8695	1936	House, 1142 North Harrison Street	1142 North Harrison Street
000-8740	1936	House, 1418 Edison Street, North	1418 North Edison Street
00-8763	1936	House, 1111 Jefferson Street, North	1111 North Jefferson Street
000-8815	1936	House, 5627 8th Street North	5627 8th Street North
000-8820	1936	House, 5627 7th Street North	5627 7th Street North
00-7889	1937	House, 838 Woodrow Street, North	838 North Woodrow Street
000-7890	1937	House, 834 Woodrow Street, North	834 North Woodrow Street
000-8110	1937	House, 611 George Mason Drive, North	611 North George Mason Drive
000-8738	1937	House, 1510 George Mason Drive, North	1510 North George Mason Drive
000-8831	1937	House, 5009 13th Street North	5009 13th Street North
000-7832	1938	Monroe Courts	1036 1062 North Monroe Street
000-7832	1938	Rowhouses, 1061-1067 Nelson Street, North	1061 1067 North Nelson Street
00-7833	1938	Rowhouses, 1033-1055 Monroe Street, North	1033 North Monroe Street
00-7834	1938		823 North Woodrow Street
		House, 823 Woodrow Street, North	
00-7886	1938	House, 827 Woodrow Street, North	827 North Woodrow Street
000-7887	1938	House, 835 Woodrow Street, North	835 North Woodrow Street
000-7888	1938	House, 839 Woodrow Street, North	839 North Woodrow Street
000-7902	1938	House, 815 Abingdon Street, North	815 North Abingdon Street
00-7909	1938	House, 847 Abingdon Street, North	847 North Abingdon Street
000-7910	1938	House, 851 North Abingdon Street	851 North Abingdon Street
000-7941	1938	House, 866 Abingdon Street, North	866 North Abingdon Street

Inventory of all properties, sorted by date			
DHR Id #	Date	Resource Name	Address
000-8126	1938	House, 3412 15th Street North	3412 15th Street North
000-8199	1938	House, 3904 14th Street North	3904 14th Street North
000-8326	1938	House, 1311 Utah Street, North	1311 North Utah Street
000-8282	1939	House, 1220 Stuart Street, North	1220 North Stuart Street
000-8301	1939	House, 1312 Taylor Street, North	1312 North Taylor Street
000-7831	1940	Rowhouses, 1041-1057 Nelson Street, North	1041 1057 North Nelson Street
000-7835	1940	Service Station, 3444 Washington Boulevard	3444 Washington Boulevard
000-7842	1940	House, 1205 Stuart Street, North	1205 North Stuart Street
000-7843	1940	House, 1209 Stuart Street, North	1209 North Stuart Street
000-7845	1940	House, 1206 Stuart Street, North	1206 North Stuart Street
000-7847	1940	Multiple Dwelling, 1201 Taylor Street, North	1201 North Taylor Street
000-7849	1940	House, 1211 Taylor Street, North	1211 North Taylor Street
000-7872	1940	House, 1184 Vermont Street, North	1184 North Vermont Street
000-7873	1940	Service Station, 4530 Glebe Road, North	4530 North Glebe Road
000-7882	1940	Multiple Dwelling, 4525-4527 Wilson Boulevard	4525 4527 Wilson Boulevard
000-7883	1940	Multiple Dwelling, 815 Woodrow Street, North	815 North Woodrow Street
000-7894	1940	House, 818 Woodrow Street, North	818 North Woodrow Street
000-7896	1940	House, 800 Woodrow Street, North	800 North Woodrow Street
000-7935	1940	House, 829 Buchanan Street, North	829 North Buchanan Street
000-7936	1940	House, 835 Buchanan Street, North	835 North Buchanan Street
000-7937	1940	House, 839 Buchanan Street, North	839 North Buchanan Street
000-7938	1940	House, 843 Buchanan Street, North	843 North Buchanan Street
000-7939	1940	House, 878 Abingdon Street, North	878 North Abingdon Street
000-7940	1940	House, 870 Abingdon Street, North	870 North Abingdon Street
000-7942	1940	House, 862 Abingdon Street, North	862 North Abingdon Street
000-7943	1940	House, 858 Abingdon Street, North	858 North Abingdon Street
000-7944	1940	House, 854 Abingdon Street, North	854 North Abingdon Street
000-7945	1940	House, 850 Abingdon Street, North	850 North Abingdon Street
000-7960	1940	Twin Dwelling, 853-855 North Burlington Street	853 855 North Burlington Street
000-7961	1940	Twin Dwelling, 844-846 North Burlington Street	844 846 North Burlington Street
000-7962	1940	Twin Dwelling, 848-850 North Burlington Street	848 850 North Burlington Street
000-7963	1940	Twin Dwelling, 852-854 North Burlington Street	852 854 North Burlington Street
000-7964	1940	Twin Dwelling, 856-858 North Burlington Street	856 858 North Burlington Street
000-7975	1940	Multiple Dwelling, 4842 Fairfax Drive	4842 Fairfax Drive
000-7975	1940	Multiple Dwelling, Fairfax Drive Apartments, 4832 Fairfax Drive	4832 Fairfax Drive
000-7977	1940	Multiple Dwelling, Fairfax Drive Apartments, 4832 Fairfax Drive Multiple Dwelling, Fairfax Drive Apartments, 4822 Fairfax Drive	4832 Fairfax Drive
	1940		
000-7991		House, 609 Wakefield Street, North	609 North Wakefield Street
000-7995	1940	House, 4607 Carlin Springs Road, North	4607 North Carlin Springs Road
000-8004	1940	Multiple Dwelling, 700 Wakefield Street, North	700 North Wakefield Street
000-8005	1940	Multiple Dwelling, 704 Wakefield Street, North	704 North Wakefield Street
000-8007	1940	Multiple Dwelling, 712 Wakefield Street, North	712 North Wakefield Street
000-8015	1940	House, 4615 7th Road North	4615 7th Road North
000-8022	1940	House, 711 Abingdon Street, North	711 North Abingdon Street
000-8025	1940	House, 604 Abingdon Street, North	604 North Abingdon Street
000-8026	1940	House, 608 Abingdon Street, North	608 North Abingdon Street

Inventory of all properties, sorted by date			
DHR Id #	Date	Resource Name	Address
000-8061	1940	House, 4720 Wilson Boulevard	4720 Wilson Boulevard
000-8064	1940	House, 4732 Wilson Boulevard	4732 Wilson Boulevard
000-8067	1940	House, 745 Buchanan Street, North	745 North Buchanan Street
000-8068	1940	House, 741 Buchanan Street, North	741 North Buchanan Street
000-8071	1940	House, 729 Buchanan Street, North	729 North Buchanan Street
000-8072	1940	House, 725 Buchanan Street, North	725 North Buchanan Street
000-8077	1940	House, 741 George Mason Drive, North	741 North George Mason Drive
000-8082	1940	House, 715 George Mason Drive, North	715 North George Mason Drive
000-8093	1940	House, 4813 7th Street North	4813 7th Street North
000-8094	1940	House, 4809 7th Street North	4809 7th Street North
000-8095	1940	House, 4805 7th Street North	4805 7th Street North
000-8097	1940	House, 629 Buchanan Street, North	629 North Buchanan Street
000-8102	1940	House, 609 Buchanan Street, North	609 North Buchanan Street
000-8103	1940	House, 605 Buchanan Street, North	605 North Buchanan Street
000-8105	1940	House, 529 George Mason Drive, North	529 North George Mason Drive
000-8107	1940	House, 535 George Mason Drive, North	535 North George Mason Drive
000-8137	1940	House, 1405 Nelson Street, North	1405 North Nelson Street
000-8137	1940	House, 3703 14th Street North	3703 14th Street North
000-8143	1940	House, 1401 Nelson Street, North	1401 North Nelson Street
000-8148	1940	House, 3618 14th Street North	3618 14th Street North
000-8151	1940	House, 3607 14th Street North	3607 14th Street North
000-8158	1940	House, 3454 14th Street North	3454 14th Street North
000-8162	1940	House, 3509 14th Street North	3509 14th Street North
000-8167	1940	House, 3453 13th Street North	3453 13th Street North
000-8173	1940	House, 3519 13th Street North	3519 13th Street North
000-8189	1940	Commercial Building, 3471 Washington Boulevard	3471 Washington Boulevard
000-8190	1940	Twin Dwelling, 1210-1212 Lincoln Street, North	1210 1212 North Lincoln Street
000-8192	1940	Twin Dwelling, 1218-1220 Lincoln Street, North	1218 1220 North Lincoln Street
000-8193	1940	Twin Dwelling, 1222-1224 Lincoln Street, North	1222 1224 North Lincoln Street
000-8194	1940	Twin Dwelling, 1226-1228 Lincoln Street, North	1226 1228 North Lincoln Street
000-8212	1940	House, 3819 13th Street North	3819 13th Street North
000-8224	1940	House, 1220 Nelson Street, North	1220 North Nelson Street
000-8238	1940	House, 1209 Nelson Street, North	1209 North Nelson Street
000-8240	1940	House, 1215 Nelson Street, North	1215 North Nelson Street
000-8247	1940	House, 1310 Stafford Street, North	1310 North Stafford Street
000-8252	1940	House, 1224 Stafford Street, North	1224 North Stafford Street
000-8257	1940	House, 1219 Stuart Street, North	1219 North Stuart Street
000-8258	1940	House, 1223 Stuart Street, North	1223 North Stuart Street
000-8259	1940	House, 1229 Stuart Street, North	1229 North Stuart Street
000-8260	1940	House, 1233 Stuart Street, North	1233 North Stuart Street
000-8261	1940	House, 1237 Stuart Street, North	1237 North Stuart Street
000-8262	1940	House, 1243 Stuart Street, North	1243 North Stuart Street
000-8278	1940	House, 1248 Stuart Street, North	1248 North Stuart Street
000-8280	1940	House, 1228 Stuart Street, North	1228 North Stuart Street
000-8284	1940	House, 1212 Stuart Street, North	1212 North Stuart Street

Inventory of all properties, sorted by date			
DHR Id #	Date	Resource Name	Address
000-8285	1940	House, 1219 Taylor Street, North	1219 North Taylor Street
000-8289	1940	House, 1233 Taylor Street, North	1233 North Taylor Street
000-8296	1940	House, 1309 Taylor Street, North	1309 North Taylor Street
000-8300	1940	House, 1316 Taylor Street, North	1316 North Taylor Street
000-8302	1940	House, 1308 Taylor Street, North	1308 North Taylor Street
000-8305	1940	House, 1248 Taylor Street, North	1248 North Taylor Street
000-8307	1940	House, 1240 Taylor Street, North	1240 North Taylor Street
000-8311	1940	House, 1226 Taylor Street, North	1226 North Taylor Street
000-8313	1940	House, 1220 Taylor Street, North	1220 North Taylor Street
000-8314	1940	House, 1216 Taylor Street, North	1216 North Taylor Street
000-8315	1940	House, 1212 Taylor Street, North	1212 North Taylor Street
000-8318	1940	House, 1225 Utah Street, North	1225 North Utah Street
000-8319	1940	House, 1223 Utah Street, North	1227 North Utah Street
000-8317	1940	House, 1302 Utah Street, North	1302 North Utah Street
000-8327	1940	House, 4301 Washington Boulevard	4301 Washington Boulevard
000-8329	1940	House, 1244 North Utah Street	1244 North Utah Street
			1244 North Utah Street
000-8336	1940	House, 1240 North Utah Street	
000-8344	1940	House, 1200 North Utah Street	1200 North Utah Street
000-8367	1940	House, 1235 North Vernon Street	1235 North Vernon Street
000-8405	1940	House, 1420 North Vermont Street	1420 North Vermont Street
000-8635	1940	House, 4900 Washington Boulevard	4900 Washington Boulevard
000-8047	1941	House, 723 Albemarle Street, North	723 North Albemarle Street
000-8050	1941	House, 4720 7th Road North	4720 7th Road North
000-8051	1941	House, 4724 7th Road North	4724 7th Road North
000-8052	1941	House, 4738 7th Road North	4738 7th Road North
000-8053	1941	House, 4732 7th Road North	4732 7th Road North
000-8054	1941	House, 4736 7th Road North	4736 7th Road North
000-8065	1941	House, 4736 Wilson Boulevard	4736 Wilson Boulevard
000-8069	1941	House, 737 Buchanan Street, North	737 North Buchanan Street
000-8070	1941	House, 733 Buchanan Street, North	733 North Buchanan Street
000-8090	1941	House, 730 Buchanan Street, North	730 North Buchanan Street
000-8099	1941	House, 621 Buchanan Street, North	621 North Buchanan Street
000-8100	1941	House, 617 Buchanan Street, North	617 North Buchanan Street
000-8287	1941	House, 1227 Taylor Street, North	1227 North Taylor Street
000-7957	1942	Twin Dwelling. 4836-4838 9th Street North	4836 4838 9th Street North
000-8104	1942	House, 601 Buchanan Street, North	601 North Buchanan Street
000-8105	1942	House, 521 Buchanan Street, North	521 North Buchanan Street
000-8101	1943	House, 613 Buchanan Street, North	613 North Buchanan Street
000-7825	1945	Apartments, 1123-1125 Randolph Street, North	1123 1125 North Randolph Street
000-7827	1945	Tax Matters Associates	954 956 North Monroe Street
000-7836	1945	Funeral Home, 3901 Fairfax Drive	3901 Fairfax Drive
000-7844	1945	House, 1210 Stuart Street, North	1210 North Stuart Street
000-7950	1945	House, 871 Abingdon Street, North	871 North Abingdon Street
000-7959	1945	Twin Dwelling, 857-859 North Burlington Street	857 859 North Burlington Street
000-7990	1945	Single Dwelling, 613 North Wakefield Street	613 North Wakefield Street
000-7990	1945	Single Dwenning, 015 Norui Wakenelu Sueet	

Inventory of all properties, sorted by date			
DHR Id #	Date	Resource Name	Address
000-7992	1945	House, 605 Wakefield Street, North	605 North Waklefield Street
000-7993	1945	House, 601 Wakefield Street, North	601 North Wakefield Street
000-8055	1945	House, 4731 7th Road North	4731 7th Road North
000-8057	1945	House, 730 Albemarle Street, North	730 North Albemarle Street
000-8096	1945	House, 4801 7th Street North	4801 7th Street North
000-8108	1945	House, 601 George Mason Drive, North	601 North George Mason Drive
000-8109	1945	House, 607 George Mason Drive, North	607 North George Mason Drive
000-8112	1945	House, 621 George Mason Drive, North	621 North George Mason Drive
000-8113	1945	House, 4812 7th Street North	4812 7th Street North
000-8114	1945	House. 4806 7th Street North	4806 7th Street North
000-8115	1945	House, 4800 7th Street North	4800 7th Street North
000-8116	1945	House, 618 Buchanan Street, North	618 North Buchanan Street
000-8117	1945	House, 610 Buchanan Street, North	610 North Buchanan Street
000-8216	1945	House, 3820 13th Street North	3820 13th Street North
000-8217	1945	House, 3816 13th Street North	3816 13th Street North
000-8221	1945	Multiple Dwelling, 3712 13th Street North	3712 13th Street North
000-8222	1945	Multiple Dwelling, 1230 Nelson Street, North	1230 North Nelson Street
000-8263	1945	House, 1247 Stuart Street, North	1247 North Stuart Street
000-8264	1945	House, 1301 Stuart Street, North	1301 North Stuart Street
000-8279	1945	House, 1240 Stuart Street, North	1240 North Stuart Street
000-8283	1945	House, 1216 Stuart Street, North	1216 North Stuart Street
000-8291	1945	House, 1239 Taylor Street, North	1239 North Taylor Street
000-8293	1945	House, 1237 Taylor Street, North	1247 North Taylor Street
000-8205	1945	House, 1247 Taylor Street, North	1244 North Taylor Street
000-8300	1945	House, 1222 Taylor Street, North	1222 North Taylor Street
000-8312	1945	House, 1222 Taylor Street, North House, 1243 North Vermont Street	1243 North Vermont Street
000-8355	1945		1305 North Vermont Street
		House, 1305 North Vermont Street	
000-8369	1945	Multiple Dwelling, 4507 Washington Boulevard	4507 Washington Boulevard
000-8762	1945	House, 5542 11th Road, North	5542 11th Road, North
000-8139	1946	House, 1413 Nelson Street, North	1413 North Nelson Street
000-8141	1946	House, 1414 Nelson Street, North	1414 North Nelson Street
000-8142	1946	House, 1410 Nelson Street, North	1410 North Nelson Street
000-8143	1946	House, 3709 14th Street North	3709 14th Street North
000-7866	1947	House, 1129 Utah Street, North	1129 North Utah Street
000-8160	1947	House, 3519 14th Street North	3519 14th Street North
000-8161	1947	House, 3515 14th Street North	3515 14th Street North
000-8365	1947	House, 1223 North Vernon Street	1223 North Vernon Street
000-8111	1948	House, 615 George Mason Drive, North	615 North George Mason Drive
000-7840	1950	Multiple Dwelling, 1032 Stafford Street, North	1032 North Stafford Street
000-7846	1950	Multiple Dwelling, 1200 Stuart Street, North	1200 North Stuart Street
000-7978	1950	Multiple Dwelling, 4800 Fairfax Drive	4800 Fairfax Drive
000-8086	1950	House, 710 Buchanan Street, North	710 North Buchanan Street
000-8098	1950	House, 734 Albemarle Street, North	734 North Albemarle Street
000-8140	1950	House, 1418 Nelson Street, North	1418 North Nelson Street
000-8163	1950	House, 1636 Kirkwood Road, North	1636 North Kirkwood Road

DHR Id #	Date	Resource Name	Address
000-8196	1950	School, 1501 Lincoln Street, North	1501 North Lincoln Street
000-8232	1950	Multiple Dwelling, 3909 Washington Boulevard	3909 Washington Boulevard
000-8237	1950	House, 1225 Quincy Street, North	1225 North Quincy Street
000-8251	1950	House, 1232 Stafford Street, North	1232 North Stafford Street
000-8321	1950	House, 1237 Utah Street, North	1237 North Utah Street
000-8330	1950	House, 4301 Washington Boulevard	4301 Washington Boulevard
000-8331	1950	House, 4305 Washington Boulevard	4305 Washington Boulevard
000-8339	1950	Multiple Dwelling, 1226 North Utah Street	1226 North Utah Street
000-8345	1950	Multiple Dwelling, 4411 Washington Street	4411 Washington Street
000-8362	1952	American Legion Post Number 139, 3445 Washington Boulevard	3445 Washington Boulevard
000-8120	1954	House, 1600 16th Street, North	1600 16th Street North
000-8438	1960	House, 3324 Lorcom Lane	3324 Lorcom Lane
000-8832	1960	House, 100 Irving Street, North	100 North Irving Street
000-8414	1965	House, 311 Barton Street, North	311 North Barton Street
000-8828	1965	Commercial Building, 921 Jackson Street, North	921 North Jackson Street
000-8416	1970	House, 3003 Arlington Boulevard	3003 Arlington Boulevard
000-8829	1970	House, 3233 Arlington Boulevard	3233 Arlington Boulevard
000-8417	1980	House, 3120 2nd Road North	3120 2nd Road North
000-8419	1980	House, 923 Barton Street, North	923 North Barton Street
000-8830	1980	House, 3201 1st Place North	3201 1st Place North
000-8415	1990	House, 3121 1st Street North	3121 1st Street North
000-8413	1995	House, 20 Fenwick Street, North	20 North Fenwick Street
000-8827	1995	House, 105 Oakland Street, North	105 North Oakland Street
000-8418	2000	Rowhouses, 1901-1917 9th Street North	1901 1917 9th Street North

Inventory of all properties, showing date, sorted by ID number				
DHR Id #	Date	Resource Name	Address	
000-5787	1875	House, 5151 14th Street North	5151 14th Street North	
000-7823	1920	House, 4017 11th Street North	4017 11th Street North	
000-7824	1908	House, 4011 11th Street North	4011 11th Street North	
000-7825	1945	Apartments, 1123-1125 Randolph Street, North	1123 1125 North Randolph Street	
000-7826	1930	Multiple Dwelling, 4030 Washington Boulevard	4030 Washington Boulevard	
000-7827	1945	Tax Matters Associates	954 956 North Monroe Street	
000-7828	1930	House, 1002 Monroe Street, North	1002 North Monroe Street	
00-7829	1920	House, 1003 Nelson Street, North	1003 North Nelson Street	
000-7830	1920	Commercial Building, 1019 Nelson Street, North	1019 North Nelson Street	
000-7831	1940	Rowhouses, 1041-1057 Nelson Street, North	1041 1057 North Nelson Street	
000-7832	1938	Monroe Courts	1036 1062 North Monroe Street	
000-7833	1938	Rowhouses, 1061-1067 Nelson Street, North	1061 1067 North Nelson Street	
000-7834	1938	Rowhouses, 1033-1055 Monroe Street, North	1033 North Monroe Street	
000-7835	1940	Service Station, 3444 Washington Boulevard	3444 Washington Boulevard	
000-7836	1945	Funeral Home, 3901 Fairfax Drive	3901 Fairfax Drive	
000-7837	1930	House, 1016 Randolph Street, North	1016 North Randolph Street	
00-7838	1918	Central Methodist Church South	4201 North Fairfax Drive	
00-7839	1935	House, 1021 Stafford Street, North	1021 North Stafford Street	
00-7840	1950	Multiple Dwelling, 1032 Stafford Street, North	1032 North Stafford Street	
00-7841	1930	House, 1206 Stafford Street, North	1206 North Stafford Street	
000-7842	1940	House, 1205 Stuart Street, North	1205 North Stuart Street	
000-7843	1940	House, 1209 Stuart Street, North	1209 North Stuart Street	
000-7844	1945	House, 1210 Stuart Street, North	1210 North Stuart Street	
000-7845	1940	House, 1206 Stuart Street, North	1206 North Stuart Street	
00-7846	1950	Multiple Dwelling, 1200 Stuart Street, North	1200 North Stuart Street	
00-7847	1940	Multiple Dwelling, 1201 Taylor Street, North	1201 North Taylor Street	
00-7848	1936	House, 1207 Taylor Street, North	1207 North Taylor Street	
00-7849	1940	House, 1211 Taylor Street, North	1211 North Taylor Street	
00-7850	1895	House, 4210 Washington Boulevard	4210 Washington Boulevard	
00-7851	1935	House, 1141 Stuart Street, North	1141 North Stuart Street	
00-7852	1930	House, 1137 Stuart Street, North	1137 North Stuart Street	
00-7853	1930	Duplex, 1133 Stuart Street, North	1133 North Stuart Street	
00-7854	1930	House, 1106 Stuart Street, North	1106 North Stuart Street	
00-7855	1920	House, 1110 Stuart Street, North	1110 North Stuart Street	
00-7855	1920	House, 1114 Stuart Street, North	1114 North Stuart Street	
00-7857	1920	House, 1118 Stuart Street, North	1114 North Stuart Street	
00-7858	1920	House, 1120 Stuart Street, North	1120 North Stuart Street	
00-7859	1930	House, 1120 Stuart Street, North	1124 North Stuart Street	
		Multiple Dwelling, 1128 Stuart Street, North	1124 North Stuart Street	
00-7860	1925 1920		1128 North Stuart Street	
00-7861		House, 1132 Stuart Street, North		
000-7862	1930	House, 1138 Stuart Street, North	1138 North Stuart Street	
00-7863	1935	Commercial Building and Dwelling, 1142-1144 Stuart Street, North	1142 1144 North Stuart Street	
00-7864	1935	Commercial Building, 4332 Washington Boulevard	4332 Washingotn Boulevard	

Inventory of all properties, showing date, sorted by ID number			
DHR Id #	Date	Resource Name	Address
000-7865	1925	House, 1101 Taylor Street, North	1101 North Taylor Street
000-7866	1947	House, 1129 Utah Street, North	1129 North Utah Street
000-7867	1915	House, 1109 Utah Street, North	1109 North Utah Street
000-7868	1915	House, 1101 Utah Street, North	1101 North Utah Street
000-7869	1936	House, 1142 Utah Street, North	1142 North Utah Street
000-7870	1936	House, 1144 Utah Street, North	1144 North Utah Street
000-7871	1936	House, 1131 Vermont Street, North	1131 North Vermont Street
000-7872	1940	House, 1184 Vermont Street, North	1184 North Vermont Street
000-7873	1940	Service Station, 4530 Glebe Road, North	4530 North Glebe Road
000-7874	1936	Commercial Building, 1105 Glebe Road, North	1105 North Glebe Road
000-7875	1936	House, 823 Wakefield Street, North	823 North Wakefield Street
000-7876	1936	House, 836 Wakefield Street, North	836 North Wakefield Street
000-7877	1936	House, 832 Wakefield Street, North	832 North Wakefield Street
000-7878	1930		828 North Wakefield Street
000-7878	1930	House, 828 Wakefield Street, North House, 824 Wakefield Street, North	824 North Wakefield Street
000-7880	1930	House, 820 Wakefield Street, North	820 North Wakefield Street
000-7881	1920	House, 816 Wakefield Street, North	816 North Wakefield Street
000-7882	1940	Multiple Dwelling, 4525-4527 Wilson Boulevard	4525 4527 Wilson Boulevard
000-7883	1940	Multiple Dwelling, 815 Woodrow Street, North	815 North Woodrow Street
000-7884	1910	House, 817 Woodrow Street, North	817 North Woodrow Street
000-7885	1938	House, 823 Woodrow Street, North	823 North Woodrow Street
000-7886	1938	House, 827 Woodrow Street, North	827 North Woodrow Street
000-7887	1938	House, 835 Woodrow Street, North	835 North Woodrow Street
000-7888	1938	House, 839 Woodrow Street, North	839 North Woodrow Street
000-7889	1937	House, 838 Woodrow Street, North	838 North Woodrow Street
000-7890	1937	House, 834 Woodrow Street, North	834 North Woodrow Street
000-7891	1936	House, 830 Woodrow Street, North	830 North Woodrow Street
000-7892	1936	House, 826 Woodrow Street, North	826 North Woodrow Street
000-7893	1936	House, 822 Woodrow Street, North	822 North Woodrow Street
000-7894	1940	House, 818 Woodrow Street, North	818 North Woodrow Street
000-7895	1936	House, 814 Woodrow Street, North	814 North Woodrow Street
000-7896	1940	House, 800 Woodrow Street, North	800 North Woodrow Street
000-7897	1936	House, 4607 Wilson Boulevard	4607 Wilson Boulevard
000-7898	1936	House, 4611 Wilson Boulevard	4611 Wilson Boulevard
000-7899	1936	El Ranchero	4617 Wilson Boulevard
000-7900	1936	House, 4625 Wilson Boulevard	4625 Wilson Boulevard
000-7901	1936	House, 809 Abingdon Street, North	809 North Abingdon Street
000-7902	1938	House, 815 Abingdon Street, North	815 North Abingdon Street
000-7903	1936	House, 817 Abingdon Street, North	817 North Abingdon Street
000-7904	1936	House, 821 Abingdon Street, North	821 North Abingdon Street
000-7904	1936	House, 825 Abingdon Street, North	825 North Abingdon Street
000-7905	1936	House, 829 Abingdon Street, North	829 North Abingdon Street
000-7907	1936	House, 839 Abingdon Street, North	839 North Abingdon Street
000-7908	1936	House, 843 Abingdon Street, North	843 North Abingdon Street
000-7909	1938	House, 847 Abingdon Street, North	847 North Abingdon Street

Inventory of all properties, showing date, sorted by ID number			
DHR Id #	Date	Resource Name	Address
000-7910	1938	House, 851 North Abingdon Street	851 North Abingdon Street
000-7911	1936	House, 846 Abingdon Street, North	846 North Abingdon Street
000-7912	1936	House, 842 Abingdon Street, North	842 North Abingdon Street
000-7913	1936	House, 838 North Abingdon Street	838 North Abingdon Street
000-7914	1936	House, 834 Abingdon Street, North	834 North Abingdon Street
000-7915	1936	House, 830 Abingdon Street, North	830 North Abingdon Street
000-7916	1936	House, 824 Abingdon Street, North	824 North Abingdon Street
000-7917	1936	House, 810 Abingdon Street, North	810 North Abingdon Street
000-7918	1936	House, 814 Abingdon Street, North	814 North Abingdon Street
000-7919	1936	House, 4704 8th Road North	4704 8th Road North
000-7920	1936	House, 4710 8th Road North	4710 8th Road North
000-7920	1936	House, 4714 8th Road North	4714 8th Road North
000-7921	1936	House, 815 Buchanan Street, North	815 North Buchanan Street
000-7923	1936	House, 4721 Wilson Boulecard House, 4719 Wilson Boulevard	4721 Wilson Boulevard
000-7924	1936		4719 Wilson Boulevard
000-7925	1936	House, 4709 Wilson Boulevard	4709 Wilson Boulevard
000-7926	1936	House, 4703 Wilson Boulevard	4703 Wilson Boulevard
000-7927	1900	House, 4743 Wilson Boulevard	4743 Wilson Boulevard
000-7928	1890	House, 4741 Wilson Boulevard	4741 Wilson Boulevard
000-7929	1890	House, 4737 Wilson Boulevard	4737 Wilson Boulevard
000-7930	1900	House, 4809 8th Road North	4809 8th Road North
000-7931	1910	House, 4805 8th Road North	4805 8th Road North
000-7932	1910	House, 800 Buchanan Street, North	800 North Buchanan Street
000-7933	1910	House, 816 Buchanan Street, North	816 North Buchanan Street
000-7934	1905	House, 822 Buchanan Street, North	822 North Buchanan Street
000-7935	1940	House, 829 Buchanan Street, North	829 North Buchanan Street
000-7936	1940	House, 835 Buchanan Street, North	835 North Buchanan Street
000-7937	1940	House, 839 Buchanan Street, North	839 North Buchanan Street
000-7938	1940	House, 843 Buchanan Street, North	843 North Buchanan Street
000-7939	1940	House, 878 Abingdon Street, North	878 North Abingdon Street
000-7940	1940	House, 870 Abingdon Street, North	870 North Abingdon Street
000-7941	1938	House, 866 Abingdon Street, North	866 North Abingdon Street
000-7942	1940	House, 862 Abingdon Street, North	862 North Abingdon Street
000-7943	1940	House, 858 Abingdon Street, North	858 North Abingdon Street
000-7944	1940	House, 854 Abingdon Street, North	854 North Abingdon Street
000-7945	1940	House, 850 Abingdon Street, North	850 North Abingdon Street
000-7946	1936	House, 855 Abingdon Street, North	855 North Abingdon Street
000-7947	1936	House, 859 Abingdon Street, North	859 North Abingdon Street
000-7948	1936	House, 863 Abingdon Street, North	863 North Abingdon Street
000-7948	1936	House, 867 Abingdon Street, North	867 North Abingdon Street
000-7949	1930	House, 871 Abingdon Street, North	871 North Abingdon Street
000-7950	1945 1936		-
		House, 877 Abingdon Street, North	877 North Abingdon Street
000-7952	1936	Apartment Building, 4800 9th Street North	4800 9th Street North
000-7953	1900	House, 4810 9th Street North	4810 9th Street North
000-7954	1936	House, 4820 9th Street North	4820 9th Street North

Inventor	Inventory of all properties, showing date, sorted by ID number			
DHR Id #	Date	Resource Name	Address	
000-7955	1936	Twin Dwelling, 4824-4826 9th Street North	4824 4826 9th Street North	
000-7956	1900	House, 4830 9th Street North	4830 9th Street North	
000-7957	1942	Twin Dwelling. 4836-4838 9th Street North	4836 4838 9th Street North	
000-7958	1936	House, 4810A Burlington Street, North	4810 A North Burlington Street	
000-7959	1945	Twin Dwelling, 857-859 North Burlington Street	857 859 North Burlington Street	
000-7960	1940	Twin Dwelling, 853-855 North Burlington Street	853 855 North Burlington Street	
000-7961	1940	Twin Dwelling, 844-846 North Burlington Street	844 846 North Burlington Street	
000-7962	1940	Twin Dwelling, 848-850 North Burlington Street	848 850 North Burlington Street	
000-7963	1940	Twin Dwelling, 852-854 North Burlington Street	852 854 North Burlington Street	
000-7964	1940	Twin Dwelling, 856-858 North Burlington Street	856 858 North Burlington Street	
000-7965	1936	Multiple Dwelling, 4801 9th Street North	4801 9th Street North	
000-7966	1936	Twin Dwelling, 4815-4817 9th Street North	4815 4817 9th Street North	
000-7967	1936	Twin Dwelling, 4819-4821 9th Street North	4819 4821 9th Street North	
000-7968	1936	Twin Dwelling, 4823-4825 9th Street North	4823 4825 9th Street North	
000-7968	1936	Twin Dwelling, 4827-4829 9th Street North	4827 4829 9th Street North	
000-7909	1936	Twin Dwelling, 4831-4833 9th Street North	4827 4829 9th Street North	
000-7970	1936	Twin Dwelling, 4835-4837 9th Street North	4835 4837 9th Street North	
		Twin Dwelling, 4839-4841 9th Street North		
000-7972	1936		4839 4841 9th Street North	
000-7973 000-7974	1936	Twin Dwelling, 4843-4845 9th Street North	4843 4845 9th Street North	
	1936	Twin Dwelling, 4847-4849 9th Street North	4847 4849 9th Street North	
000-7975	1940	Multiple Dwelling, 4842 Fairfax Drive	4842 Fairfax Drive	
000-7976	1940			
000-7977	1940	Multiple Dwelling, Fairfax Drive Apartments, 4822 Fairfax Drive	4822 Fairfax Drive	
000-7978	1950	Multiple Dwelling, 4800 Fairfax Drive	4800 Fairfax Drive	
000-7979	1936	House, 4846 North 9th Street	4846 North 9th Street	
000-7980	1936	Multiple Dwelling, 4840-4842 North 9th Street	4840 4842 North 9th Street	
000-7981	1930	Single Dwelling, 715 North Wakefield Street	715 North Wakefield Street	
000-7982	1915	Single Dwelling, 709 North Wakefield Street	709 North Wakefield Street	
000-7983	1910	Single Dwelling, 705 North Wakefield Street	705 North Wakefield Street	
000-7984	1936	Single Dwelling, 703 North Wakefield Street	703 North Wakefield Street	
000-7985	1925	Single Dwelling, 4515 North 7th Street	4515 North 7th Street	
000-7986	1925	Single Dwelling, 4516 North 7th Street	4516 North 7th Street	
000-7987	1932	Single Dwelling, 4512 North 7th Street	4512 North 7th Street	
000-7988	1925	Single Dwelling, 4508 North 7th Street	4508 North 7th Street	
000-7989	1925	Single Dwelling, 4502 North 7th Street	4502 North 7th Street	
000-7990	1945	Single Dwelling, 613 North Wakefield Street	613 North Wakefield Street	
000-7991	1940	House, 609 Wakefield Street, North	609 North Wakefield Street	
000-7992	1945	House, 605 Wakefield Street, North	605 North Waklefield Street	
000-7993	1945	House, 601 Wakefield Street, North	601 North Wakefield Street	
000-7994	1894	House, 4611 Carlin Springs Road, North	4611 North Carling Springs Road	
000-7995	1940	House, 4607 Carlin Springs Road, North	4607 North Carlin Springs Road	
000-7996	1936	House, 4603 Carlin Springs Road, North	4603 North Carling Springs Road	
000-7997	1936	House, 512 Wakefield Street, North	512 North Wakefield Street	
000-7998	1936	House, 516 Wakefield Street, North	516 North Wakefield Street	
000-7999	1936	House, 600 Wakefield Street, North	600 North Wakefield Street	

Inventory of all properties, showing date, sorted by ID number			
DHR Id #	Date	Resource Name	Address
000-8000	1936	House, 604 Wakefield Street, North	604 North Wakefield Street
000-8001	1936	House, 608 Wakefield Street, North	608 North Wakefield Street
000-8002	1936	House, 612 Wakefield Street, North	612 North Wakefield Street
000-8003	1910	House, 616 Wakefield Street, North	616 North Wakefield Street
000-8004	1940	Multiple Dwelling, 700 Wakefield Street, North	700 North Wakefield Street
000-8005	1940	Multiple Dwelling, 704 Wakefield Street, North	704 North Wakefield Street
000-8006	1936	House, 708 Wakefield Street, North	708 North Wakefield Street
000-8007	1940	Multiple Dwelling, 712 Wakefield Street, North	712 North Wakefield Street
000-8008	1900	House, 722 Wakefield Street, North	722 North Wakefield Street
000-8009	1920	House, 732 Wakefield Street, North	732 North Wakefield Street
000-8010	1895	House, 4610 Wilson Boulevard	4610 Wilson Boulevard
000-8011	1935	House, 733 Abingdon Street, North	733 North Abingdon Street
000-8012	1935	House, 729 Abingdon Street, North	729 North Abingdon Street
000-8012	1935	House, 725 Abingdon Street, North	725 North Abingdon Street
000-8013	1935	House, 4619 7th Road North	4619 7th Road North
000-8014	1930	House, 4615 7th Road North	4615 7th Road North
		· · · · · · · · · · · · · · · · · · ·	
000-8016	1936	House, 4611 7th Road North	4611 7th Road North
000-8017	1936	House, 4610 7th Road North	4610 7th Road North
000-8018	1936	House, 4614 7th Road North	4614 7th Road North
000-8019	1936	House, 4618 7th Road North	4618 7th Road North
000-8020	1936	House, 719 Abingdon Street, North	719 North Abingdon Street
000-8021	1936	House, 715 Abingdon Street, North	715 North Abingdon Street
000-8022	1940	House, 711 Abingdon Street, North	711 North Abingdon Street
000-8023	1925	House, 601 Abingdon Street, North	601 North Abingdon Street
000-8024	1910	House, 500 Abingdon Street, North	500 North Abingdon Street
000-8025	1940	House, 604 Abingdon Street, North	604 North Abingdon Street
000-8026	1940	House, 608 Abingdon Street, North	608 North Abingdon Street
000-8027	1936	House, 612 Abingdon Street, North	612 North Abingdon Street
000-8028	1936	House, 616 Abingdon Street, North	616 North Abingdon Street
000-8029	1936	House, 620 Abingdon Street, North	620 North Abingdon Street
000-8030	1936	House, 624 Abingdon Street, North	824 North Abingdon Street
000-8031	1936	House, 628 Abingdon Street, North	628 North Abingdon Street
000-8032	1925	House, 704 Abingdon Street, North	704 North Abingdon Street
000-8033	1936	House, 714 Abingdon Street, North	714 North Abingdon Street
000-8034	1910	House, 720 Abingdon Street, North	720 North Abingdon Street
000-8035	1936	House, 726 Abingdon Street, North	726 North Abingdon Street
000-8036	1936	House, 730 Abingdon Street, North	730 North Abingdon Street
000-8037	1895	House, 4700 Wilson Boulevard	4700 Wilson Boulevard
000-8038	1920	House, 4704 Wilson Boulevard	4704 Wilson Boulevard
000-8039	1920	House, 4708 Wilson Boulevard	4708 Wilson Boulevard
000-8040	1920	House, 4712 Wilson Boulevard	4712 Wilson Boulevard
000-8041	1936	House, 747 Albemarle Street, North	747 North Albemarle Street
000-8042	1936	House, 743 Albemarle Street, North	743 North Albemarle Street
000-8043	1936	House, 739 Albemarle Street, North	739 North Albemarle Street
000-8044	1936	House, 735 Albemarle Street, North	735 North Albemarle Street
000-0044	1730	110030, 133 AIDEMAILE SUEEL, INDIAL	155 NOTHI ADDEMATE SHEEL

Inventory of all properties, showing date, sorted by ID number			
DHR Id #	Date	Resource Name	Address
000-8045	1936	House, 727 Albemarle Street, North	727 North Albemarle Street
000-8046	1936	House, 731 Albemarle Street, North	731 North Albemarle Street
000-8047	1941	House, 723 Albemarle Street, North	723 North Albemarle Street
000-8048	1936	House, 719 Albemarle Street, North	719 North Albemarle Street
000-8049	1936	House, 4716 7th Road North	4716 7th Road North
000-8050	1941	House, 4720 7th Road North	4720 7th Road North
000-8051	1941	House, 4724 7th Road North	4724 7th Road North
000-8052	1941	House, 4738 7th Road North	4738 7th Road North
000-8053	1941	House, 4732 7th Road North	4732 7th Road North
000-8054	1941	House, 4736 7th Road North	4736 7th Road North
000-8055	1945	House, 4731 7th Road North	4731 7th Road North
000-8056	1936	House, 4727 7th Road North	4727 7th Road North
000-8057	1945	House, 730 Albemarle Street, North	730 North Albemarle Street
000-8057	1945	House, 744 Albemarle Street, North	744 North Albemarle Street
000-8038	1936	House, 748 Albemarle Street, North	744 North Albemarle Street 748 North Albemarle Street
000-8059	1936	House, 752 Albemarle Street, North	752 North Albemarle Street
	1930		
000-8061		House, 4720 Wilson Boulevard	4720 Wilson Boulevard
000-8062	1936	House, 4724 Wilson Boulevard	4724 Wilson Boulevard
000-8063	1936	House, 4728 Wilson Boulevard	4728 Wilson Boulevard
000-8064	1940	House, 4732 Wilson Boulevard	4732 Wilson Boulevard
000-8065	1941	House, 4736 Wilson Boulevard	4736 Wilson Boulevard
000-8066	1935	House, 749 Buchanan Street, North	749 North Buchanan Street
000-8067	1940	House, 745 Buchanan Street, North	745 North Buchanan Street
000-8068	1940	House, 741 Buchanan Street, North	741 North Buchanan Street
000-8069	1941	House, 737 Buchanan Street, North	737 North Buchanan Street
000-8070	1941	House, 733 Buchanan Street, North	733 North Buchanan Street
000-8071	1940	House, 729 Buchanan Street, North	729 North Buchanan Street
000-8072	1940	House, 725 Buchanan Street, North	725 North Buchanan Street
000-8073	1895	House, 4806 Wilson Boulevard	4806 Wilson Boulevard
000-8074	1920	House, 4814 Wilson Boulevard	4814 Wilson Boulevard
000-8075	1936	House, 4818 Wilson Boulevard	4818 Wilson Boulevard
000-8076	1936	House, 4822 Wilson Boulevard	4822 Wilson Boulevard
000-8077	1940	House, 741 George Mason Drive, North	741 North George Mason Drive
000-8078	1936	House, 749 George Mason Drive, North	749 North George Mason Drive
000-8079	1936	House, 735 George Mason Drive, North	735 North George Mason Drive
000-8080	1936	House, 729 George Mason Drive, North	729 North George Mason Drive
000-8081	1936	House, 725 George Mason Drive, North	725 North George Mason Drive
000-8082	1940	House, 715 George Mason Drive, North	715 North George Mason Drive
000-8083	1936	House, 709 George Mason Drive, North	709 North George Mason Drive
000-8084	1936	House, 701 George Mason Drive, North	701 North George Mason Drive
000-8085	1936	House, 4901 7th Street, North	4901 7th Street North
000-8086	1950	House, 710 Buchanan Street, North	710 North Buchanan Street
000-8087	1936	House, 716 Buchanan Street, North	716 North Buchanan Street
000-8087	1935	House, 722 Buchanan Street, North	722 North Buchanan Street
000-8089	1936	House, 722 Buchanan Street, North	722 North Buchanan Street
000-0009	1930	nouse, 720 Duchanan Sueet, Noful	720 NOLUI DUCHAHAH SUPER

Inventory of all properties, showing date, sorted by ID number			
DHR Id #	Date	Resource Name	Address
000-8090	1941	House, 730 Buchanan Street, North	730 North Buchanan Street
000-8091	1936	House, 734 Buchanan Street, North	734 North Buchanan Street
000-8092	1936	House, 738 Buchanan Street, North	738 North Buchanan Street
000-8093	1940	House, 4813 7th Street North	4813 7th Street North
000-8094	1940	House, 4809 7th Street North	4809 7th Street North
000-8095	1940	House, 4805 7th Street North	4805 7th Street North
000-8096	1945	House, 4801 7th Street North	4801 7th Street North
000-8097	1940	House, 629 Buchanan Street, North	629 North Buchanan Street
000-8098	1950	House, 734 Albemarle Street, North	734 North Albemarle Street
000-8099	1941	House, 621 Buchanan Street, North	621 North Buchanan Street
000-8100	1941	House, 617 Buchanan Street, North	617 North Buchanan Street
000-8101	1943	House, 613 Buchanan Street, North	613 North Buchanan Street
000-8101	1940	House, 609 Buchanan Street, North	609 North Buchanan Street
000-8102	1940		605 North Buchanan Street
000-8103		House, 605 Buchanan Street, North	
	1942	House, 601 Buchanan Street, North	601 North Buchanan Street
000-8105	1942	House, 521 Buchanan Street, North	521 North Buchanan Street
000-8106	1940	House, 529 Geroge Mason Drive, North	529 North George Mason Drive
000-8107	1940	House, 535 George Mason Drive, North	535 North George Mason Drive
000-8108	1945	House, 601 George Mason Drive, North	601 North George Mason Drive
000-8109	1945	House, 607 George Mason Drive, North	607 North George Mason Drive
000-8110	1937	House, 611 George Mason Drive, North	611 North George Mason Drive
000-8111	1948	House, 615 George Mason Drive, North	615 North George Mason Drive
000-8112	1945	House, 621 George Mason Drive, North	621 North George Mason Drive
000-8113	1945	House, 4812 7th Street North	4812 7th Street North
000-8114	1945	House. 4806 7th Street North	4806 7th Street North
000-8115	1945	House, 4800 7th Street North	4800 7th Street North
000-8116	1945	House, 618 Buchanan Street, North	618 North Buchanan Street
000-8117	1945	House, 610 Buchanan Street, North	610 North Buchanan Street
000-8118	1936	House, 1610 Kirkwood Road, North	1610 North Kirkwood Road
000-8119	1936	House, 1606 Kirkwood Road, North	1606 North Kirkwood Road
000-8120	1954	House, 1600 16th Street, North	1600 16th Street North
000-8121	1936	House, 1510 Kirkwood Road, North	1510 North Kirkwood Road
000-8122	1932	House, 3401 15th Street North	3401 15th Street North
000-8123	1930	House, 3405 15th Street North	3405 15th Street North
000-8124	1936	House, 3409 15th Street North	3409 15th Street North
000-8125	1936	House, 3411 15th Street North	3411 15th Street North
000-8126	1938	House, 3412 15th Street North	3412 15th Street North
000-8127	1930	House, 3410 15th Street North	3410 15th Street North
000-8128	1935	House, 3406 15th Street North	3406 15th Street North
000-8129	1932	House, 3402 15th Street North	3402 15th Street North
000-8120	1932	House, 1400 Kenmore Street, North	1400 North Kenmore Street
000-8130	1935	House, 3435 14th Street North	3435 14th Street North
		House, 1416 Lincol Street, North	1416 North Lincoln Street
000-8132	1930		
000-8133	1920	House, 1408 Lincoln Street, North	1408 North Lincoln Street
000-8134	1936	House, 1413 Monroe Street, North	1413 North Monroe Street

Inventory of all properties, showing date, sorted by ID number			
DHR Id #	Date	Resource Name	Address
000-8135	1920	House, 3514 15th Street North	3514 15th Street North
000-8136	1910	House, 3601 Monroe Street, North	3601 North Monroe Street
000-8137	1940	House, 1405 Nelson Street, North	1405 North Nelson Street
000-8138	1936	House, 1409 Nelson Street, North	1409 North Nelson Street
000-8139	1946	House, 1413 Nelson Street, North	1413 North Nelson Street
000-8140	1950	House, 1418 Nelson Street, North	1418 North Nelson Street
000-8141	1946	House, 1414 Nelson Street, North	1414 North Nelson Street
000-8142	1946	House, 1410 Nelson Street, North	1410 North Nelson Street
000-8143	1946	House, 3709 14th Street North	3709 14th Street North
000-8144	1936	House, 3705 14th Street North	3705 14th Street North
000-8145	1940	House, 3703 14th Street North	3703 14th Street North
000-8146	1936	House, 3701 14th Street North	3701 14th Street North
000-8147	1940	House, 1401 Nelson Street, North	1401 North Nelson Street
000-8148	1940	House, 3618 14th Street North	3618 14th Street North
000-8149	1936	House, 3614 14th Street North	3614 14th Street North
000-8150	1936	House, 3610 14th Street North	3610 14th Street North
000-8151	1940	House, 3607 14th Street North	3607 14th Street North
000-8151	1936	House, 3602 14th Street North	3602 14th Street North
000-8152	1936	House, 3600 14th Street North	3600 14th Street North
000-8154	1936	House, 3590 14th Street North	3590 14th Street North
000-8155	1936	House, 3528 14th Street, North	3528 14th Street North
000-8155	1936	House, 3520 14th Street North	3520 14th Street North
000-8150	1905	House, 3500 14th Street North	3500 14th Street North
000-8157	1905	House, 3454 14th Street North	3454 14th Street North
000-8159 000-8160	1936 1947	House, 3450 14th Street North	3450 14th Street North 3519 14th Street North
	1947	House, 3519 14th Street North	
000-8161		House, 3515 14th Street North	3515 14th Street North
000-8162	1940	House, 3509 14th Street North	3509 14th Street North
000-8163	1950	House, 1636 Kirkwood Road, North	1636 North Kirkwood Road
000-8164	1920	House, 716 Wakefield Street, North	716 North Wakefield Street
000-8165	1925	House, 3447 13th Street North	3447 13th Street North
000-8166	1910	House, 3451 13th Street North	3451 13th Street North
000-8167	1940	House, 3453 13th Street North	3453 13th Street North
000-8168	1920	House, 3457 13th Street North	3457 13th Street North
000-8169	1925	House, 3461 13th Street North	3461 13th Street North
000-8170	1936	House, 3501 13th Street North	3501 13th Street North
000-8171	1920	House, 3503 13th Street North	3503 13th Street North
000-8172	1931	House, 3511 13th Street North	3511 13th Street North
000-8173	1940	House, 3519 13th Street North	3519 13th Street North
000-8174	1936	House, 3518 13th Street North	3518 13th Street North
000-8175	1936	House, 3514 13th Street North	3514 13th Street North
000-8176	1925	Multiple Dwelling, 3510 A&B Nelson Street, North	3510 A&B North Nelson Street
000-8177	1920	House, 3456 13th Street North	3456 13th Street North
000-8178	1925	House, 3454 13th Street North	3454 13th Street North
000-8179	1926	House, 3450 13th Street North	3450 13th Street North

Inventory of all properties, showing date, sorted by ID number			
DHR Id #	Date	Resource Name	Address
000-8180	1915	House, 3444 13th Street North	3444 13th Street North
000-8181	1925	House, 3427 12th Road North	3427 12th Road North
000-8182	1925	House, 3431 12th Road North	3431 12th Road North
000-8183	1925	House, 3435 12th Road North	3435 12th Road North
000-8184	1920	House, 3426 12th Road North	3426 12th Road North
000-8185	1925	House, 3430 12th Road North	3430 12th Road North
000-8186	1936	House, 3436 12th Road North	3436 12th Road North
000-8187	1936	House, 3440 12th Road North	3440 12th Road North
000-8188	1930	House, 3444 12th Street North	3444 12th Street North
000-8189	1940	Commercial Building, 3471 Washington Boulevard	3471 Washington Boulevard
000-8190	1940	Twin Dwelling, 1210-1212 Lincoln Street, North	1210 1212 North Lincoln Street
000-8190	1936	Twin Dwelling, 1214-1216 Lincoln Street, North	1214 1216 North Lincoln Street
000-8191	1930	-	1214 1210 North Lincoln Street
		Twin Dwelling, 1218-1220 Lincoln Street, North	1218 1220 North Lincoln Street
000-8193	1940	Twin Dwelling, 1222-1224 Lincoln Street, North	
000-8194	1940	Twin Dwelling, 1226-1228 Lincoln Street, North	1226 1228 North Lincoln Street
000-8195	1925	House, 3809 14th Street North	3809 14th Street North
000-8196	1950	School, 1501 Lincoln Street, North	1501 North Lincoln Street
000-8197	1930	House, 3901 14th Street North	3901 14th Street North
000-8198	1930	House, 3912 14th Street North	3912 14th Street North
000-8199	1938	House, 3904 14th Street North	3904 14th Street North
000-8200	1925	House, 3900 14th Street North	3900 14th Street North
000-8201	1933	House, 3812 14th Street North	3812 14th Street North
000-8202	1933	House, 3804 14th Street North	3804 14th Street North
000-8203	1925	House, 3802 14th Street North	3802 14th Street North
000-8204	1920	House, 1302 Nelson Street, North	1302 North Nelson Street
000-8205	1920	House, 3709 13th Street North	3709 13th Street North
000-8206	1936	House, 3713 13th Street North	3713 13th Street North
000-8207	1930	House, 3801 13th Street North	3801 13th Street North
000-8208	1936	House, 3805 13th Street North	3805 13th Street North
000-8209	1925	House, 3809 13th Street North	3809 13th Street North
000-8210	1936	House, 3811 13th Street North	3811 13th Street North
000-8211	1925	House, 3215 13th Street North	3215 13th Street North
000-8212	1940	House, 3819 13th Street North	3819 13th Street North
000-8213	1915	House, 1303 Quincy Street, North	1303 North Quincy Street
000-8214	1930	House, 1307 Quincy Street, North	1307 North Quincy Street
000-8215	1900	House, 3824 13th Street North	3824 13th Street North
000-8216	1945	House, 3820 13th Street North	3820 13th Street North
000-8217	1945	House, 3816 13th Street North	3816 13th Street North
000-8217	1945	House, 3808 13th Street North	3808 13th Street North
	1935	House, 3804 13th Street North	
000-8219			3804 13th Street North
000-8220	1925	House, 3800 13th Street North	3800 13th Street North
000-8221	1945	Multiple Dwelling, 3712 13th Street North	3712 13th Street North
000-8222	1945	Multiple Dwelling, 1230 Nelson Street, North	1230 North Nelson Street
000-8223	1930	House, 1226 Nelson Street, North	1226 North Nelson Street
000-8224	1940	House, 1220 Nelson Street, North	1220 North Nelson Street

Inventory of all properties, showing date, sorted by ID number			
DHR Id #	Date	Resource Name	Address
000-8225	1933	House, 3713 Washington Boulevard	3713 Washington Boulevard
000-8226	1933	House, 3801 Washington Boulevard	3801 Washington Boulevard
000-8227	1915	House, 3803 Washington Boulevard	3803 Washington Boulevard
000-8228	1925	House, 3809 Washington Boulevard	3809 Washington Boulevard
000-8229	1925	House, 3813 Washington Boulevard	3813 Washington Boulevard
000-8230	1935	House, 3901 Washington Boulevard	3901 Washington Boulevard
000-8231	1930	House, 3905 Washington Boulevard	3905 Washington Boulevard
000-8232	1950	Multiple Dwelling, 3909 Washington Boulevard	3909 Washington Boulevard
000-8233	1925	House, 1203 Quincy Street, North	1203 North Quincy Street
000-8234	1920	House, 1205 Quincy Street, North	1205 North Quincy Street
000-8235	1925	House, 1207 Quincy Street, North	1207 North Quincy Street
000-8236	1920	House, 1231 Quincy Street, North	1231 North Quincy Street
000-8230	1920		
000-8237		House, 1225 Quincy Street, North	1225 North Quincy Street
	1940	House, 1209 Nelson Street, North	1209 North Nelson Street
000-8239	1936	House, 1213 Nelson Street, North	1213 North Nelson Street
000-8240	1940	House, 1215 Nelson Street, North	1215 North Nelson Street
000-8241	1890	House, 1305 Nelson Street, North	1305 North Nelson Street
000-8242	1925	House, 3443 13th Street North	3443 13th Street North
000-8243	1924	School, 1300 Quincy Street, North	1300 North Quincy Street
000-8244	1910	House, 1328 Stafford Street, North	1328 North Stafford Street
000-8245	1920	House, 1320 Stafford Street, North	1320 North Stafford Street
000-8246	1936	House, 1314 Stafford Street, North	1314 North Stafford Street
000-8247	1940	House, 1310 Stafford Street, North	1310 North Stafford Street
000-8248	1936	House, 1306 Stafoord Street, North	1306 North Stafford Street
000-8249	1920	House, 1302 Stafford Street, North	1302 North Stafford Street
000-8250	1920	House, 1236 Stafford Street, North	1236 North Stafford Street
000-8251	1950	House, 1232 Stafford Street, North	1232 North Stafford Street
000-8252	1940	House, 1224 Stafford Street, North	1224 North Stafford Street
000-8253	1936	House, 1220 Stafford Street, North	1220 North Stafford Street
000-8254	1915	House, 1218 Stafford Street, North	1218 North Staffors Street
000-8255	1920	House, 1212 Stafford Street, North	1212 North Stafford Street
000-8256	1936	House, 1215 Stuart Street, North	1215 North Stuart Street
000-8257	1940	House, 1219 Stuart Street, North	1219 North Stuart Street
000-8258	1940	House, 1223 Stuart Street, North	1223 North Stuart Street
000-8259	1940	House, 1229 Stuart Street, North	1229 North Stuart Street
000-8260	1940	House, 1223 Stuart Street, North	1233 North Stuart Street
000-8261	1940	House, 1237 Stuart Street, North	1237 North Stuart Street
		House, 1237 Stuart Street, North	1243 North Stuart Street
000-8262	1940		
000-8263	1945	House, 1247 Stuart Street, North	1247 North Stuart Street
000-8264	1945	House, 1301 Stuart Street, North	1301 North Stuart Street
000-8265	1936	House, 1305 Stuart Street, North	1305 North Stuart Street
000-8266	1936	House, 1309 Stuart Street, North	1309 North Stuart Street
000-8267	1936	House, 1313 Stuart Street, North	1313 North Stuart Street
000-8268	1936	House, 1317 Stuart Street, North	1317 North Stuart Street
000-8269	1936	House, 1321 Stuart Street, North	1321 North Stuart Street

000-8270 000-8271 000-8272 000-8273 000-8274 000-8275	1936 1936 1936 1936	Resource Name House, 1325 Stuart Street, North House, 1327 Stuart Street, North House, 1324 Stuart Street, North	Address      1325 North Stuart Street      1327 North Stuart Street
000-8271 000-8272 000-8273 000-8274 000-8275	1936 1936 1936	House, 1327 Stuart Street, North	
000-8272 000-8273 000-8274 000-8275	1936 1936		1327 North Stuart Street
000-8273 000-8274 000-8275	1936	House, 1324 Stuart Street, North	
000-8274 000-8275			1324 North Stuart Street
000-8275	1936	House, 1320 Stuart Street, North	1320 North Stuart Street
		House, 1316 Stuart Street, North	1316 North Stuart Street
000 8276	1936	House, 1310 Stuart Street, North	1310 North Stuart Street
000-8276	1936	House, 1304 Stuart Street, North	1304 North Stuart Street
000-8277	1936	House, 1300 Stafford Street, North	1300 North Stafford Street
000-8278	1940	House, 1248 Stuart Street, North	1248 North Stuart Street
000-8279	1945	House, 1240 Stuart Street, North	1240 North Stuart Street
000-8280	1940	House, 1228 Stuart Street, North	1228 North Stuart Street
000-8281	1936	House, 1224 Stuart Street, North	1224 North Stuart Street
000-8282	1939	House, 1220 Stuart Street, North	1220 North Stuart Street
000-8283	1945	House, 1216 Stuart Street, North	1216 North Stuart Street
000-8284	1940	House, 1212 Stuart Street, North	1212 North Stuart Street
000-8285	1940	House, 1219 Taylor Street, North	1219 North Taylor Street
000-8286	1936	House, 1221 Taylor Street, North	1221 North Taylor Street
000-8287	1941	House, 1227 Taylor Street, North	1227 North Taylor Street
000-8288		House, 1229 Taylor Street, North	1229 North Taylor Street
000-8289	1940	House, 1233 Taylor Street, North	1233 North Taylor Street
000-8290	1936	House, 1235 Taylor Street, North	1235 Noth Taylor Street
000-8291		House, 1239 Taylor Street, North	1239 North Taylor Street
000-8292		House, 1243 Taylor Street, North	1243 North Taylor Street
000-8293		House, 1247 Taylor Street, North	1247 North Taylor Street
000-8294		House, 1301 Taylor Street, North	1301 North Taylor Street
000-8295		House, 1305 Taylor Street, North	1305 North Taylor Street
000-8296		House, 1309 Taylor Street, North	1309 North Taylor Street
000-8297	1936	House, 1313 Taylor Street, North	1313 North Taylor Street
000-8298		House, 1317 Taylor Street, North	1317 North Taylor Street
000-8299		House, 1321 Taylor Street, North	1321 North Taylor Street
000-8300	1940	House, 1316 Taylot Street, North	1316 North Taylor Street
000-8301	1939	House, 1312 Taylor Street, North	1312 North Taylor Street
000-8302	1940	House, 1308 Taylor Street, North	1308 North Taylor Street
000-8303		House, 1304 Taylor Street North	1304 North Taylor Street
000-8304		House, 1300 Taylor Street, North	1300 North Taylor Street
000-8305		House, 1248 Taylor Street, North	1248 North Taylor Street
000-8306		House, 1244 Taylor Street, North	1244 North Taylor Street
		House, 1240 Taylor Street, North	1240 North Taylor Street
		House, 1236 Taylor Street, North	1236 North Taylor Street
		House, 1232 Taylor Street, North	1232 North Taylor Street
		House, 1228 Taylor Street, North	1228 North Taylor Street
		House, 1226 Taylor Street, North	1226 North Taylor Street
		House, 1222 Taylor Street, North	1222 North Taylor Street
		House, 1220 Taylor Street, North	1220 North Taylor Street
		House, 1216 Taylor Street, North	1216 North Taylor Street

Inventory of all properties, showing date, sorted by ID number			
DHR Id #	Date	Resource Name	Address
000-8315	1940	House, 1212 Taylor Street, North	1212 North Taylor Street
000-8316	1910	House, 1213 Utah Street, North	1213 North Utah Street
000-8317	1930	House, 1221 Utah Street, North	1221 North Utah Street
000-8318	1940	House, 1225 Utah Street, North	1225 North Utah Street
000-8319	1940	House, 1227 Utah Street, North	1227 North Utah Street
000-8320	1910	House, 1233 Utah Street, North	1233 North Utah Street
000-8321	1950	House, 1237 Utah Street, North	1237 North Utah Street
000-8322	1925	House, 1241 Utah Street, North	1241 North Utah Street
000-8323	1936	House, 1249 Utah Street, North	1249 North Utah Street
000-8324	1920	House, 1301 Utah Street, North	1301 North Utah Street
000-8325	1936	House, 1307 Utah Street, North	1307 North Utah Street
000-8326	1938	House, 1307 Otali Street, North	1311 North Utah Street
000-8320	1930	House, 1302 Utah Street, North	1302 North Utah Street
000-8327	1940		1302 North Utah Street
		House, 1300 Utah Street, North	
000-8329	1940	House, 4301 Washington Boulevard	4301 Washington Boulevard
000-8330	1950	House, 4301 Washington Boulevard	4301 Washington Boulevard
000-8331	1950	House, 4305 Washington Boulevard	4305 Washington Boulevard
000-8332	1935	House, 4309 Washington Boulevard	4309 Washington Boulevard
000-8333	1905	House, 1203 North Utah Street	1203 North Utah Street
000-8334	1925	House, 1209 North Utah Street	1209 North Utah Street
000-8335	1940	House, 1244 North Utah Street	1244 North Utah Street
000-8336	1940	House, 1240 North Utah Street	1240 North Utah Street
000-8337	1905	House, 1236 North Utah Street	1236 North Utah Street
000-8338	1920	House, 1232 North Utah Street	1232 North Utah Street
000-8339	1950	Multiple Dwelling, 1226 North Utah Street	1226 North Utah Street
000-8340	1900	House, 1220 North Utah Street	1220 North Utah Street
000-8341	1910	House, 1212 North Utah Street	1212 North Utah Street
000-8342	1910	House, 1208 North Utah Street	1208 North Utah Street
000-8343	1915	House, 1204 North Utah Street	1204 North Utah Street
000-8344	1940	House, 1200 North Utah Street	1200 North Utah Street
000-8345	1950	Multiple Dwelling, 4411 Washington Street	4411 Washington Street
000-8346	1935	House, 1211 North Vermont Street	1211 North Vermont Street
000-8347	1930	House, 1215 North Vermont Street	1215 North Vermont Street
000-8348	1930	House, 1219 North Vermont Street	1219 North Vermont Street
000-8349	1935	House, 1227 North Vermont Street	1227 North Vermont Street
000-8350	1930	House, 1231 North Vermont Street	1231 North Vermont Street
000-8351	1935	House, 1235 North Vermont Street	1235 North Vermont Street
000-8352	1936	House, 1239 North Vermont Street	1239 North Vermont Street
000-8353	1945	House, 1243 North Vermont Street	1243 North Vermont Street
000-8354	1936	House, 1247 North Vermont Street	1247 North Vermont Street
000-8355	1920	House, 4415 North 13th Street	4415 North 13th Street
000-8355	1920	House, 1305 North Vermont Street	1305 North Vermont Street
000-8350	1945	House, 1240 North Vermont Street	1240 North Vermont Street
		House, 1240 North Vermont Street	1240 North Vermont Street
000-8358	1936		
000-8359	1920	House, 1214 North Vermont Street	1214 North Vermont Street

Inventory of all properties, showing date, sorted by ID number			
DHR Id #	Date	Resource Name	Address
000-8360	1910	House, 1210 North Vermont Street	1210 North Vermont Street
000-8361	1920	House, 1202 North Vermont Street	1202 North Vermont Street
000-8362	1952	American Legion Post Number 139, 3445 Washington Boulevard	3445 Washington Boulevard
000-8363	1915	House, 1228 North Vermont Street	1228 North Vermont Street
000-8364	1936	House, 1217 North Vernon Street	1217 North Vernon Street
000-8365	1947	House, 1223 North Vernon Street	1223 North Vernon Street
000-8366	1910	House, 1229 North Vernon Street	1229 North Vernon Street
000-8367	1940	House, 1235 North Vernon Street	1235 North Vernon Street
000-8368	1936	House, 1245 North Vernon Street	1245 North Vernon Street
000-8369	1945	Multiple Dwelling, 4507 Washington Boulevard	4507 Washington Boulevard
000-8370	1920	House, 1201 North Vernon Street	1201 North Vernon Street
000-8371	1920	House, 1220 North Vermont Street	1201 North Vernon Street
000-8371	1920	House, 1309 Glebe Road, North	1309 North Glebe Road
000-8372	1920	House, 1317 Glebe Road	1317 Glebe Road
000-8374	1930	House, 1401 Glebe Road	1401 Glebe Road
000-8375	1925	House, 1407 Glebe Road, North	1407 North Glebe Road
000-8376	1930	House, 1411 Glebe Road	1411 Glebe Road
000-8377	1920	House, 1419 Glebe Road, North	1419 North Glebe Road
000-8378	1930	House, 1423 Glebe Road	1423 Glebe Road
000-8379	1920	House, 4602 15th Street North	4602 15th Street North
000-8380	1925	House, 1416 Wakefield Street, North	1416 North Wakefield Street
000-8381	1930	House, 1412 Wakefield Street, North	1412 North Wakefield Street
000-8382	1925	House, 1408 Wakefield Street, North	1408 North Wakefield Street
000-8383	1925	House, 1404 Wakefield Street, North	1404 North Wakefield Street
000-8384	1925	House, 1400 Wakefield Street, North	1400 North Wakefield Street
000-8385	1925	House, 1318 Wakefield Street, North	1318 North Wakefield Street
000-8386	1930	House, 1319 Wakefield Street, North	1319 North Wakefield Street
000-8387	1930	House, 1323 Wakefield Street, North	1323 North Wakefield Street
000-8388	1925	House, 1405 Wakefield Street, North	1405 North Wakefield Street
000-8389	1930	House, 1409 Wakefield Street, North	1409 North Wakefield Street
000-8390	1935	House, 1413 Wakefield Street, North	1413 North Wakefield Street
000-8391	1925	House, 1417 Wakefield Street, North	1417 North Wakefield Street
000-8392	1925	House, 4534 15th Street North	4534 15th Street North
000-8393	1935	House, 4504 15th Street North	4504 15th Street North
000-8394	1936	House, 1414 Vernon Street, North	1414 North Vernon Street
000-8395	1935	House, 1410 North Vernon Street	1410 North Vernon Street
000-8396	1930	House, 1332 North Vernon Street	1332 North Vernon Street
000-8397	1920	House, 1328 North Vernon Street	1328 North Vernon Street
000-8398	1935	House, 1324 North Vernon Street	1324 North Vernon Street
000-8399	1935	House, 1327 North Vernon Street	1327 North Vernon Street
000-8400	1925	House, 1403 North Vernon Street	1403 North Vernon Street
000-8401	1920	House, 1405 North Vernon Street	1407 North Vernon Street
000-8401	1930	House, 1417 North Vernon Street	1411 North Vernon Street
000-8402			1417 North Vernon Street
	1930	House, 1417 North Vernon Street	
000-8404	1925	House, 1419 North Vernon Street	1419 North Vernon Street

Inventory of all properties, showing date, sorted by ID number			
DHR Id #	Date	Resource Name	Address
000-8405	1940	House, 1420 North Vermont Street	1420 North Vermont Street
000-8406	1935	House, 1416 North Vermont Street	1416 North Vermont Street
000-8407	1935	House, 1412 North Vermont Street	1412 North Vermont Street
000-8408	1935	House, 1408 Vermont Street, North	1408 North Vermont Street
000-8409	1935	House, 1404 Vermont Street, North	1404 North Vermont Street
000-8410	1935	House, 1407 Vermont Street, North	1407 North Vermont Street
000-8411	1935	House, 1413 Vermont Street, North	1413 North Vermont Street
000-8412	1925	House, 1423 15th Street North	1423 15th Street North
000-8413	1995	House, 20 Fenwick Street, North	20 North Fenwick Street
000-8414	1965	House, 311 Barton Street, North	311 North Barton Street
000-8415	1990	House, 3121 1st Street North	3121 1st Street North
000-8416	1970	House, 3003 Arlington Boulevard	3003 Arlington Boulevard
000-8417	1980	House, 3120 2nd Road North	3120 2nd Road North
000-8418	2000	Rowhouses, 1901-1917 9th Street North	1901 1917 9th Street North
000-8419	1980	House, 923 Barton Street, North	923 North Barton Street
000-8419	1980	House, 801 Jefferson Street, North	801 North Jefferson Street
		· · · ·	
000-8421	1925	House, 5642 8th Street North	5642 8th Street North 5652 7th Street North
000-8422	1925	House, 5652 7th Street North	
000-8423	1925	House, 5634 7th Street North	5634 7th Street North
000-8424	1921	House, 5629 7th Street North	5629 7th Street North
000-8425	1930	House, 5619 7th Street North	5619 7th Street North
000-8426	1925	House, 5618 6th Street North	5618 6th Street North
000-8427	1915	House, 5643 6th Street North	5643 7th Street North
000-8428	1935	House, 4412 16th Street North	4412 16th Street North
000-8429	1930	House, 4408 16th Street North	4408 16th Street North
000-8430	1935	House, 4404 16th Street North	4404 16th Street North
000-8431	1925	House, 1502 Wakefield Street, North	1502 North Wakefield Street
000-8432	1935	House, 4611 A - B 15th Street North	4611 A - B 15th Street North
000-8433	1925	House, 4613 15th Street North	4613 15th Street North
000-8434	1920	House, 5634 6th Street North	5634 6th Street North
000-8435	1935	House, 1524 Abingdon Street, North	1524 North Abingdon Street
000-8436	1925	House, 861 Jefferson Street, North	861 North Jefferson Street
000-8437	1935	House, 2826 Lorcom Lane	2826 Lorcom Lane
000-8438	1960	House, 3324 Lorcum Lane	3324 Lorcum Lane
000-8439	1925	House, 5639 7th Street North	5639 7th Street North
000-8440	1925	House, 1136 Frederick Street, North	1136 North Frederick Street
000-8441	1930	House, 1514 Wakefield Street, North	1514 North Wakefield Street
000-8442	1930	House, 1508 Wakefield Street, North	1508 North Wakefield Street
000-8443	1930	House, 709 Kensington Street, North	709 North Kensington Street
000-8444	1930	506 Jefferson Street, North	506 North Jefferson Street
000-8445	1920	House, 502 Jefferson Street, North	502 North Jefferson Street
000-8446	1925	House, 612 Jefferson Street, North	612 North Jefferson Street
000-8447	1925	House, 5606 5th Street North	5606 5th Street North
000-8448	1935	House, 5602 5th Street North	5602 5th Street North
000-8449	1925	House, 5633 5th Street North	5633 5th Street North
000-0449	1725		

Inventory of all properties, showing date, sorted by ID number			
DHR Id #	Date	Resource Name	Address
000-8450	1925	House, 5626 6th Street North	5626 6th Street North
000-8451	1920	House, 5647 7th Street North	5647 7th Street North
000-8452	1935	House, 1507 Wakefield Street, North	1507 North Wakefield Street
000-8453	1930	House, 4413 16th Street North	4413 16th Street North
000-8454	1930	House, 4407 16th Street North	4407 16th Street North
000-8455	1930	House, 4403 16th Street North	4403 16th Street North
000-8456	1925	House, 5646 7th Street North	5646 7th Street North
000-8457	1935	House, 616 North Jefferson Street	616 North Jefferson Street
000-8458	1925	House, 514 North Jefferson Street	514 North Jefferson Street
000-8459	1930	Garage, 1307 North Abingdon Street	1307 North Abingdon Street
000-8460	1935	House, 2110 Emerson Street, North	2110 North Emerson Street
000-8461	1922	House, 4403 18th Street North	4403 18th Street North
000-8462	1930	House, 4404 19th Street North	4404 19th Street North
000-8463	1910	House, 1918 North Glebe Road	1918 North Glebe Road
000-8464	1930	House, 4722 20th Street North	4722 20th Street North
000-8465	1920	House, 1809 North Culpeper Street	1809 North Culpeper Street
000-8466	1925	House, 1827 North Culpeper Street	1827 North Culpeper Street
000-8467	1930	House, 1831 North Culpeper Street	1831 North Culpeper Street
000-8468	1910	House, 1931 North Culpeper Street	1931 North Culpeper Street
000-8469	1936	Cemetery of Mt. Salvation Baptist Church, 1961 North Culpeper Street	1961 North Culpeper Street
000-8470	1915	House, 1965 North Culpeper Street	1965 North Culpeper Street
000-8471	1915	House, 1713 North Cameron Street	1713 North Cameron Street
000-8472	1915	House, 1708 North Cameron Street	1708 North Cameron Street
000-8473	1920	House, 1720 North Cameron Street	1720 North Cameron Street
000-8474	1915	House, 1810 North Cameron Street	1810 North Cameron Street
000-8475	1932	House, 1816 Cameron Street, North	1816 North Cameron Street
000-8476	1925	House, 1828 Cameron Street, North	1828 North Cameron Street
000-8477	1935	House, 1511 Wakefield Street, North	1511 North Wakefield Street
000-8478	1925	House, 1834 Cameron Street, North	1834 North Cameron Street
000-8479	1920	House, 1917 Cameron Street, North	1917 North Cameron Street
000-8480	1915	House, 1924 Cameron Street, North	1924 North Cameron Street
000-8481	1930	House, 1950 Cameron Street, North	1950 North Cameron Street
000-8482	1915	House, 1937 Culpepper Street, North	1937 North Culpepper Street
000-8483	1915	House, 1917 Culpepper Street, North	1917 North Culpepper Street
000-8484	1920	House, 1836 Culpepper Street, North	1836 North Culpepper Street
000-8485	1930	House, 1962 North Culpeper Street	1962 North Culpeper Street
000-8486	1920	House, 2000 Culpepper Street, North	2000 North Culpepper Street
000-8487	1920	House, 2006 Culpepper Street, North	2006 North Culpepper Street
000-8488	1930	House, 2010 Culpepper Street, North	2010 North Culpepper Street
000-8489	1920	House, 2014 Culpepper Street, North	2014 North Culpepper Street
000-8490	1925	House, 2116 Culpepper Street, North	2116 North Culpepper Street
000-8491	1915	House, 4830 22nd Street North	4830 22nd Street North
000-8492	1925	House, 2113 Cameron Street, North	2113 North Cameron Street
000-8493	1925	House, 2114 Cameron Street, North	2114 North Cameron Street

Inventory of all properties, showing date, sorted by ID number					
DHR Id # Date Resource Name Address					
000-8494	1930	Multiple Dwelling, 9906 -9908 22nd Street North	9906 9908 22nd Street North		
000-8495	1910	House, 4910 22nd Street North	4910 22nd Street North		
000-8496	1910	House, 4914 22nd Street North	4914 22nd Street		
000-8497	1925	House, 2117 Dinwiddie Street, North	2117 North Dinwiddie Street		
000-8498	1920	House, 2107 Dinwiddie Street, North	2107 North Dinwiddie Street		
000-8499	1915	House, 2023 Dinwiddie Street, North	2023 North Dinwiddie Street		
000-8500	1910	House, 2017 Dinwiddie Street, North	2017 North Dinwiddie Street		
000-8501	1920	House, 2010 Dinwiddie Street, North	2010 North Dinwiddie Street		
000-8502	1910	House, 2102 Dinwiddie Street, North	2102 North Dinwiddie Street		
000-8503	1900	House, 5008 22nd Street North	5008 22nd Street North		
000-8504	1900	House, 5010 22nd Street North	5010 22nd Street North		
000-8505	1900	House, 5010 22nd Street, North	5012 22nd Street North		
000-8505	1900	House, 5012 22nd Street, North	5012 22nd Street North		
		House, 2115 Edison Street, North			
000-8507	1915		2115 North Edison Street 2111 North Edison Street		
000-8508	1920	House, 2111 Edison Street, North			
000-8509	1904	Church, 5000 Lee Highway	5000 Lee Highway		
000-8510	1900	House, 5019 22nd Street North	5019 22nd Street North		
000-8511	1915	Garage, 2208 Edison Street, North	2208 North Edison Street		
000-8512	1930	Restaurant, 5050 Lee Highway	5050 Lee Hightway		
000-8513	1920	House, 5145 22nd Street North	5145 22nd Street North		
000-8514	1920	House, 5149 22nd Street North	5149 22nd Street North		
000-8515	1935	House, 1310 Abingdon Street, North	1310 North Abingdon Street		
000-8516	1920	House, 2108 Emerson Street, North	2108 North Emerson Street		
000-8517	1920	House, 2106 Emerson Street, North	2106 North Emerson Street		
000-8518	1920	House, 2104 Emerson Street, North	2104 North Emerson Street		
000-8519	1920	House, 2100 Emerson Street, North	2100 North Emerson Street		
000-8520	1915	House, 5110 22nd Street North	5110 22nd Street North		
000-8521	1920	House, 5116 22nd Street North	5116 22nd Street North		
000-8522	1930	House, 5118 22nd Street North	5118 22nd Street North		
000-8523	1920	House, 2107 Emerson Street, North	2107 North Emerson Street		
000-8524	1925	House, 2116 - 2116 1/2 Edison Street, North	2116 North Edison Street		
000-8525	1910	House, 2112 Edison Street, North	2112 North Edison Street		
000-8526	1915	House, 2100 Edison Street, North	2100 North Edison Street		
000-8527	1935	House, 2105 Emerson Street, North	2105 North Emerson Street		
000-8528	1930	House, 2101 Emerson Street, North	2101 North Emerson Street		
000-8529	1920	House, 2029 Emerson Street, North	2029 North Emerson Street		
000-8530	1920	House, 2021 Emerson Street, North	2021 North Emerson Street		
000-8531	1920	House, 2017 Emerson Street, North	2017 North Emerson Street		
000-8532	1920	House, 2017 Emerson Street, North	2017 North Emerson Street		
000-8533	1920	House, 2009 Emerson Street, North	2009 North Emerson Street		
000-8533	1920	House, 2009 Emerson Street, North	2009 North Emerson Street		
000-8535	1928	House, 2002 Enlerson Street, North	2008 North Edison Street		
000-8536	1920	House, 1950 Edison Street, North	1950 North Edison Street		
000-8537	1932	House, 1944 Edison Street, North	1944 North Edison Street		
000-8538	1920	House, 1953 Emerson Street, North	1953 North Emerson Street		

Inventory of all properties, showing date, sorted by ID number			
DHR Id #	Date	Resource Name	Address
000-8539	1920	House, 1949 Emerson Street, North	1949 North Emerson Street
000-8540	1920	House, 5111 19th Road North	5111 19th Road North
000-8541	1905	House, 1942 Emerson Street, North	1942 North Emerson Street
000-8542	1935	House, 1908 Emerson Street, North	1908 North Emerson Street
000-8543	1920	House, 5124 19th Road North	5124 19th Road North
000-8544	1915	House, 1945 Edison Street, North	1945 North Edison Street
000-8545	1930	House, 1927 Edison Street, North	1927 North Edison Street
000-8546	1910	House, 1905 North Edison Street	1905 North Edison Street
000-8547	1915	House, 1920 North Dinwiddie Street	1920 North Dinwiddie Street
000-8548	1930	House, 1923 North Dinwiddie Street	1923 North Dinwiddie Street
000-8549	1900	House, 4947 18th Street North	4947 18th Street North
000-8550	1920	House, 1703 North Edison Street	1703 North Edison Street
000-8551	1920	House, 1715 North Edison Street	1715 North Edison Street
000-8552	1920	House, 1729 North Edison Street	1729 North Edison Street
000-8552	1910	Church, Cemetery, 1500 North Glebe Road	1500 North Glebe Road
000-8554	1920	House, 1521 North Abingdon Street	1962 North Culpeper Street
000-8555	1920	House, 1515 North Abingdon Street	1515 North Abingdon Street
000-8556	1930	House, 1511 North Abingdon Street	1511 North Abingdon Street
000-8557	1925	House, 4643 15th Street North	4643 15th Street North
000-8558	1932	House, 4639 15th Street North	4639 15th Street North
000-8559	1930	House, 4635 15th Street North	4635 15th Street North
000-8560	1930	House, 4631 15th Street North	4631 15th Street North
000-8561	1930	House, 1416 North Glebe Road	1416 North Glebe Road
000-8562	1935	House, 4622 15th Street North	4622 15th Street North
000-8563	1932	House, 4639 15th Street North	4639 15th Street North
000-8564	1935	House, 4630 15th Street North	4630 15th Street North
000-8565	1930	House, 4638 15th Street North	4638 15th Street North
000-8566	1925	House, 4642 15th Street North	4642 15th Street North
000-8567	1935	House, 1518 North Abingdon Street	1518 North Abingdon Street
000-8568	1935	House, 1514 North Abingdon Street	1514 North Abingdon Street
000-8569	1935	House, 1510 North Abingdon Street	1510 North Abingdon Street
000-8570	1935	House, 1506 North Abingdon Street	1506 North Abingdon Street
000-8571	1935	House, 1502 North Abingdon Street	1502 North Abingdon Street
000-8572	1935	House, 1416 North Abingdon Street	1416 North Abingdon Street
000-8573	1935	House, 1412 North Abingdon Street	1412 North Abingdon Street
000-8574	1935	House, 1408 North Abingdon Street	1408 North Abingdon Street
000-8575	1935	House, 1402 North Abingdon Street	1402 North Abingdon Street
000-8576	1935	House, 1405 North Abingdon Street	1405 North Abingdon Street
000-8577	1930	House, 4639 14th Street, North	4639 14th Street, North
000-8578	1930	House, 4635 14th Street, North	4635 14th Street, North
000-8579	1935	House, 4627 14th Street, North	4627 14th Street, North
000-8580	1934	House, 4623 14th Street, North	4623 14th Street, North
000-8581	1934		1412 North Glebe Road
		House, 1412 Glebe Road, North	
000-8582	1935	House, 1300 Glebe Road, North	1300 North Glebe Road
000-8583	1935	House, 1402 Glebe Road, North	1402 North Glebe Road

Inventory of all properties, showing date, sorted by ID number			
DHR Id #	Date	Resource Name	Address
000-8584	1935	House, 1314 Glebe Road, North	1314 North Glebe Road
000-8585	1930	House, 4618 14th Street North	4618 14th Street North
000-8586	1934	House, 4622 14th Street North	4622 14th Street North
000-8587	1930	House, 4626 14th Street North	4626 14th Street North
000-8588	1935	House, 4630 14th Street North	4630 14th Street North
000-8589	1935	House, 4634 14th Street North	4634 14th Street North
000-8590	1930	House, 1321 Abingdon Street, North	1321 North Abingdon Street
000-8591	1935	House, 1311 Abingdon Street, North	1311 North Abingdon Street
000-8592	1935	House, 4643 13th Street North	4643 13th Street North
000-8593	1935	House, 1318 Abingdon Street, North	1318 North Abingdon Street
000-8594	1935	House, 1314 Abingdon Street, North	1314 North Abingdon Street
000-8595	1930	House, 1515 Wakefield Street, North	1515 North Wakefield Street
000-8596	1935	House, 1306 Abingdon Street, North	1306 North Abingdon Street
000-8597	1935	House, 1302 Abingdon Street, North	1302 North Abingdon Street
000-8598	1935	House, 4641 13th Street North	4641 13th Street North
000-8599	1935	House, 4637 13th Street North	4637 13th Street North
000-8600	1935	House, 4631 13th Street North	4631 13th Street North
000-8601	1935	House, 4627 13th Street North	4627 13th Street North
000-8602	1935	House, 4623 13th Street North	4623 13th Street North
000-8603	1920	House, 1306 Glebe Road, North	1306 North Glebe Road
000-8604	1928	House, 1509 Glebe Road, North	1509 North Glebe Road
000-8605	1935	House, 4617 13th Street North	4617 13th Street North
000-8606	1934	House, 4620 13th Street North	4620 13th Street North
000-8607	1920	House, 4624 13th Street North	4624 13th Street North
000-8608	1927	House, 4628 13th Street North	4628 13th Street North
000-8609	1930	House, 4636 13th Street North	4636 13th Street North
000-8610	1930	House, 4640 13th Street North	4640 13th Street North
000-8611	1930	4646 13th Street North	4646 13th Street North
000-8612	1935	House, 1223 Abingdon Street, North	1223 North Abingdon Street
000-8613	1935	House, 1226 North Abingdon Street	1226 North Abingdon Street
000-8614	1935	House, 1218 North Abingdon Street	1218 North Abingdon Street
000-8615	1935	House, 1214 North Abingdon Street	1214 North Abingdon Street
000-8616	1930	House, 1200 North Abingdon Street	1200 North Abingdon Street
000-8617	1930	House, 1122 North Aberdeen Street	1122 North Aberdeen Street
000-8618	1935	House, 1118 North Aberdeen Street	1118 North Aberdeen Street
000-8619	1935	House, 4721 11th Street North	4721 11th Street North
000-8620	1935	House, 4729 Washington Boulevard	4729 Washington Boulevard
000-8620	1935		-
		House, 4731 Washington Boulevard	4731 Washington Boulevard
000-8622	1935	House, 4735 Washington Boulevard	4735 Washington Boulevard
000-8623	1930	House, 1259 North Buchanan Street	1259 North Buchanan Street
000-8624	1932	House, 1263 North Buchanan Street	1263 North Buchanan Street
000-8625	1935	House, 1258 North Buchanan Street	1258 North Buchanan Street
000-8626	1935	House, 1256 North Buchanan Street	1256 North Buchanan Street
000-8627	1925	House, 4803 Washington Boulevard	4803 Washington Boulevard
000-8628	1935	House, 4807 Washington Boulevard	4807 Washington Boulevard

Inventory of all properties, showing date, sorted by ID number			
DHR Id #	Date	Resource Name	Address
000-8629	1935	House, 4720 Washington Boulevard	4720 Washington Boulevard
000-8630	1935	House, 4802 Washington Boulevard	4802 Washington Boulevard
000-8631	1935	House, 4806 Washington Boulevard	4806 Washington Boulevard
000-8632	1935	House, 4814 Washington Boulevard	4814 Washington Boulevard
000-8633	1935	House, 4819 Washington Boulevard	4819 Washington Boulevard
000-8634	1929	House, 4903 Washington Boulevard	4903 Washington Boulevard
000-8635	1940	House, 4900 Washington Boulevard	4900 Washington Boulevard
000-8636	1920	House, 4905 Washington Boulevard	4905 Washington Boulevard
000-8637	1935	House, 4907 Washington Boulevard	4907 Washington Boulevard
000-8638	1925	House, 4909 Washington Boulevard	4909 Washington Boulevard
000-8639	1920	House, 4810 13th Street North	4810 13th Street North
000-8640	1920	House, 4818 13th Street North	4818 13th Street North
000-8641	1935	House, 4822 13th Street North	4822 13th Street North
000-8642	1930	House, 4900 13th Street North	4900 13th Street North
000-8643	1935	House, 4904 13th Street North	4904 13th Street North
000-8644	1935	House, 4901 13th Street North	4901 13th Street North
000-8645	1925	House, 5003 13th Street North	5003 13th Street North
000-8646	1935	House, 5005 13th Street, North	5005 13th Street, North
000-8647	1935	House, 5217 11th Road, North	5217 11th Road, North
000-8648	1935	House, 5000 13th Street, North	5000 13th Street, North
000-8649	1935	House, 5017 13th Street, North	5017 13th Street, North
000-8650	1925	House, 1306 North Edison Street	1306 North Edison Street
000-8651	1930	House, 1300 North Edison Street	1300 North Edison Street
000-8652	1935	House, 4920 Washington Boulevard	4920 Washington Boulevard
000-8653	1935	House, 1215 North Dinwiddie Street	1215 North Dinwiddie Street
000-8654	1935	House, 1211 North Dinwiddie Street	1211 North Dinwiddie Street
000-8655	1933	House, 1207 North Dinwiddie Street	1207 North Dinwiddie Street
000-8656	1935	House, 1218 North Dinwiddie Street	1218 North Dinwiddie Street
000-8657	1935	House, 1202 North Dinwiddie Street	1202 North Dinwiddie Street
000-8658	1935	House, 1158 North Columbus Street	1158 North Columbus Street
000-8659	1935	House, 1202 North Columbus Street	1202 North Columbus Street
000-8660	1935	House, 1214 North Columbus Street	1214 North Columbus Street
000-8661	1930	House, 1205 North Columbus Street	1205 North Columbus Street
000-8662	1935	House, 1157 North Columbus Street	1157 North Columbus Street
000-8663	1935	House, 4815 11th Street, North	4815 11th Street, North
000-8664	1935	House, 4807 11th Street, North	4807 11th Street, North
000-8665	1935	House, 4808 11th Street, North	4808 11th Street, North
000-8666	1935	House, 4812 11th Street, North	4812 11th Street, North
		House, 4812 11th Street, North	
000-8667	1935	· · · · · · · · · · · · · · · · · · ·	4816 11th Street, North
000-8668	1935	House, 4902 11th Street, North	4902 11th Street, North
000-8669	1935	House, 4901 11th Street, North	4901 11th Street, North
000-8670	1915	House, 1021 North Edison Street	1021 North Edison Street
000-8671	1925	House, 1022 North Edison Street	1022 North Edison Street
000-8672	1935	House, 985 North Frederick Street	985 North Frederick Street
000-8673	1935	House, 1408 North Frederick Street	1408 North Frederick Street

Inventory of all properties, showing date, sorted by ID number			
DHR Id #	Date	Resource Name	Address
000-8674	1935	House, 1320 North Frederick Street	1320 North Frederick Street
000-8675	1934	House, 1314 North Frederick Street	1314 North Frederick Street
000-8676	1936	House, 1308 North Frederick Street	1308 North Frederick Street
000-8677	1935	House, 5163 Washington Boulevard	5163 Washington Boulevard
000-8678	1935	House, 5211 Washington Boulevard	5211 Washington Boulevard
000-8679	1935	House, 5215 Washington Boulevard	5215 Washington Boulevard
000-8680	1935	House, 1319 Greenbrier Street	1319 North Greenbrier Street
000-8681	1915	House, 5208 Washington Boulevard	5208 Washington Boulevard
000-8682	1935	House, 5212 Washington Boulevard	5212 Washington Boulevard
000-8683	1935	House, 5216 Washington Boulevard	5216 Washington Boulevard
000-8684	1935	House, 5220 Washington Boulevard	5220 Washington Boulevard
000-8685	1935	House, 5220 Washington Boulevard	5306 Washington Boulevard
000-8686	1935	House, 1211 North Harrison Street	1211 North Harrison Street
000-8687	1935	House, 1210 North Harrison Street	1210 North Harrison Street
000-86887	1935	House, 1210 North Harrison Street	1210 North Harrison Street
000-8689	1935	House, 1203 North Harrison Street	1203 North Harrison Street
000-8690	1920	House, 5213 12th Street, North	5213 12th Street, North
000-8691	1920	House, 1202 North Frederick Street	1202 North Frederick Street
000-8692	1935	House, 1142 North Frederick Street	1142 North Frederick Street
000-8693	1920	House, 5212 12th Street, North	5212 12th Street, North
000-8694	1935	House, 1141 North Harrison Street	1141 North Harrison Street
000-8695	1936	House, 1142 North Harrison Street	1142 North Harrison Street
000-8696	1935	House, 1138 North Harrison Street	1138 North Harrison Street
000-8697	1930	House, 1525 Glebe Road, North	1525 North Glebe Road
000-8698	1925	House, 5213 11th Road, North	5213 11th Road, North
000-8699	1925	House, 1118 North Frederick Street	1118 North Frederick Street
000-8700	1925	House, 1119 North Harrison Street	1119 North Harrison Street
000-8701	1920	House, 1101 North Harrison Street	1101 North Harrison Street
000-8702	1925	House, 5231 11th Street, North	5231 11th Street, North
000-8703	1921	House, 5227 11th Street, North	5227 11th Street, North
000-8704	1923	House, 5215 11th Street, North	5215 11th Street, North
000-8705	1920	House, 4432 16th Street North	4432 16th Street North
000-8706	1925	House, 5220 11th Street, North	5220 11th Street, North
000-8707	1905	House, 5420 11th Street, North	5420 11th Street, North
000-8708	1920	House, 1020 North Frederick Street	1020 North Frederick Street
000-8709	1930	House, 1008 North Frederick Street	1008 North Frederick Street
000-8710	1925	House, 5305 10th Street, North	5305 10th Street, North
000-8711	1930	Garage, 5500 9th Road, North	5500 9th Road, North
000-8712	1930	House, 897 North Jefferson Street	897 North Jefferson Street
000-8713	1925	House, 5420 9th Road, North	5420 9th Road, North
000-8714	1915	House, 882 North Harrison Street	882 North Harrison Street
000-8715	1913	House, 1524 Wakefield Street, North	1524 North Wakefield Street
000-8715	1932	House, 965 North Harrison Street	965 North Harrison Street
			902 North Greenbrier Street
000-8717	1920	House, 902 North Greenbrier Street	
000-8718	1920	House, 909 North Greenbrier Street	909 North Greenbrier Street

Inventory of all properties, showing date, sorted by ID number						
DHR Id #	DHR Id #      Date      Resource Name      Address					
000-8719	1920	House, 905 North Greenbrier Street	905 North Greenbrier Street			
000-8720	1915	House, 900 Frederick Street, North	900 North Frederick Street			
000-8721	1920	House, 905 Frederick Street, North	905 North Frederick Street			
000-8722	1920	Multiple Dwelling, 901 Frederick Street, North	901 North Frederick Street			
000-8723	1920	House, 5137 9th Street North	5137 9th Street North			
000-8724	1920	House, 5133 9th Street North	5133 9th Street North			
000-8725	1925	House, 5129 9th Street North	5129 9th Street North			
000-8726	1920	House, 5121 9th Street North	5121 9th Street North			
000-8727	1925	House, 5115 9th Street North	5115 9th Street North			
000-8728	1925	House, 5109 9th Street North	5109 9th Street North			
000-8729	1925	House, 5116 9th Street North	5116 9th Street North			
000-8730	1935	House, 5124 9th Street North	5124 9th Street North			
000-8731	1930	House, 5130 9th Street North	5130 9th Street North			
000-8731	1930	House, 872 Frederick Street, North	872 North Frederick Street			
000-8732	1930	House, 866 Frederick Street, North	866 North Frederick Street			
000-8733	1920	House, 724 Frederick Street, North	724 North Frederick Street			
000-8734	1900	House, 858 Frederick Street, North	858 North Frederick Street			
		House, 871 Greenbrier Street, North				
000-8736	1922		871 North Greenbrier Street			
000-8737	1925	Stonewall Jackson Elementary School	855 North Edison Street			
000-8738	1937	House, 1510 George Mason Drive, North	1510 North George Mason Drive			
000-8739	1935	House, 1420 George Mason Drive, North	1420 North George Mason Drive			
000-8740	1936	House, 1418 Edison Street, North	1418 North Edison Street			
000-8741	1925	House, 1410 Edison Street, North	1410 North Edison Street			
000-8742	1930	House, 1415 Edison Street, North	1415 North Edison Street			
000-8743	1935	House, 1409 Edison Street, North	1409 North Edison Street			
000-8744	1925	House, 5005 14th Street North	5005 14th Street North			
000-8745	1925	House, 5002 14th Street North	5002 14th Street North			
000-8746	1935	House, 4932 14th Street North	4932 14th Street North			
000-8747	1930	House, 4918 14th Street North	4918 14th Street North			
000-8748	1925	House, 891 Harrison Street, North	891 North Harrison Street			
000-8749	1920	House, 4919 14th Street North	4919 14th Street North			
000-8750	1930	House, 4910 14th Street North	4910 14th Street North			
000-8751	1935	House, 4906 14th Street, North	4906 14th Street, North			
000-8752	1935	House, 4902 14th Street, North	4902 14th Street, North			
000-8753	1935	House, 4827 14th Street, North	4827 14th Street, North			
000-8754	1935	House, 4322 14th Street, North	4322 14th Street, North			
000-8755	1935	Mr. Mojo's Manor	4818 14th Street, North			
000-8756	1935	House, 4813 14th Street, North	4813 14th Street, North			
000-8757	1935	House, 1408 North Buchanan Street	1408 North Buchanan Street			
000-8758	1935	House, 1303 North Buchanan Street	1303 North Buchanan Street			
000-8759	1935	House, 4805 13th Street, North	4805 13th Street, North			
000-8760	1935	House, 4809 13th Street, North	4809 13th Street, North			
000-8761	1935	House, 4813 13th Street, North	4813 13th Street, North			
000-8762	1945	House, 5542 11th Road, North	5542 11th Road, North			
000-8763	1936	House, 1111 Jefferson Street, North	1111 North Jefferson Street			
200 0700	1750					

Inventory of all properties, showing date, sorted by ID number					
DHR Id # Date Resource Name Address					
000-8764	1920	House, 872 Harrison Street, North	872 North Harrison Street		
000-8765	1920	House, 856 Harrison Street, North	856 North Harrison Street		
000-8766	1935	House, 852 Harrison Street, North	852 North Harrison Street		
000-8767	1935	House, 846 Harrison Street, North	846 North Harrison Street		
000-8768	1935	Restaurant, 5517 Wilson Boulevard	5517 Wilson Boulevard		
000-8769	1930	House, 840 Jefferson Street, North	840 North Jefferson Street		
000-8770	1920	House, 844 Jefferson Street, North	844 North Jefferson Street		
000-8771	1865	House, 864 Jefferson Street, North	864 North Jefferson Street		
000-8772	1920	House, 5619 Jacksonville Street, North	5619 North Jacksonville Street		
000-8773	1920	House, 5633 Wilson Boulevard	5633 Wilson Boulevard		
000-8774	1925	House, 5651 Wilson Boulevard	5651 Wilson Boulevard		
000-8775	1935	House, 5653 8th Road North	5653 8th Road North		
000-8776	1930	House, 5631 8th Road North	5631 8th Road North		
000-8770	1930	,	5627 8th Road North		
		House, 5627 8th Road North			
000-8778	1920	Church, 5618 Wilson Boulevard	5618 Wilson Boulevard		
000-8779	1920	House, 5616 Wilson Boulevard	5616 Wilson Boulevard		
000-8780	1920	House, 825 North Jefferson Street	825 North Jefferson Street		
000-8781	1920	House, 824 North Jefferson Street	824 North Jefferson Street		
000-8782	1935	House, 812 North Jefferson Street	812 North Jefferson Street		
000-8783	1920	House, 5614 8th Road North	5614 8th Road North		
000-8784	1920	House, 5634 8th Road North	5634 8th Road North		
000-8785	1935	House, 807 Harrison Street, North	807 North Harrison Street		
000-8786	1900	House, 5140 Wilson Boulevard	5140 A & B Wilson Boulevard		
000-8787	1900	House, 818 Frederick Street, North	818 North Frederick Street		
000-8788	1900	House, 812 Frederick Street, North	812 North Frederick Street		
000-8789	1900	House, 806 Frederick Street, North	806 North Frederick Street		
000-8790	1900	House, 730 Frederick Street, North	730 North Frederick Street		
000-8791	1930	House, 1520 Wakefield Street, North	1520 North Wakefield Street		
000-8792	1900	House, 5132 8th Street North	5132 8th Street North		
000-8793	1910	House, 746 Emerson Street, North	746 North Emerson Street		
000-8794	1900	House, 750 North Emerson Street	750 North Emerson Street		
000-8795	1900	House, 805 North Emerson Street	805 North Emerson Street		
000-8796	1915	House, 741 North Emerson Street	741 North Emerson Street		
000-8797	1920	House, 524 North Edison Street	524 North Edison Street		
000-8798	1925	House, 518 North Edison Street	518 North Edison Street		
000-8799	1930	House, 506 North Edison Street	506 North Edison Street		
000-8800	1925	House, 411 Frederick Street, North	411 North Frederick Street		
000-8801	1925	House, 5210 5th Street North	5210 5th Street North		
000-8802	1925	House, 5328 5th Street North	5328 5th Street North		
000-8802	1925	House, 5328 5th Street North	5302 5th Street North		
000-8804	1935	House, 721 North Jefferson Street	721 North Jefferson Street		
000-8804	1925	House, 721 North Jefferson Street	713 North Jefferson Street		
000-8806	1920	House, 705 North Jefferson Street	705 North Jefferson Street		
000-8807	1925	House, 701 North Jefferson Street	701 North Jefferson Street		
000-8808	1925	House, 627 North Jefferson Street	627 North Jefferson Street		

DHR Id #	Date	Resource Name	Address
000-8809	1935	House, 615 Jefferson Street, North	615 North Jefferson Street
000-8810	1925	House, 609 Jefferson Street, North	609 North Jefferson Street
000-8811	1910	House, 605 Jefferson Street, North	605 North Jefferson Street
000-8812	1925	House, 507 Jefferson Street, North	507 North Jefferson Street
000-8813	1930	House, 5657 8th Street North	5657 8th Street North
000-8814	1920	House, 5645 8th Street North	5645 8th Street North
000-8815	1936	House, 5627 8th Street North	5627 8th Street North
000-8816	1935	House, 1519 North Wakefield Street	1519 North Wakefield Street
000-8817	1935	House, 5624 8th Street North	5624 8th Street North
000-8818	1935	House, 1523 North Wakefield Street	1523 North Wakefield Street
000-8819	1934	House, 5623 7th Street North	5623 7th Street North
000-8820	1936	House, 5627 7th STreet North	5627 7th Street North
000-8821	1925	House, 1527 North Wakefield Street	1527 North Wakefield Street
000-8822	1930	House, 5635 7th Street North	5635 7th STreet North
000-8823	1935	House, 1531 North Wakefield Street	1531 North Wakefield Street
000-8824	1935	House, 862 Frederick Street, North	862 North Frederick Street
000-8825	1930	House, 1406 Glebe Road, North	1406 North Glebe Road
000-8826	1935	House, 5214 11th Street North	5214 11th Street North
000-8827	1995	House, 105 Oakland Street, North	105 North Oakland Street
000-8828	1965	Commercial Building, 921 Jackson Street, North	921 North Jackson Street
000-8829	1970	House, 3233 Arlington Boulevard	3233 Arlington Boulevard
000-8830	1980	House, 3201 1st Place North	3201 1st Place North
000-8831	1937	House, 5009 13th Street North	5009 13th Street North
000-8832	1960	House, 100 Irving Street, North	100 North Irving Street

	ry of all properties, showing resource		
DHR Id #	Resource Name	Individual Resource Type	Style
000-5787	House, 5151 14th Street North	Single Dwelling	Italianate
000-7823	House, 4017 11th Street North	Single Dwelling	Bungalow/Craftsman
000-7824	House, 4011 11th Street North	Single Dwelling	Queen Anne
		Shed	Other
000-7825	Apartments, 1123-1125 Randolph Street, North	Apartment Building	Other
000-7826	Multiple Dwelling, 4030 Washington Boulevard	Apartment Building	Art Deco
000-7827	Tax Matters Associates	Commercial Building	Other
000-7828	House, 1002 Monroe Street, North	Carport	Other
		Single Dwelling	Bungalow/Craftsman
000-7829	House, 1003 Nelson Street, North	Single Dwelling	Bungalow/Craftsman
000-7830	Commercial Building, 1019 Nelson Street, North	Commercial Building	Bungalow/Craftsman
000-7831	Rowhouses, 1041-1057 Nelson Street, North	Shed	Other
		Multiple dwelling	Colonial Revival
000-7832	Rowhouses, 1036-1062 Monroe Street, North	Multiple dwelling	Colonial Revival
		Barbecue Pit	Other
		Shed	Other
		Shed	Other
000-7833	Rowhouses, 1061-1067 Nelson Street, North	Multiple dwelling	Colonial Revival
000-7834	Rowhouses, 1033-1055 Monroe Street, North	Multiple dwelling	Colonial Revival
		Shed	Other
000-7835	Service Station, 3444 Washington Boulevard	Gas Station	Moderne
000-7836	Funeral Home, 3901 Fairfax Drive	Funeral Home	Classical Revival
000-7837	House, 1016 Randolph Street, North	Single Dwelling	Bungalow/Craftsman
000-7838	Church, 4201 Fairfax Drive, North	Church	Colonial Revival
000-7839	House, 1021 Stafford Street, North	Shed	Other
000-7037		Single Dwelling	Other
000-7840	Multiple Dwelling, 1032 Stafford Street, North	Multiple dwelling	Other
000-7841	House, 1206 Stafford Street, North	Single Dwelling	Bungalow/Craftsman
000-7842	House, 1205 Stuart Street, North	Garage	Other
000 7042		Single Dwelling	Colonial Revival
000-7843	House, 1209 Stuart Street, North	Single Dwelling	Colonial Revival
000-7844	House, 1210 Stuart Street, North	Garage	Other
		Single Dwelling	Other
000-7845	House, 1206 Stuart Street, North	Shed	Other
		Single Dwelling	Tudor Revival
000-7846	Multiple Dwelling, 1200 Stuart Street, North	Apartment Building	Other
000-7847	Multiple Dwelling, 1201 Taylor Street, North	Apartment Building	Other
000-7848	House, 1207 Taylor Street, North	Shed	Other
		Single Dwelling	Other
000-7849	House, 1211 Taylor Street, North	Single Dwelling	Tudor Revival
000-7850	House, 4210 Washington Boulevard	Garage	Other
		Single Dwelling	Queen Anne
000-7851	House, 1141 Stuart Street, North	Shed	Other
		Single Dwelling	Tudor Revival

Inventory of all properties, showing resource type and style, sorted by ID number					
DHR Id #	Resource Name	Individual Resource Type	Style		
000-7852	House, 1137 Stuart Street, North	Shed	Other		
		Single Dwelling	Colonial Revival		
000-7853	Duplex, 1133 Stuart Street, North	Shed	Other		
		Multiple dwelling	Other		
000-7854	House, 1106 Stuart Street, North	Shed	Other		
		Single Dwelling	Other		
000-7855	House, 1110 Stuart Street, North	Single Dwelling	Other		
000-7856	House, 1114 Stuart Street, North	Garage	Other		
		Single Dwelling	Other		
000-7857	House, 1118 Stuart Street, North	Garage	Other		
		Single Dwelling	Other		
000-7858	House, 1120 Stuart Street, North	Shed	Other		
		Single Dwelling	Other		
000-7859	House, 1124 Stuart Street, North	Single Dwelling	Other		
000-7860	Multiple Dwelling, 1128 Stuart Street, North	Single Dwelling	Bungalow/Craftsman		
000-7861	House, 1132 Stuart Street, North	Single Dwelling	Bungalow/Craftsman		
000-7862	House, 1132 Stuart Street, North	Single Dwelling	Other		
000-7863	Commercial Building and Dwelling, 1142-1144	Mixed:Commerce/Domestic	Art Deco		
00-7803	Stuart Street, North				
00 70 4		Garage	Other		
000-7864	Commercial Building, 4332 Washington Boulevard	Commercial Building	Other		
000-7865	House, 1101 Taylor Street, North	Shed	Other		
		Single Dwelling	Other		
000-7866	House, 1129 Utah Street, North	Single Dwelling	Tudor Revival		
000-7867	House, 1109 Utah Street, North	Single Dwelling	Bungalow/Craftsman		
000-7868	House, 1101 Utah Street, North	Single Dwelling	Bungalow/Craftsman		
000-7869	House, 1142 Utah Street, North	Shed	Other		
		Single Dwelling	Other		
000-7870	House, 1144 Utah Street, North	Shed	Other		
		Single Dwelling	Other		
000-7871	House, 1131 Vermont Street, North	Single Dwelling	Colonial Revival		
000-7872	House, 1184 Vermont Street, North	Single Dwelling	Colonial Revival		
000-7873	Service Station, 4530 Glebe Road, North	Service Station	Other		
000-7874	Commercial Building, 1105 Glebe Road, North	Shed	Other		
		Commercial Building	Other		
000-7875	House, 823 Wakefield Street, North	Single Dwelling	Colonial Revival		
000-7876	House, 825 Wakefield Street, North	Single Dwelling	Colonial Revival		
000-7870	House, 832 Wakefield Street, North	Single Dwelling	Colonial Revival		
00-7877	House, 832 Wakefield Street, North	Single Dwelling	Colonial Revival		
000-7879	House, 824 Wakefield Street, North	Garage	Other		
		Single Dwelling	Colonial Revival		
000-7880	House, 820 Wakefield Street, North	Shed	Other		
		Single Dwelling	Colonial Revival		
000-7881	House, 816 Wakefield Street, North	Single Dwelling	Colonial Revival		
000-7882	Multiple Dwelling, 4525-4527 Wilson Boulevard	Multiple dwelling	International Style		
000-7883	Multiple Dwelling, 815 Woodrow Street, North	Multiple dwelling	Other		

Inventory of all properties, showing resource type and style, sorted by ID number					
DHR Id #	Resource Name	Individual Resource Type	Style		
000-7884	House, 817 Woodrow Street, North	Single Dwelling	Bungalow/Craftsman		
000-7885	House, 823 Woodrow Street, North	Single Dwelling	Colonial Revival		
000-7886	House, 827 Woodrow Street, North	Single Dwelling	Colonial Revival		
000-7887	House, 835 Woodrow Street, North	Single Dwelling	Colonial Revival		
000-7888	House, 839 Woodrow Street, North	Single Dwelling	Colonial Revival		
000-7889	House, 838 Woodrow Street, North	Single Dwelling	Colonial Revival		
000-7890	House, 834 Woodrow Street, North	Single Dwelling	Colonial Revival		
000-7891	House, 830 Woodrow Street, North	Shed	Other		
		Shed	Other		
		Single Dwelling	Colonial Revival		
000-7892	House, 826 Woodrow Street, North	Single Dwelling	Colonial Revival		
000-7893	House, 822 Woodrow Street, North	Single Dwelling	Colonial Revival		
000-7894	House, 818 Woodrow Street, North	Shed	Other		
		Single Dwelling	Colonial Revival		
000-7895	House, 814 Woodrow Street, North	Single Dwelling	Colonial Revival		
000-7896	House, 800 Woodrow Street, North	Single Dwelling	Other		
000-7897	House, 4607 Wilson Boulevard	Single Dwelling	Colonial Revival		
000-7898	House, 4611 Wilson Boulevard	Garage	Other		
		Single Dwelling	Colonial Revival		
000-7899	Restaurant, 4617 Wilson Boulevard	Restaurant	Other		
000-7900	House, 4625 Wilson Boulevard	Single Dwelling	Colonial Revival		
000-7901	House, 809 Abingdon Street, North	Single Dwelling	Colonial Revival		
000-7902	House, 815 Abingdon Street, North	Single Dwelling	Tudor Revival		
000-7903	House, 817 Abingdon Street, North	Single Dwelling	Bungalow/Craftsman		
		Garage	Other		
000-7904	House, 821 Abingdon Street, North	Single Dwelling	Other		
		Garage	Other		
000-7905	House, 825 Abingdon Street, North	Garage	Other		
		Single Dwelling	Colonial Revival		
000-7906	House, 829 Abingdon Street, North	Single Dwelling	Other		
		Garage	Other		
000-7907	House, 839 Abingdon Street, North	Single Dwelling	Other		
000-7908	House, 843 Abingdon Street, North	Single Dwelling	Other		
000-7909	House, 847 Abingdon Street, North	Single Dwelling	Colonial Revival		
000-7910	House, 851 North Abingdon Street	Single Dwelling	Colonial Revival		
000-7911	House, 846 Abingdon Street, North	Single Dwelling	Other		
000-7912	House, 842 Abingdon Street, North	Single Dwelling	Colonial Revival		
	······································	Shed	Other		
000-7913	House, 838 North Abingdon Street	Garage	Other		
		Single Dwelling	Colonial Revival		
000-7914	House, 834 Abingdon Street, North	Garage	Other		
		Single Dwelling	Colonial Revival		
000-7915	House, 830 Abingdon Street, North	Garage	Other		
		Single Dwelling	Colonial Revival		
000-7916	House, 824 Abingdon Street, North	Single Dwelling	Colonial Revival		
000-7910	110030, 024 Abiliguoli Succi, Notul	Single Dweining	Colonial Nevival		

Inventory of all properties, showing resource type and style, sorted by ID number					
DHR Id #	Resource Name	Individual Resource Type	Style		
000-7917	House, 810 Abingdon Street, North	Single Dwelling	Colonial Revival		
000-7918	House, 814 Abingdon Street, North	Single Dwelling	Colonial Revival		
000-7919	House, 4704 8th Road North	Single Dwelling	Other		
000-7920	House, 4710 8th Road North	Single Dwelling	Other		
000-7921	House, 4714 8th Road North	Single Dwelling	Other		
000-7922	House, 815 Buchanan Street, North	Single Dwelling	Colonial Revival		
000-7923	House, 4721 Wilson Boulecard	Single Dwelling	Tudor Revival		
000-7924	House, 4719 Wilson Boulevard	Shed	Other		
		Single Dwelling	Colonial Revival		
000-7925	House, 4709 Wilson Boulevard	Single Dwelling	Tudor Revival		
000-7926	House, 4703 Wilson Boulevard	Garage	Other		
		Single Dwelling	Other		
000-7927	House, 4743 Wilson Boulevard	Single Dwelling	Other		
000-7928	House, 4741 Wilson Boulevard	Single Dwelling	Other		
000-7929	House, 4737 Wilson Boulevard	Shed	Other		
		Single Dwelling	Queen Anne		
000-7930	House, 4809 8th Road North	Single Dwelling	Other		
		Shed	Other		
000-7931	House, 4805 8th Road North	Single Dwelling	Queen Anne		
		Garage	Other		
		Barbecue Pit	Other		
		Shed	Other		
000-7932	House, 800 Buchanan Street, North	Single Dwelling	Bungalow/Craftsman		
000-7933	House, 816 Buchanan Street, North	Single Dwelling	Bungalow/Craftsman		
		Garage	Other		
000-7934	House, 822 Buchanan Street, North	Single Dwelling	Other		
		Shed	Other		
		Carport	Other		
000-7935	House, 829 Buchanan Street, North	Single Dwelling	Colonial Revival		
		Shed	Other		
000-7936	House, 835 Buchanan Street, North	Garage	Other		
		Single Dwelling	Colonial Revival		
000-7937	House, 839 Buchanan Street, North	Single Dwelling	Colonial Revival		
		Garage	Other		
000-7938	House, 843 Buchanan Street, North	Single Dwelling	Colonial Revival		
		Shed	Other		
000-7939	House, 878 Abingdon Street, North	Single Dwelling	Other		
		Garage	Other		
000-7940	House, 870 Abingdon Street, North	Single Dwelling	Colonial Revival		
000-7941	House, 866 Abingdon Street, North	Single Dwelling	Colonial Revival		
		Shed	Other		
000-7942	House, 862 Abingdon Street, North	Single Dwelling	Tudor Revival		
000-7943	House, 858 Abingdon Street, North	Single Dwelling	Colonial Revival		
		Garage	Other		
000-7944	House, 854 Abingdon Street, North	Single Dwelling	Colonial Revival		

OHR Id #	ry of all properties, showing resource t Resource Name	Individual Resource Type	Style
)00-7945	House, 850 Abingdon Street, North	Single Dwelling	Colonial Revival
00-7745	Touse, 650 Abilguon Street, North	Shed	Other
00 7046	Hanna 955 Altionalan Charad Nardh		Colonial Revival
00-7946	House, 855 Abingdon Street, North	Single Dwelling	
00-7947	House, 859 Abingdon Street, North	Single Dwelling	Colonial Revival
00-7948	House, 863 Abingdon Street, North	Single Dwelling	Colonial Revival
)00-7949	House, 867 Abingdon Street, North	Single Dwelling	Colonial Revival
000-7950	House, 871 Abingdon Street, North	Single Dwelling	Colonial Revival
000-7951	House, 877 Abingdon Street, North	Single Dwelling	Other
		Garage	Other
000-7952	Apartment Building, 4800 9th Street North	Apartment Building	Colonial Revival
00-7953	House, 4810 9th Street North	Single Dwelling	Colonial Craftsman
000-7954	House, 4820 9th Street North	Single Dwelling	Colonial Revival
		Shed	Other
00-7955	Twin Dwelling, 4824-4826 9th Street North	Multiple dwelling	Colonial Revival
000-7956	House, 4830 9th Street North	Single Dwelling	Colonial Revival
		Playhouse	Other
000-7957	Twin Dwelling. 4836-4838 9th Street North	Multiple dwelling	Colonial Revival
		Shed	Other
00-7958	House, 4810A Burlington Street, North	Single Dwelling	Bungalow/Craftsman
)00-7959	Twin Dwelling, 857-859 North Burlington Street	Multiple dwelling	Colonial Revival
)00-7960	Twin Dwelling, 853-855 North Burlington Street	Multiple dwelling	Colonial Revival
)00-7961	Twin Dwelling, 844-846 North Burlington Street	Multiple dwelling	Colonial Revival
000-7962	Twin Dwelling, 848-850 North Burlington Street	Multiple dwelling	Colonial Revival
000-7963	Twin Dwelling, 852-854 North Burlington Street	Multiple dwelling	Colonial Revival
000-7964	Twin Dwelling, 852-858 North Burlington Street	Multiple dwelling	Colonial Revival
000-7965	Multiple Dwelling, 4801 9th Street North	Multiple dwelling	Other
00-7965			Other
	Twin Dwelling, 4815-4817 9th Street North	Multiple dwelling	
00-7967	Twin Dwelling, 4819-4821 9th Street North	Multiple dwelling	Other
)00-7968	Twin Dwelling, 4823-4825 9th Street North	Multiple dwelling	Other
00-7969	Twin Dwelling, 4827-4829 9th Street North	Multiple dwelling	Other
00-7970	Twin Dwelling, 4831-4833 9th Street North	Multiple dwelling	Other
000-7971	Twin Dwelling, 4835-4837 9th Street North	Multiple dwelling	Other
000-7972	Twin Dwelling, 4839-4841 9th Street North	Multiple dwelling	Other
00-7973	Twin Dwelling, 4843-4845 9th Street North	Multiple dwelling	Other
00-7974	Twin Dwelling, 4847-4849 9th Street North	Shed	Other
		Multiple dwelling	Other
		Shed	Other
00-7975	Multiple Dwelling, 4842 Fairfax Drive	Multiple dwelling	Colonial Revival
00-7976	Multiple Dwelling, Fairfax Drive Apartments, 4832	Shed	Other
	Fairfax Drive	Multiple dwelling	Colonial Revival
000-7977	Multiple Dwelling, Fairfax Drive Apartments, 4822 Fairfax Drive	Multiple dwelling	Colonial Revival
00-7978	Multiple Dwelling, 4800 Fairfax Drive	Multiple dwelling	Colonial Revival
00-7979	House, 4846 North 9th Street	Single Dwelling	Colonial Revival
		Garage	Other

Inventory of all properties, showing resource type and style, sorted by ID number				
DHR Id #	Resource Name	Individual Resource Type	Style	
000-7980	Multiple Dwelling, 4840-4842 North 9th Street	Multiple dwelling	Colonial Revival	
000-7981	Single Dwelling, 715 North Wakefield Street	Single Dwelling	Queen Anne	
000-7982	Single Dwelling, 709 North Wakefield Street	Single Dwelling	Other	
000-7983	Single Dwelling, 705 North Wakefield Street	Single Dwelling	Bungalow/Craftsman	
		Garage	Other	
000-7984	Single Dwelling, 703 North Wakefield Street	Single Dwelling	Other	
000-7985	Single Dwelling, 4515 North 7th Street	Single Dwelling	Bungalow/Craftsman	
000-7986	Single Dwelling, 4516 North 7th Street	Single Dwelling	Bungalow/Craftsman	
000-7987	Single Dwelling, 4512 North 7th Street	Single Dwelling	Colonial Revival	
000-7988	Single Dwelling, 4508 North 7th Street	Single Dwelling	Bungalow/Craftsman	
000-7989	Single Dwelling, 4502 North 7th Street	Single Dwelling	Bungalow/Craftsman	
000-7990	Single Dwelling, 613 North Wakefield Street	Single Dwelling	Colonial Revival	
000-7991	House, 609 Wakefield Street, North	Single Dwelling	Colonial Revival	
000-7992	House, 605 Wakefield Street, North	Single Dwelling	Colonial Revival	
000-7993	House, 601 Wakefield Street, North	Single Dwelling	Colonial Revival	
000-7994	House, 4611 Carlin Springs Road, North	Single Dwelling	Other	
		Shed	Other	
		Garage	Other	
000-7995	House, 4607 Carlin Springs Road, North	Silo	Colonial Revival	
000-7996	House, 4603 Carlin Springs Road, North	Single Dwelling	Colonial Revival	
000-7997	House, 512 Wakefield Street, North	Single Dwelling	Colonial Revival	
000-7998	House, 516 Wakefield Street, North	Single Dwelling	Colonial Revival	
000-7999	House, 600 Wakefield Street, North	Single Dwelling	Colonial Revival	
		Garage	Other	
000-8000	House, 604 Wakefield Street, North	Single Dwelling	Colonial Revival	
		Garage	Other	
000-8001	House, 608 Wakefield Street, North	Single Dwelling	Colonial Revival	
000-8002	House, 612 Wakefield Street, North	Single Dwelling	Colonial Revival	
		Garage	Other	
000-8003	House, 616 Wakefield Street, North	Single Dwelling	Bungalow/Craftsman	
		Garage	Other	
000-8004	Multiple Dwelling, 700 Wakefield Street, North	Multiple dwelling	Other	
000-8005	Multiple Dwelling, 704 Wakefield Street, North	Multiple dwelling	Other	
		Garage	Other	
000-8006	House, 708 Wakefield Street, North	Single Dwelling	Bungalow/Craftsman	
000-8007	Multiple Dwelling, 712 Wakefield Street, North	Multiple dwelling	Other	
000-8008	House, 722 Wakefield Street, North	Shed	Other	
		Shed	Other	
		Single Dwelling	Colonial Revival	
000-8009	House, 732 Wakefield Street, North	Single Dwelling	Bungalow/Craftsman	
		Garage	Other	
000-8010	House, 4610 Wilson Boulevard	Single Dwelling	Queen Anne	
000-8011	House, 733 Abingdon Street, North	Single Dwelling	Colonial Revival	
000-8012	House, 729 Abingdon Street, North	Single Dwelling	Colonial Revival	
000-8013	House, 725 Abingdon Street, North	Single Dwelling	Colonial Revival	

	ry of all properties, showing reso		a. I
DHR Id #	Resource Name	Individual Resource Type	Style
000-8014	House, 4619 7th Road North	Single Dwelling	Colonial Revival
000-8015	House, 4615 7th Road North	Single Dwelling	Colonial Revival
000-8016	House, 4611 7th Road North	Single Dwelling	Colonial Revival
000-8017	House, 4610 7th Road North	Single Dwelling	Colonial Revival
000-8018	House, 4614 7th Road North	Single Dwelling	Colonial Revival
		Garage	Other
000-8019	House, 4618 7th Road North	Single Dwelling	Colonial Revival
		Garage	Other
000-8020	House, 719 Abingdon Street, North	Single Dwelling	Colonial Revival
000-8021	House, 715 Abingdon Street, North	Single Dwelling	Colonial Revival
000-8022	House, 711 Abingdon Street, North	Single Dwelling	Colonial Revival
000-8023	House, 601 Abingdon Street, North	Single Dwelling	Colonial Revival
000-8024	House, 500 Abingdon Street, North	Single Dwelling	Bungalow/Craftsman
000-8025	House, 604 Abingdon Street, North	Single Dwelling	Colonial Revival
000-8026	House, 608 Abingdon Street, North	Single Dwelling	Colonial Revival
000-8027	House, 612 Abingdon Street, North	Single Dwelling	Colonial Revival
000-8028	House, 616 Abingdon Street, North	Single Dwelling	Colonial Revival
000-8029	House, 620 Abingdon Street, North	Single Dwelling	Colonial Revival
		Shed	Other
000-8030	House, 624 Abingdon Street, North	Single Dwelling	Other
000-8031	House, 628 Abingdon Street, North	Single Dwelling	Tudor Revival
000-8032	House, 704 Abingdon Street, North	Shed	Other
		Single Dwelling	Colonial Revival
		Shed	Other
000-8033	House, 714 Abingdon Street, North	Single Dwelling	Dutch Colonial Reviva
		Garage	Other
000-8034	House, 720 Abingdon Street, North	Single Dwelling	Bungalow/Craftsman
000-8035	House, 726 Abingdon Street, North	Single Dwelling	Colonial Revival
		Other	Other
000-8036	House, 730 Abingdon Street, North	Single Dwelling	Colonial Revival
000-8037	House, 4700 Wilson Boulevard	Single Dwelling	Queen Anne
		Garage	Bungalow/Craftsman
		Shed	Other
000-8038	House, 4704 Wilson Boulevard	Single Dwelling	Bungalow/Craftsman
000-8039	House, 4708 Wilson Boulevard	Single Dwelling	Bungalow/Craftsman
000-8040	House, 4712 Wilson Boulevard	Single Dwelling	Bungalow/Craftsman
		Garage	Other
000-8041	House, 747 Albemarle Street, North	Single Dwelling	Colonial Revival
000-8042	House, 743 Albemarle Street, North	Shed	Other
-		Single Dwelling	Colonial Revival
000-8043	House, 739 Albemarle Street, North	Single Dwelling	Colonial Revival
000-8044	House, 735 Albemarle Street, North	Single Dwelling	Colonial Revival
000-8045	House, 727 Albemarle Street, North	Single Dwelling	Colonial Revival

DHR Id #	Resource Name	Individual Resource Type	Style
000-8046	House, 731 Albemarle Street, North	Single Dwelling	Colonial Revival
		Barbecue Pit	Other
		Shed	Other
000-8047	House, 723 Albemarle Street, North	Single Dwelling	Colonial Revival
000-8048	House, 719 Albemarle Street, North	Single Dwelling	Colonial Revival
000-8049	House, 4716 7th Road North	Single Dwelling	Colonial Revival
		Shed	Other
000-8050	House, 4720 7th Road North	Single Dwelling	Colonial Revival
		Garage	Other
000-8051	House, 4724 7th Road North	Single Dwelling	Colonial Revival
		Shed	Other
000-8052	House, 4738 7th Road North	Single Dwelling	Colonial Revival
		Shed	Other
000-8053	House, 4732 7th Road North	Single Dwelling	Colonial Revival
000-8054	House, 4736 7th Road North	Single Dwelling	Colonial Revival
000-8055	House, 4731 7th Road North	Single Dwelling	Other
000-8056	House, 4727 7th Road North	Single Dwelling	Other
000-8057	House, 730 Albemarle Street, North	Single Dwelling	Other
000-8058	House, 744 Albemarle Street, North	Single Dwelling	Colonial Revival
		Shed	Other
000-8059	House, 748 Albemarle Street, North	Single Dwelling	Colonial Revival
000-8060	House, 752 Albemarle Street, North	Single Dwelling	Colonial Revival
	······································	Shed	Other
000-8061	House, 4720 Wilson Boulevard	Single Dwelling	Colonial Revival
000-8062	House, 4724 Wilson Boulevard	Single Dwelling	Colonial Revival
000 0002		Shed	Other
000-8063	House, 4728 Wilson Boulevard	Single Dwelling	Colonial Revival
000-8064	House, 4732 Wilson Boulevard	Single Dwelling	Colonial Revival
000-8065	House, 4736 Wilson Boulevard	Single Dwelling	Colonial Revival
000-8066	House, 749 Buchanan Street, North	Single Dwelling	Tudor Revival
000-8067	House, 745 Buchanan Street, North	Single Dwelling	Other
000-8068	House, 741 Buchanan Street, North	Single Dwelling	Colonial Revival
000-8069	House, 737 Buchanan Street, North	Single Dwelling	Colonial Revival
000-8070	House, 733 Buchanan Street, North	Single Dwelling	Colonial Revival
000-8071	House, 729 Buchanan Street, North	Single Dwelling	Colonial Revival
000-8072	House, 725 Buchanan Street, North	Single Dwelling	Colonial Revival
000-8072	House, 4806 Wilson Boulevard	Single Dwelling	Queen Anne
500-8075	nouse, 4000 witson boulevalu		Other
		Garage	
000-8074	House 4814 Wilson Doulouard	Carport Single Dwelling	Other Colonial Revival
	House, 4814 Wilson Boulevard House, 4818 Wilson Boulevard	Single Dwelling Single Dwelling	Colonial Revival
000-8075			Colonial Revival
000-8076	House, 4822 Wilson Boulevard	Single Dwelling	
000-8077	House, 741 George Mason Drive, North	Shed	Other
000 0070		Single Dwelling	Colonial Revival
000-8078	House, 749 George Mason Drive, North	Single Dwelling	Colonial Revival

Invento	ry of all properties, showing resou	Inventory of all properties, showing resource type and style, sorted by ID number				
DHR Id #	Resource Name	Individual Resource Type	Style			
000-8079	House, 735 George Mason Drive, North	Single Dwelling	Colonial Revival			
000-8080	House, 729 George Mason Drive, North	Single Dwelling	Colonial Revival			
000-8081	House, 725 George Mason Drive, North	Single Dwelling	Colonial Revival			
000-8082	House, 715 George Mason Drive, North	Single Dwelling	Tudor Revival			
000-8083	House, 709 George Mason Drive, North	Single Dwelling	Colonial Revival			
000-8084	House, 701 George Mason Drive, North	Single Dwelling	Colonial Revival			
000-8085	House, 4901 7th Street, North	Single Dwelling	Colonial Revival			
000-8086	House, 710 Buchanan Street, North	Single Dwelling	Other			
		Shed	Other			
000-8087	House, 716 Buchanan Street, North	Single Dwelling	Colonial Revival			
000-8088	House, 722 Buchanan Street, North	Single Dwelling	Colonial Revival			
000-8089	House, 726 Buchanan Street, North	Single Dwelling	Colonial Revival			
000-8090	House, 730 Buchanan Street, North	Single Dwelling	Colonial Revival			
		Garage	Other			
000-8091	House, 734 Buchanan Street, North	Single Dwelling	Colonial Revival			
000-8092	House, 738 Buchanan Street, North	Single Dwelling	Bungalow/Craftsman			
		Shed	Other			
000-8093	House, 4813 7th Street North	Single Dwelling	Colonial Revival			
000-8094	House, 4809 7th Street North	Single Dwelling	Colonial Revival			
		Shed	Other			
000-8095	House, 4805 7th Street North	Single Dwelling	Colonial Revival			
		Shed	Other			
000-8096	House, 4801 7th Street North	Single Dwelling	Tudor Revival			
000-8097	House, 629 Buchanan Street, North	Single Dwelling	Colonial Revival			
000-8098	House, 734 Albemarle Street, North	Single Dwelling	Colonial Revival			
000-8099	House, 621 Buchanan Street, North	Single Dwelling	Colonial Revival			
000-8100	House, 617 Buchanan Street, North	Single Dwelling	Colonial Revival			
000-8101	House, 613 Buchanan Street, North	Single Dwelling	Colonial Revival			
000-8102	House, 609 Buchanan Street, North	Single Dwelling	Colonial Revival			
000-8103	House, 605 Buchanan Street, North	Single Dwelling	Colonial Revival			
000-8104	House, 601 Buchanan Street, North	Single Dwelling	Colonial Revival			
000-8105	House, 521 Buchanan Street, North	Single Dwelling	Other			
000-8106	House, 529 Geroge Mason Drive, North	Single Dwelling	Colonial Revival			
000-8107	House, 535 George Mason Drive, North	Single Dwelling	Colonial Revival			
000-8108	House, 601 George Mason Drive, North	Single Dwelling	Colonial Revival			
000-8109	House, 607 George Mason Drive, North	Single Dwelling	Colonial Revival			
000-8110	House, 611 George Mason Drive, North	Garage	Other			
		Single Dwelling	Colonial Revival			
000-8111	House, 615 George Mason Drive, North	Single Dwelling	Colonial Revival			
		Garage	Other			
000-8112	House, 621 George Mason Drive, North	Single Dwelling	Colonial Revival			
000-8113	House, 4812 7th Street North	Single Dwelling	Colonial Revival			
		Garage	Other			
000-8114	House. 4806 7th Street North	Single Dwelling	Colonial Revival			
000-8115	House, 4800 7th Street North	Single Dwelling	Colonial Revival			

Invento	ry of all properties, showing reso	urce type and style, sorted	by ID number
DHR Id #	Resource Name	Individual Resource Type	Style
000-8116	House, 618 Buchanan Street, North	Single Dwelling	Colonial Revival
000-8117	House, 610 Buchanan Street, North	Single Dwelling	Colonial Revival
000-8118	House, 1610 Kirkwood Road, North	Single Dwelling	Other
000-8119	House, 1606 Kirkwood Road, North	Single Dwelling	Other
000-8120	House, 1600 16th Street, North	Single Dwelling	Other
000-8121	House, 1510 Kirkwood Road, North	Single Dwelling	Other
000-8122	House, 3401 15th Street North	Single Dwelling	Other
000-8123	House, 3405 15th Street North	Single Dwelling	Bungalow/Craftsman
000-8124	House, 3409 15th Street North	Single Dwelling	Tudor Revival
000-8125	House, 3411 15th Street North	Single Dwelling	Colonial Revival
		Guest House	Other
000-8126	House, 3412 15th Street North	Single Dwelling	Colonial Revival
000-8127	House, 3410 15th Street North	Single Dwelling	Other
000-8128	House, 3406 15th Street North	Single Dwelling	Other
		Shed	Other
000-8129	House, 3402 15th Street North	Single Dwelling	Tudor Revival
000-8130	House, 1400 Kenmore Street, North	Single Dwelling	Colonial Revival
000-8131	House, 3435 14th Street North	Single Dwelling	Colonial Revival
000-8132	House, 1416 Lincol Street, North	Single Dwelling	Other
000-8133	House, 1408 Lincoln Street, North	Single Dwelling	Colonial Revival
	······································	Garage	Other
		Shed	Other
000-8134	House, 1413 Monroe Street, North	Single Dwelling	Colonial Revival
000-8135	House, 3514 15th Street North	Single Dwelling	Bungalow/Craftsman
		Garage	Other
000-8136	House, 3601 Monroe Street, North	Single Dwelling	Colonial Revival
		Garage	Other
000-8137	House, 1405 Nelson Street, North	Single Dwelling	Other
000-8138	House, 1409 Nelson Street, North	Garage	Other
		Shed	Other
		Single Dwelling	Other
000-8139	House, 1413 Nelson Street, North	Single Dwelling	Other
		Guest House	Other
		Shed	Other
000-8140	House, 1418 Nelson Street, North	Single Dwelling	Other
		Carport	Other
000-8141	House, 1414 Nelson Street, North	Single Dwelling	Colonial Revival
000-8142	House, 1410 Nelson Street, North	Single Dwelling	Colonial Revival
000-8143	House, 3709 14th Street North	Single Dwelling	Colonial Revival
000-8144	House, 3705 14th Street North	Single Dwelling	Colonial Revival
		Shed	Other
000-8145	House, 3703 14th Street North	Single Dwelling	Colonial Revival
000-8146	House, 3701 14th Street North	Single Dwelling	Colonial Revival
000-8147	House, 1401 Nelson Street, North	Single Dwelling	Other
		Shed	Other

DHR Id # 000-8148 000-8149 000-8150 000-8151 000-8152 000-8153	Resource Name      House, 3618 14th Street North      House, 3614 14th Street North      House, 3610 14th Street North      House, 3607 14th Street North	Individual Resource Type      Single Dwelling      Single Dwelling      Garage      Single Dwelling	e Style Colonial Revival Colonial Revival Other
000-8150 000-8151 000-8152	House, 3614 14th Street North House, 3610 14th Street North	Single Dwelling Garage	
000-8151 000-8152	House, 3610 14th Street North	Garage	
000-8151		0	: UUU
00-8151			Colonial Revival
000-8152		Single Dwelling	Colonial Revival
		Shed	Other
	House, 3602 14th Street North	Single Dwelling	Other
	House, 3600 14th Street North	Single Dwelling	Bungalow/Craftsman
		Shed	Other
		Shed	Other
		Shed	Other
00-8154	House, 3590 14th Street North	Shed	Other
		Single Dwelling	Colonial Revival
		Shed	Other
00-8155	House, 3528 14th Street, North	Single Dwelling	Bungalow/Craftsman
00 0100		Shed	Other
		Shed	Other
00-8156	House, 3520 14th Street North	Single Dwelling	Colonial Revival
00 0120		Garage	Other
00-8157	House, 3500 14th Street North	Single Dwelling	Colonial Revival
00-8158	House, 3454 14th Street North	Single Dwelling	Colonial Revival
00-8159	House, 3450 14th Street North	Single Dwelling	Colonial Revival
00-8160	House, 3519 14th Street North	Single Dwelling	Colonial Revival
00 0100		Garage	Other
00-8161	House, 3515 14th Street North	Single Dwelling	Colonial Revival
00-0101	nouse, 5515 14th Street North	Garage	Other
00-8162	House, 3509 14th Street North	Single Dwelling	Dutch Colonial Revival
00-8163	House, 1636 Kirkwood Road, North	Single Dwelling	Other
00-8164	House, 716 Wakefield Street, North	Single Dwelling	Bungalow/Craftsman
00-8165	House, 3447 13th Street North	Single Dwelling	Colonial Craftsman
00-0105		Garage	Other
00-8166	House, 3451 13th Street North	Single Dwelling	Bungalow/Craftsman
00 0100		Shed	Other
00-8167	House, 3453 13th Street North	Single Dwelling	Colonial Revival
00-8168	House, 3457 13th Street North	Single Dwelling	Other
00-8169	House, 3461 13th Street North	Single Dwelling	Bungalow/Craftsman
00 0107		Garage	Other
00-8170	House, 3501 13th Street North	Single Dwelling	Tudor Revival
00-8170	House, 3503 13th Street North	Single Dwelling	Colonial Revival
00-8171	House, 3511 13th Street North	Single Dwelling	Bungalow/Craftsman
00-8172	House, 3519 13th Street North	Single Dwelling	Colonial Revival
00-01/5		Garage	Other
00-8174	House, 3518 13th Street North	Single Dwelling	Colonial Revival
00-8174	House, 3514 13th Street North	Single Dwelling	Colonial Revival

	ry of all properties, showing resource t		- · ·
<b>DHR Id #</b> 000-8176	Resource Name Multiple Dwelling, 3510 A&B Nelson Street, North	Individual Resource Type	Style Bungalow/Craftsman
500-8170	Multiple Dwenning, 5510 A&B Nelson Sueet, North	Shed	Other
000-8177	House, 3456 13th Street North	Single Dwelling	Bungalow/Craftsman
000-8178	House, 3454 13th Street North	Single Dwelling	Bungalow/Craftsman
000-8179	House, 3450 13th Street North	Single Dwelling	Bungalow/Craftsman
		Shed	Other
000-8180	House, 3444 13th Street North	Single Dwelling	Bungalow/Craftsman
000-8181	House, 3427 12th Road North	Garage	Other
		Single Dwelling	Bungalow/Craftsman
000-8182	House, 3431 12th Road North	Single Dwelling	Bungalow/Craftsman
		Garage	Other
000-8183	House, 3435 12th Road North	Single Dwelling	Bungalow/Craftsman
000-8184	House, 3426 12th Road North	Single Dwelling	Bungalow/Craftsman
000-8185	House, 3430 12th Road North	Single Dwelling	Bungalow/Craftsman
000-8186	House, 3436 12th Road North	Single Dwelling	Other
000-8187	House, 3440 12th Road North	Single Dwelling	Other
000-8188	House, 3444 12th Street North	Single Dwelling	Other
000-8189	Commercial Building, 3471 Washington Boulevard	Commercial Building	Other
000-8190	Twin Dwelling, 1210-1212 Lincoln Street, North	Multiple dwelling	Colonial Revival
		Shed	Other
000-8191	Twin Dwelling, 1214-1216 Lincoln Street, North	Single Dwelling	Colonial Revival
000-8192	Twin Dwelling, 1218-1220 Lincoln Street, North	Multiple dwelling	Colonial Revival
000-8193	Twin Dwelling, 1222-1224 Lincoln Street, North	Multiple dwelling	Colonial Revival
000-8194	Twin Dwelling, 1226-1228 Lincoln Street, North	Multiple dwelling	Colonial Revival
000-8195	House, 3809 14th Street North	Single Dwelling	Colonial Revival
000-8196	School, 1501 Lincoln Street, North	School	Other
		Shed	Other
00-8197	House, 3901 14th Street North	Single Dwelling	Other
00-8198	House, 3912 14th Street North	Single Dwelling	Bungalow/Craftsman
00-8199	House, 3904 14th Street North	Single Dwelling	Other
		Garage	Other
		Shed	Other
000-8200	House, 3900 14th Street North	Single Dwelling	Bungalow/Craftsman
000-8201	House, 3812 14th Street North	Single Dwelling	Bungalow/Craftsman
		Shed	Other
000-8202	House, 3804 14th Street North	Single Dwelling	Bungalow/Craftsman
000-8203	House, 3802 14th Street North	Single Dwelling	Bungalow/Craftsman
		Garage	Other
000-8204	House, 1302 Nelson Street, North	Single Dwelling	Bungalow/Craftsman
000-8205	House, 3709 13th Street North	Single Dwelling	Bungalow/Craftsman
		Garage	Other
000-8206	House, 3713 13th Street North	Single Dwelling	Bungalow/Craftsman
000-8207	House, 3801 13th Street North	Single Dwelling	Bungalow/Craftsman
		Garage	Other
000-8208	House, 3805 13th Street North	Single Dwelling	Bungalow/Craftsman

DHR Id # 000-8209	Resource Name	Individual Resource Type	Style
,,,,,,,,,,,,,,,,,,,,,,,,,,,,,,,,,,,,,,,	House, 3809 13th Street North	Single Dwelling	Other
		Garage	Other
000-8210	House, 3811 13th Street North	Single Dwelling	Bungalow/Craftsman
		Garage	Other
000-8211	House, 3215 13th Street North	Single Dwelling	Bungalow/Craftsman
00-8212	House, 3819 13th Street North	Single Dwelling	Tudor Revival
000-8212	House, 1303 Quincy Street, North	Single Dwelling	Bungalow/Craftsman
000-8213	House, 1307 Quincy Street, North	Single Dwelling	Bungalow/Craftsman
000-8215	House, 3824 13th Street North	Single Dwelling	Queen Anne
000-8215	House, 3820 13th Street North	Single Dwelling	Other
000-8210	House, 3816 13th Street North	Single Dwelling	Colonial Revival
00-8217	House, 5810 15th Street North	-	
00.0010		Garage	Other
000-8218	House, 3808 13th Street North	Single Dwelling	Colonial Revival
000-8219	House, 3804 13th Street North	Single Dwelling	Colonial Revival
000-8220	House, 3800 13th Street North	Single Dwelling	Bungalow/Craftsman
000-8221	Multiple Dwelling, 3712 13th Street North	Multiple dwelling	Colonial Revival
000-8222	Multiple Dwelling, 1230 Nelson Street, North	Multiple dwelling	Colonial Revival
000-8223	House, 1226 Nelson Street, North	Single Dwelling	Colonial Revival
000-8224	House, 1220 Nelson Street, North	Single Dwelling	Colonial Revival
000-8225	House, 3713 Washington Boulevard	Single Dwelling	Colonial Revival
		Garage	Other
000-8226	House, 3801 Washington Boulevard	Single Dwelling	Tudor Revival
000-8227	House, 3803 Washington Boulevard	Single Dwelling	Bungalow/Craftsman
000-8228	House, 3809 Washington Boulevard	Single Dwelling	Bungalow/Craftsman
00-8229	House, 3813 Washington Boulevard	Single Dwelling	Bungalow/Craftsman
000-8230	House, 3901 Washington Boulevard	Single Dwelling	Bungalow/Craftsman
		Garage	Other
000-8231	House, 3905 Washington Boulevard	Single Dwelling	Bungalow/Craftsman
		Garage	Other
000-8232	Multiple Dwelling, 3909 Washington Boulevard	Single Dwelling	Other
000-8233	House, 1203 Quincy Street, North	Single Dwelling	Other
000-8234	House, 1205 Quincy Street, North	Single Dwelling	Other
000-8235	House, 1207 Quincy Street, North	Single Dwelling	Bungalow/Craftsman
		Garage	Other
000-8236	House, 1231 Quincy Street, North	Garage	Other
		Single Dwelling	Bungalow/Craftsman
00-8237	House, 1225 Quincy Street, North	Single Dwelling	Bungalow/Craftsman
00 0207		Garage	Other
00-8238	House, 1209 Nelson Street, North	Single Dwelling	Colonial Revival
00-8239	House, 1213 Nelson Street, North	Single Dwelling	Colonial Revival
00-8239	House, 1215 Nelson Street, North	Single Dwelling	Colonial Revival
		Single Dwelling	
00-8241	House, 1305 Nelson Street, North		Queen Anne
00-8242	House, 3443 13th Street North	Shed Single Dwelling	Other Bungalow/Craftsman

DHR Id #	Resource Name	Individual Resource Type	Style
000-8243	School, 1300 Quincy Street, North	School	Other
		Pool House	Other
		Gymnasium	Other
		Shed	Other
		Outbuilding	Other
000-8244	House, 1328 Stafford Street, North	Single Dwelling	Colonial Revival
000-8245	House, 1320 Stafford Street, North	Single Dwelling	Bungalow/Craftsman
000-8246	House, 1314 Stafford Street, North	Single Dwelling	Colonial Revival
000-8247	House, 1310 Stafford Street, North	Single Dwelling	Colonial Revival
000-8248	House, 1306 Stafoord Street, North	Single Dwelling	Colonial Revival
00-8249	House, 1302 Stafford Street, North	Garage	Other
00 0249		Single Dwelling	Colonial Revival
000-8250	House, 1236 Stafford Street, North	Single Dwelling	Other
100-0230		Shed	Other
)00-8251	House, 1232 Stafford Street, North	Single Dwelling	Colonial Revival
00-8251	House, 1224 Stafford Street, North	Single Dwelling	Colonial Revival
100-8232	House, 1224 Stanord Street, North	-	Other
00 0252		Garage	Colonial Revival
000-8253	House, 1220 Stafford Street, North	Single Dwelling	
00.0254		Garage	Other
000-8254	House, 1218 Stafford Street, North	Single Dwelling	Colonial Craftsman
		Shed	Other
		Barbecue Pit	Other
000-8255	House, 1212 Stafford Street, North	Single Dwelling	Bungalow/Craftsman
		Shed	Other
000-8256	House, 1215 Stuart Street, North	Single Dwelling	Colonial Revival
		Garage	Other
000-8257	House, 1219 Stuart Street, North	Single Dwelling	Colonial Revival
000-8258	House, 1223 Stuart Street, North	Single Dwelling	Other
000-8259	House, 1229 Stuart Street, North	Single Dwelling	Other
		Garage	Other
00-8260	House, 1233 Stuart Street, North	Single Dwelling	Colonial Revival
		Shed	Other
		Shed	Other
00-8261	House, 1237 Stuart Street, North	Single Dwelling	Colonial Revival
000-8262	House, 1243 Stuart Street, North	Single Dwelling	Other
00-8263	House, 1247 Stuart Street, North	Single Dwelling	Other
00-8264	House, 1301 Stuart Street, North	Single Dwelling	Other
00-8265	House, 1305 Stuart Street, North	Single Dwelling	Colonial Revival
00-8266	House, 1309 Stuart Street, North	Single Dwelling	Colonial Revival
00-8267	House, 1313 Stuart Street, North	Single Dwelling	Colonial Revival
00-8268	House, 1317 Stuart Street, North	Single Dwelling	Other
00-8269	House, 1321 Stuart Street, North	Single Dwelling	Other
000-8270	House, 1325 Stuart Street, North	Single Dwelling	Colonial Revival
00-8271	House, 1327 Stuart Street, North	Single Dwelling	Colonial Revival

Inventory of all properties, showing resource type and style, sorted by ID number				
DHR Id #	Resource Name	Individual Resource Type	Style	
000-8272	House, 1324 Stuart Street, North	Single Dwelling	Colonial Revival	
		Garage	Other	
000-8273	House, 1320 Stuart Street, North	Single Dwelling	Tudor Revival	
000-8274	House, 1316 Stuart Street, North	Single Dwelling	Other	
000-8275	House, 1310 Stuart Street, North	Single Dwelling	Other	
		Shed	Other	
000-8276	House, 1304 Stuart Street, North	Single Dwelling	Other	
000-8277	House, 1300 Stafford Street, North	Shed	Other	
		Single Dwelling	Other	
000-8278	House, 1248 Stuart Street, North	Single Dwelling	Other	
000-8279	House, 1240 Stuart Street, North	Single Dwelling	Colonial Revival	
		Barbecue Pit	Other	
		Shed	Other	
000-8280	House, 1228 Stuart Street, North	Single Dwelling	Colonial Revival	
		Garage	Other	
000-8281	House, 1224 Stuart Street, North	Single Dwelling	Colonial Revival	
000-8282	House, 1220 Stuart Street, North	Single Dwelling	Colonial Revival	
	······································	Garage	Other	
000-8283	House, 1216 Stuart Street, North	Single Dwelling	Other	
	House, 1210 Stuart Succe, North	Shed	Other	
000-8284	House, 1212 Stuart Street, North	Single Dwelling	Other	
		Shed	Other	
000-8285	House, 1219 Taylor Street, North	Single Dwelling	Other	
000 0205		Garage	Other	
000-8286	House, 1221 Taylor Street, North	Single Dwelling	Colonial Revival	
000-8287	House, 1227 Taylor Street, North	Single Dwelling	Colonial Revival	
000-8288	House, 1229 Taylor Street, North	Garage	Other	
500-8288	Tiouse, 1229 Taylor Street, North	Single Dwelling	Other	
000-8289	House, 1233 Taylor Street, North	Single Dwelling	Colonial Revival	
000-8289	House, 1235 Taylor Street, North	Shed	Other	
500-8290	nouse, 1255 Taylor Street, North	Single Dwelling	Tudor Revival	
000-8291	House, 1239 Taylor Street, North	Single Dwelling	Colonial Revival	
000-8291	House, 1243 Taylor Street, North	Single Dwelling	Colonial Revival	
100-8292	House, 1243 Taylor Street, North	Shed	Other	
000-8293	House 1247 Toylor Street North		Other	
JUU-8293	House, 1247 Taylor Street, North	Single Dwelling	Other	
000-8294	House 1201 Taylor Street North	Shed	Other	
	House, 1301 Taylor Street, North	Single Dwelling Single Dwelling		
00-8295	House, 1305 Taylor Street, North	0 0	Other Tudor Dovival	
00-8296	House, 1309 Taylor Street, North	Single Dwelling	Tudor Revival	
00 0207	House 1212 Taylor Street North	Garage	Other Other	
00-8297	House, 1313 Taylor Street, North	Single Dwelling		
00.0200		Shed	Other	
000-8298	House, 1317 Taylor Street, North	Single Dwelling	Other	
000-8299	House, 1321 Taylor Street, North	Single Dwelling	Other	
000-8300	House, 1316 Taylot Street, North	Single Dwelling	Other	

Inventory of all properties, showing resource type and style, sorted by ID number				
DHR Id #	Resource Name	Individual Resource Type	Style	
000-8301	House, 1312 Taylor Street, North	Single Dwelling	Tudor Revival	
000-8302	House, 1308 Taylor Street, North	Single Dwelling	Other	
000-8303	House, 1304 Taylor Street North	Single Dwelling	Colonial Revival	
		Shed	Other	
000-8304	House, 1300 Taylor Street, North	Single Dwelling	Colonial Revival	
		Garage	Other	
000-8305	House, 1248 Taylor Street, North	Single Dwelling	Colonial Revival	
000-8306	House, 1244 Taylor Street, North	Single Dwelling	Other	
000-8307	House, 1240 Taylor Street, North	Single Dwelling	Colonial Revival	
000-8308	House, 1236 Taylor Street, North	Single Dwelling	Colonial Revival	
		Shed	Other	
000-8309	House, 1232 Taylor Street, North	Single Dwelling	Colonial Revival	
		Garage	Other	
000-8310	House, 1228 Taylor Street, North	Single Dwelling	Colonial Revival	
000-8311	House, 1226 Taylor Street, North	Single Dwelling	Other	
000-8312	House, 1222 Taylor Street, North	Single Dwelling	Other	
000-8313	House, 1220 Taylor Street, North	Single Dwelling	Other	
000-8314	House, 1216 Taylor Street, North	Single Dwelling	Colonial Revival	
000-8315	House, 1212 Taylor Street, North	Single Dwelling	Other	
000-8316	House, 1213 Utah Street, North	Single Dwelling	Queen Anne	
	······································	Garage	Other	
		Shed	Other	
		Garage	Other	
000-8317	House, 1221 Utah Street, North	Single Dwelling	Colonial Revival	
000 0017		Garage	Other	
000-8318	House, 1225 Utah Street, North	Shed	Other	
000 0510		Single Dwelling	Colonial Revival	
000-8319	House, 1227 Utah Street, North	Single Dwelling	Colonial Revival	
000 0517		Shed	Other	
000-8320	House, 1233 Utah Street, North	Single Dwelling	Colonial Revival	
000-8320	House, 1237 Utah Street, North	Single Dwelling	Other	
000-8322	House, 1241 Utah Street, North	Single Dwelling	Bungalow/Craftsman	
000-0322	""	Shed	Other	
000-8323	House, 1249 Utah Street, North	Single Dwelling	Tudor Revival	
000-8323	House, 1301 Utah Street, North	Single Dwelling	Colonial Revival	
000-8324	House, 1501 Otali Street, North	Shed	Other	
000-8325	House 1207 Utob Streat North	Single Dwelling	Colonial Revival	
	House, 1307 Utah Street, North		Colonial Revival	
000-8326	House, 1311 Utah Street, North	Single Dwelling		
000 0227	House 1202 Utch Streat North	Shed Single Dwelling	Other Colonial Revival	
000-8327	House, 1302 Utah Street, North	Single Dwelling		
000 0220	11 1200 14-h Str. ( N. ()	Garage	Other	
000-8328	House, 1300 Utah Street, North	Single Dwelling	Colonial Revival	
000-8329	House, 4301 Washington Boulevard	Single Dwelling	Other	
000-8330	House, 4301 Washington Boulevard	Single Dwelling	Other	
000-8331	House, 4305 Washington Boulevard	Single Dwelling	Other	

	ry of all properties, showing resourc		- · ·
DHR Id #	Resource Name	Individual Resource Type	Style
000-8332	House, 4309 Washington Boulevard	Garage	Other
		Single Dwelling	Other
000-8333	House, 1203 North Utah Street	Single Dwelling	Colonial Revival
		Garage	Other
000-8334	House, 1209 North Utah Street	Single Dwelling	Bungalow/Craftsman
000-8335	House, 1244 North Utah Street	Single Dwelling	Other
		Shed	Other
00-8336	House, 1240 North Utah Street	Single Dwelling	Other
000-8337	House, 1236 North Utah Street	Single Dwelling	Colonial Revival
		Garage	Bungalow/Craftsman
000-8338	House, 1232 North Utah Street	Single Dwelling	Colonial Revival
00-8339	Multiple Dwelling, 1226 North Utah Street	Multiple dwelling	Other
000-8340	House, 1220 North Utah Street	Single Dwelling	Colonial Revival
		Garage	Other
000-8341	House, 1212 North Utah Street	Single Dwelling	Queen Anne
-		Garage	Other
000-8342	House, 1208 North Utah Street	Single Dwelling	Bungalow/Craftsman
000-8343	House, 1204 North Utah Street	Single Dwelling	Bungalow/Craftsman
000-8344	House, 1200 North Utah Street	Garage	Other
		Single Dwelling	Other
000-8345	Multiple Dwelling, 4411 Washington Street	Multiple dwelling	Other
000-8346	House, 1211 North Vermont Street	Single Dwelling	Colonial Revival
00-8540	House, 1211 North Vermont Street	Shed	Other
000-8347	House 1215 North Vormoont Street	Single Dwelling	Tudor Revival
100-8547	House, 1215 North Vermont Street		
00 0240	Hanna 1210 North Manager Street	Garage	Other Trade a Desirable
000-8348	House, 1219 North Vermont Street	Single Dwelling	Tudor Revival
		Garage	Other
000-8349	House, 1227 North Vermont Street	Single Dwelling	Other
		Garage	Other
000-8350	House, 1231 North Vermont Street	Single Dwelling	Tudor Revival
		Garage	Other
000-8351	House, 1235 North Vermont Street	Single Dwelling	Other
		Shed	Other
000-8352	House, 1239 North Vermont Street	Single Dwelling	Tudor Revival
		Garage	Other
)00-8353	House, 1243 North Vermont Street	Single Dwelling	Colonial Revival
		Shed	Other
000-8354	House, 1247 North Vermont Street	Single Dwelling	Colonial Revival
		Shed	Other
00-8355	House, 4415 North 13th Street	Shed	Other
		Single Dwelling	Bungalow/Craftsman
		Garage	Other
00-8356	House, 1305 North Vermont Street	Garage	Other
		Shed	Other
	-	Single Dwelling	Colonial Revival

DHR Id #	Resource Name	Individual Resource Type	Style
000-8357	House, 1240 North Vermont Street	Single Dwelling	Bungalow/Craftsman
		Garage	Other
		Garage	Other
000-8358	House, 1234 North Vermont Street	Single Dwelling	Colonial Revival
000-8359	House, 1214 North Vermont Street	Single Dwelling	Bungalow/Craftsman
000-8360	House, 1210 North Vermont Street	Garage	Other
		Single Dwelling	Colonial Revival
		Shed	Other
000-8361	House, 1202 North Vermont Street	Single Dwelling	Colonial Revival
000-8362	American Legion Post Number 139, 3445 Washington Boulevard	Meeting Hall	Modern Movement
000-8363	House, 1228 North Vermont Street	Single Dwelling	Other
		Garage	Other
000-8364	House, 1217 North Vernon Street	Single Dwelling	Colonial Revival
		Shed	Other
000-8365	House, 1223 North Vernon Street	Single Dwelling	Tudor Revival
		Garage	Other
000-8366	House, 1229 North Vernon Street	Single Dwelling	Bungalow/Craftsman
		Garage	Other
000-8367	House, 1235 North Vernon Street	Single Dwelling	Other
000-8368	House, 1245 North Vernon Street	Single Dwelling	Tudor Revival
000-8369	Multiple Dwelling, 4507 Washington Boulevard	Single Dwelling	Other
		Garage	Other
000-8370	House, 1201 North Vernon Street	Single Dwelling	Bungalow/Craftsman
000-8371	House, 1220 North Vermont Street	Single Dwelling	Bungalow/Craftsman
000-8372	House, 1309 Glebe Road, North	Single Dwelling	Other
000-8373	House, 1317 Glebe Road	Single Dwelling	Colonial Revival
000-8374	House, 1401 Glebe Road	Single Dwelling	Tudor Revival
		Garage	Other
000-8375	House, 1407 Glebe Road, North	Single Dwelling	Colonial Revival
		Garage	Other
		Shed	Other
000-8376	House, 1411 Glebe Road	Single Dwelling	Colonial Revival
000-8377	House, 1419 Glebe Road, North	Single Dwelling	Tudor Revival
000-8378	House, 1423 Glebe Road	Single Dwelling	Colonial Revival
		Garage	Other
000-8379	House, 4602 15th Street North	Single Dwelling	Colonial Revival
000-8380	House, 1416 Wakefield Street, North	Single Dwelling	Tudor Revival
		Garage	Other
000-8381	House, 1412 Wakefield Street, North	Single Dwelling	Tudor Revival
		Garage	Other
000-8382	House, 1408 Wakefield Street, North	Single Dwelling	Tudor Revival
		Garage	Other
000-8383	House, 1404 Wakefield Street, North	Single Dwelling	Tudor Revival
		Garage	Other

DHR Id #	Resource Name	Individual Resource Type	Style
000-8384	House, 1400 Wakefield Street, North	Single Dwelling	Tudor Revival
		Garage	Other
000-8385	House, 1318 Wakefield Street, North	Single Dwelling	Bungalow/Craftsman
000-8386	House, 1319 Wakefield Street, North	Single Dwelling	Tudor Revival
		Garage	Other
000-8387	House, 1323 Wakefield Street, North	Single Dwelling	Tudor Revival
000-8388	House, 1405 Wakefield Street, North	Single Dwelling	Tudor Revival
		Garage	Other
000-8389	House, 1409 Wakefield Street, North	Garage	Other
		Shed	Other
		Single Dwelling	Tudor Revival
000-8390	House, 1413 Wakefield Street, North	Single Dwelling	Tudor Revival
		Garage	Other
000-8391	House, 1417 Wakefield Street, North	Single Dwelling	Tudor Revival
		Garage	Other
000-8392	House, 4534 15th Street North	Single Dwelling	Tudor Revival
		Privy	Other
000-8393	House, 4504 15th Street North	Single Dwelling	Tudor Revival
000-8394	House, 1414 Vernon Street, North	Single Dwelling	Tudor Revival
		Garage	Other
000-8395	House, 1410 North Vernon Street	Single Dwelling	Tudor Revival
		Garage	Other
		Shed	Other
000-8396	House, 1332 North Vernon Street	Single Dwelling	Tudor Revival
		Garage	Other
000-8397	House, 1328 North Vernon Street	Single Dwelling	Tudor Revival
		Garage	Other
000-8398	House, 1324 North Vernon Street	Single Dwelling	Tudor Revival
		Garage	Other
000-8399	House, 1327 North Vernon Street	Single Dwelling	Tudor Revival
000-8400	House, 1403 North Vernon Street	Single Dwelling	Tudor Revival
		Garage	Other
000-8401	House, 1407 North Vernon Street	Garage	Other
		Single Dwelling	Tudor Revival
000-8402	House, 1411 North Vernon Street	Garage	Other
		Single Dwelling	Tudor Revival
000-8403	House, 1417 North Vernon Street	Single Dwelling	Tudor Revival
		Garage	Other
000-8404	House, 1419 North Vernon Street	Single Dwelling	Tudor Revival
		Garage	Other
000-8405	House, 1420 North Vermont Street	Single Dwelling	Tudor Revival
000-8406	House, 1416 North Vermont Street	Single Dwelling	Tudor Revival
		Garage	Other
000-8407	House, 1412 North Vermont Street	Single Dwelling	Tudor Revival

Invento	ry of all properties, showing resou	rce type and style, sorted	by ID number
DHR Id #	Resource Name	Individual Resource Type	Style
000-8408	House, 1408 Vermont Street, North	Single Dwelling	Tudor Revival
		Garage	Other
00-8409	House, 1404 Vermont Street, North	Single Dwelling	Tudor Revival
		Garage	Other
000-8410	House, 1407 Vermont Street, North	Single Dwelling	Tudor Revival
		Carport	Other
000-8411	House, 1413 Vermont Street, North	Single Dwelling	Tudor Revival
		Garage	Other
000-8412	House, 1423 15th Street North	Single Dwelling	Colonial Revival
		Garage	Other
000-8413	House, 20 Fenwick Street, North	Single Dwelling	Other
00-8414	House, 311 Barton Street, North	Single Dwelling	Dutch Colonial Revival
00-8415	House, 3121 1st Street North	Single Dwelling	Other
00-8416	House, 3003 Arlington Boulevard	Single Dwelling	Other
00-8417	House, 3120 2nd Road North	Single Dwelling	Other
00-8418	Rowhouses, 1901-1917 9th Street North	Multiple dwelling	Colonial Revival
00-8419	House, 923 Barton Street, North	Single Dwelling	Colonial Revival
000-8420	House, 801 Jefferson Street, North	Single Dwelling	Colonial Revival
	······································	Shed	Other
00-8421	House, 5642 8th Street North	Single Dwelling	Bungalow/Craftsman
		Garage	Other
000-8422	House, 5652 7th Street North	Single Dwelling	Bungalow/Craftsman
		Garage	Other
000-8423	House, 5634 7th Street North	Single Dwelling	Bungalow/Craftsman
	House, 5054 7th Sheet North	Garage	Other
00-8424	House, 5629 7th Street North	Single Dwelling	Other
000-8425	House, 5619 7th Street North	Single Dwelling	Dutch Colonial Revival
00-8426	House, 5618 6th Street North	Single Dwelling	Bungalow/Craftsman
00-8427	House, 5643 6th Street North	Single Dwelling	Other
00-8428	House, 4412 16th Street North	Single Dwelling	Tudor Revival
00-0420		Shed	Other
00-8429	House, 4408 16th Street North	Single Dwelling	Colonial Revival
/00-0427		Garage	Other
00-8430	House, 4404 16th Street North	Single Dwelling	Bungalow/Craftsman
00-8431	House, 1502 Wakefield Street, North	Single Dwelling	Bungalow/Craftsman
00-8451	Thouse, 1902 Wakeneid Street, North	Shed	Other
00-8432	House, 4611 A - B 15th Street North	Single Dwelling	Colonial Revival
00-8432	nouse, 4011 A - D 15th Sheet North	Single Dwelling	Other
		Shed	Other
00 8422	House 4612 15th Street North	Shed	Other
00-8433	House, 4613 15th Street North	Single Dwelling	Bungalow/Craftsman
00.0424		Garage	Other
00-8434	House, 5634 6th Street North	Single Dwelling	Colonial Revival
		Garage	Other
		Shed	Other

Invento	ry of all properties, showing resou	irce type and style, sorted	by ID number
DHR Id #	Resource Name	Individual Resource Type	Style
000-8435	House, 1524 Abingdon Street, North	Single Dwelling	Tudor Revival
		Garage	Other
00-8436	House, 861 Jefferson Street, North	Single Dwelling	Bungalow/Craftsman
		Garage	Other
00-8437	House, 2826 Lorcom Lane	Single Dwelling	Other
		Garage	Other
00-8438	House, 3324 Lorcum Lane	Single Dwelling	Other
00-8439	House, 5639 7th Street North	Single Dwelling	Bungalow/Craftsman
		Workshop	Other
		Garage	Other
00-8440	House, 1136 Frederick Street, North	Single Dwelling	Bungalow/Craftsman
		Garage	Other
00-8441	House, 1514 Wakefield Street, North	Single Dwelling	Colonial Revival
00-8442	House, 1508 Wakefield Street, North	Single Dwelling	Other
		Shed	Other
00-8443	House, 709 Kensington Street, North	Single Dwelling	Bungalow/Craftsman
00-0	""	Garage	Other
00-8444	506 Jefferson Street, North	Single Dwelling	Bungalow/Craftsman
00-8444		<u> </u>	Other
00 9445		Garage	
00-8445	House, 502 Jefferson Street, North	Single Dwelling	Bungalow/Craftsman
00.0116		Garage	Other
00-8446	House, 612 Jefferson Street, North	Single Dwelling	Bungalow/Craftsman
		Workshop	Other
00-8447	House, 5606 5th Street North	Single Dwelling	Colonial Revival
		Garage	Other
		Shed	Other
00-8448	House, 5602 5th Street North	Single Dwelling	Colonial Revival
		Shed	Other
00-8449	House, 5633 5th Street North	Single Dwelling	Bungalow/Craftsman
00-8450	House, 5626 6th Street North	Single Dwelling	Other
		Shed	Other
00-8451	House, 5647 7th Street North	Single Dwelling	Colonial Revival
		Carriage House	Other
00-8452	House, 1507 Wakefield Street, North	Single Dwelling	Colonial Revival
		Gazebo	Other
00-8453	House, 4413 16th Street North	Garage	Other
		Single Dwelling	Colonial Revival
00-8454	House, 4407 16th Street North	Single Dwelling	Colonial Revival
00-8455	House, 4403 16th Street North	Single Dwelling	Colonial Revival
00-8456	House, 5646 7th Street North	Single Dwelling	Bungalow/Craftsman
00-8457	House, 616 North Jefferson Street	Single Dwelling	Bungalow/Craftsman
00-8458	House, 514 North Jefferson Street	Single Dwelling	Bungalow/Craftsman
00-8459	Garage, 1307 North Abingdon Street	Garage	Other
		Foundation	Other
00 8160	House, 2110 Emerson Street, North	Single Dwelling	
00-8460	mouse, 2110 Emerson Street, North	Single Dweining	Other

DHR Id #	Resource Name	Individual Resource Type	Style
000-8461	House, 4403 18th Street North	Single Dwelling	Colonial Revival
000-8462	House, 4404 19th Street North	Garage	Other
000 0102		Single Dwelling	Dutch Colonial Revival
000-8463	House, 1918 North Glebe Road	Single Dwelling	Other
00-8463		Single Dwelling	Colonial Revival
00-8464	House, 4722 20th Street North		
00-8465	House, 1809 North Culpeper Street	Garage	Other
		Single Dwelling	Other
		Shed	Other
000-8466	House, 1827 North Culpeper Street	Single Dwelling	Colonial Revival
000-8467	House, 1831 North Culpeper Street	Single Dwelling	Other
000-8468	House, 1931 North Culpeper Street	Single Dwelling	Colonial Revival
		Shed	Other
000-8469	Cemetery of Mt. Salvation Baptist Church, 1961 North Culpeper Street	Church	Modern Movement
000-8470	House, 1965 North Culpeper Street	Single Dwelling	Bungalow/Craftsman
000-8471	House, 1713 North Cameron Street	Single Dwelling	Bungalow/Craftsman
000-8472	House, 1708 North Cameron Street	Single Dwelling	Bungalow/Craftsman
000-8473	House, 1720 North Cameron Street	Single Dwelling	Other
		Shed	Other
000-8474	House, 1810 North Cameron Street	Single Dwelling	Bungalow/Craftsman
		Shed	Other
000-8475	House, 1816 Cameron Street, North	Single Dwelling	Bungalow/Craftsman
000-8476	House, 1828 Cameron Street, North	Single Dwelling	Bungalow/Craftsman
000-8477	House, 1511 Wakefield Street, North	Single Dwelling	Colonial Revival
000-8478	House, 1834 Cameron Street, North	Single Dwelling	Bungalow/Craftsman
000-8479	House, 1917 Cameron Street, North	Single Dwelling	Colonial Revival
		Shed	Other
000-8480	House, 1924 Cameron Street, North	Single Dwelling	Bungalow/Craftsman
		Shed	Other
000-8481	House, 1950 Cameron Street, North	Single Dwelling	Other
000-8482	House, 1937 Culpepper Street, North	Single Dwelling	Bungalow/Craftsman
		Shed	Other
000-8483	House, 1917 Culpepper Street, North	Single Dwelling	Bungalow/Craftsman
000-8484	House, 1836 Culpepper Street, North	Single Dwelling	Other
000-8485	House, 1962 North Culpeper Street	Single Dwelling	Colonial Revival
000-8486	House, 2000 Culpepper Street, North	Single Dwelling	Bungalow/Craftsman
		Garage	Other
000-8487	House, 2006 Culpepper Street, North	Single Dwelling	Other
00-8488	House, 2010 Culpepper Street, North	Single Dwelling	Other
		Shed	Other
00-8489	House, 2014 Culpepper Street, North	Single Dwelling	Bungalow/Craftsman
,		Shed	Other
00-8490	House, 2116 Culpepper Street, North	Single Dwelling	Bungalow/Craftsman
ハハナロキブリ	1100se, 2110 Curpepper Succi, Norm	Surgie Dwennig	Dungalow/Clansmall

DHR Id #	Resource Name	Individual Resource Type	Style
000-8492	House, 2113 Cameron Street, North	Single Dwelling	Other
000 0172		Shed	Other
		Office	Other
000-8493	House, 2114 Cameron Street, North	Single Dwelling	Other
000-0475	Thouse, 2114 Cameron Succe, North	Shed	Other
000-8494	Multiple Dwelling, 9906 -9908 22nd Street North	Single Dwelling	Other
000-8495	House, 4910 22nd Street North	Single Dwelling	Queen Anne
000-8495	House, 4914 22nd Street North	Single Dwelling	Queen Anne
	,	Single Dwelling	Other
000-8497	House, 2117 Dinwiddie Street, North	Shed	Other
000 0400	Hanna 2107 Dimeriddia Staart Naath		
000-8498	House, 2107 Dinwiddie Street, North	Single Dwelling	Bungalow/Craftsman
000 0400		Shed	Other
000-8499	House, 2023 Dinwiddie Street, North	Single Dwelling	Colonial Revival
000-8500	House, 2017 Dinwiddie Street, North	Garage	Other
		Single Dwelling	Colonial Revival
000-8501	House, 2010 Dinwiddie Street, North	Single Dwelling	Bungalow/Craftsman
000-8502	House, 2102 Dinwiddie Street, North	Single Dwelling	Other
		Shed	Other
000-8503	House, 5008 22nd Street North	Single Dwelling	Queen Anne
000-8504	House, 5010 22nd Street North	Single Dwelling	Queen Anne
000-8505	House, 5012 22nd Street, North	Single Dwelling	Queen Anne
000-8506	House, 5016 22nd Street North	Single Dwelling	Other
		Shed	Other
000-8507	House, 2115 Edison Street, North	Single Dwelling	Bungalow/Craftsman
		Garage	Other
000-8508	House, 2111 Edison Street, North	Single Dwelling	Bungalow/Craftsman
000-8509	Church, 5000 Lee Highway	Church	Other
		Shed	Other
		Single Dwelling	Other
000-8510	House, 5019 22nd Street North	Single Dwelling	Other
000-8511	Garage, 2208 Edison Street, North	Garage	Bungalow/Craftsman
		Single Dwelling	Other
000-8512	Restaurant, 5050 Lee Highway	Restaurant	Queen Anne
000-8513	House, 5145 22nd Street North	Single Dwelling	Bungalow/Craftsman
000-8514	House, 5149 22nd Street North	Single Dwelling	Other
000-8515	House, 1310 Abingdon Street, North	Single Dwelling	Colonial Revival
000-8516	House, 2108 Emerson Street, North	Single Dwelling	Bungalow/Craftsman
000-8517	House, 2106 Emerson Street, North	Single Dwelling	Colonial Revival
		Shed	Other
000-8518	House, 2104 Emerson Street, North	Single Dwelling	Bungalow/Craftsman
500-0510	Tiouse, 2107 Emerson Succe, Norun	Shed	Other
		Shed	
000-8519	House, 2100 Emerson Street, North	Single Dwelling	Other Bungalow/Craftsman
	FIGURE ZIUU EIDEISON SIFEEL NOFIN	somple Dwening	- DULIVAIOW/UTALISMAN

Invento	ry of all properties, showing resourc		by ID number
DHR Id #	Resource Name	Individual Resource Type	Style
000-8520	House, 5110 22nd Street North	Single Dwelling	Bungalow/Craftsman
		Shed	Other
000-8521	House, 5116 22nd Street North	Single Dwelling	Bungalow/Craftsman
000-8522	House, 5118 22nd Street North	Single Dwelling	Bungalow/Craftsman
000-8523	House, 2107 Emerson Street, North	Single Dwelling	Bungalow/Craftsman
		Shed	Other
000-8524	House, 2116 - 2116 1/2 Edison Street, North	Single Dwelling	Bungalow/Craftsman
		Single Dwelling	Other
000-8525	House, 2112 Edison Street, North	Single Dwelling	Queen Anne
000-8526	House, 2100 Edison Street, North	Single Dwelling	Bungalow/Craftsman
		Garage	Other
000-8527	House, 2105 Emerson Street, North	Single Dwelling	Bungalow/Craftsman
		Shed	Other
000-8528	House, 2101 Emerson Street, North	Single Dwelling	Bungalow/Craftsman
		Shed	Other
000-8529	House, 2029 Emerson Street, North	Single Dwelling	Bungalow/Craftsman
		Garage	Other
000-8530	House, 2021 Emerson Street, North	Single Dwelling	Bungalow/Craftsman
		Shed	Other
000-8531	House, 2017 Emerson Street, North	Single Dwelling	Bungalow/Craftsman
		Garage	Other
000-8532	House, 2013 Emerson Street, North	Single Dwelling	Bungalow/Craftsman
000-8533	House, 2009 Emerson Street, North	Single Dwelling	Other
		Garage	Other
000-8534	House, 2032 Emerson Street, North	Single Dwelling	Bungalow/Craftsman
000-8535	House, 2008 Edison Street, North	Single Dwelling	Bungalow/Craftsman
000-8536	House, 1950 Edison Street, North	Single Dwelling	Bungalow/Craftsman
000-8537	House, 1944 Edison Street, North	Single Dwelling	Bungalow/Craftsman
		Carport	Other
000-8538	House, 1953 Emerson Street, North	Single Dwelling	Other
000-8539	House, 1949 Emerson Street, North	Single Dwelling	Bungalow/Craftsman
		Shed	Other
000-8540	House, 5111 19th Road North	Single Dwelling	Other
		Shed	Other
000-8541	House, 1942 Emerson Street, North	Single Dwelling	Other
00-8542	House, 1908 Emerson Street, North	Single Dwelling	Other
00-8543	House, 5124 19th Road North	Single Dwelling	Other
00-8544	House, 1945 Edison Street, North	Single Dwelling	Colonial Revival
00-8545	House, 1927 Edison Street, North	Single Dwelling	Other
		Shed	Other
00-8546	House, 1905 North Edison Street	Single Dwelling	Other
00-8547	House, 1920 North Dinwiddie Street	Single Dwelling	Other
00-8548	House, 1923 North Dinwiddle Street	Single Dwelling	Colonial Revival
00-0340		Shed	Other
00 8540	House 4047 18th Street North		
00-8549	House, 4947 18th Street North	Single Dwelling	Queen Anne

Invento	ry of all properties, showing resour	ce type and style, sorted	by ID number
DHR Id #	Resource Name	Individual Resource Type	Style
000-8550	House, 1703 North Edison Street	Single Dwelling	Bungalow/Craftsman
		Shed	Other
000-8551	House, 1715 North Edison Street	Single Dwelling	Colonial Revival
		Shed	Other
000-8552	House, 1729 North Edison Street	Single Dwelling	Other
		Carport	Other
000-8553	Church, Cemetery, 1500 North Glebe Road	Church	Colonial Revival
000-8554	House, 1521 North Abingdon Street	Single Dwelling	Colonial Revival
		Garage	Other
		Shed	Other
000-8555	House, 1515 North Abingdon Street	Single Dwelling	Colonial Revival
		Garage	Other
000-8556	House, 1511 North Abingdon Street	Single Dwelling	Other
		Shed	Other
00-8557	House, 4643 15th Street North	Single Dwelling	Tudor Revival
		Garage	Other
000-8558	House, 4639 15th Street North	Single Dwelling	Colonial Revival
		Garage	Other
000-8559	House, 4635 15th Street North	Single Dwelling	Tudor Revival
00-8560	House, 4631 15th Street North	Single Dwelling	Tudor Revival
000-8561	House, 1416 North Glebe Road	Single Dwelling	Tudor Revival
000-8562	House, 4622 15th Street North	Single Dwelling	Tudor Revival
000-8302			Other
000-8563	Hauga 4620 15th Streat North	Garage	Other
	House, 4639 15th Street North	0. 1 D II.	01
000-8564	House, 4630 15th Street North	Single Dwelling	Other
000-8565	House, 4638 15th Street North	Single Dwelling	Colonial Revival
000 05//		Garage	Other
000-8566	House, 4642 15th Street North	Single Dwelling	Tudor Revival
		Garage	Other
000-8567	House, 1518 North Abingdon Street	Single Dwelling	Colonial Revival
		Garage	Other
000-8568	House, 1514 North Abingdon Street	Single Dwelling	Colonial Revival
		Garage	Other
000-8569	House, 1510 North Abingdon Street	Garage	Other
		Single Dwelling	Colonial Revival
000-8570	House, 1506 North Abingdon Street	Garage	Other
		Single Dwelling	Colonial Revival
000-8571	House, 1502 North Abingdon Street	Single Dwelling	Colonial Revival
		Garage	Other
000-8572	House, 1416 North Abingdon Street	Single Dwelling	Colonial Revival
		Shed	Other
000-8573	House, 1412 North Abingdon Street	Single Dwelling	Tudor Revival
		Garage	Other
000-8574	House, 1408 North Abingdon Street	Single Dwelling	Tudor Revival
		Shed	Other

	ry of all properties, showing resou		
DHR Id #	Resource Name	Individual Resource Type	Style
000-8575	House, 1402 North Abingdon Street	Single Dwelling	Colonial Revival
000 0576		Garage	Other
000-8576	House, 1405 North Abingdon Street	Single Dwelling	Colonial Revival
		Garage	Other
000-8577	House, 4639 14th Street, North	Single Dwelling	Colonial Revival
		Garage	Other
000-8578	House, 4635 14th Street, North	Single Dwelling	Colonial Revival
		Garage	Other
000-8579	House, 4627 14th Street, North	Single Dwelling	Colonial Revival
		Garage	Other
000-8580	House, 4623 14th Street, North	Single Dwelling	Colonial Revival
		Garage	Other
000-8581	House, 1412 Glebe Road, North	Single Dwelling	Colonial Revival
000-8582	House, 1300 Glebe Road, North	Single Dwelling	Tudor Revival
000-8583	House, 1402 Glebe Road, North	Single Dwelling	Colonial Revival
		Garage	Other
000-8584	House, 1314 Glebe Road, North	Single Dwelling	Colonial Revival
		Garage	Other
000-8585	House, 4618 14th Street North	Single Dwelling	Colonial Revival
		Garage	Other
000-8586	House, 4622 14th Street North	Single Dwelling	Colonial Revival
		Garage	Other
000-8587	House, 4626 14th Street North	Single Dwelling	Colonial Revival
		Garage	Other
000-8588	House, 4630 14th Street North	Single Dwelling	Colonial Revival
		Garage	Other
000-8589	House, 4634 14th Street North	Single Dwelling	Other
		Garage	Other
000-8590	House, 1321 Abingdon Street, North	Single Dwelling	Colonial Revival
000-8591	House, 1311 Abingdon Street, North	Single Dwelling	Other
		Garage	Other
000-8592	House, 4643 13th Street North	Single Dwelling	Colonial Revival
		Garage	Other
000-8593	House, 1318 Abingdon Street, North	Single Dwelling	Colonial Revival
		Garage	Other
000-8594	House, 1314 Abingdon Street, North	Single Dwelling	Colonial Revival
000-0004	Tiouse, 1914 Monigaon Succe, North	Garage	Other
000-8595	House, 1515 Wakefield Street, North	Single Dwelling	Colonial Revival
000-8595	House, 1306 Abingdon Street, North	Single Dwelling	Tudor Revival
500-0590			Other
000 8507	House 1202 Abingdon Street North	Garage Single Dwelling	Colonial Revival
000-8597	House, 1302 Abingdon Street, North		
00 9509	House AGA1 12th Start No. 4	Garage	Other
000-8598	House, 4641 13th Street North	Single Dwelling	Colonial Revival
		Garage	Other

DHR Id #	Resource Name	Individual Resource Type	Style
000-8599	House, 4637 13th Street North	Single Dwelling	Colonial Revival
		Carport	Other
000-8600	House, 4631 13th Street North	Single Dwelling	Colonial Revival
		Garage	Other
000-8601	House, 4627 13th Street North	Single Dwelling	Colonial Revival
		Garage	Other
000-8602	House, 4623 13th Street North	Single Dwelling	Colonial Revival
		Garage	Other
000-8603	House, 1306 Glebe Road, North	Single Dwelling	Colonial Revival
000-8604	House, 1509 Glebe Road, North	Single Dwelling	Bungalow/Craftsman
		Shed	Other
000-8605	House, 4617 13th Street North	Single Dwelling	Tudor Revival
000-8606	House, 4620 13th Street North	Single Dwelling	Tudor Revival
		Shed	Other
		Shed	Other
000-8607	House, 4624 13th Street North	Single Dwelling	Colonial Revival
000-8608	House, 4628 13th Street North	Single Dwelling	Bungalow/Craftsman
		Garage	Other
000-8609	House, 4636 13th Street North	Single Dwelling	Tudor Revival
		Garage	Other
000-8610	House, 4640 13th Street North	Single Dwelling	Colonial Revival
		Garage	Other
000-8611	4646 13th Street North	Garage	Other
		Single Dwelling	Other
000-8612	House, 1223 Abingdon Street, North	Single Dwelling	Other
		Garage	Other
000-8613	House, 1226 North Abingdon Street	Single Dwelling	Tudor Revival
		Garage	Other
000-8614	House, 1218 North Abingdon Street	Single Dwelling	Colonial Revival
		Garage	Other
000-8615	House, 1214 North Abingdon Street	Single Dwelling	Tudor Revival
		Garage	Other
000-8616	House, 1200 North Abingdon Street	Single Dwelling	Tudor Revival
		Garage	Other
000-8617	House, 1122 North Aberdeen Street	Single Dwelling	Colonial Revival
		Garage	Other
		Shed	Other
		Shed	Other
000-8618	House, 1118 North Aberdeen Street	Single Dwelling	Colonial Revival
		Garage	Other
000-8619	House, 4721 11th Street North	Single Dwelling	Colonial Revival
000-8620	House, 4729 Washington Boulevard	Single Dwelling	Tudor Revival
000-8621	House, 4731 Washington Boulevard	Single Dwelling	Tudor Revival
000-8622	House, 4735 Washington Boulevard	Single Dwelling	Tudor Revival

	ry of all properties, showing reso Resource Name		- ·
DHR Id #		Individual Resource Type	Style
000-8623	House, 1259 North Buchanan Street	Garage	Tudor Revival
000.0601		Single Dwelling	Tudor Revival
000-8624	House, 1263 North Buchanan Street	Garage	Other
		Single Dwelling	Tudor Revival
000-8625	House, 1258 North Buchanan Street	Single Dwelling	Colonial Revival
		Garage	Other
000-8626	House, 1256 North Buchanan Street	Single Dwelling	Colonial Revival
		Garage	Other
000-8627	House, 4803 Washington Boulevard	Single Dwelling	Tudor Revival
000-8628	House, 4807 Washington Boulevard	Single Dwelling	Colonial Revival
		Garage	Other
000-8629	House, 4720 Washington Boulevard	Single Dwelling	Other
000-8630	House, 4802 Washington Boulevard	Single Dwelling	Colonial Revival
		Garage	Other
000-8631	House, 4806 Washington Boulevard	Garage	Other
		Single Dwelling	Colonial Revival
000-8632	House, 4814 Washington Boulevard	Single Dwelling	Tudor Revival
		Garage	Other
000-8633	House, 4819 Washington Boulevard	Single Dwelling	Colonial Revival
000-8634	House, 4903 Washington Boulevard	Single Dwelling	Tudor Revival
		Garage	Other
000-8635	House, 4900 Washington Boulevard	Single Dwelling	Colonial Revival
		Garage	Other
000-8636	House, 4905 Washington Boulevard	Single Dwelling	Tudor Revival
000-8637	House, 4907 Washington Boulevard	Garage	Other
		Single Dwelling	Colonial Revival
000-8638	House, 4909 Washington Boulevard	Garage	Other
		Single Dwelling	Tudor Revival
000-8639	House, 4810 13th Street North	Garage	Other
		Single Dwelling	Colonial Revival
000-8640	House, 4818 13th Street North	Single Dwelling	Tudor Revival
000-8641	House, 4822 13th Street North	Single Dwelling	Tudor Revival
000-8642	House, 4900 13th Street North	Single Dwelling	Tudor Revival
000-8643	House, 4904 13th Street North	Single Dwelling	Colonial Revival
		Garage	Other
000-8644	House, 4901 13th Street North	Single Dwelling	Colonial Revival
000-8645	House, 5003 13th Street North	Single Dwelling	Bungalow/Craftsman
		Garage	Other
000-8646	House, 5005 13th Street, North	Single Dwelling	Tudor Revival
		Garage	Other
000-8647	House, 5217 11th Road, North	Single Dwelling	Other
000-8648	House, 5000 13th Street, North	Single Dwelling	Tudor Revival
		Garage	Other
000-8649	House, 5017 13th Street, North	Single Dwelling	Tudor Revival
		Office	Other

DHR Id #	Resource Name	Individual Resource Type	Style
000-8650	House, 1306 North Edison Street	Single Dwelling	Bungalow/Craftsman
00-0050	nouse, 1900 North Edison Succi	Garage	Other
000-8651	House, 1300 North Edison Street	Single Dwelling	Tudor Revival
000-8652	House, 4920 Washington Boulevard	Single Dwelling	Colonial Revival
00-8652	House, 1215 North Dinwiddie Street	Single Dwelling	Colonial Revival
00-8055	nouse, 1215 North Dirwiddle Street	Garage	Other
000-8654	House, 1211 North Dinwiddie Street	Single Dwelling	Colonial Revival
00-8034	nouse, 1211 North Dirwiddle Street	Garage	Other
000-8655	House, 1207 North Dinwiddie Street	Single Dwelling	Colonial Revival
00-8055	nouse, 1207 North Dirwiddle Street	Garage	Other
00-8656	House, 1218 North Dinwiddie Street	Single Dwelling	Colonial Revival
00-8030	nouse, 1218 North Dirwiddle Street		Other
00-8657	House, 1202 North Dinwiddie Street	Garage Single Dwelling	Tudor Revival
00-8657	House, 1202 North Dinwiddle Street		Other
00-0038	nouse, 1136 Norui Columbus Street	Single Dwelling	Other
00-8659	House 1202 North Columbus Street	Garage Single Dwelling	Colonial Revival
100-0039	House, 1202 North Columbus Street		Other
00.9660	Harran 1214 Narth Calambra Stread	Garage	
00-8660	House, 1214 North Columbus Street	Single Dwelling	Other
00-8661	House, 1205 North Columbus Street	Single Dwelling	Colonial Revival Other
00.0440		Garage	
000-8662	House, 1157 North Columbus Street	Single Dwelling	Colonial Revival
00000000		Garage	Other
)00-8663	House, 4815 11th Street, North	Single Dwelling	Tudor Revival
000-8664		Garage	Other
		Playhouse	Other
	House, 4807 11th Street, North	Single Dwelling	Tudor Revival
		Garage	Other
)00-8665	House, 4808 11th Street, North	Single Dwelling	Colonial Revival
		Garage	Other
000-8666	House, 4812 11th Street, North	Single Dwelling	Other
		Garage	Other
)00-8667	House, 4816 11th Street, North	Garage	Other
00.01		Single Dwelling	Tudor Revival
00-8668	House, 4902 11th Street, North	Single Dwelling	Tudor Revival
		Garage	Other
)00-8669	House, 4901 11th Street, North	Single Dwelling	Tudor Revival
		Garage	Other
00-8670	House, 1021 North Edison Street	Single Dwelling	Other
		Garage	Other
00-8671	House, 1022 North Edison Street	Shed	Other
		Single Dwelling	Bungalow/Craftsman
000-8672	House, 985 North Frederick Street	Single Dwelling	Other
		Shed	Other
000-8673	House, 1408 North Frederick Street	Single Dwelling	Tudor Revival
		Garage	Other

DHR Id #	Resource Name	Individual Resource Type	Style
000-8674	House, 1320 North Frederick Street	Single Dwelling	Other
		Shed	Other
000-8675	House, 1314 North Frederick Street	Single Dwelling	Colonial Revival
		Garage	Other
00-8676	House, 1308 North Frederick Street	Single Dwelling	Colonial Revival
		Garage	Other
00-8677	House, 5163 Washington Boulevard	Single Dwelling	Tudor Revival
00-8678	House, 5211 Washington Boulevard	Single Dwelling	Dutch Colonial Revival
		Garage	Other
00-8679	House, 5215 Washington Boulevard	Single Dwelling	Tudor Revival
		Garage	Other
00-8680	House, 1319 Greenbrier Street	Single Dwelling	Tudor Revival
00 0000		Garage	Other
00-8681	House, 5208 Washington Boulevard	Single Dwelling	Other
00 0001	Troube, 5200 trasmington Doulevald	Shed	Other
		Barbecue Pit	Other
00-8682	House, 5212 Washington Boulevard	Single Dwelling	Colonial Revival
100-0002	Tiouse, 5212 Washington Doulevard	Garage	Other
00-8683	House, 5216 Washington Boulevard	Single Dwelling	Colonial Revival
	Tiouse, 5210 washington Doulevard	Garage	Other
00-8684	House, 5220 Washington Boulevard	Single Dwelling	Colonial Revival
00-8084		Garage	Other
00-8685		Single Dwelling	Colonial Revival
00-8686	House, 5306 Washington Boulevard House, 1211 North Harrison Street	Garage	Other
00-8080	House, 1211 North Harrison Street		Colonial Revival
00-8687	House 1210 North Harrison Street	Single Dwelling Single Dwelling	
100-8087	House, 1210 North Harrison Street	Garage	Colonial Revival Other
00-8688	House 1206 North Homison Street	~	Colonial Revival
00-8088	House, 1206 North Harrison Street	Single Dwelling	
00.0200		Garage	Other
00-8689	House, 1203 North Harrison Street	Single Dwelling	Tudor Revival
00.0200	Harran 5012 10th Starack Name	Garage	Other
00-8690	House, 5213 12th Street, North	Single Dwelling	Bungalow/Craftsman
00.0001		Garage	Other
00-8691	House, 1202 North Frederick Street	Single Dwelling	Bungalow/Craftsman
00.000		Garage	Other
00-8692	House, 1142 North Frederick Street	Single Dwelling	Colonial Revival
00-8693	House, 5212 12th Street, North	Single Dwelling	Bungalow/Craftsman
00.0404		Garage	Other
00-8694	House, 1141 North Harrison Street	Single Dwelling	Dutch Colonial Revival
00.0707		Garage	Other
00-8695	House, 1142 North Harrison Street	Single Dwelling	Other
		Garage	Other
00-8696	House, 1138 North Harrison Street	Single Dwelling	Colonial Revival
		Garage	Other
00-8697	House, 1525 Glebe Road, North	Single Dwelling	Bungalow/Craftsman

DHR Id #	Resource Name	Individual Resource Type	Style
000-8698	House, 5213 11th Road, North	Single Dwelling	Other
000-8699	House, 1118 North Frederick Street	Single Dwelling	Bungalow/Craftsman
000-8700	House, 1119 North Harrison Street	Single Dwelling	Other
000-8701	House, 1101 North Harrison Street	Single Dwelling	Bungalow/Craftsman
		Garage	Other
000-8702	House, 5231 11th Street, North	Single Dwelling	Bungalow/Craftsman
		Garage	Other
000-8703	House, 5227 11th Street, North	Single Dwelling	Other
		Garage	Other
000-8704	House, 5215 11th Street, North	Single Dwelling	Colonial Craftsman
000-8705	House, 4432 16th Street North	Single Dwelling	Other
000-8706	House, 5220 11th Street, North	Single Dwelling	Bungalow/Craftsman
		Garage	Other
000-8707	House, 5420 11th Street, North	Single Dwelling	Queen Anne
000-8708	House, 1020 North Frederick Street	Single Dwelling	Bungalow/Craftsman
000-8709	House, 1008 North Frederick Street	Single Dwelling	Other
000-8710	House, 5305 10th Street, North	Single Dwelling	Bungalow/Craftsman
		Shed	Other
000-8711	Garage, 5500 9th Road, North	Garage	Other
		Single Dwelling	Other
000-8712	House, 897 North Jefferson Street	Single Dwelling	Colonial Revival
000-8713	House, 5420 9th Road, North	Single Dwelling	Other
		Garage	Other
000-8714	House, 882 North Harrison Street	Single Dwelling	Other
000-8715	House, 1524 Wakefield Street, North	Single Dwelling	Colonial Revival
		Garage	Other
000-8716	House, 965 North Harrison Street	Single Dwelling	Bungalow/Craftsman
		Garage	Other
000-8717	House, 902 North Greenbrier Street	Single Dwelling	Bungalow/Craftsman
000-8718	House, 909 North Greenbrier Street	Single Dwelling	Bungalow/Craftsman
		Shed	Other
000-8719	House, 905 North Greenbrier Street	Single Dwelling	Bungalow/Craftsman
000-8720	House, 900 Frederick Street, North	Single Dwelling	Colonial Revival
		Garage	Other
000-8721	House, 905 Frederick Street, North	Single Dwelling	Other
		Shed	Other
000-8722	Multiple Dwelling, 901 Frederick Street, North	Multiple dwelling	Bungalow/Craftsman
000-8723	House, 5137 9th Street North	Single Dwelling	Bungalow/Craftsman
		Garage	Other
000-8724	House, 5133 9th Street North	Single Dwelling	Bungalow/Craftsman
000-8725	House, 5129 9th Street North	Single Dwelling	Bungalow/Craftsman
000-8726	House, 5121 9th Street North	Single Dwelling	Bungalow/Craftsman
000-8727	House, 5115 9th Street North	Single Dwelling	Bungalow/Craftsman
		Shed	Other

Inventory of all properties, showing resource type and style, sorted by ID number			by ID number
DHR Id #	Resource Name	Individual Resource Type	Style
000-8728	House, 5109 9th Street North	Single Dwelling	Bungalow/Craftsman
		Shed	Other
000-8729	House, 5116 9th Street North	Single Dwelling	Bungalow/Craftsman
		Shed	Other
		Shed	Other
00-8730	House, 5124 9th Street North	Single Dwelling	Bungalow/Craftsman
		Shed	Other
00-8731	House, 5130 9th Street North	Single Dwelling	Bungalow/Craftsman
		Garage	Other
000-8732	House, 872 Frederick Street, North	Single Dwelling	Colonial Revival
00-8733	House, 866 Frederick Street, North	Single Dwelling	Bungalow/Craftsman
		Garage	Other
000-8734	House, 724 Frederick Street, North	Single Dwelling	Queen Anne
		Garage	Other
000-8735	House, 858 Frederick Street, North	Single Dwelling	Bungalow/Craftsman
		Shed	Other
00-8736	House, 871 Greenbrier Street, North	Single Dwelling	Bungalow/Craftsman
00-8737	School, 855 Edison Street, North	School	Colonial Revival
		Trailer	Other
		Shed	Other
00-8738	House, 1510 George Mason Drive, North	Single Dwelling	Tudor Revival
00-8739	House, 1420 George Mason Drive, North	Single Dwelling	Colonial Revival
		Shed	Other
00-8740	House, 1418 Edison Street, North	Single Dwelling	Dutch Colonial Revival
00-8741	House, 1410 Edison Street, North	Single Dwelling	Colonial Revival
00-8742	House, 1415 Edison Street, North	Single Dwelling	Tudor Revival
00 01 42	House, 1415 Eulson Sueet, North	Garage	Other
000-8743	House, 1409 Edison Street, North	Single Dwelling	Tudor Revival
00-8744	House, 5005 14th Street North	Single Dwelling	Tudor Revival
00-8745	House, 5002 14th Street North	Single Dwelling	Colonial Revival
100-0745	House, 5002 14th Street North	Garage	Other
00-8746	House, 4932 14th Street North	Single Dwelling	Colonial Revival
00-07-0	nouse, 4952 14th Street North	Garage	Other
00-8747	House, 4918 14th Street North	Single Dwelling	Colonial Revival
00-8747	House, 4918 14th Street North	Garage	Other
00-8748	House, 891 Harrison Street, North	Single Dwelling	Bungalow/Craftsman
00-8748	House, 4919 14th Street North	Single Dwelling	Tudor Revival
00-8749	House, 4919 14th Sheet North	Garage	Other
000 07 50	Harran 4010 14th Starat Narth	<u> </u>	
00-8750	House, 4910 14th Street North	Single Dwelling Shed	Other
00 9751	House 4006 14th Street North		Other Colonial Bayiyal
00-8751	House, 4906 14th Street, North	Single Dwelling	Colonial Revival
00-8752	House, 4902 14th Street, North	Single Dwelling	Colonial Revival
00.0752	H 4927 144 St. (N. 1	Garage	Other
00-8753	House, 4827 14th Street, North	Single Dwelling	Other
00-8754	House, 4322 14th Street, North	Single Dwelling	Other

		rce type and style, sorted	- · ·
<b>DHR Id #</b> 000-8755	Resource Name	Individual Resource Type	Style Colonial Revival
000-8755	Mr. Mojo's Manor	Single Dwelling	Other
000 0754	11 4912 144 Store-4 Noth	Garage	
000-8756	House, 4813 14th Street, North	Single Dwelling	Colonial Revival
000 0757		Garage	Other
000-8757	House, 1408 North Buchanan Street	Single Dwelling	Colonial Revival
000-8758	House, 1303 North Buchanan Street	Single Dwelling	Tudor Revival
000-8759	House, 4805 13th Street, North	Single Dwelling	Tudor Revival
		Garage	Other
000-8760	House, 4809 13th Street, North	Single Dwelling	Colonial Revival
		Garage	Other
000-8761	House, 4813 13th Street, North	Single Dwelling	Colonial Revival
		Garage	Other
000-8762	House, 5542 11th Road, North	Single Dwelling	Other
		Garage	Other
000-8763	House, 1111 Jefferson Street, North	Carriage House	Other
		Single Dwelling	Colonial Revival
		Barbecue Pit	Other
000-8764	House, 872 Harrison Street, North	Single Dwelling	Colonial Revival
000-8765	House, 856 Harrison Street, North	Single Dwelling	Bungalow/Craftsman
		Garage	Other
000-8766	House, 852 Harrison Street, North	Single Dwelling	Colonial Revival
		Garage	Other
000-8767	House, 846 Harrison Street, North	Garage	Other
,		Single Dwelling	Other
000-8768	Restaurant, 5517 Wilson Boulevard	Restaurant	Other
000-8769	House, 840 Jefferson Street, North	Single Dwelling	Bungalow/Craftsman
		Garage	Other
000-8770	House, 844 Jefferson Street, North	Single Dwelling	Bungalow/Craftsman
000-8771	House, 864 Jefferson Street, North	Single Dwelling	Other
000-8772	House, 5619 Jacksonville Street, North	Single Dwelling	Bungalow/Craftsman
		Garage	Other
000-8773	House, 5633 Wilson Boulevard	Single Dwelling	Bungalow/Craftsman
		Garage	Other
000-8774	House, 5651 Wilson Boulevard	Single Dwelling	Bungalow/Craftsman
000-8775	House, 5653 8th Road North	Single Dwelling	Bungalow/Craftsman
		Garage	Other
000-8776	House, 5631 8th Road North	Single Dwelling	Bungalow/Craftsman
000-8776		Garage	Other
000-8777	House, 5627 8th Road North	Single Dwelling	Bungalow/Craftsman
000-8777	, · · · · · · · · · · · · · · · · ·	Garage	Other
000-8778	Church, 5618 Wilson Boulevard	Church	Bungalow/Craftsman
000-8779	House, 5616 Wilson Boulevard	Single Dwelling	Bungalow/Craftsman
000-8779	House, 825 North Jefferson Street	Single Dwelling	Bungalow/Craftsman
000-8780	House, 824 North Jefferson Street	Single Dwelling	Bungalow/Craftsman

Inventory of all properties, showing resource type and style, sorted by ID numbe			
DHR Id #	Resource Name	Individual Resource Type	-
000-8782	House, 812 North Jefferson Street	Single Dwelling	Bungalow/Craftsman
		Garage	Other
000-8783	House, 5614 8th Road North	Single Dwelling	Other
		Garage	Other
000-8784	House, 5634 8th Road North	Single Dwelling	Colonial Revival
		Garage	Other
000-8785	House, 807 Harrison Street, North	Single Dwelling	Other
		Garage	Other
000-8786	House, 5140 Wilson Boulevard	Single Dwelling	Other
000-8787	House, 818 Frederick Street, North	Shed	Other
		Single Dwelling	Other
000-8788	House, 812 Frederick Street, North	Single Dwelling	Other
		Garage	Other
000-8789	House, 806 Frederick Street, North	Single Dwelling	Other
		Shed	Other
00-8790	House, 730 Frederick Street, North	Single Dwelling	Queen Anne
		Shed	Other
000-8791	House, 1520 Wakefield Street, North	Single Dwelling	Other
		Garage	Other
000-8792	House, 5132 8th Street North	Single Dwelling	Queen Anne
		Garage	Other
00-8793	House, 746 Emerson Street, North	Single Dwelling	Other
		Shed	Other
00-8794	House, 750 North Emerson Street	Single Dwelling	Queen Anne
		Garage	Other
00-8795	House, 805 North Emerson Street	Single Dwelling	Queen Anne
		Garage	Other
		Shed	Other
		Shed	Other
		Trailer	Other
000-8796	House, 741 North Emerson Street	Single Dwelling	Other
000-8797	House, 524 North Edison Street	Single Dwelling	Other
		Garage	Other
		Pool/Swimming Pool	Other
000-8798	House, 518 North Edison Street	Single Dwelling	Bungalow/Craftsman
		Garage	Other
00-8799	House, 506 North Edison Street	Single Dwelling	Other
		Shed	Other
000-8800	House, 411 Frederick Street, North	Single Dwelling	Bungalow/Craftsman
		Garage	Other
000-8801	House, 5210 5th Street North	Single Dwelling	Other
		Shed	Other
000-8802	House, 5328 5th Street North	Single Dwelling	Bungalow/Craftsman
000-8803	House, 5302 5th Street North	Single Dwelling	Other
		Shed	Other

Inventory of all properties, showing resource type and style, sorted by ID number			by ID number
DHR Id #	Resource Name	Individual Resource Type	Style
00-8804	House, 721 North Jefferson Street	Single Dwelling	Bungalow/Craftsman
		Shed	Other
000-8805	House, 713 North Jefferson Street	Single Dwelling	Other
		Shed	Other
00-8806	House, 705 North Jefferson Street	Garage	Other
		Single Dwelling	Bungalow/Craftsman
00-8807	House, 701 North Jefferson Street	Single Dwelling	Bungalow/Craftsman
		Garage	Other
00-8808	House, 627 North Jefferson Street	Garage	Other
		Single Dwelling	Bungalow/Craftsman
00-8809	House, 615 Jefferson Street, North	Single Dwelling	Other
		Shed	Other
00-8810	House, 609 Jefferson Street, North	Single Dwelling	Other
00-8811	House, 605 Jefferson Street, North	Single Dwelling	Other
-		Shed	Other
00-8812	House, 507 Jefferson Street, North	Single Dwelling	Bungalow/Craftsman
00-8813	House, 5657 8th Street North	Single Dwelling	Colonial Revival
00-8814	House, 5645 8th Street North	Single Dwelling	Bungalow/Craftsman
		Shed	Other
		Workshop	Other
00-8815	House, 5627 8th Street North	Single Dwelling	Bungalow/Craftsman
00 0010		Garage	Other
00-8816	House, 1519 North Wakefield Street	Single Dwelling	Colonial Revival
000-0010 110030		Garage	Other
000-8817 House,	House, 5624 8th Street North	Single Dwelling	Other
00 0017		Shed	Other
00-8818	House, 1523 North Wakefield Street	Single Dwelling	Colonial Revival
00 0010		Garage	Other
00-8819	House, 5623 7th Street North	Single Dwelling	Colonial Revival
00 0017		Garage	Other
00-8820	House, 5627 7th STreet North	Single Dwelling	Other
00 0020		Shed	Other
00-8821	House, 1527 North Wakefield Street	Single Dwelling	Other
00-0021	Tiouse, 1527 North Wakeheid Street	Garage	Other
00-8822	House, 5635 7th Street North	Single Dwelling	Bungalow/Craftsman
00-0022	Tiouse, 5055 7th Sheet North	Shed	Other
00-8823	House, 1531 North Wakefield Street	Single Dwelling	Colonial Revival
00-0025		Shed	Other
00-8824	House, 862 Frederick Street, North	Single Dwelling	Colonial Revival
00-0024		Garage	Other
00-8825	House, 1406 Glebe Road, North	Single Dwelling	Tudor Revival
00-0823	1100se, 1400 Oleve Koau, Nolui	-	
00 0000	House 5214 11th Street No.44	Garage Single Dwelling	Other Bungalow/Craftsman
00-8826	House, 5214 11th Street North	Single Dwelling	Bungalow/Craftsman
00 0007		Shed	Other
00-8827	House, 105 Oakland Street, North	Single Dwelling	Other

Inventor	Inventory of all properties, showing resource type and style, sorted by ID number		
DHR Id #	Resource Name	Individual Resource Type	Style
000-8828	Commercial Building, 921 Jackson Street, North	Commercial Building	Other
000-8829	House, 3233 Arlington Boulevard	Single Dwelling	Other
000-8830	House, 3201 1st Place North	Single Dwelling	Colonial Revival
000-8831	House, 5009 13th Street North	Single Dwelling	Colonial Revival
000-8832	House, 100 Irving Street, North	Single Dwelling	Other

### Analysis of Survey Findings

Statistical information was derived from the survey findings by producing computergenerated reports. These reports are designed to yield specific kinds of information for the appropriate analysis of survey findings. Some of the information entered into the database is factual, being based upon quantitative analysis; other information is valuative, and is based upon Traceries' understanding and evaluation of architectural and historical data collected during the survey. The computer-generated reports represent both factual and valuative assessments, and provide statistics on important trends and aspects of the built environment of Arlington County.

The following analysis was prepared by architectural historians at Traceries and is based upon a professional understanding of the historic properties and resources surveyed, taking into consideration the needs and requirements of Arlington County and VDHR.

### • <u>Identification of Properties</u>

Each record in the computer represents a property, that is a location defined by a perimeter measurement, such as a lot or parcel of land or a determined environmental setting. One thousand ten properties were identified and surveyed during the course of this project. These properties were identified in two ways: first, by using the 1936 and 1954 Sanborn Fire Insurance Maps of Arlington County and the 1943 Franklin Survey of Arlington County which indicates the site of resources (*i.e.* the footprint of a building or structure); second, through visual identification of primary resources that were not indicated on the historic maps but appeared to hold architectural significance associated with the recent past.

### • <u>Categorization of Properties</u>

Each property record is initiated with the determination of a property category for the property as an entity. This categorization reflects the type of resource that is considered to be the primary resource and the source of the property's historicity. The five property categories are as follows: building, district, structure, site, and object. The definitions used are included in *National Register Bulletin: How to Apply the National Register Criteria for Evaluation* as follows:

**Building**: A building, such as a house, barn, church, hotel, or similar construction, is created to shelter any form of human activity. "Building" may also refer to a historically, functionally related unit, such as a courthouse and jail or a house and barn.

**District** A district possesses a significant concentration, linkage, or continuity of sites, buildings, structures, or objects united historically or aesthetically by plan or physical development.

- Site A site is the location of a significant event, a prehistoric or historic occupation or activity, or a building or structure, whether standing, ruined, or vanished, when the location itself possesses historic, cultural, or archeological value regardless of the value of any existing structure.
- **Structure** The term "structure" is used to distinguish from buildings those functional constructions made usually for purposes other than creating human shelter.
- **Object** The term "object" is used to distinguish between buildings and structures those constructions that are primarily artistic in nature or are relatively small in scale and simply constructed. Although it may be, by nature and design, movable, it is associated with a specific setting or environment, such as statuary in a designed landscape.

In Virginia, it is anticipated that a property will include at least one resource, usually considered its primary resource. The historic character of that resource is usually the basis upon which the determination of the property's overall historic or nonhistoric status is made.

The proper categorization of a property is dependent on the proper identification of the primary resource. For example, a property that includes a large residence built in the 1870s and several outbuildings from the same period would be categorized as a "BUILDING." Another property that includes a large residence built in 1995 near the foundation of an 18th century farmhouse would gain its historic status from the archeological potential of the site that is composed of the foundation and its environs, not from the no longer extant original building nor from the new house, therefore this property would be categorized a "SITE."

ARLINGTON COUNTY SURVEY: PROPERTY CATEGORIZATION	TOTAL NUMBER OF PROPERTIES
Buildings	1,009
Districts	0
Objects	0
Sites	1
Structures	<u>0</u>
TOTAL CATEGORIZED PROPERTIES	1,010

### • <u>Determination of Historic Status</u>

The identification of properties and their categorization was followed by the determination of a historic status for the property. For this survey, historic was defined as possessing the capacity to convey reliable historic information about the physical and cultural development of Arlington County. It was not interpreted as a measure of the level of significance of that information.

Properties were considered HISTORIC if:

- the primary resource was fifty years of age or more; or
- the resource possessed the capacity to convey reliable historic information about the physical and cultural development of Arlington County.

Properties were determined to be NONHISTORIC if:

- the primary resource was less than fifty years of age;
- no primary resource was visually evident; or
- the primary resource was altered to a level that any historic integrity it might have possessed was significantly destroyed or obscured.

ARLINGTON COUNTY SURVEY: PROPERTY CATEGORIES	TOTAL	HISTORIC
Buildings	1,009	1,009
Site	<u>1</u>	<u>1</u>
TOTAL CATEGORIZED PROPERTIES	1,010 total	1,010 historic

#### Primary Resources

For the 1,010 properties included in the database, nine different primary resource types were identified throughout the survey area. The following report identifies the number of identified resource types for each property:

ARLINGTON COUNTY SURVEY: PRIMARY RESOURCE TYPE CONTAINED BY CONTRIBUTING PROPERTIES	NUMBER OF PRIMARY RESOURCES RECORDED
Cemetery	1
Church	3
Commercial Building	6
Funeral Home	1
Meeting Hall	1
Multiple Dwelling	9
School	2
Service Station	2
Single Dwelling	985

The Phase VI resulted in the identification of many of the same property types as several of the previous surveys – Phase I recorded eleven, Phase II recorded thirteen, Phase III recorded nine, Phase IV recorded seventeen, and Phase V documented thirteen. As indicated previously, the Rosslyn-Ballston Corridor is a major business and transportation thoroughfare that developed within a residential area. The housing was replaced with commercial structures, auto showrooms, financial institutions, and office buildings. The more recent urbanization of this Corridor has resulted in the loss of many alternate property types, particularly in the Ballston area and along Wilson Boulevard. This most-recent survey focused on residential neighborhoods, with minor non-domestic supporting properties located along the primary transportation routes.

# • VDHR Historic Themes and Period Contexts

VDHR has defined eighteen cultural themes for Virginia's culture history from prehistoric times to the present. Although a property may relate to one or more of the defined themes, only the most relevant themes are indicated in the database.

ARLINGTON COUNTY SURVEY: VDHR THEMES	NUMBER OF ASSOCIATED PROPERTIES
Architecture/Community Planning	1,010
Commerce/Trade	6
Domestic	994
Education	2
Ethnicity/Immigration	0
Funerary	3
Government/Law/Political	0
Health Care/Medicine	0
Industry/Processing/Extraction	0
Landscape	0
Military/Defense	0
Recreation/Arts	3
Religion	4
Settlement Patterns	0
Social	1
Subsistence/Agriculture	0
Technology/Engineering	0
Transportation/Communication	0

Notably, the number of historic context themes identified during each phase is reduced as the on-site fieldwork progresses northward through the county. The greatest number of themes was recorded in Phase I, with eleven contexts noted. Phases II and III documented fourteen and nine themes, respectively. During Phase IV, the Industry/Processing/Extraction theme was identified for the first time. However, the seven other themes had been recorded in previous years. In Phase V, only seven of the themes were noted. Phase VI documented eight themes.

# RECOMMENDATIONS

# A. Recommendations for Further Study

Phase VII Architectural Survey

The first six phases of the project completely surveyed Neighborhood Service Areas D, E, F, G and H, as well as the selected Target Areas. Neighborhood Service Area H was comprehensively surveyed to include resources erected prior to 1942, while Neighborhood Service Areas F and G were comprehensively surveyed to include resources erected prior to 1936. Portions of Neighborhood Service Area D included in the 1936 comprehensive survey are Lyon Park and Ashton Heights. The Target Areas -- Arna Valley and Columbia Heights West -- were documented to the 1942 date of construction, as indicated by historic maps. Within Service Area E, the community of North Highlands was comprehensively documented to the 1936 date of construction. The Rosslyn-Ballston Corridor between the Potomac River and Glebe Road along Wilson Boulevard was documented to the 1954 date of construction.

Therefore, it is recommended that those areas within Neighborhood Service Areas D, E, F, and G that were surveyed to the 1936 date should be further examined to insure the proper documentation of resources constructed between 1936 and 1954. Further survey and documentation should be comprehensively conducted in the Neighborhood Service Area C, beginning in the community of Stonewall Jackson, and Areas A and B.

Properties to be Surveyed at the Intensive Level

The following properties were included in this survey at a reconnaissance level; however, the architectural and/or historical significance of the primary resource warrants intensive level survey as these properties may be eligible for the National Register of Historic Places.

- 1. House, 515 14<sup>th</sup> Street, North (000-5787)
- 2. House, 4810 9<sup>th</sup> Street, North (000-7953)
- 3. House, 732 North Wakefield Street (000-8009)
- 4. House, 4610 Wilson Boulevard (000-8010)
- 5. House, 616 North Abingdon Street (000-8028)
- 6. House, 620 North Abingdon Street (000-8029)
- 7. House, 4806 Wilson Boulevard (000-8073)
- 8. House, 1416 North Lincoln Street (000-8132)
- House, 3600 14<sup>th</sup> Street, North (000-8153)
  House, 3500 14<sup>th</sup> Street, North (000-8157)
- 11. House, 3809 14<sup>th</sup> Street, North (000-8195)
- 12. House, 1305 North Nelson Street (000-8241)
- 13. House, 1243 North Stuart Street (000-8262)

# **B.** Evaluation/Recommendations for Designation

# • <u>Standards for Evaluation</u>

The properties identified in the Phase VI Architectural Survey of Arlington County have been evaluated on a preliminary basis for their historic significance at the local, state, and national levels. As stated in the Secretary of the Interior's Standards for Evaluation, evaluation is the process of determining whether identified properties meet defined criteria of significance and whether they should, therefore, be included in an inventory of historic properties determined to meet the established criteria.

In association with the Secretary of the Interior's *Standards for Evaluation* is the Secretary of the Interior's *Guidelines for Evaluation*. These guidelines describe the principles and process for evaluating the significance of the identified historic properties. In evaluating the historic resources of Arlington County, both the *Standards* and *Guidelines for Evaluation* were consulted. As a first step, the guidelines suggest that criteria used to develop an inventory of historic properties should be coordinated with the National Register of Historic Places. In the case of Arlington County, the evaluation process was conducted using the National Register of Historic Places is the official national list of recognized properties, which is maintained and expanded by the National Park Service on behalf of the Secretary of the Interior. The Virginia Landmarks Register criteria, established in 1966, are coordinated with those established for the National Register.

The National Register of Historic Places Criteria states:

The quality of *significance* in American history, architecture, archeology, and culture is present in districts, sites, buildings, and objects that possess integrity of location, design, setting, materials, workmanship, feeling, and association, and:

- A. that are associated with events that have made a significant contribution to the broad patterns of our history; or
- B. that are associated with the lives of persons significant in our past; or
- C. that embodies the distinctive characteristics of a type, period, or method of construction or that represents the work of a master, or that possesses high artistic values, or that represents a significant and distinguishable entity whose components may lack individual distinction; or
- D. that have yielded, or may be likely to yield, information important in prehistory or history.

Similarly, the Virginia Landmarks Register criteria are set forth in the legislation as follows:

No structure or site shall be deemed historic one unless it has been prominently identified with, or best represents, some major aspect of the cultural, political, economic, military, or social history of the State or nation, or has had a relationship with the life of an historic personage or event representing some major aspect of, or ideals related to, the history of the State or nation. In the case of structures which are to be so designated, they shall embody the principal or unique features of an architectural style or demonstrate the style of a period of our history or method of construction, or serve as an illustration of the work of a master builder, designer or architect whose genius influenced the period in which he worked or has significance in current times. In order for a site to qualify as an archaeological site, it shall be an area from which it is reasonable to expect that artifacts, materials, and other specimens may be found which give insight to an understanding of aboriginal man or the Colonial and early history and architecture of the state or nation.

A second consideration cited by the guidelines suggests that the established criteria should be applied within particular historic contexts. In the case of Arlington County, the criteria were examined to determine how they might apply to properties within the given context. The historic contexts are synonymous with the eighteen historic themes developed by the VDHR and listed as follows:

<u>Domestic Theme</u>: This theme relates broadly to the human need for shelter, a home place, and community dwellings.

<u>Subsistence/Agriculture Theme</u>: This theme most broadly seeks explanations of the different strategies that cultures develop to procure, process, and store food.

<u>Government/Law/Political Theme</u>: This theme relates primarily to the enactment and administration of laws by which a nation, state, or other political jurisdiction is governed; and activities related to politics and government.

<u>Health Care/Medicine Theme</u>: This theme refers to the care of sick, elderly and the disabled, and the promotion of health and hygiene.

<u>Education Theme</u>: This theme relates to the process of conveying or acquiring knowledge or skills through systematic instruction, training, or study, whether through public or private efforts.

<u>Military/Defense Theme</u>: This theme relates to the system of defending the territory and sovereignty of a people and encompasses all military activities, battles, strategic locations, and events important in military history.

<u>Religion Theme</u>: This theme concerns the organized system of beliefs, practices, and traditions regarding the worldview of various cultures and the material manifestation of spiritual beliefs.

<u>Social Theme</u>: This theme relates to social activities and institutions, the activities of charitable, fraternal, or other community organizations and places associated with broad social movements.

<u>Recreation and the Arts Theme</u>: This theme relates to the arts and cultural activities and institutions related to leisure time and recreation.

<u>Transportation/Communication Theme</u>: This theme relates to the process and technology of conveying passengers, materials, and information.

<u>Commerce/Trade Theme</u>: This theme relates to the process of trading goods, services, and commodities.

<u>Industry/Processing/Extraction Theme</u>: This theme explores the technology and process of managing materials, labor, and equipment to produce goods and services.

<u>Landscape Theme</u>: This theme explores the historic, cultural, scenic, visual and design qualities of cultural landscapes, emphasizing the reciprocal relationships affecting the natural and the human-built environment.

<u>Funerary Theme</u>: This theme concerns the investigation of gravesites for demographic data to study population, composition, health, and mortality within prehistoric and historic societies.

<u>Ethnicity/Immigration Theme</u>: This theme explores the material manifestations of ethnic diversity and the movement and interaction of people of different ethnic heritages through time and space in Virginia.

<u>Settlement Patterns Theme</u>: Studies related to this theme involve the analysis of different strategies available for the utilization of an area in response to subsistence, demographic, socio-political, and religious aspects of a cultural system.

<u>Architecture/Landscape Architecture/Community Planning Theme</u>: This theme explores the design values and practical arts of planning, designing, arranging, constructing and developing buildings, structures, landscapes, towns and cities for human use and enjoyment.

<u>Technology/Engineering Theme</u>: While the technological aspects of a culture form the primary basis of interpretation of all themes, this theme relates primarily to the utilization of and evolutionary changes in material culture as a society adapts to the physical, biological, and cultural environment.

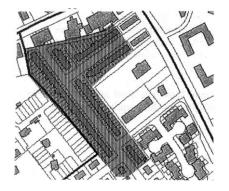
After determining how the criteria applies, the Secretary of Interior's *Guidelines for Evaluation* suggests that the integrity of a property should be assessed. In evaluating the integrity, factors such as structural problems, deterioration, and abandonment should be considered if they have affected the significance of the property. In surveying the properties of Arlington County, the integrity of the resource was evaluated using the seven aspects as defined in *National Register Bulletin: How to Apply the National Register Criteria for Evaluation*. The aspects include location, design, setting, materials, workmanship, feeling, and association. The seventh aspect, association, was not always evaluated while conducting on-site survey work, and often requires further archival research.

Based upon the state and national guidelines and criteria, all of the properties in Arlington County were evaluated for potential nomination to the Virginia Landmarks Register and the National Register of Historic Places.

# • <u>Recommendations for Designation to the National Register of Historic Places:</u>

### Glebewood

Located in Neighborhood Service Area B, Glebewood contains 105 single-family dwellings presented as seven rowhouses, a distinct building form and cohesive neighborhood in Arlington County. The facades of the individual dwellings are distinctly detailed, with varying roof forms, cladding materials, and stylistic influences. The rowhouses in Glebewood, located adjacent to late-20<sup>th</sup>-century dwellings, are located on North 21<sup>st</sup> Road and North Brandywine Street, south of Lee Highway and west of North Glebe Road. Architect-designed, the rowhouses appear to date from the 1940s.



STUDY AREA FOR A PROPOSED HISTORIC DISTRICT IN GLEBEWOOD

### Waverly Hills<sup>4</sup>

The neighborhood of Waverly Hills occupies the area bounded by Interstate-66, Lee Highway, Glebe Road, and Utah Street. The neighborhood consists largely of single-family dwellings. Multi-family housing units including apartments, condominiums, and townhouses are located in the northern section of the neighborhood, adjacent to the shopping areas. The 1990 census recorded 2,455 residents in Waverly Hills.

The majority of Waverly Hills was included in a land grant to James Brechin, rector of St. Peter's Parish in New Kent County in 1716. Brechin never lived on his Arlington holding and upon his death in 1721, Daniel Jennings, the surveyor of Fairfax County (in which Arlington was then a part), purchased the land. A small portion in the northwest corner of the Waverly Hills area was part of a grant in 1731 to James Robertson, a large landholder in what is present-day Arlington.

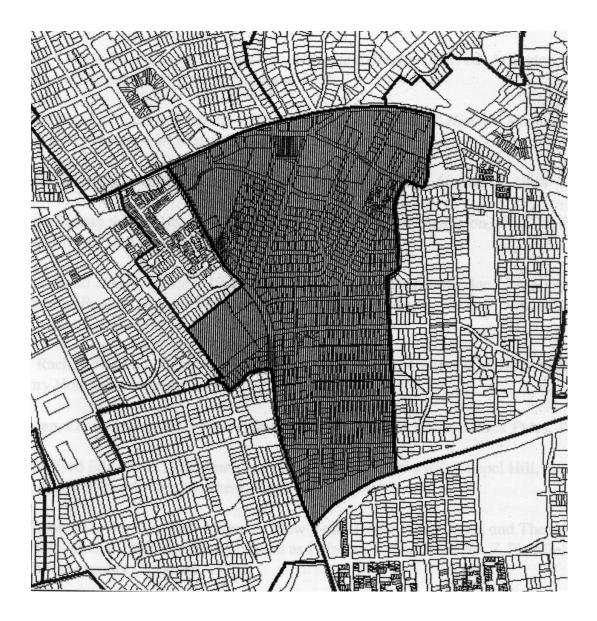
The Glebe House, a landmark of Arlington County, is located in Waverly Hills. The house was established on a 500-acre farm provided for the rector of Fairfax Parish, which included Christ Church in Alexandria and the Falls Church. The Glebe House, built in 1775, burned in 1808 and was rebuilt in 1820 as a hunting lodge. The octagon wing was added about 1850.

Although subdivision of the Glebe lands began in 1846, intense suburban development did not take place until after the turn of the 20<sup>th</sup> century. Laura Willett, owner of the Glebe House, sold 79 acres of land the house in May 1915. Part of the property was platted as Willette Heights, a subdivision that included the area bounded by Glebe Road, Utah Street, 15<sup>th</sup> Street, and the south side of 18<sup>th</sup> Street (now the southern portion of Waverly Hills). Willette Heights began to expand during the 1920s and 1930s. Added subdivisions included Clarenford, Waverly Hills Section 2, and Waverly Hills Section 3.

By 1940, the residential community was prospering, supported by commercial development to the north along Lee Highway at Glebe Road. During the 1950s and 1960s, commercial development began in earnest and businesses and apartments replaced many of the single-family dwellings along the edges of the community. The construction of Interstate 66 in the mid-1970s cut off the lower portion of Waverly Hills, which was then incorporated into the Ballston-Virginia Square Civic Association.

The neighborhood is a mixture of modest brick and wood-frame dwellings reflecting the styles and forms of the Colonial Revival, Cape Cod, and bungalow, with townhouse and garden apartment development along its edges.

<sup>&</sup>lt;sup>4</sup> Waverly Hills Civic Association, "Waverly Hills Neighborhood Conservation Plan," September 28, 1998.



STUDY AREA FOR A PROPOSED HISTORIC DISTRICT IN WAVERLY HILLS

# BIBLIOGRAPHY

### **Books and Other Published Materials**

- Abbott, Dorothea E. "The Roots of Clarendon," *Arlington Historical Magazine* Vol. 8, No. 2 (October 1986).
- Aladdin "Built in a Day" House Catalog, 1917: The Aladdin Company. New York, New York: Dover Publications, Inc., 1995.
- Arlington County Bicentennial Commission. *Historic Arlington*. Rev. ed. Arlington, VA: Arlington County Historical Commission, 1976.
- Arlington County, Historical Affairs and Landmark Review Board, *Historic Resources In the Clarendon Commercial District*, May 1985.
- Arlington County, Courtlands Neighborhood Conservation Plan, August 13, 1988
- Arlington County School Board, Ed. *The Arlington Story 1962*. Arlington, VA: The County School Board of Arlington, VA, 1962.
- *Bennett's Small House Catalog, 1920.* New York: Dover Publications, Inc., 1993. Originally printed as *Bennett Homes: Better-built Ready Cut.* Catalog 18. North Tonawanda, NY: Ray H. Bennett Lumber Co., Inc., 1920.
- Carley, Rachel. *The Visual Dictionary of American Domestic Architecture*. New York, NY: Henry Holt and Company, 1994.
- Chittenden, Cecil. Arlington: A New Frontier. New York: The Hobson Book Press, 1946.
- Clark, Clifford Edward Jr., *The American Family Home, 1800-1960.* Chapel Hill, NC: The University of North Carolina Press, 1986.
- *Classic Houses of the Twenties, Loizeaux.* New York: Dover Publications and The Athenaeum of Philadelphia, 1992. Originally printed as *Loizeaux's Plan Book No.* 7. Plainfield, NJ: J.D. Loizeaux Lumber Company, 1927.
- Cocke, Charles Francis. *Parish Lines Diocese of Virginia*. Richmond, VA: The Virginia State Library, 1967.
- Downing, A.J. Victorian Cottage Residences. 1873. Reprint, New York: Dover Publications, Inc., 1981.
- 500 Small Houses of the Twenties. Compiled by Henry Atterbury Smith. New York: Dover Publications, Inc., 1990. Originally published as *The Books of a Thousand Homes: Volume I*

containing 500 plans of Moderate Cost 3 to 8 Room Houses: Working Drawings and Specifications Available. New York: Home Owners Service Institute, 1923.

- Flack, J. Kirkpatrick and others. *City of Magnificent Intentions: A History of the District of Columbia*. Washington, D.C.: Intac, Inc., 1983.
- Benjamin Forgey, "In Rosslyn, a Few High Points," The Washington Post, July 8, 1989
- "Fort Myer Military Community History," <u>www.fmmc.army.mil/fhistory.htm</u>, accessed December 14, 1999.
- Glencarlyn Remembered: The First 100 Years. Arlington, Virginia: Glencarlyn Citizens Association, May 1994.
- Holt, Kathryn. *Cherries, Characters, and Characteristics: A History of Cherrydale*. Arlington, VA: Sterling Press, 1986.
- Houses by Mail: A Guide to Houses from Sears, Roebuck and Company. Introduction by Katherine Cole Stevenson and H. Ward Jandl. Washington, D.C.: The Preservation Press, 1986.
- Kousalis, Claudia D. and George W. Kousalis. *Contemporary Architecture in Washington*, D.C. Washington, D.C.: The Preservation Press, 1995.
- Lee, Dorothy Ellis. *A History of Arlington County, Virginia*. Richmond, VA: The Dietz Press, Inc., 1946.
- Loth, Calder, ed., *The Virginia Landmarks Register*, Charlottesville, VA, The University Press of Virginia, 1999.
- Mackey, Crandal, M.E. Church, and others. A Brief History of Alexandria County, VA, Virginia: Its Wealth and Resources, Great and Growing Industries, Educational and Social Advantages, Future Outlook Promising. Falls Church, VA: The Newell Printing Company, 1907.
- McAlester, Virginia and Lee McAlester. *A Field Guide to American Houses*. New York: Alfred A. Knopf, Inc., 1984.
- Morrison, Hugh. Early American Architecture: From the First Colonial Settlements to the National Period. New York: Oxford University Press, 1952.
- Netherton, Nan and Ross Netherton. *Arlington County in Virginia: A Pictorial History*. Norfolk/Virginia Beach, VA: The Donning Company Publishers, 1987.

- Netherton, Nan and others. *Fairfax County, Virginia: A History*. Fairfax, VA: Fairfax County Board of Supervisors, 1978.
- Rose, C.B. Jr. Arlington County, Virginia: A History. Arlington County, VA: Arlington Historical Society, 1976.
- Schmidt, Roberta. *Freedman's Village, Arlington, Virginia*. Arlington, VA: Arlington Public Schools, 1983.
- Sears, Roebuck Catalog of Houses, 1926. New York: Dover Publications and The Athenaeum of Philadelphia, 1991. Originally published as *Honor Bilt Modern Homes*. Chicago and Philadelphia: Sears, Roebuck and Co., 1926.
- Sears, Roebuck Homebuilder's Catalog: The Complete Illustrated 1910 Edition. New York: Dover Publications, Inc., 1990. Originally printed as *Our Special Catalog for Home Builders*. Chicago: Sears, Roebuck and Co., n.d. (1910).
- Smith, Don R. and Wayne Roberts. "Our Duty Then and Now and in the Future," an excerpt from *The Three Link Fraternity Odd Fellowship in California*. Located on the Internet on December 14, 1999 <u>http://128.125.109.137/IOOF/Books/IOOFDuty.html</u>.
- Smith, William Francis and T. Michael Miller. *A Seaport Saga: Portrait of Old Alexandria, Virginia*. Norfolk/Virginia Beach, VA: The Donning Company Publishers, 1989.
- Templeman, Eleanor Lee. *Arlington Heritage: Vignettes of a Virginia County*. New York: Avenel Books, 1959.
- Upton, Dell. *Holy Things and Profane: Anglican Parish Churches in Colonial Virginia*. New York: The Architectural History Foundation, 1986.
- Why Do We Call It: A Second Series of Thirty-six Thumbnail Histories of Arlington County Place Names. Arlington County, VA: Arlington County Historical Society, 1965.
- Wrenn, Tony P. *Falls Church: History of a Virginia Village*. Falls Church, VA: Historical Commission of Falls Church, 1972.

### Journal Articles

- Allen, Rick. "A Feeling of Community: Blacks Find Nauck a Stable Neighborhood in Second Century," *Washington Post*, (April 18, 1985), p. VA 1.
- "An Annotated Guide to Selected Maps of Arlington County." *Arlington Historical Magazine*, Vol. 4, No. 2, (October 1970) pp. 56-65.

"Arlington County Building Active." Evening Star, (December 19, 1928), p. 15.

- Boaz, Carolyn. "Lyon Village Community House," Lyon Village Citizens' Association, May 1985.
- Beecher, Mary Ann. "The Motel in Builder's Literature and Architectural Publications," *Roadside America: The Automobile in Design and Culture*, edited by Jan Jennings, Ames, IA: Iowa State University Press for the Society for Commercial Archeology, 1990.
- "Change Comes with Hesitation to Green Valley." Washington Times, July 14, 1983, p. 10A.
- Cotton, J. Randall. "Return to Concrete Block Houses." In *Old House Journal* Vol. XXIII, No. 2, (March/April 1995), pp. 33-39.
- Ehrenhalt, Alan "Building Lyon Village: Frederick E. Westenberger," Lyon Village Citizens' Association, September 1993.
- "Family Graves of Arlington County." Arlington Historical Magazine, Vol. 8, No. 2, p. 30.
- Griffith, Stephanie. "I Felt It Was No Longer My Neighborhood: Longtime Residents Say They're Being Forced Out." *Washington Post*, June 1, 1990, NP.
- Hanchett, Thomas W. "The Four Square House Type in the United States." In *Perspectives in Vernacular Architecture*, edited by Camille Wells, pp. 51-53. Columbia, Missouri: The University of Missouri Press for the Vernacular Architecture Forum, 1987.
- Massey, James C. and Shirley Maxwell. "The All-American Family House: A Look at the Foursquare." In *Old-House Journal* Vol. XXIII, No. 6 (November/December 1995): p. 31.
- Massey, James C. and Shirley Maxwell. "A Nation in Bungalove." In *Old House Journal* Vol. XXIV, No. 2 (March/April 1996): pp. 35-36.
- Rose, Ruth P. "The Role of Frank Lyon and His Associates In the Early Development of Arlington County," *Arlington Historical Magazine* Vol. 5, No. 4 (October 1976), pp. 56-57
- Ross, Nancy L.. "Club LT' Beware: Little Tavern Bought, To Spruce Up Image." *Washington Post*, February 13, 1981, p. E1.
- Stoneburner, Clifton G. "Early Roads in Arlington County." *Arlington Historical Magazine*, Vol. 4, No. 1, p. 19.
- "Twentieth Century History of Arlington, 1900-1980: A Chronology." Arlington Historical Magazine, Vol. 9, No. 2, pp. 57-63.

### Maps

- Arlington Historical Society and Donald A. Wise, Researcher. Land Ownership Map: 1669-1796, 1976.
- Arlington County, Virginia, Engineer Office. Map of Arlington County, Showing Subdivisions, 1925.
- Bell, W. Map of Alexandria County, 18th century.
- Crocker, Henry. Map of Alexander Island or Dodge Property, 1909.
- Franklin Survey Company. Franklin's indexed map of Arlington County, Virginia. Philadelphia: Franklin Survey Company, 1943 and 1952.
- G.M. Hopkins. Atlas of Fifteen Miles Around Washington, D.C., 1878.

Howell and Taylor, Map of Alexandria County, Showing Ownership, 1900.

- Howell and Taylor, Map of Fort Meyer Heights and Wharton Addition, 1903
- Jennings, Daniel. Survey Plat, 1757.
- Lewis, Carberry. Plat of Alexandria County, Virginia, 1836.
- Map of Arlington Estate, Showing All Buildings Occupied by Citizens Outside Fort Meyer, 1888.
- Noetzel, Gregor. A Map of Alexandria County, Virginia. 1907.
- Newby, H.W. Map of Curtis and Burdett's Subdivision of Carlin Springs, 1887.

Part of Hoursin's Patent in Alexandria County, VA called Green Valley, 1848.

Sanborn Fire Insurance Maps. Arlington, Virginia: 1936 and 1954.

Somers, S. Plat of Alexandria, 1856.

Sunderman, W.F. "Arlington County, VA: Streets-subdivisions and house numbers compiles from existing data." Lyon Village, VA: W.F. Sunderman, c. 1931 (Reproduced by Washington, D.C.: Columbia Planograph Company).

Sunderman, W.F. "Arlington County, VA: Streets-subdivisions and house numbers compiles from existing data." Lyon Village, VA: W.F. Sunderman, 1935 (Reproduced by Washington, D.C.: Columbia Planograph Company).

United States Army. Plan of Arlington Estate, 1850.

United States Army. Map of the Pentagon, 1942.

- United States Army. *Map Showing Dredging and Fill Before Construction of the Pentagon*, 1941.
- United States Geological Survey. USGS Quadrangle Map, Alexandria Quadrangle, 1965 revised 1983.
- United States. Post Office Department. Map of Rural Delivery Routes, Arlington County, VA. Washington, D.C.: The Department, 1920.
- United States War Department, Engineering Bureau. *Military Map of Virginia Showing Forts* and Roads, 1865.

#### **Other Sources, Brochures**

- "Arlington County Profile: Demographics." From the Internet: http://www.co.arlington.va.us/. August 1996.
- "Arlington View." From the Neighborhood Conservation Program. Arlington County Library Virginia Room Vertical Files. December 1965.
- "A Brief History of Virginia Highlands and Aurora Hills: Appendix A." From the Neighborhood Conservation Program. Arlington County Library Virginia Room Vertical Files, N.D.
- Collins, Sara . "Preliminary Information Form: Arlington Hall School for Girls," N.D.
- "Freedmen's Village Museum: The Black Heritage Museum." Arlington, VA: Arlington Community Foundation, N.D.
- Graves, Lynne Gomez of the Afro-American Bicentennial Corporation. National Register of Historic Places Nomination Form for the Charles Richard Drew House, 1976.
- Homecoming Celebration Brochure. Mount Vernon Baptist Church. 1928-1993.

Martin Luther King, Jr. Community Center Newsletter, N.D.

- Northern Virginia Transportation Commission. "Transportation Service Coordination Plan, Eleventh Annual Report." Arlington, VA. 1995.
- Payton, Ravoyne J. "Losing a Legacy: Nauck, A Case Study." Unpublished Paper. December 1992.
- Potter, Elisabeth Walton and Beth M. Boland. *National Register Bulletin 41: Guidelines for Evaluating and Registering Cemeteries and Burial Places*. Washington, D.C.: National Park Service, Interagency Resources Division, 1992.
- "Proposed Capital Improvement Program, Fiscal Year 1996-2001." Arlington County, VA. September 1995.
- Ramirez, Constance. Chairman of the Arlington County Historical Affairs and Landmark Review Board. Letter and attached Landmark application for the dwelling at 1005 South Quinn Street. to Cdr. Richard Storwick, 28 March 1983.
- Shafer, Mary Louise. "Arlington County, Virginia in Transition." Masters thesis, George Washington University, February 16, 1981.
- Snyderman, Lois and the Couture/Denig Partnership. "Historic Resources Survey: Early 18th -Mid 20th Century School Buildings." Arlington County, VA: December 1991.
- Springston, Kathy Holt. "Sears Houses of Arlington," Unpublished Brochure, 1996.
- Waverly Hills Civic Association (WHCA). "Waverly Hills Neighborhood Conservation Plan." Arlington County, VA: September 28, 1998.

### U.S. Census Records

- U.S. Bureau of the Census. The Census of 1820, District of Columbia. National Archives.
- U.S. Bureau of the Census. The Census of 1830, District of Columbia. National Archives, reel 35.
- U.S. Bureau of the Census. The Census of 1840, District of Columbia. National Archives, reel 932.
- U.S. Bureau of the Census. The Census of 1870, Alexandria County, Virginia. National Archives, reel 1632.
- U.S. Bureau of the Census. The Census of 1900, Alexandria County, Virginia. National Archives, reel 1698.

# **Repositories**

Arlington County Department of Community Planning, Housing and Development.

Arlington County Historical Society, Archives and Museum, Arlington County, VA.

Black Heritage Museum, Arlington, VA.

The Department of Interior, Washington, D.C.

The Library of Congress, Washington, D.C.

The National Archives, Washington, D.C.

The National Park Service, Washington, D.C., Cultural Resources Department.

Virginia Room, Arlington County Public Library.

Virginia Department of Historic Resources, Richmond, VA.

Virginia Historical Society, Richmond, VA.

Virginia State Library, Richmond, VA.