NPS Form 10-900 (Rev. 10-90)

United States Department of the Interior National Park Service

NATIONAL REGISTER OF HISTORIC PLACES REGISTRATION FORM

This form is for use in nominating or requesting determinations for individual properties and districts. See instructions in <u>How to Complete the National Register of Historic Places Registeration Form</u> (National Register Bulletin 16A). Complete each item by marking "x" in the appropriate box or by entering the information requested. If any item does not apply to the property being documented, enter "N/A" for "not applicable," For functions, architectural classification, materials, and areas of significance, enter only entering the information requested. If any item does not apply to the property being documented, enter "N/A" for "not applycable," For functions, architectural classification, materials, and areas of significance, enter only entegories and subcategories from the instructions. Place additional entries and narrative items on continuation shoets (NPS Form 10-900s). Use a synowriter, word processor, or computer, to complete all items.

1. Name of Property

historic name The Oaks

other names/site number DHR 154-1-5

2. Location

=======		 ====		=====:		BEER	====	==========	
	& number town Ch				n	ot fo	or pul	blication vicinity	N/A N/A
			Montgomery				code	24073	

State/Federal Agency Certification

As the designated authority under the National Historic Preservation Act of 1986, as amended, I hereby certify that this <u>x</u> nomination <u>request</u> for determination of eligibility meets the documentation standards for registering properties in the National Register of Historic Places and meets the procedural and professional requirements set forth in 36 CFR Part 60. In my opinion, the property <u>x</u> meets <u>does not meet the National Register Criteria. I recommend that this property be considered significant</u> <u>nationally</u> <u>statewide <u>x</u> locally. (<u>See continuation sheet for additional comments.)</u></u>

y C. Mille

Signature of certifying official

5/4/94

VLR-4/20/9-

NRHP- 7/15/94

Director, Virginia Department of Historic Resources_ State or Federal agency and bureau

In my opinion, the property _____ meets ____ does not meet the National Register criteria. (____ See continuation sheet for additional comments.)

Signature of commenting or other official Date

State or Federal agency and bureau

4. National Park Service Certification

I, hereby certify that this property is:

entered in the National Register See continuation sheet. determined eligible for the National Register See continuation sheet. determined not eligible for the National Register removed from the National Register

other (explain):

Signature of Keeper Date of Action

The Oaks

╜ऄॼॻॻॻॻज़क़ऄ॒ॻॻॻॻॻय़ज़ॻॻॻय़ज़ॻॻॻॾॵय़ॱड़ड़ॻॻ॒ॾॾढ़ॾॾऄफ़ऺय़ड़ड़ड़ड़ड़ॾॾॾॾॾॾॾॾॾॾॾॾॾॾॾॾॾॾॾख़य़ज़ड़ड़ड़ड़ड़ड़ड़ड़ड़ड़ड़ड़	
5. Classification	

Ownership of Property (Check as many boxes as apply)

-		
	mminnta	
A	private	
	public-local	
	DUDIIC=IOCAI	

- ____ public-State
- public-Federal

Category of Property (Check only one box) ______ building(s)

- _**x**_ building(s) ____ district ____ site
- _____ structure object

Number of Resources within Property

Contributing	Noncontributing
0	2 buildings
o	0 sites
0	0 structures
0	0 objects
0	2 Total

Number of contributing resources previously listed in the National Register $_1_$

Name of related multiple property listing (Enter "N/A" if property is not part of a multiple property listing.) N/A

	Functions DOMESTIC	(Enter	categories	from in Sub:	nstructions) single dwelling	
					· · · · · · · · · · · · · · · · · · ·	
			•	_		
urront P		Entor	categories d	— — Erom ind		
	DOMESTIC_	Lincer	categories i	Sub:	hotel	
				_		

The	Oaks

Architectural Classification (Enter categories from instructions)
Materials (Enter categories from instructions) foundation STONE roof WOOD: shingle walls WOOD: shingle, weatherboard
other BRICK
Narrative Description (Describe the historic and current condition of the propert on one or more continuation sheets.)
8. Statement of Significance
Applicable National Register Criteria (Mark "x" in one or more boxes for the criteria qualifying the property for National Register listing) Criteria Considerations (Mark "X" in all the boxes that apply.
Period of Significance
Significant Dates _ 1893
Significant Person (Complete if Criterion B is marked above)
Cultural Affiliation <u>N/A</u>
Architect/Builder _unknown

Narrative Statement of Significance (Explain the significance of the property on one or more continuation sheets.)

- -

The	Oaks
-----	------

9. Major Bibliographical References	
(Cite the books, articles, and other sour or more continuation sheets.)	ces used in preparing this form on one
Previous documentation on file (NPS) preliminary determination of individual listing (36 CFR 67) has been requested. previously listed in the National Register previously determined eligible by the National Register designated a National Historic Landmark recorded by Historic American Buildings Survey # recorded by Historic American Engineering Record #	Primary Location of Additional Data _x_State Historic Preservation Office Other State agency Federal agency Local government University Other Name of repository:
10. Geographical Data	······································
Acreage of Property _1.2 acres	
UTM References (Place additional UTM refe	rences on a continuation sheet)
Zone Easting Northing Z	one Easting Northing
1 17 552840 4109570 2	
3 4	
See continuation sheet.	
Verbal Boundary Description (Describe t continuation sheet.)	he boundaries of the property on a
Boundary Justification (Explain why the bous sheet.)	Indaries were selected on a continuation
11. Form Prepared By	
name/titleRodney Wilson	
organization Mary Washington College	dateMarch 1994
street & number_4970 N. Spring Dr	telephone_703-562-1758
city or town_Roanoke	state_ VA _ zip code _ 24019

- **-**

Montgomery County, Virginia

Submit the following items with the completed form:

Continuation Sheets

Maps

A USGS map (7.5 or 15 minute series) indicating the property's location. A sketch map for historic districts and properties having large acreage or numerous resources.

Photographs

Representative black and white photographs of the property.

Additional items (Check with the SHPO or FPO for any additional items)

Property Owner	╺╼╼╼╼╼╼╼╓╓┙╼╼╼┍╓╼╼╼╼┲╓┶┙╾╼╼
(Complete this item at the request of the SHP	O or FPO.)
name Thomas and Margaret Ray	
street & number311 E. Main St	telephone_703-381-1500
city or town_Christiansburg	

Paperwork Reduction Act Statement: This information is being collected for applications to the National Register of Historic Places to nominate properties for listing or determine eligibility for listing, to list properties, and to amend existing listings. Response to this request is required to obtain a benefit in accordance with the National Historic Preservation Act, as amended (16 U.S.C. 470 et seq.). Estimated Burden Statement: Public reporting burden for this form is estimated to average 18.1 hours per response including the time for reviewing instructions, gathering and maintaining data, and completing and reviewing the form.

Endmated index of statistical reporting to the role of this former to the Chief, Administrative Services Division, National Park Service, P.O. Box 37127, Washington, DC 20013-7127; and the Office of Management and Budget, Paperwork Reductions Project (1024-0018), Washington, DC 20503. NPS Form 10-900-a (8-86)

United States Department of the Interior National Park Service

NATIONAL REGISTER OF HISTORIC PLACES CONTINUATION SHEET

Section 7_ Page 1_

The Oaks Montgomery County, Virginia

SUMMARY DESCRIPTION

The Oaks is a two-story, frame, Queen Anne house, located at 311 East Main Street in the East Main Street Historic District of Christiansburg, Virginia. The oldest house in the neighborhood, it is the only structure left dating to the 19th century, and is currently a dwelling as well as a bed and breakfast inn. Originally a 4.6 acre lot, the property is now only 1.2 acres. Resting on a stone foundation, The Oaks is an asymmetrical, massed plan structure with a wraparound porch, a polygonal tower, a polygonal turret, and a hipped roof with two cross gables and four brick chimneys. In addition to the house, there are two noncontributing buildings on the property: a one-story frame cottage, and a single story, frame workshed.

ARCHITECTURAL ANALYSIS

Constructed in 1893, The Oaks is a frame, two-story, asymmetrical-plan, Queen Anne structure. Oriented toward the west, the house has a full basement with a coursed limestone foundation. The sills, joists, and summer beams are all hand hewn. The basement has one exterior entrance at the south facade. The first story is clad with weatherboard while the second story is clad in plain shingles. At the southwest corner of the house, a polygonal turret rises from ground level to roofline, culminating in a conical roof. A polygonal tower, like the turret, adjoins the roofline at the south facade. The roof system of The Oaks is highly asymmetrical. While the house has a hipped roof over its greater portion, there is a one-story gable roof section covering the east facade. There is a gable-on-hip with a stickwork wheel design on the west or main gable end. Two cross gables bisect the roof system, one at the west with curvilinear stickwork, the other at the north. The house has four stretcher-bond brick chimneys. A central chimney rises between the tower and turret at the south facade, another chimney lies near the northeast corner of the house, an interior end chimney is positioned at the east facade, and a gable end chimney rises from the sunroom.

The house also has an outdoor sundeck and a front porch. Directly to the west of the cross gable at the north facade, there is a sundeck off of the second floor with an exterior staircase, whose spindle balustrade continues around the deck. The front porch consists of a tenbay wrap-around porch supported by concrete piers. Extending from the north corner of the west, main facade to the center portion of the south facade, the porch culminates in a fivestepped staircase. A spindled balustrade follows the base of the porch, supporting turned posts and simple brackets with a circle motif. Latticework runs along the bottom of the porch, concealing the piers. A gabled portico with spindled supports bisects the porch at the west facade.

While the majority of the windows at The Oaks are double-hung sash, a large stained glass window, with circular designs and flowers, is located to the north of the main entry. There are two thirteen-light hopper windows in the cross gable at the west facade, and a vertical

- -

NPS Form 10-900-a (8-86)

United States Department of the Interior National Park Service

NATIONAL REGISTER OF HISTORIC PLACES CONTINUATION SHEET

Section __7__ Page _2_

The Oaks Montgomery County, Virginia

row of three eleven-light examples located at the center of the south facade. There are five round-headed windows in the upper most section of the turret, and one example of a pivot window in the north facade.

With the exception of the French doors at the entrance, and one other door, all the doors are six-paneled doors. The structure has beaded baseboards throughout except in the attic and two other sections of the house. Most of the walls and ceilings in the house are plastered, and modillioned crown moldings appear in all the rooms except the kitchen and attic. Door surrounds are all fluted with paterae in the corner blocks, with the exception of the first floor, parlor entrance, which displays a plain lintel.

The main entrance, surrounded by a transom and twelve-light sidelights above paneling, open into a central passage, or foyer. South of the foyer is a parlor with a fireplace centered at its east wall. Displaying fluted pilasters supporting a plain moulded shelf, the ornamental tile surround, bordered by egg and dart moulding, frames a cast iron hearth. Back-to-back against this fireplace is the nearly identical fireplace in the study, elaborated with carved collonettes supporting a decoratively carved shelf with a sunburst, framing the tile surround and cast iron hearth.

The dining room, distinguished by a moulded chair rail, lies across a narrow secondary passage from the study. At the east end of the secondary passage is a four-paneled Dutch door leading to a kitchen area behind the dining room. The sunroom, east of the kitchen area, is decorated with matchstick walls and ceiling. On the north wall of the sunroom, a pair of French doors leads to a brick patio. The paneled fireplace surround and plain shelf in the sunroom was taken from a Roanoke farmhouse.

North of the foyer, a narrow cross passage leads to a bedroom, underneath a wooden arch. Rising above this bedroom, a staircase with an elaborate turned baluster and paneled spandrel leads to the second floor where a second, 6 panel, large stained glass window is located.

The second floor also has a central passage providing circulation. To the south, a cross passage leads to the sunroom which, until recently, was a bedroom. Directly to the north, there are three bedrooms. The bedrooms above the first floor parlor and study display grand slate fireplace surrounds. Placed back-to-back, these painted and carved surrounds have geometric designs on their rounded sides and their paneled facing.

A second boxed staircase, east of the study leads to the finished attic with plank flooring, as well as plaster walls and ceilings which follow the roofline. Fireplace surrounds on the third floor are plain and without mantel shelves. The third floor turret room is decorated, like the sunroom, with matchstick walls and ceiling.

NPS Form 10-900-a (8-86)

United States Department of the Interior National Park Service

NATIONAL REGISTER OF HISTORIC PLACES CONTINUATION SHEET

Section __7_ Page _3_

The Oaks Montgomery County, Virginia

Outside, at the northeast corner of the house, a flagstone walk meets the walkway and leads to a one-story frame cottage with a brick foundation, weatherboard cladding, and shingled gable roof. The noncontributing cottage has a five-bay attached gazebo, with a spindle balustrade, located at its southwest corner. A small, frame and weatherboarded workshed, off the southeast corner of the house, resting on wooden piers set on a brick foundation is also noncontributing.

The Oaks now serves as a bed and breakfast inn. Two bathrooms on the second and third floors, as well as one on the first floor were added in the 1980s to accommodate guests. All other details, with the exception of the sunroom fireplace surround, are original.

NPS Form 10-900-a (8-86)

United States Department of the Interior National Park Service

NATIONAL REGISTER OF HISTORIC PLACES CONTINUATION SHEET

Section 8_ Page 4_

The Oaks Montgomery County, Virginia

STATEMENT OF SIGNIFICANCE

Constructed in 1893 for William Pierce, The Oaks is located at 311 East Main Street, Christiansburg, Virginia, within the East Main Street Historic District. With such defining features as the eclectic massing, tower, turret, and wrap-around porch, as well as its elaborate spindle and woodwork, this house is one of the last remaining examples of Queen Anne architecture in Christiansburg. Situated in the heart of the East Main Street Historic District, The Oaks serves as a reminder of life in the nineteenth century. The house is the last of its type in its neighborhood, and the best of its type to survive in Christiansburg.

HISTORICAL BACKGROUND

William H. Pierce, a member of the local Rotary Club and owner of large amounts of land in Christiansburg, had The Oaks constructed for himself and his wife in 1893. Educated at Washington and Lee University and VPI, he held the office of commandant at a military school in Washington, D.C., before returning to Christiansburg to found the Pierce Insurance Agency. He and his wife raised six of their seven children at The Oaks. Pierce resided here until his death on 6 May 1949.

During this time the estate acreage gradually decreased. In 1894, The Oaks sat on a 4.58 acre lot.¹ It was reduced to 3.128 acres by 1903, and again in 1920 to 2.68 acres.² Ten years later, Pierce had added .12 acres; however, the value of his lot depreciated from \$1,500 to \$1,400.³ In 1932, two acres remained and the value of the lot dropped to \$1,300, where it remained throughout the depression until it dropped, in 1941, to \$300.⁴ Upon Pierce's death, the acreage and value were equal to those in 1941.⁵ On 27 July 1948, he wrote his will, leaving the house to his wife, Julia, and naming his son, Edwin D. Pierce, the executor of his estate.

Upon his mother's death on 25 November 1968, Edwin Pierce inherited everything.⁶ Edwin relinquished all his rights to the house on 11 August 1950, giving the property to his brother William.⁷ A resident of Miami Beach, Florida, William retained control of the property until his death in 1976 when his wife, Margaret, received it.⁸

During their ownership of the house, the lot diminished to its present size of 1.2080 acres. On 9 November 1981, Margaret Pierce sold the property to Thomas D. and Mary S. Hardie, stipulating that the house not be turned into a restaurant or that the oak trees be felled unless professionally done.⁹ On 10 April 1985, Thomas and Mary Hardie divorced, and William B. Hopkins, their attorney, acted as the trustee for the property.¹⁰ On 7 January 1986, Mary and Thomas Hardie changed their settlement and she agreed to convey all of her property rights to Hopkins.¹¹ Thomas Hardie eventually decided to sell The Oaks, and Hopkins handled the transaction. On 25 September 1989, he conveyed a deed of trust unto the present owners, Thomas and Margaret Ray, who have established a bed and breakfast inn at the house.¹²

United States Department of the Interior National Park Service

NATIONAL REGISTER OF HISTORIC PLACES CONTINUATION SHEET

Section 8_ Page 5_

The Oaks Montgomery County, Virginia

Endnotes

1. Land Tax Book, Montgomery County, Virginia, 1894, Christiansburg Magisterial District, W.L. Pierce, no page no.

2. Land Tax Book, Montgomery County, Virginia, 1903, Christiansburg Magisterial District, W.L. Pierce, p. 21, and Land Tax Book, Montgomery County, Virginia, 1920, Christiansburg Magisterial District, W.L. Pierce, p. 62.

3. Land Tax Book, Montgomery County, Virginia, 1930, Christiansburg Magisterial District, W.L. Pierce, p. 91.

4. Land Tax Book, Montgomery County, Virginia, 1932, Christiansburg Magisterial District, W.L. Pierce, p. 94, and Land Tax Book, Montgomery County, Virginia, 1941, Christiansburg Magisterial District, W.L. Pierce, p. 205.

5. Land Tax Book, Montgomery County, Virginia, 1979, Christiansburg Magisterial District, W.L. Pierce, p. 248.

6. Will Book 17, pp. 28-30.

7. Deed Book 167, pp. 402-404.

8. Will Book 27, pp. 327-337.

9. Deed Book 450, p. 176-180.

10. Deed Book 639, p. 733.

11. Deed Book 639, p. 733.

12. Deed Book 658, p 681-683.

NPS Form 10-900-a (8-86)

United States Department of the Interior National Park Service

NATIONAL REGISTER OF HISTORIC PLACES CONTINUATION SHEET

Section _9 & 10 Page _6_

The Oaks Montgomery County, Virginia

BIBLIOGRAPHY

Blueprints of the Oaks, 1982, located at the Oaks.

Current Index to Deed and Grantors, N-O-P-QR, January 1, 1934-December 31, 1966, Montgomery County

Deed Book 167, Montgomery County

Deed Book 450, Montgomery County

Deed Book 639, Montgomery County

Deed Book 658, Montgomery County

Deed Book 42, Montgomery County

General Index to Deeds and Deeds of Trust, Montgomery County, 1989-1991

Land Book 1991, N-S, Montgomery County

Land Tax Book, 1894, Christiansburg Magisterial District, W.L. Pierce.

Land Tax Book, 1903, Christiansburg Magisterial District, W.L. Pierce.

Land Tax Book, 1920, Christiansburg Magisterial District, W.L. Pierce.

Land Tax Book, 1930, Christiansburg Magisterial District, W.L. Pierce.

Land Tax Book, 1932, Christiansburg Magisterial District, W.L. Pierce.

Land Tax Book, 1941, Christiansburg Magisterial District, W.L. Pierce.

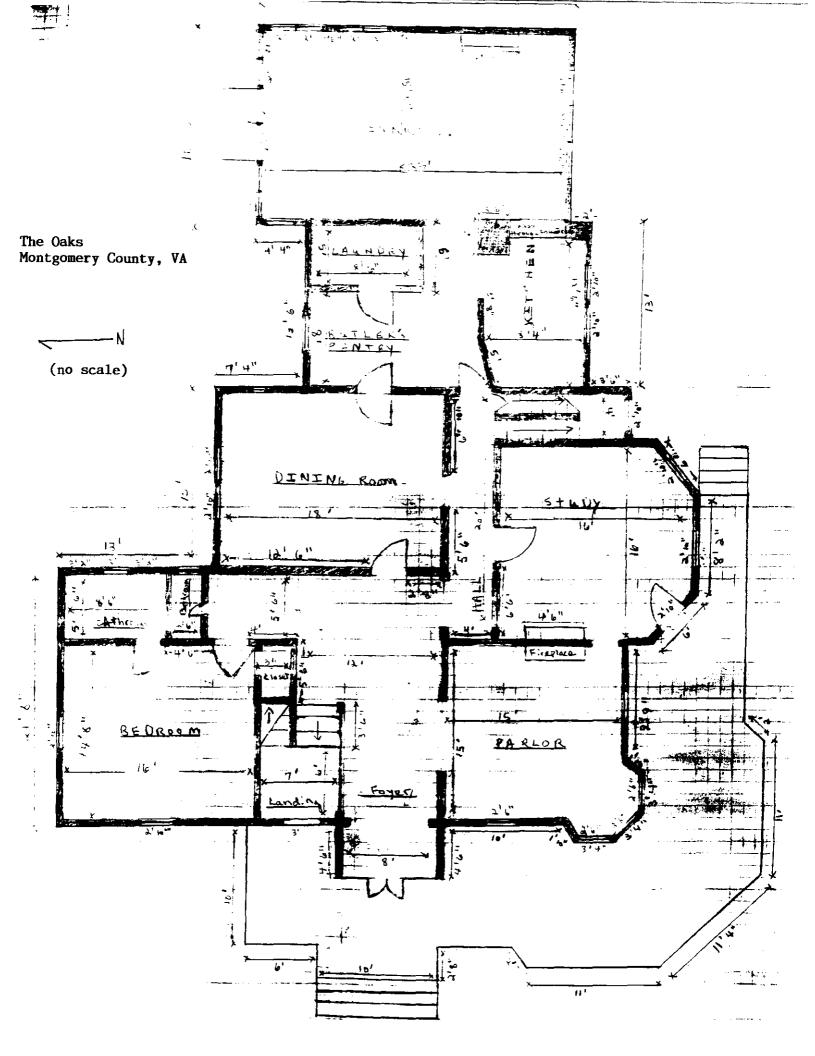
Land Tax Book, 1949, Christiansburg Magisterial District, W.L. Pierce.

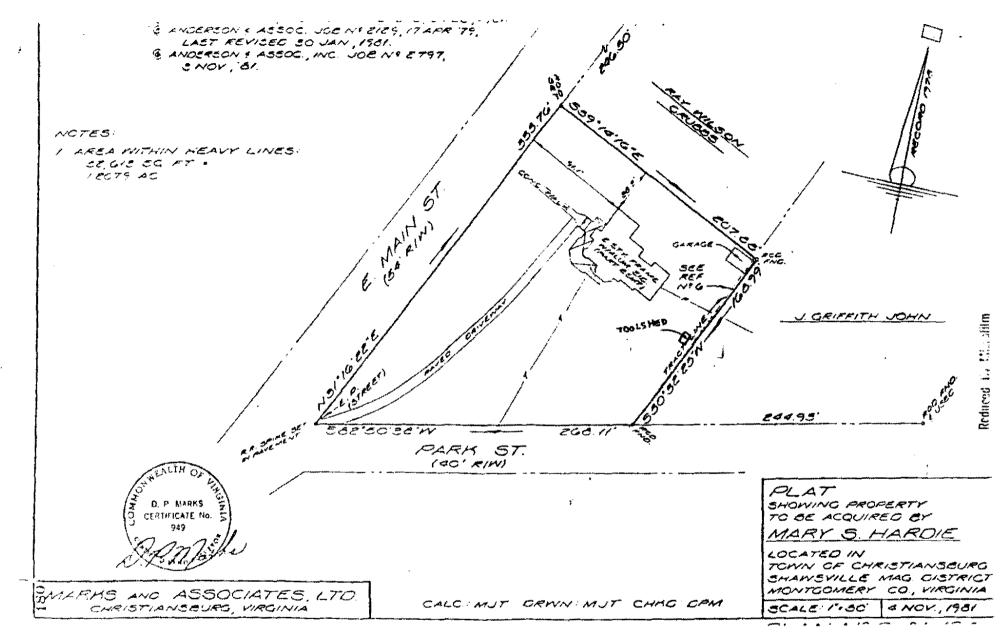
VERBAL BOUNDARY DESCRIPTION

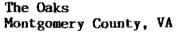
Located at the corner of Park and East Main Street, the site is lot 127-A on the current tax map for Christiansburg, Virginia.

BOUNDARY JUSTIFICATION

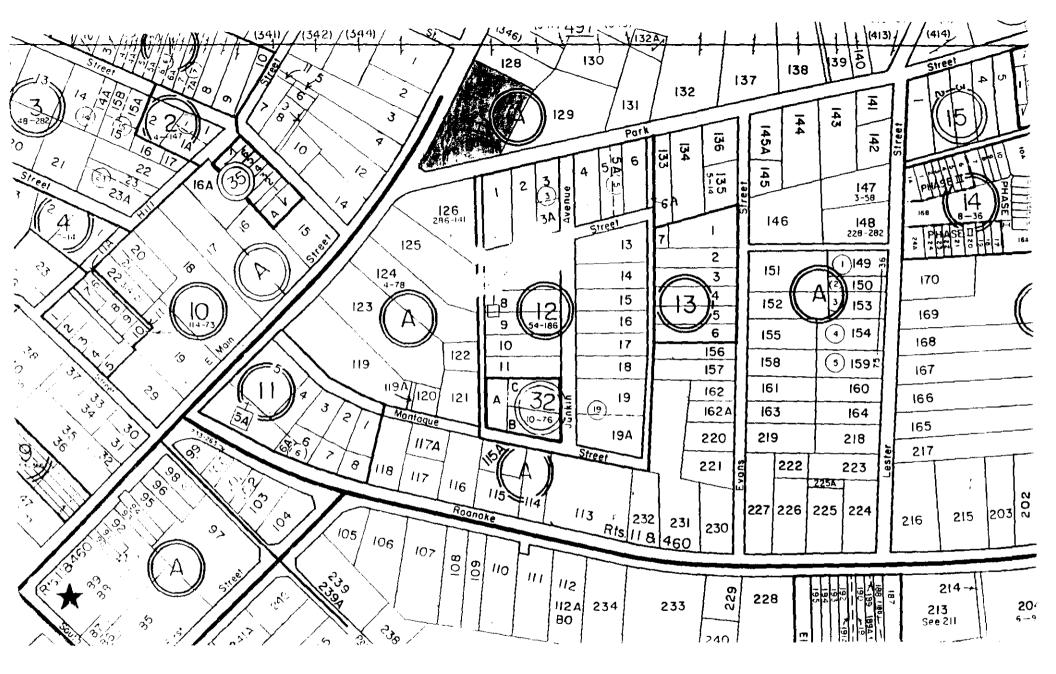
The boundary includes the 1.2 acre portion of the original 4.6 acre parcel historically associated with the property. The excluded acreage has been sold and developed. The main house, as well as two non-contributing buildings associated with the property remain within the boundary.





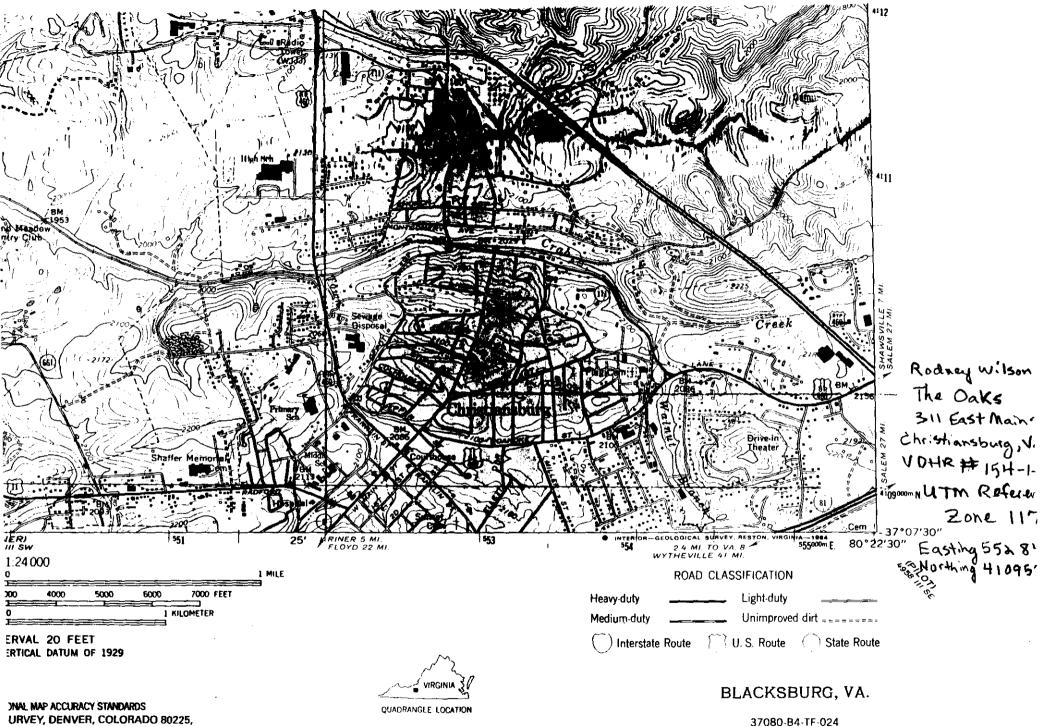


(no scale)



The Oaks Montgomery County, VA

(no scale)



URVEY, DENVER, COLORADO 80225, VIRGINIA 22092)URCES, CHARLOTTESVILLE, VIRGINIA 22903 S AND SYMBOLS IS AVAILABLE ON REQUEST

1965 PHOTOREVISED 1983 DMA 4958 III NW-SERIES V834